# 2040 Comprehensive Plan Amendments

2023 Annual Report

Katelyn Champoux & Michael Larson

December 18, 2023





### Overview



- Reasons for amendments
- General findings
- Recap of plan amendments to date
- Recap of amendments in 2023
- Case studies

### **Reasons for Amendments**

### **Development driven**


- Initiated by private interest
- May involve one or more:
  - Change in guiding land use
  - MUSA / staging change
  - Annexation
  - Change in forecasted growth

### **Planning related**

- Initiated by local government
- May involve one or more:
  - Neighborhood or district planning
  - Change in guiding land use
  - New guiding land use
  - Revision of policy text
  - Change in forecasted growth
  - Infrastructure plan change

# **General Findings – Amendments to Date**

- Communities within MUSA account for 88% of amendments.
- The annual number of amendments has declined since its peak in 2021.
- Most amendments propose changes in guiding land use or text changes.
- The Council has found 14 amendments to be inconsistent with regional policy.



# Amendments by the Numbers (2019-2023)

322 amendments

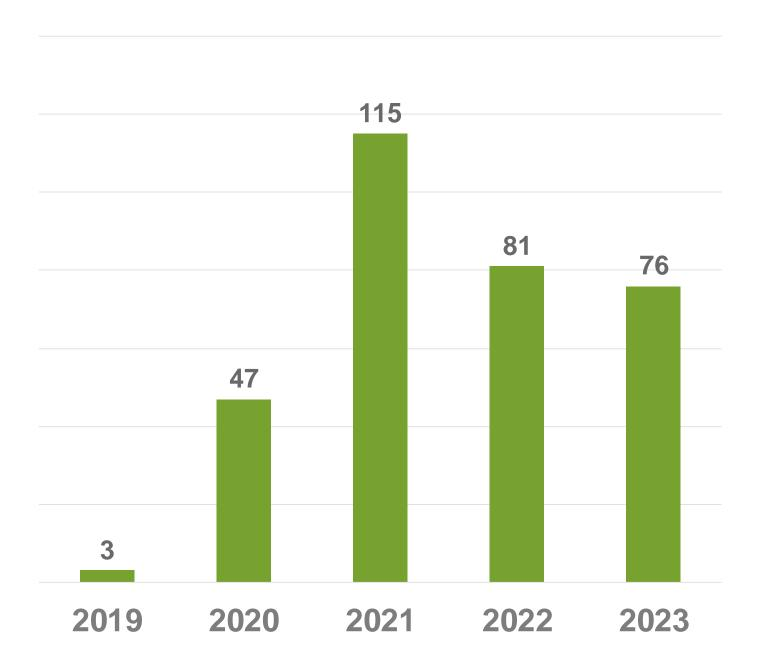
360 actions

242 administrative reviews

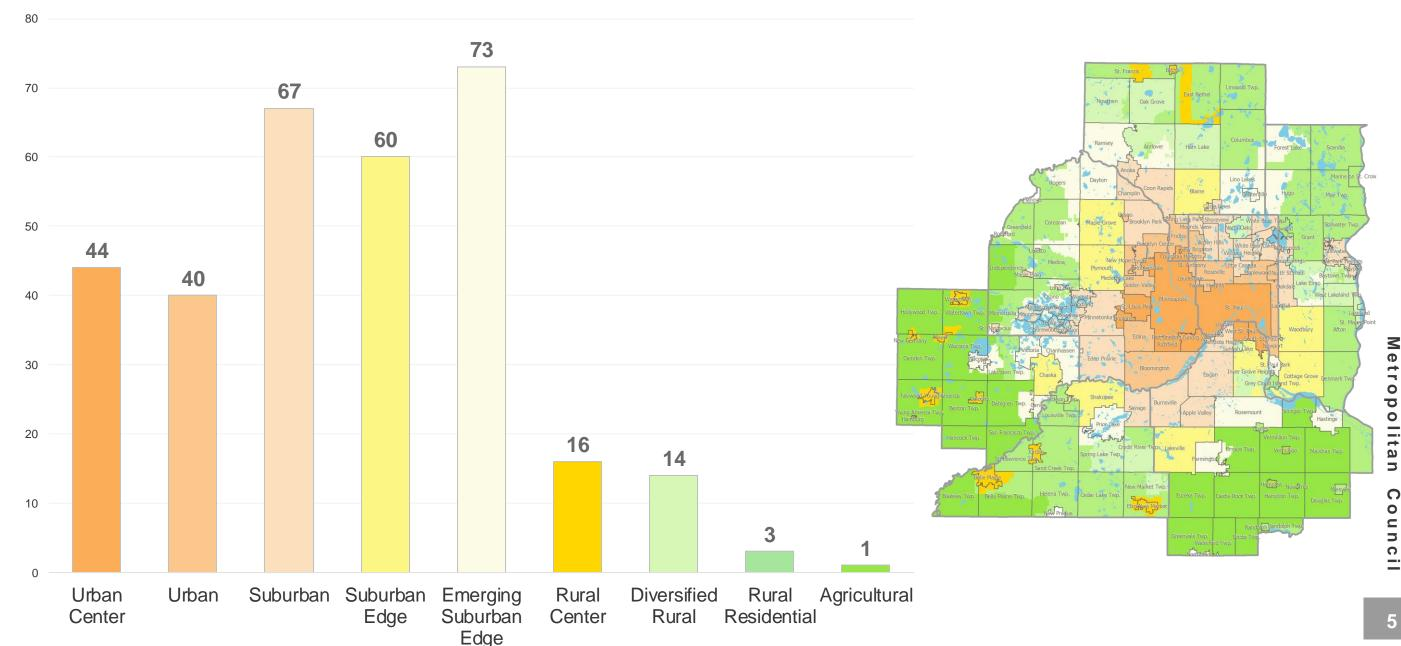
**80 CDC reviews** 

14 policy issues

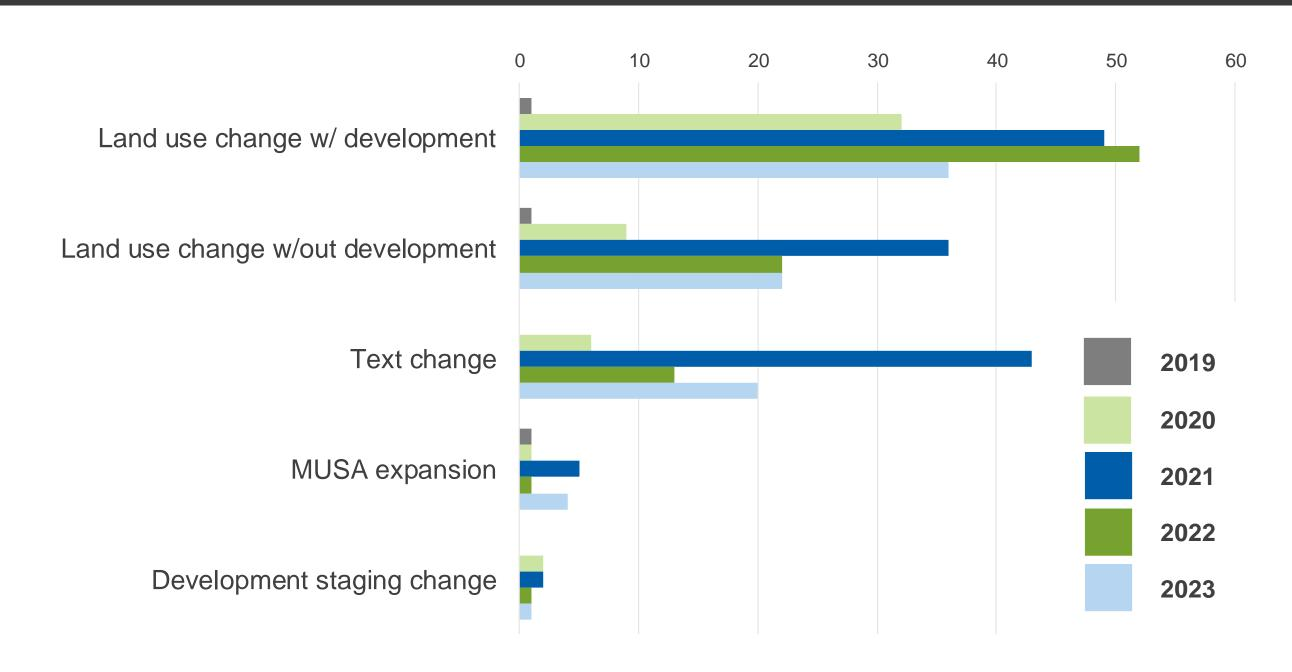
12 Community Designation changes



# **Amendments by Community Designation** (2019-2023)



# Nature of Amendment by Year



# Metropolitan Council

# Amendments by the Numbers (2023)

76 amendments

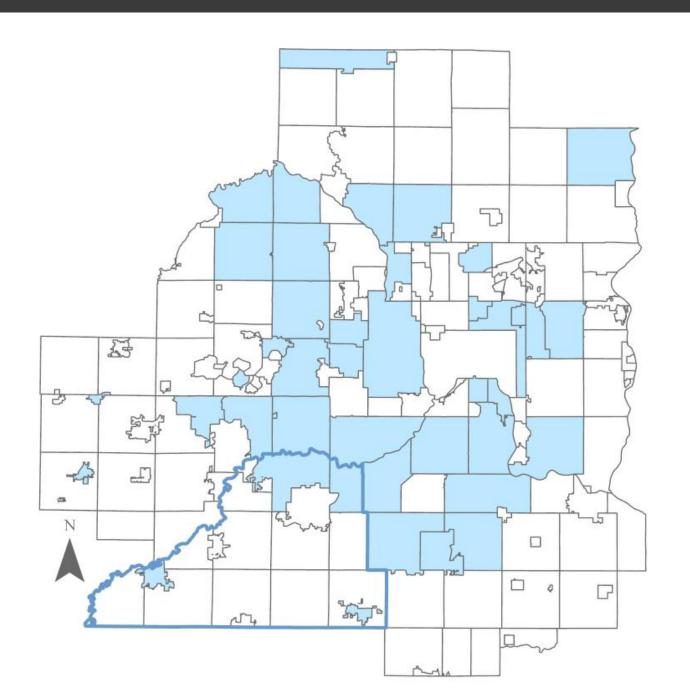
83 actions

64 administrative reviews

12 CDC reviews

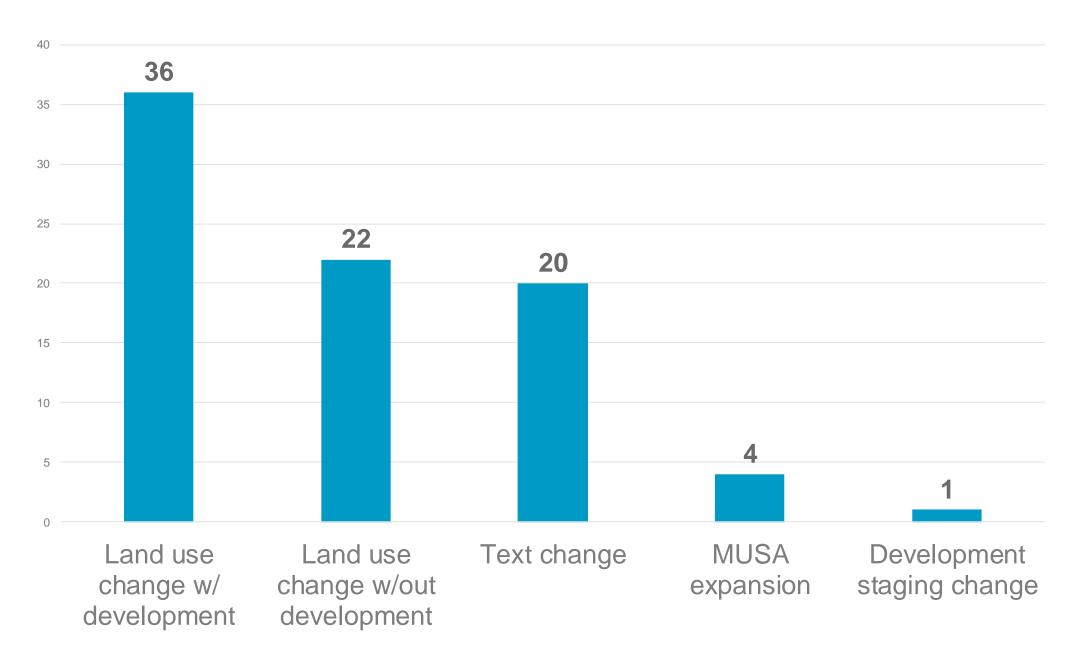
3 policy issues

2 Community Designation changes



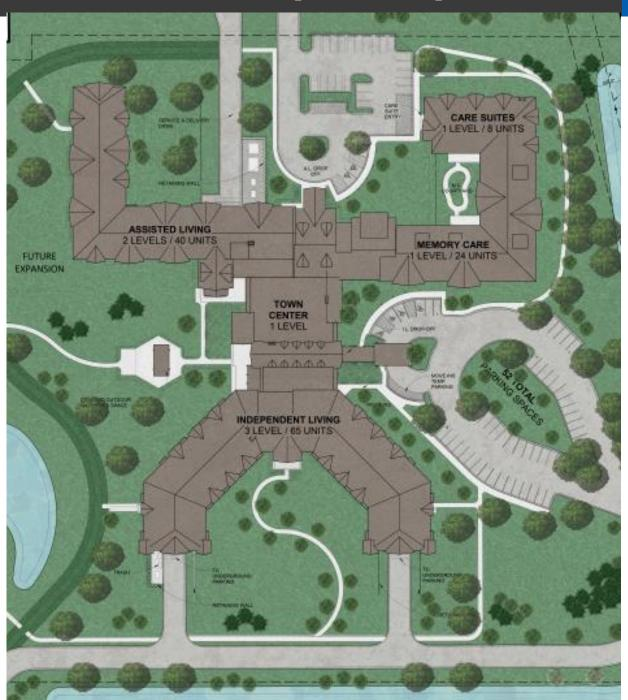
# Nature of Amendment (2023)





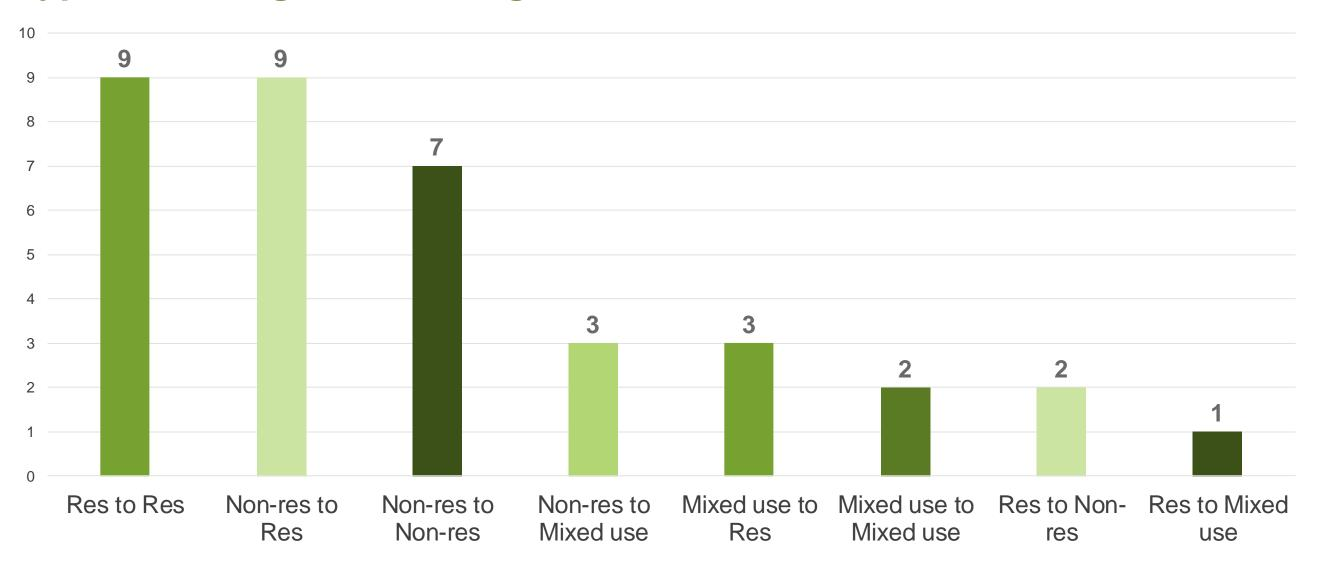
# Development-Driven Amendments (2023)(1)

- 39 amendments
- 575 acres
- 3,465 total housing units
- 485 affordable housing units
- 175,000+ square feet of commercial or industrial space



# Development-Driven Amendments (2023) (2)

### Types of Changes in Guiding Land Use



# Regional Policy Issues & Changes

### Housing

- Victoria
- Norwood Young America

### Density & Natural Resources

St. Francis

### Community Designation Change

- Lake Elmo
- North Oaks

### Minneapolis – Northside Economic Opportunity Network

### **Food Business Incubator**

- 0.31 acre
- Urban Neighborhood / Interior 3 to Mixed Use / Corridor 6
- 265 jobs



# Rogers – Roers Company



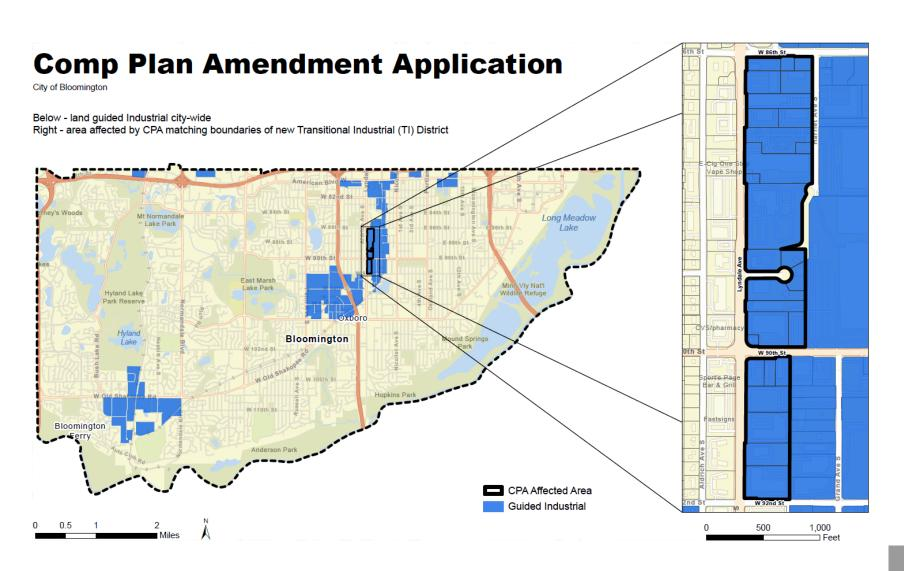
### **Workforce Apartments**


- 9.95 acres
- Medium Density to High Density Residential
- 281 units
- Affordable at 60% Area Median Income

### **Bloomington – Industrial Text Amendment**

### **Lyndale Avenue Industrial**

- 42 acres
- Greater flexibility of uses along Lyndale Avenue





### **Michael Larson**

Planning Analyst, Local Planning Assistance <u>Michael.Larson@metc.state.mn.us</u>

### **Katelyn Champoux**

Planner, Local Planning Assistance Katelyn.Champoux@metc.state.mn.us

