2040 Comprehensive Plan City of Empire – District 16

12 12 12 12 12 12 12



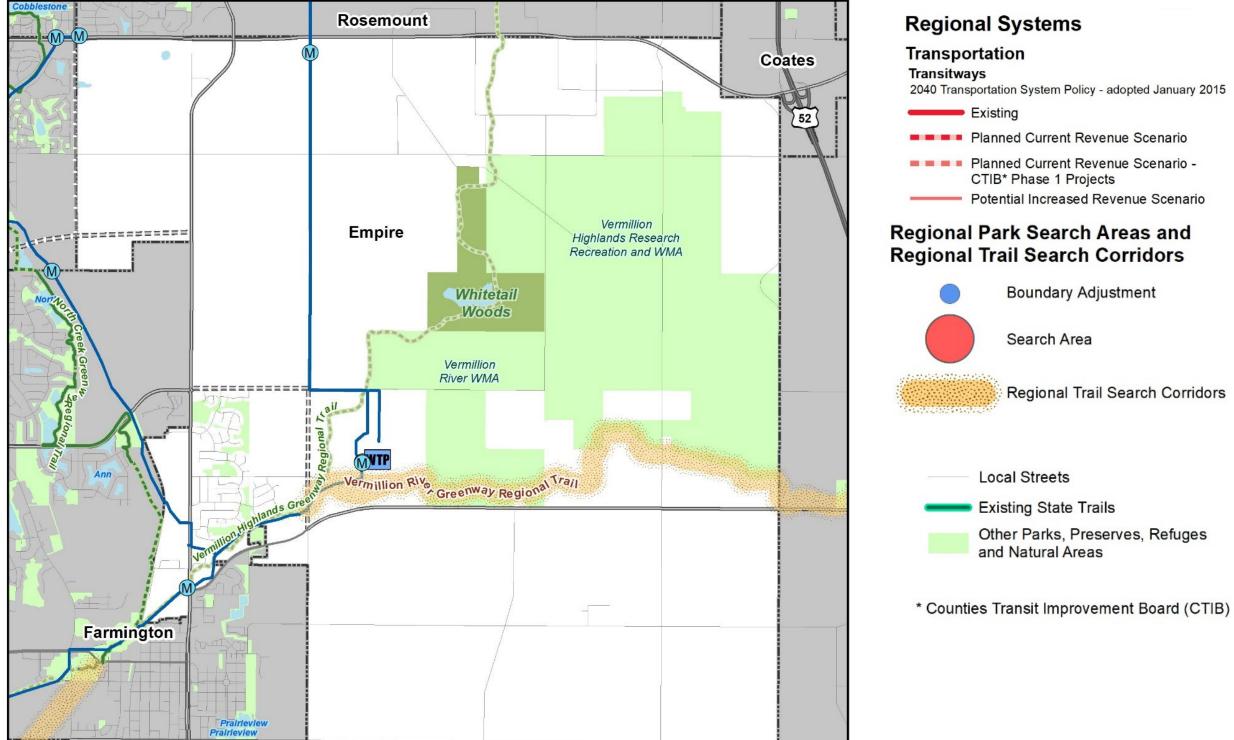
January 16, 2024

Patrick Boylan

metrocouncil.org



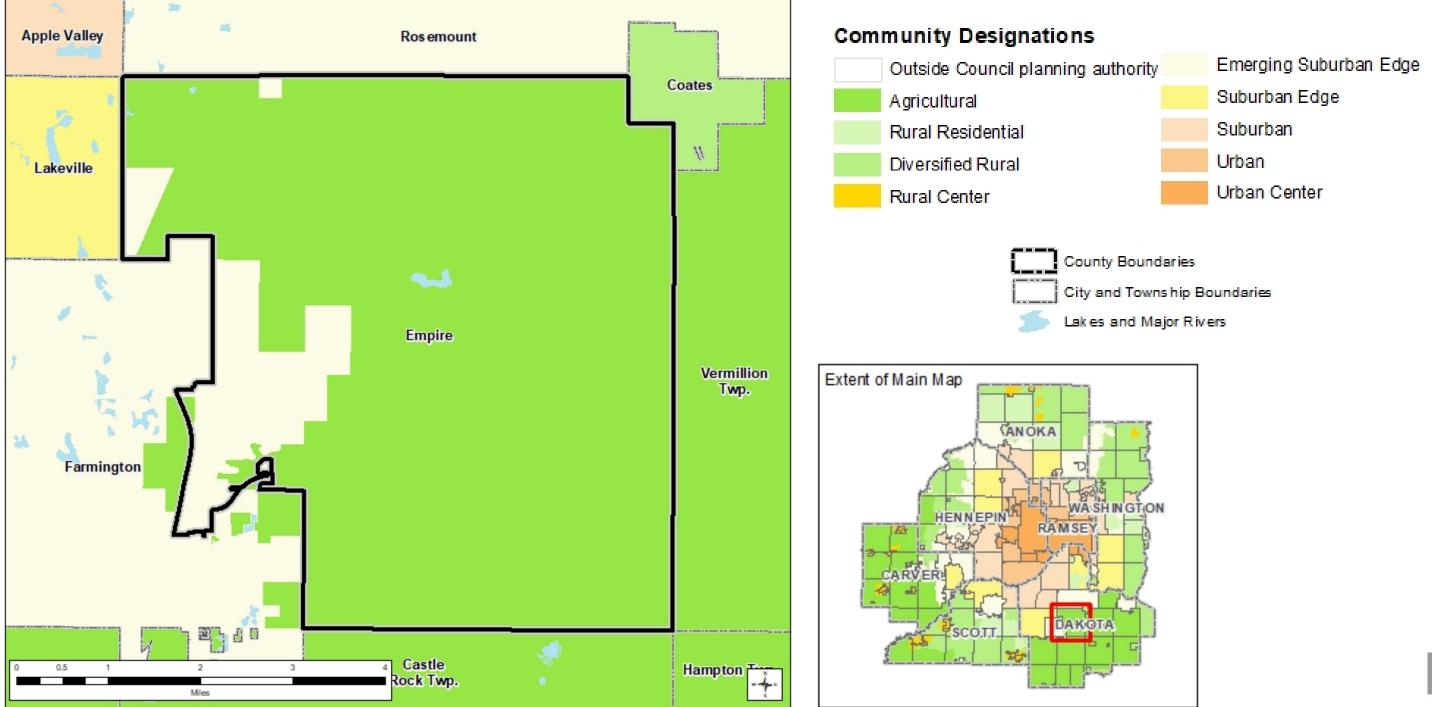
Regional Systems



	Recreation Open Space Regional Parks
ary 2015	Existing (Open to Public)
0	In Master Plan (Not Open to Public)
0 -	Planned Units
0 -	Regional Trails
ario	Existing (Open to Public)
d	Existing (Not Open to Public)
	Planned
	Nastewater
	Meters
	L Lift Stations
	MCES Interceptors
rridors	MCES Treatment Plants

ወ tropolita C ounci

Community Designation



Forecasted Growth

Table 1. City of Empire Forecasts

	Census	Estimates	Со	Council Forecasts	
	2020	2022	2020	2030	
Population	3,177	3,152	3,170	3,990	
Households	Households 1,021 1,022		1,100	1,450	
Employment	524	549	530	650	

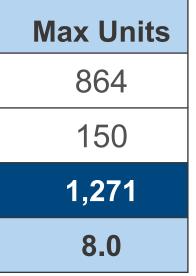


Planned Residential Density

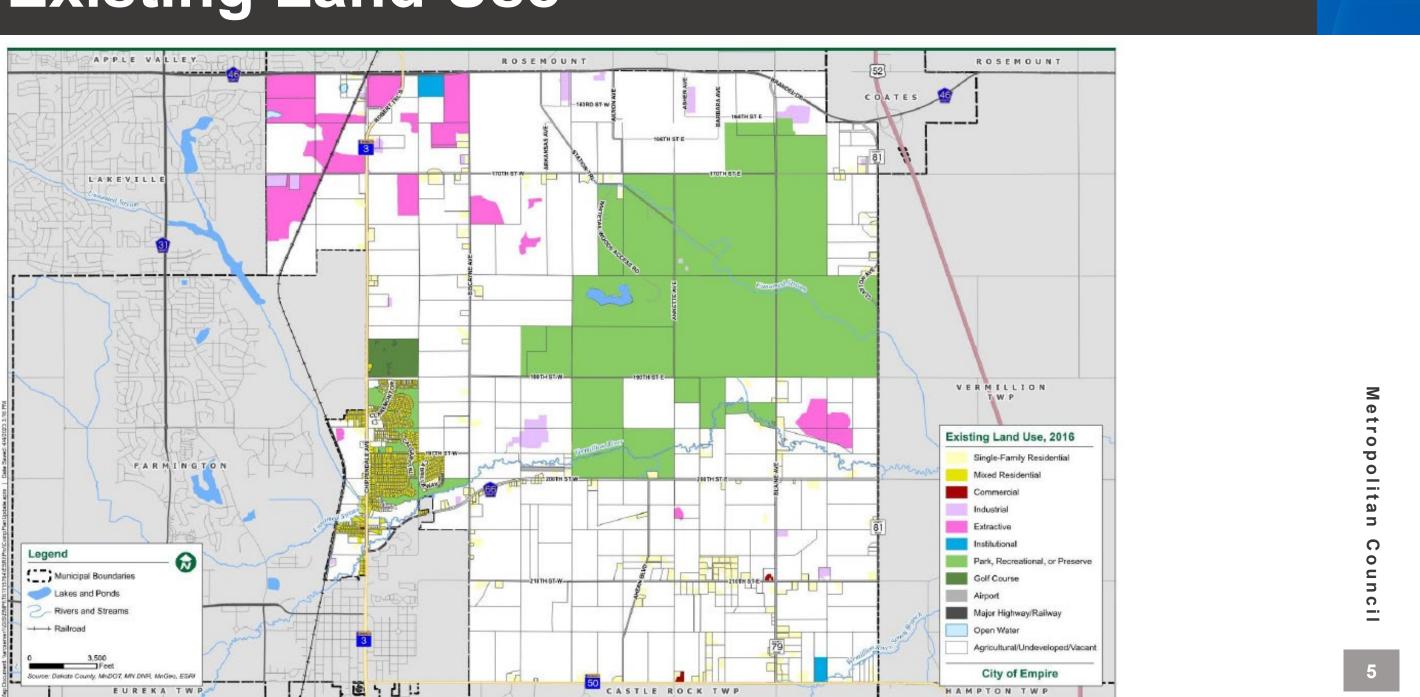
Table 2. Planned Residential Density, City of Empire

2020-2040 Change

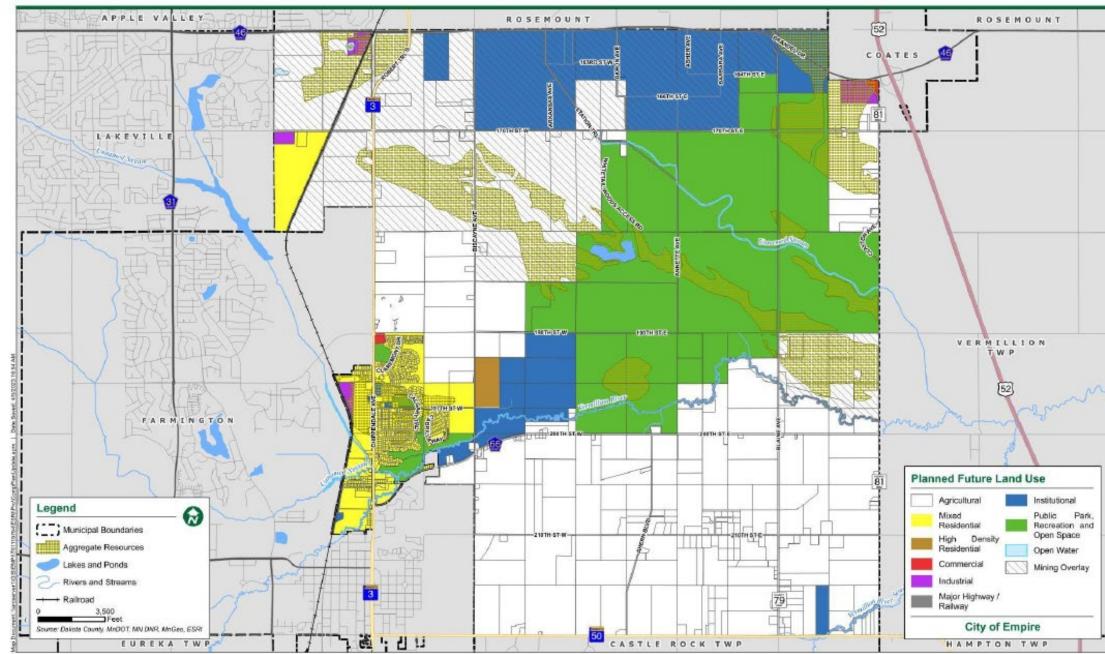
	Density			
Category	Min	Max	Net Acres	Min Units
Mixed Residential	3	6	144	432
High Density Residential	8	10	15	120
		TOTALS	159	552
	Overall Density		3.5	



Existing Land Use



2040 Future Land Use



Findings



That the Plan:

- Conforms to regional system plans
- Is consistent with Council policies
- Is compatible with the plans of adjacent and affected jurisdictions

em plans policies ns of sdictions

Proposed Action

That the Metropolitan Council:

- 1. Authorize the City of Empire to place its 2040 Comprehensive Plan into effect.
- 2. Advise the City to implement the advisory comments in the Review Record for Water Supply.

Meeting Schedule

- Environment Committee on Tuesday, January 24
- Metropolitan Council on Wednesday, February 14



Patrick Boylan, AICP

Planning Analyst, Local Planning Assistance Patrick.Boylan@metc.state.mn.us

