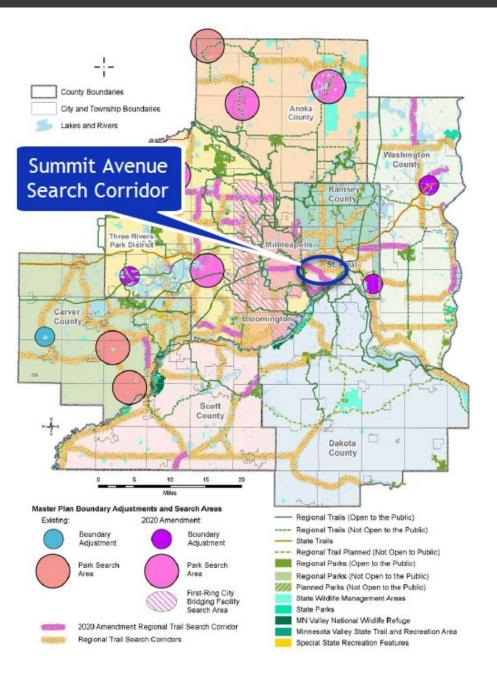


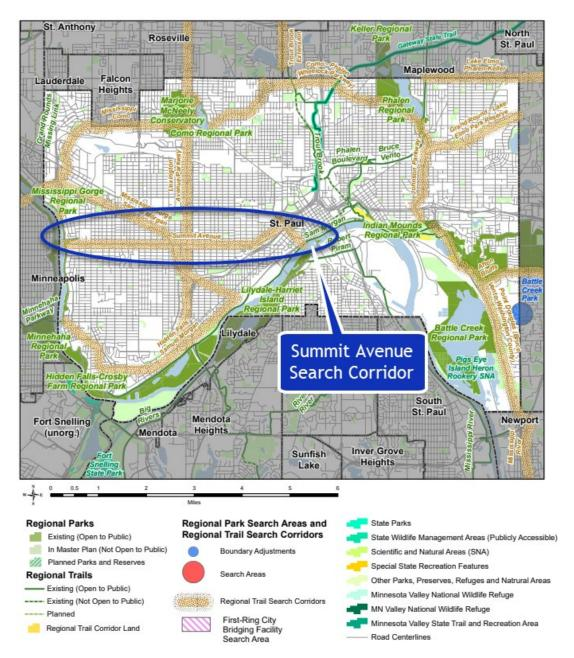
Summit Avenue Regional Trail Long Range Plan, **City of Saint Paul Business Item 2023-146 Metropolitan Parks and Open Space Commission**



Tracey Kinney, Senior Planner

Summit Avenue Regional Trail Long Range Plan





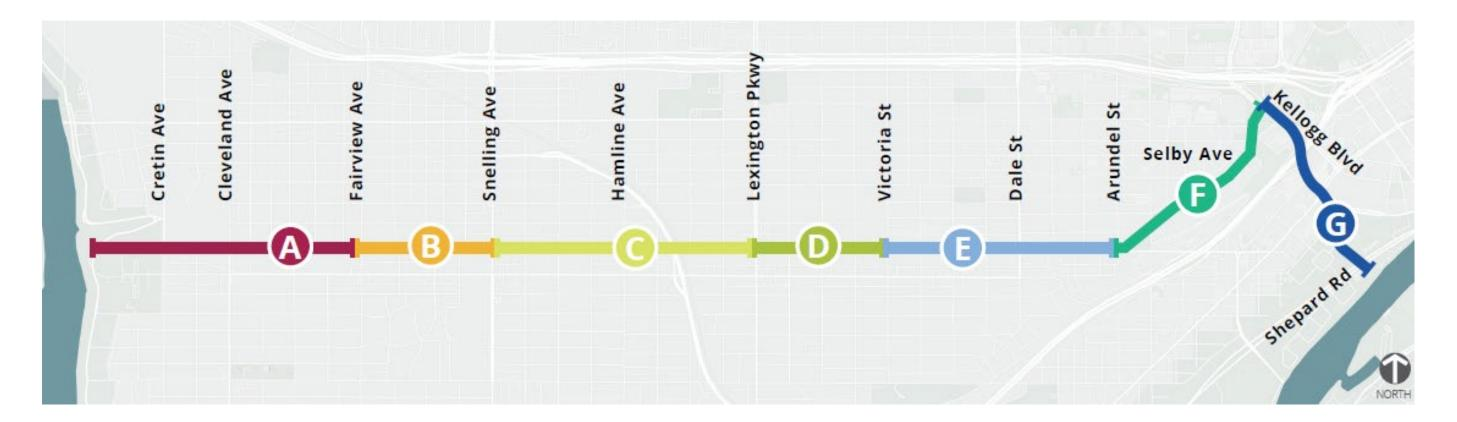
A view of the existing bike lane on Summit Avenue.





\leq Φ --0 σ olit Ø C 0 C

Trail Alignment and Location



Segments A-F:

- 4.5 miles
- Summit Avenue from the Mississippi Gorge Regional Park to Kellogg Boulevard

Segments G:

- 0.75 miles
- Kellogg Boulevard/Eagle Parkway to Samuel Morgan Regional Trail at Shepard Road and the Mississippi River

Equity Analysis

Focused Engagements:

- Accessibility Coordination: Saint Paul's Adaptive Recreation program and the Mayor's Advisory Council.
- Community Focused Events: Neighborhood families and youth -Safe Summer Nights, Right Track Summer Celebration, Little Africa Festival 2022, and Downtown Saint Paul Mobility Mingle
- Schools, Youth, Families: Safe Routes to School and Saint Paul Youth Commission

Advice Shaped the Plan:

- Accessibility: Increase access by creating physical separation between vehicles and bicyclists.
- Safety and Comfort: Increase safety and comfort by providing separation from vehicle traffic and separation between bicyclists and pedestrians.
- **Diversity and Inclusion:** Develop future design and engineering processes to integrate community organizations early and often that can lead, inform, and shape a diverse representation of public art and cultural interpretation throughout the corridor.



Public and Partner Engagement









Public Engagement

- Engagement Activities: In-person events, virtual dropin sessions, Design and Technical Advisory Committee meetings, and a dedicated engagement website.
- **Key Themes** during the 90% draft plan engagement:
 - Safety
 - No change
 - Greenspace
 - Roadway
 - History


Partner Engagement

- Agencies Engaged: Ramsey County Public Works, Minnesota Department of Transportation, and State Historic Preservation Office through a Technical Advisory Committee.
- Key Theme: preferred one-way, curb separated facilities between the parking lane and the boulevard.

Plan engagement events.

tropolitan C ounci

Development Concept - Approach



Overall Concept: A one-way facility on each side of the Summit Avenue Parkway.

The preferred approach by both community members and by technical professionals as the safest option for this corridor.

Plan Extras: Guidelines for trail parking, intersections, medians, connections to other park land and trails, driveway conditions, trash pick-up, wayfinding, trail amenities, furnishings, and public art.

Tree Preservation: Framework for pre-construction, during construction and post construction activities.

One-to-one tree replacement guideline for trees that need to be replaced.

The tree canopy on Summit Avenue.

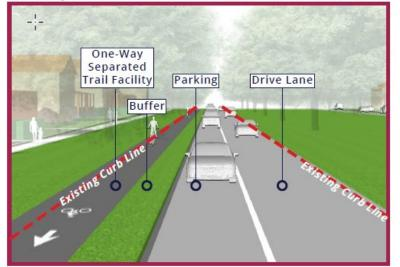
etropolita C ounci

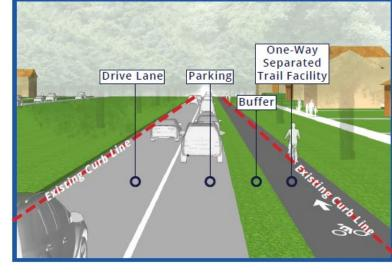
Development Concept – Trail Segments

Roadway on north side of Summit Avenue - Westbound

Segments A&C

Roadway on south side of Summit Avenue - Eastbound





Segments D, E, and F



Segment B



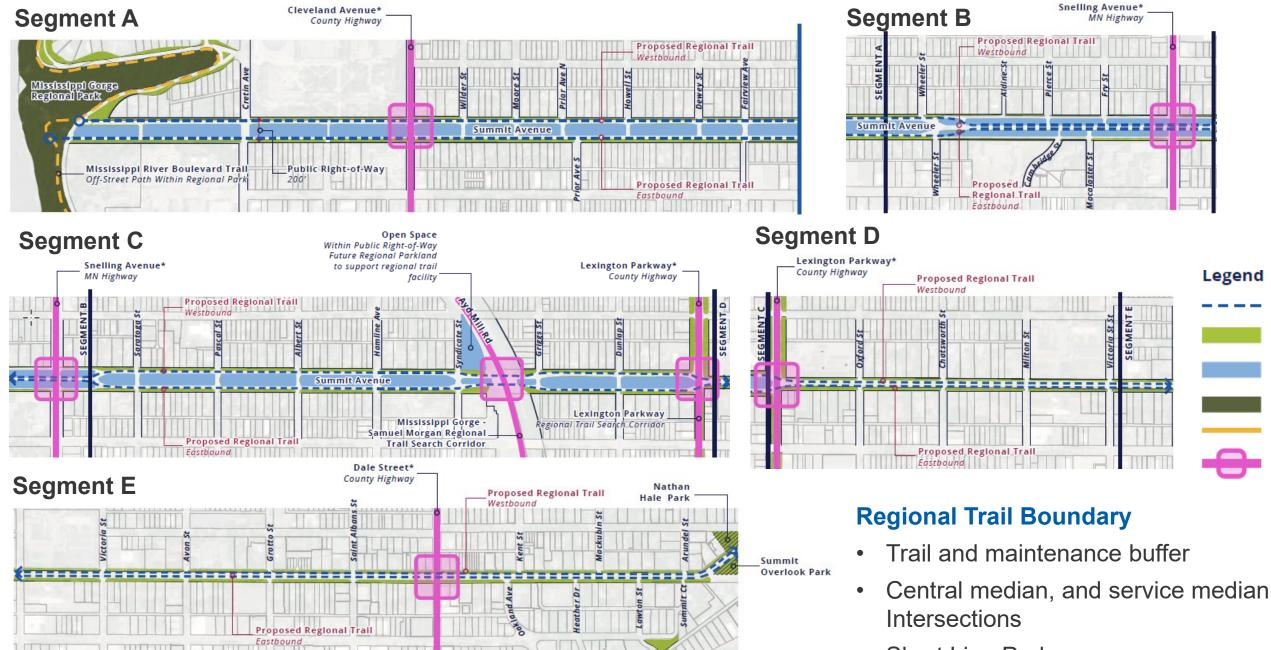
Segment G





< etropolita C Ο unci

Boundaries – Segments A-E



Short Line Park •

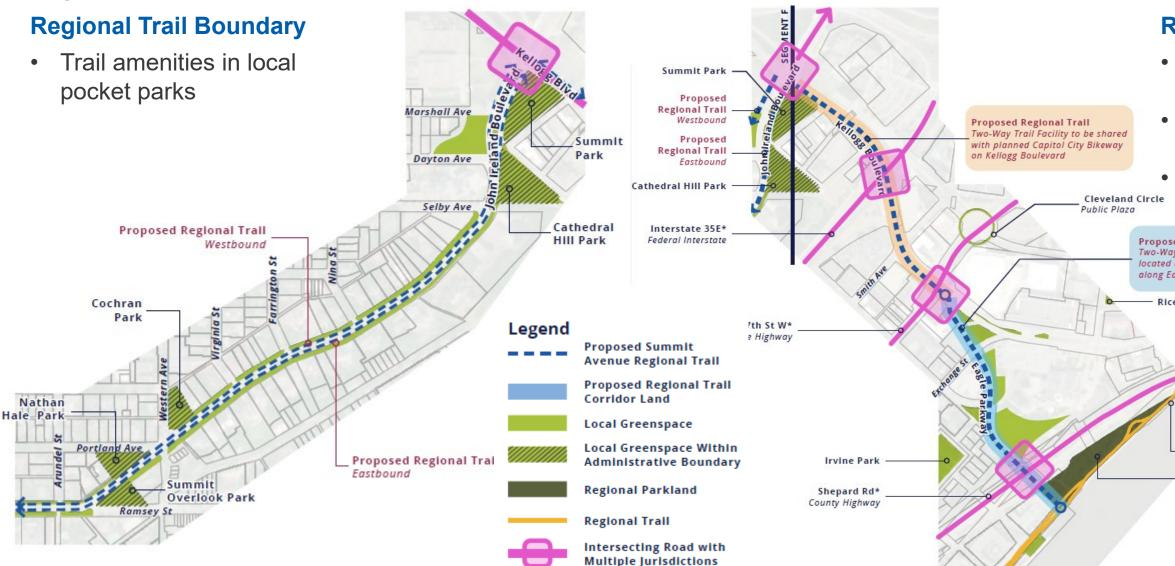


Legend Proposed Summit **Avenue Regional Trail** Local Greenspace Proposed Regional Trail Corridor Land Regional Parkland Regional Trail Intersecting Road with Multiple Jurisdictions

Metro σ olit 9 C 0 unci

Boundaries – Segment F&G

Segment F



Segment G

Regional Trail Boundary

12-foot, multi-use existing bicycle and pedestrian facility
Future planning with the Capitol City Bikeway
Trail amenities in local parks

Proposed Regional Trail Two-Way Trail Facility to be located on existing multi-use trail along Eagle Parkway

Rice Park

Samuel H. Morgan Regional Trail

Upper Landing Park

Rationale for Proposed Action



The Summit Avenue Long Range Plan is consistent with the requirements of the:

- 2040 Regional Parks Policy Plan
 - Chapter 5, Planning, Strategy 1
 - Other Council policies

A view of Summit Avenue.

Plan is of the: Plan egy 1

Costs

The total cost to develop the trail is approximately \$12,463,500 and \$70,000 annually for operations and maintenance.





Proposed Action




That the Metropolitan Council:

- 1. Approve the Summit Avenue Regional Trail Long-Range Plan.
- 2. Require Saint Paul, prior to initiating any construction to send preliminary plans to the Metropolitan Council Environmental Services Interceptor Engineering Assistant Manager.

Summit Avenue lighting and street sign.

Metropolita C



Tracey Kinney

Senior Planner, Community Development



A view of Summit Avenue and Mississippi River Boulevard.

