

# Regional Administrative Process for Minor, Routine Long-Range Plan Amendments

**Metropolitan Parks and Open Space** 



### **Administrative Amendment Process**



#### **Proposal**

 Develop an administrative review process that would authorize the Executive Director of Community Development or designee to administratively review certain minor amendments that meet the administrative process criteria.

#### **Benefits**


- Savings of Park Agency Partner time in preparing "traditional" plan amendments.
- A reduction of Council committee review time and Council staff work.
- Park and trail plans are updated more frequently and better reflect future direction.

## Plan Amendments

# Staff observations over past 5 years of plan amendments

- Nearly 25 percent of all plan amendments reviewed over past 5 years could be characterized as minor, routine amendments.
- Council staff anticipate an increase in the need for minor amendments, particularly as a result of the GIS Improvement Project.

A youth collecting prairie seed in Baker Park Reserve.



# Proposed and Existing Amendment Processes

Proposed
Administrative
Amendment
Process

Administrative review and approval: Proposal for certain minor amendments to clarify corrections, trail implementation, Council consents to easements, or boundary adjustments\*.

Proposed boundary adjustments\*, public-to-public land exchanges, or acquisition long-range plan amendments with land additions/removals that are less than \$100,000. (whichever is greater):

- 1. Affect less than a total of 5 acres
- 2. Affect less than 2% of the area within the administrative boundary

Proposed Minor Long-Range Plan Amendment\*

Abbreviated plan requirement process for Council Committee Review: Proposal for all other minor (focused) amendments, acquisition long-range plan amendments, or name changes.

Proposed minor amendments criteria (whichever is greater):

- 1. Affect less than a total of 50 acres
- 2. Affect less than 10% of the area within the administrative boundary

**Full Amendment** 

Amendment requirement process for Council Committee Review: Significant changes, acquisition long-range plans, minor boundary adjustments, and name changes.

Minor boundary adjustments criteria (whichever is greater):

- 1. Affect less than a total of 100 acres
- 2. Affect less than 20% of the area within the administrative boundary

Policy Plan Update Amendments

**Updates that occur with a public hearing:** Major boundary adjustments, name changes, search corridor alignment changes, trail extensions, and system additions.

<sup>\*</sup>The proposed minor long-range plan amendment will be developed as part of the 2050 RPPP Update process.

### **Draft Administrative Process Criteria**

#### In all cases

- The proposed amendment conforms to regional system plans and is consistent with Council policies and plans.
- Plan amendments that do not change the acquisition and/or development concept of the long-range plan.

#### **Corrections**

Corrections to a minor mapping or design error that does not have a material impact on the planned park or trail boundary.

#### **Trail Implementation**

Regional trail implementation that alters the alignment but does not alter the start and end points.

#### **Boundary Adjustments**

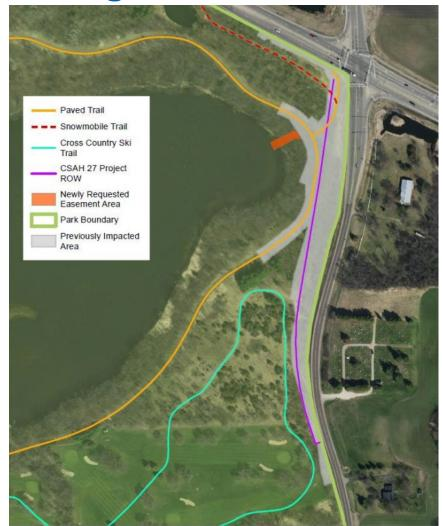
Boundary adjustments, public-to-public land exchanges, or acquisition long-range plan amendments that change the administrative boundary by less than 5 acres or 2% of the unit's total acreage, whichever is more; and land additions/removals are less than \$100,000.

#### **Council Consents to Easements:**

Land and/or easement conveyances for a natural area monitoring, restoration, or enhancement project; or an underground utility improvement that does not have a material impact on above-ground recreational opportunities, natural areas, or cultural resources.

## Examples

#### **Design Corrections**



Three Rivers Park District's Cleary Lake Regional Park Land Conversion

**Boundary Adjustments** 



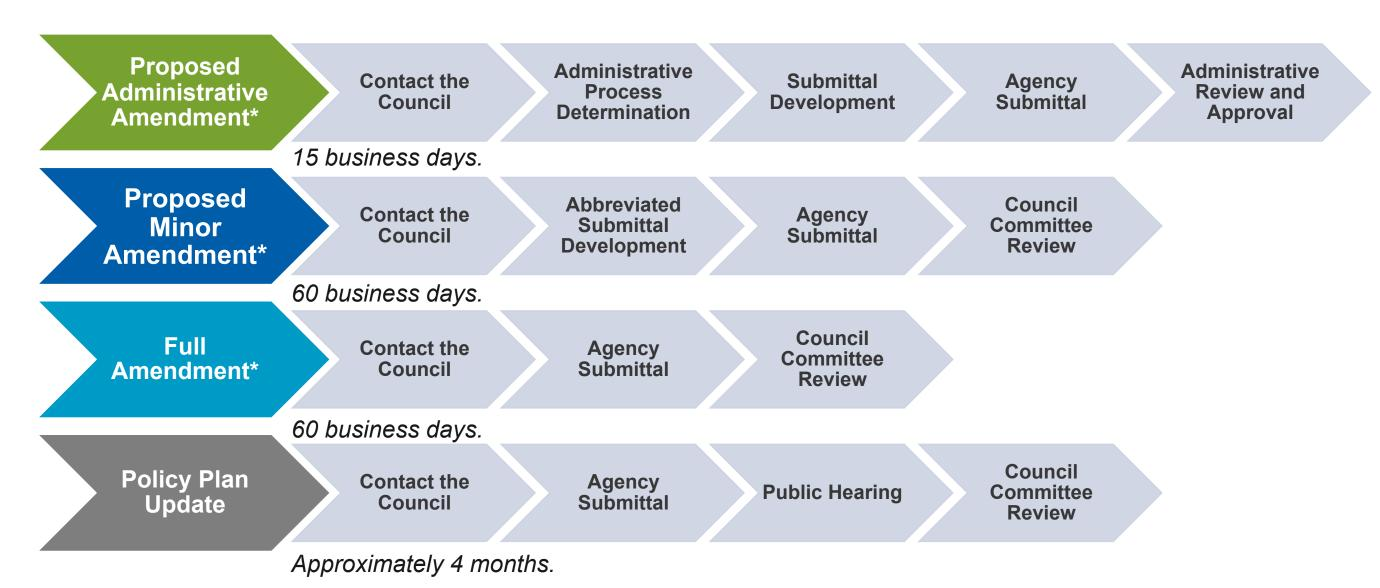
**Anoka County's Mississippi River Regional Trail Land Conversion** 

Natural Area or Utility Easements



Washington County's
Big Marine Park Reserve
Drainage Easement

## **Amendment Process Range**



<sup>\*</sup>Includes certain acquisitions long-range plan amendments


# Metropolitan Council

# Minor Administrative Amendment Development Process

#### **Proposed Next Steps**

 After staff gather final feedback, we plan to bring the proposal to the Council for review and approval.





#### **Emmett Mullin**

Senior Manager, Community Development

#### **Tracey Kinney**

Senior Planner, Community Development



Tree stand in Lake Elmo Park Reserve.