Regional Park System 2020 Bonding Program Overview and Equity Highlights

Regional Park Implementing Agency Presentations

Metropolitan Parks and Open Space Commission Meeting

September 5, 2019





Regional Park System grant programs

Program	 Funding Source Distribution Methodology
Bonding	 State matched by Council bonds Formula
Parks & Trails Legacy	StateFormula
Operations & Maintenance	StateFormula
Park Acquistion	 State matched by Council bonds 1st come, 1st served
Equity Grant Program	 Council bonds Competitive

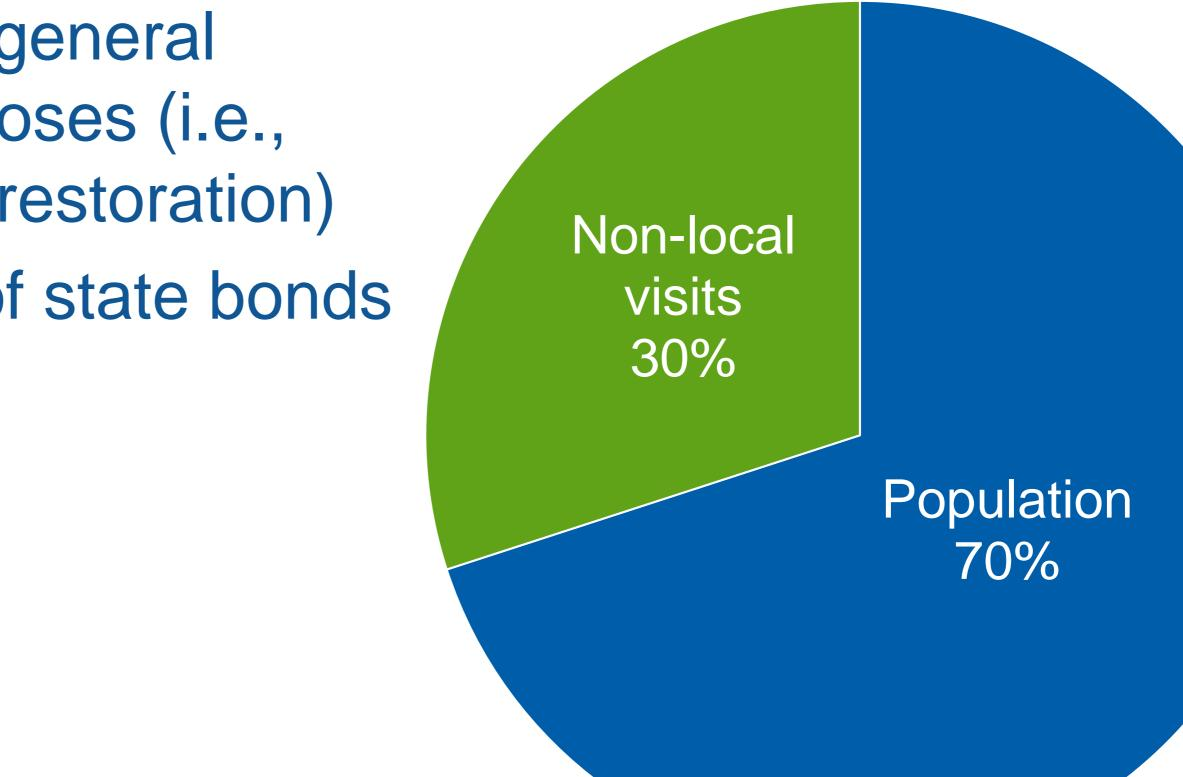
- By statute, the Council can give Regional Parks funding only to the Regional Park Implementing Agencies
- Three of the funding sources are formula-driven:
 - Operations and Maintenance funding
 - Parks and Trails Legacy Fund
 - Regional Parks Bonding program



Regional Parks Bonding Program

- Legislatively-appropriated state general obligation bonds for capital purposes (i.e., development, rehabilitation and restoration)
- The Council matches every \$3 of state bonds with \$2 of regional park bonds
- Formula distribution

* Policy Reference: Minnesota Statutes 473.325 and Regional Parks Policy Plan Chapter 8, Strategy 2





Equity Highlights

- proposed projects. They will include some of these highlights in their presentations this afternoon.
- region.

One of the goals of our Bonding Program is to work in partnership with the ten Regional Park Implementing Agencies, to use our collective influence and investments to advance the equitable use of the Regional Parks System. Each of the agencies have completed the equity toolkit for each of their

Projects included in the Bonding Program must be used on capital investments. The Bonding Program is just one funding tool we have to advance equity in the





Proposed Bonding Program for 2020

\$15 million proposed State Bonding Program - Request to Governor's Office **\$10 million Council Bond Match \$25 million total proposed 2020 Bonding Program**

Purpose of Today's Information Item

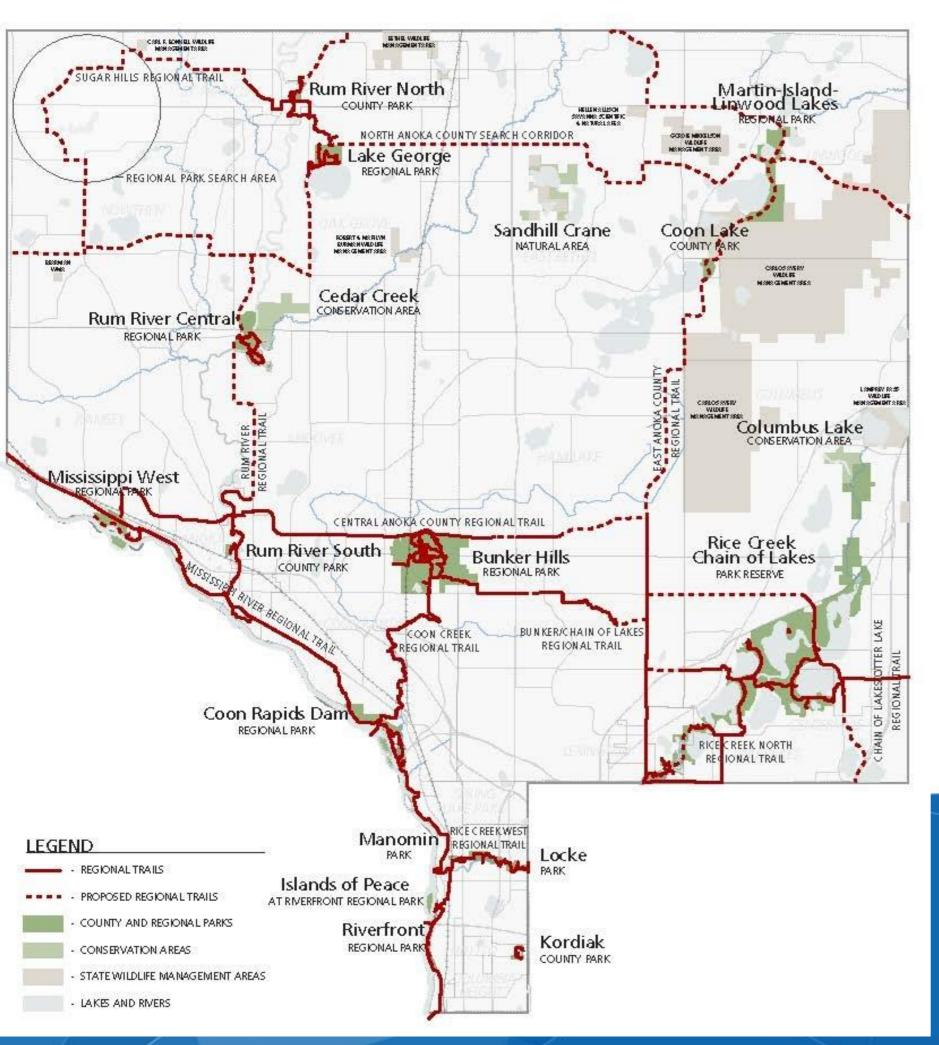
- Share 2020 Bonding Program, which is part of the Council's 5-year Capital Program
- Invite agencies to share Equity Highlights and proposed bonding projects Recognize that the Regional Parks Bonding Program is one of the ways we
- address equity





ANOKA COUNTY

- 50 years old, first county park system established in the state.
- Varied landscapes





Partnerships

Engagement to create awareness of park system

Removing barriers to use







Highlights of Communities you are trying to better serve



- High School and a senior care center.



Age and ability are two of the communities Anoka County is trying to better serve with this round of funding.

2 of the projects remove barriers and create safer access in areas where senior housing is nearby; seniors and children make up 35% of the population and people with disabilities make up 7-9% of the population. 1 project provides easy access to regional parks for age, ability, and populations with a lower median household income of \$49,000. 2 of the projects fill gaps in the regional trail system where children and seniors make up 42% of the population and 14% are people with disabilities.

Foreign-born and lower income population segments are also served by two of the trail projects that fill gaps. These projects also provide access for the Anoka Hennepin Regional



Community Engagement/Equity Toolkit Learnings or Innovations

- Fundamental change in service philosophy.
 - Engaging non-users to create awareness and invite participation.
 - Focus on targeting specific communities for input.
 - From core user groups to creating new core users.



Larger focus on connections;
 connecting parks/facilities/trails, safe
 routes to school, safe trail crossings
 and educating people about it.

- ophy. and invite
- for input. ore users.







Anoka County Projects

Project Title and Description

Central Anoka County RT, Andover Pedestrian Tur (Reimbursement): Design, engineering, and construct connects/links the regional trail to Bunker Hills Region

Central Anoka County RT, Overpass Construction engineering and construction of a pedestrian bridge of Lakes to Rice Creek Chain of Lakes Park Reserve an

Coon Creek RT, Egret Blvd Trail Construction (Rein and construction of 2000LF of paved trail in City of Co

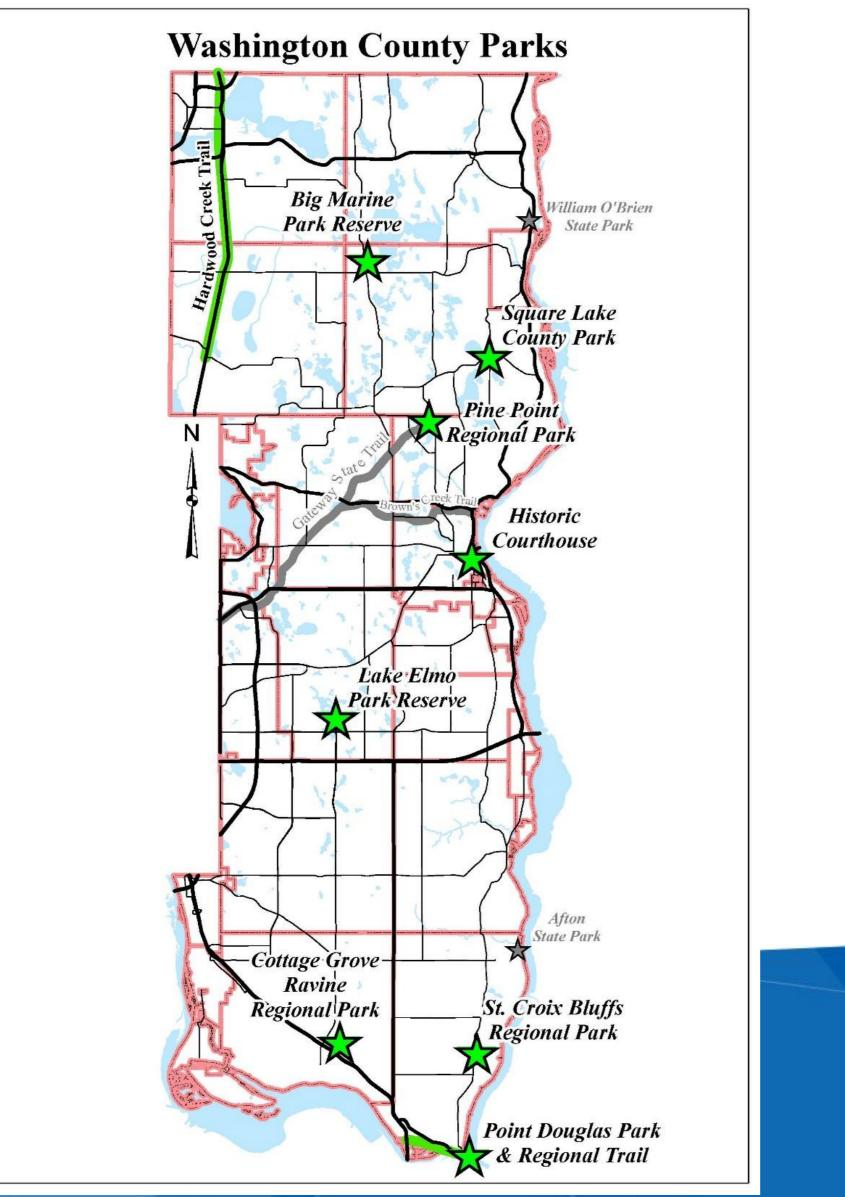
Coon Creek RT, Coon Rapids Blvd Trail Construct construction of 2100LF of paved trail in City of Coon F

Mississippi River RT, Anoka/Ramsey Trail Construengineering and construction of regional trail from City Community Park to Mississippi West Regional Park in Riverfront Regional Park, New Maintenance Facility construction of a new maintenance facility at Riverfror

	Total Allocation: \$2,460,000
	Equity Toolkit
nnel Construction ction of a pedestrian tunnel that nal Park in the City of Andover	Ability, Age
n (Reimbursement): Design, over 35W that connects NE Lino nd Wargo Nature Center.	Ability, Age
imbursement): Design, engineering oon Rapids	Age, Foreign born, Income, National Origi Ability
tion : Design, engineering, and Rapids.	Age, Foreign born, Income, National Origi Ability
uction (Reimbursement): Design, ty of Anoka's Mississippi n the City of Ramsey.	Age, National Origin, Ability
ity: Design, engineering and ont Regional Park.	N/A

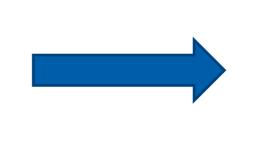


Introducing Washington County



Existing **3 Regional Parks** 2 Park Reserves 2 Regional Trails 1 Spec Rec. Feature

Planned 1 Regional Park **3 Regional Trails**



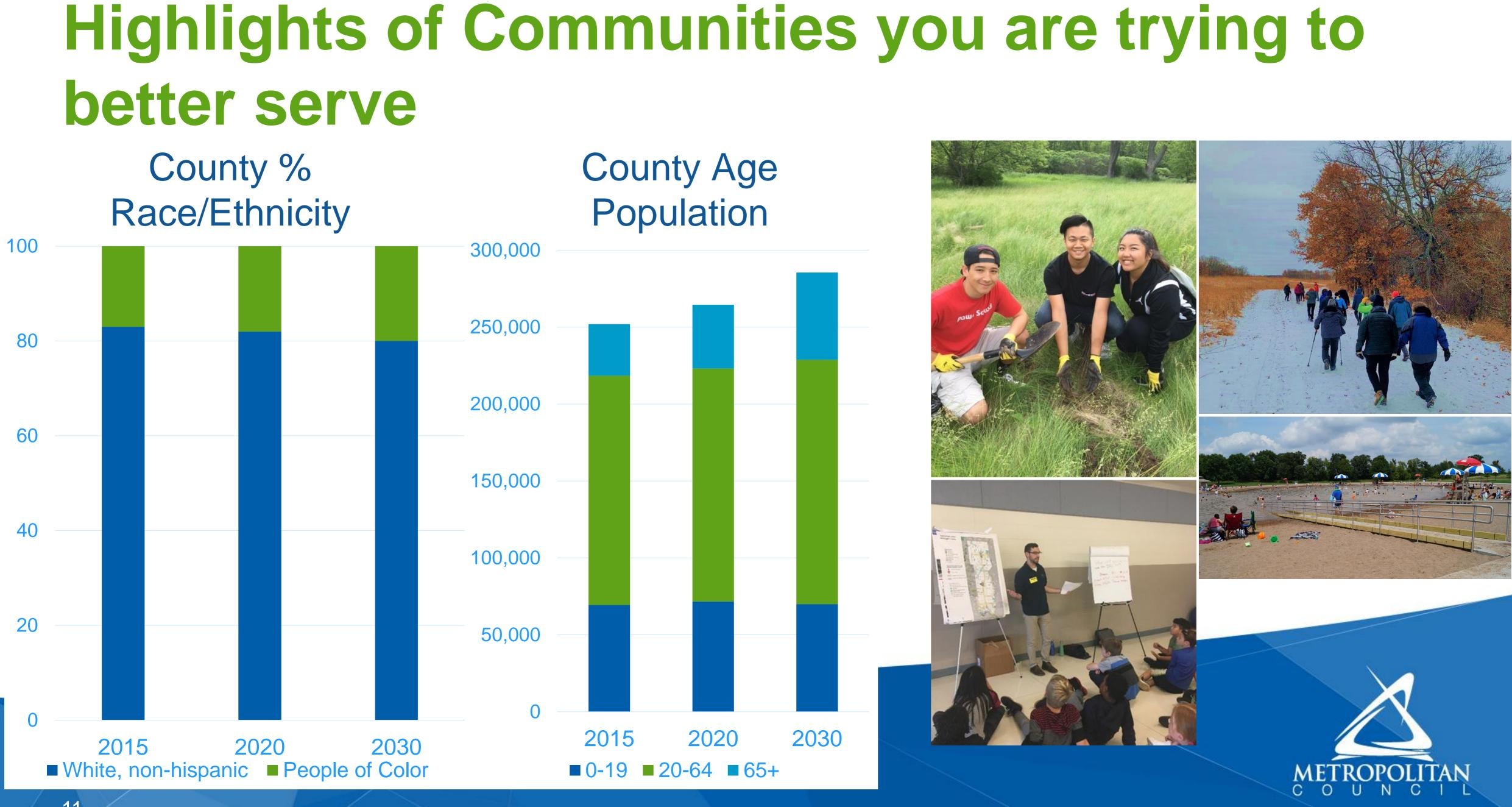
Total: ~ 4,500 acres ~ 1.7 million visitors

Search Corridors **5 Regional Trails**












Community Engagement/Equity Toolkit Learnings or Innovations Pt Douglas RT Trailhead Cen. Greenway RT & LEPR CG Ravine RP Lower Landing





Existing Restroom/Shelt











Washington County Projects

Project Title and Description

Central Greenway Reg. Trail and Lake Elmo Pa

Cottage Grove Ravine Regional Park - Lower La

Point Douglas Regional Trail - Trailhead Improve

	Total Allocation: \$1,610,189
	Equity Toolkit
ark Reserve - Trail Improvements	Ability
anding Facility	Ability, Race
/ements	Ability





Three Rivers Park District



Protecting the last best places: ~27,000 acres protected in perpetuity






Engaging New Visitors: Environmental Ed, Recreation Programming, Community Outreach: \$8 million annual operational investment, 25 % of all FTE's.

The Mission of the Park District is to promote environmental stewardship through recreation and education in a natural resources-based park system

Silverwood's Success: Lessons Learned



Proximity is important







Three Rivers First Tier Initiative





Regional Trails

- Twin Lakes
- Crystal Lake
- Bassett Creek •
- Nine Mile
- Nokomis-Mn River

Bridging Facilities ★

- Centennial Park
- MAC Nature Area
- Sochacki Park
- Schaper Park
- Taft Park

Community Outreach

- 146 Parks on the Go Events in 2018
- 6 days of Parks Expo events
- 18 Explorer camps

Educational Outreach

 332 programmin 2018 at local parks and schools

Community Partners

- AARP
- AVIVO
- Beth El Synagogue
- Bloomington Schools Office of Educational Equity
- Brooklyn Center Community Schools
- Cities of Bloomington, Brooklyn Center, Brooklyn Park, Crystal, Edina, Golden Valley, Hopkins, New Hope, Richfield, Robbinsdale, St. Anthony, St. Louis Park
- CEAP (Community Emergency Assistance Program)
- Dar Al-Farooq Community Center
- · Girl Scouts of River Valley, Hmong Initiative
- Hennepin Tech
- Metro North ABE (Adult Basic Education)
- Success Academy
- Zanewood Recreation Center



Three Rivers Projects

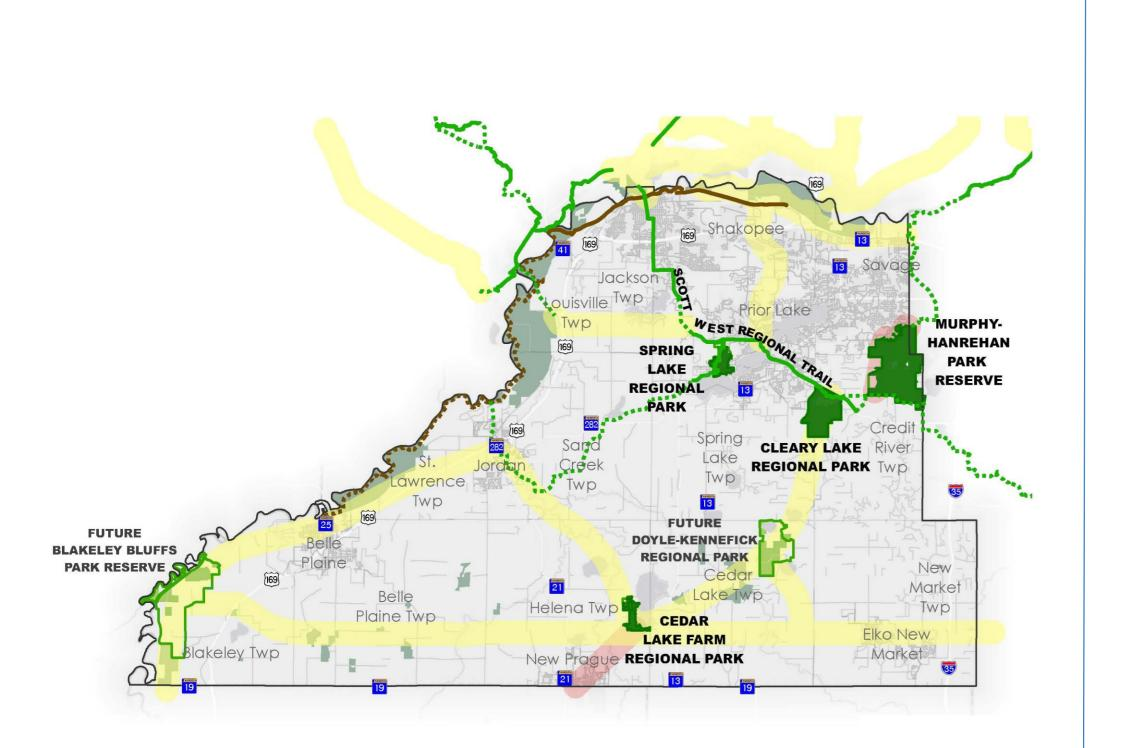
Project Title and Description

Silverwood Special Recreation Feature- Partial A Baker Park Reserve- Campground Electrical Upp Baker Park Reserve- New Shower Building Gale Woods SRF and Crow-Hassan PR- Solar R Minnesota River Bluffs LRT Regional Trail- Overp Lake Independence Regional Trail Resurfacing Luce Line Regional Trail- Boardwalk Redecking Eagle Lake Regional Park- Road and Parking Lo Baker Park Reserve- Roads and Parking Lots Pa

	Total Allocation: \$5,405,277
	Equity Toolkit
Acquisition Reimbursement	Age, Race, Ethnicity, Income
grades	Age, Race, Ethnicity, Ability
	Ability
Roof Installations	N/A
pass Reconstruction	N/A
	N/A
	N/A
ot Mill and Overlay	N/A
avement Management	N/A



Introducing Scott County



Scott County Regional Parks and Trails





- **Balancing of Three Priorities**
 - Protecting habitats and natural spaces for people
 - Expanding regional recreation opportunities



Striving for equity




Highlights of Communities we are trying to better serve

- Age
- Race
- Ability
- National origin
- Income
- Race
- Ethnicity




Highlights of Communities we are trying to better serve



- Age
- Race
- Ability
 - National origin
 - Income
 - Race
 - Ethnicity



Community Engagement/Equity Toolkit Learnings or Innovations







Scott	County	Pro	jects

Project Title and Description

Doyle-Kennefick Land Acquisition

Total Allocation: \$869,915
Equity Toolkit
N/A





Introducing Saint Paul Parks and Recreation

- 179 parks and open spaces, including 6 regional parks and 2 SRFs Over 100 miles of trails, including 3 regional trails
- 25 City-operated recreation centers
- Region's only free zoo
- Recognized by Trust for Public Land as #2 park system in the nation—fourth year in a row
- Park system continues to grow





Serving the diverse communities of Saint Paul

- Income: 1170 individuals participating in 2018 Equity Matters Programming
- Age/Ability: 38,820 free summer meals served
- Race: First-time camping programs in regional parks
- Ability: Sensory-Friendly Mornings at Como Zoo and Conservatory
- National Origin: Foot washing stations in park restrooms
- National Origin: Sepak takraw and tuj lub courts in parks
- Gender Identity: Inclusive restroom policy





Learnings from Lower Landing Master Plan

- Lower Landing Park is along Sam Morgan RT near downtown Improving the park invites the public to the Mississippi River In-depth engagement with the Somali community in downtown

- Input led to specific development concepts in the plan (active recreation, nature trail, design around river)
- Unresolved issues identified for additional study (barrier crossings)





Saint Paul Projects

Project Title and Description

Phalen Regional Park Acquisition Reimbursem acquisition for trailhead facility

Robert Piram Regional Trail Acquisition Reimb eight trail easements for trail construction

Fish Hatchery Trail Reconstruction Design: Begin engineering of stabilization and reconstruction of t

Lower Landing Improvements: Reconstruction of segment to improve access to other park improver

Harriet Island Play Area Replacement: Replace Harriet Island

Phalen Regional Park East Shore Trailhead: Im between Bruce Vento Regional Trail and Phalen R

	Total Allocation: \$3,283,427
	Equity Toolkit
nent: Reimbursement of parcel	N/A
bursement: Reimbursement of	N/A
egin pre-design, design, and trail	N/A
of Sam Morgan Regional Trail ements being constructed	N/A
ement of deteriorated play area on	Ethnicity, age
nprovement of trail connections Regional Park	Age, ability





Introducing Ramsey County

- One of the most densely populated counties in Minnesota
- Parks & Recreation is the largest landowner in Ramsey County
- 21st Century Parks Vision:
 - Take a Residents First approach.
 - Engage in authentic and constructive community dialogue with underrepresented communities.
 - Be nimble and responsive.
 - Advance racial and health equity. •
 - Ensure excellence in all that we provide.











Highlights of Communities you are trying to better serve

18% People of Color in Ramsey County, 21% use parks and trails

Rich diversity of user groups:

- Metropolitan Area Agency on Aging, Hmong Minnesota Senior Center



Knyaw Baptist Church (Karen), Hmong American Partnership, Eritrean Muslim Community of Minnesota, Hmong College Prep Academy, First Hmong Baptist Church, and Tibetan American Foundation of MN Minnesota Brain Injury Alliance, East Side Neighborhood Services, Minnesota Stroke Association, Spina Bifida Assoc of MN, PeaceMaker MN, MN Deaf Blind Project, and Williams Syndrome Association.





Community Engagement/Equity Toolkit Learnings or Innovations

- Used Met Council tools & tools shared at Met Council meetings to shape toolkit
- Toolkit provided our Racial Equity Committee a chance to think through the development process with our planning department.





Ramsey County Projects

Project Title and Description

Long Lake Regional Park: Phase 2 building, site throughout Long Lake Regional Park, including de and contingencies.

	Total Allocation: \$2,129,239
	Equity Toolkit
e and infrastructure improvements esign, engineering, construction	Age, Race, Ethnicity, Income, National Origin, Ability







Introducing the Minneapolis Park and **Recreation Board**

- Founded in 1883 as an independent park district
- Consistently rated as one of the top park systems in the nation by TPL
- Includes many of the most visited regional parks and the most visited parks in the entire state
- Developed the first equity-focused data-driven CIP in the nation, which applies to selection of capital projects in neighborhood AND regional parks Regional parks in areas of lower wealth, higher density, and high populations of people of
 - color are prioritized
 - "Incomplete" regional parks (Above the Falls and Missing Link) collectively receive 25% of all capital funding annually until complete





Highlights of Communities you are trying to better serve

- Minneapolis ranks high compared to other implementing agencies in many race/ethnicity categories (by percentage)
 - The highest percentage of blacks/African-Americans (18.4%)
 - The highest percentage of Latinx people (9.6%)
 - The 2nd lowest percentage of whites (60.4%)
- Minneapolis has the 2nd lowest overall average household earnings among IAs, and the largest percentage of people earning less than \$20,000/year
- Several Minneapolis regional parks are immediately adjacent to areas with extremely low incomes (in the 0-20 percentile) and higher percentage of foreign born persons (some areas greater than 50%)
 - North/Northeast Minneapolis (Above the Falls, Missing Link, Wirth Park, Victory, Shingle)
 - Cedar-Riverside, Phillips, Elliot Park (Mississippi Gorge, Central Mississippi)









Community Engagement/Equity Toolkit Learnings or Innovations

- The areas of Minneapolis that lack access to water-based recreation are the same <u>areas</u> that have lower incomes and higher non-white and/or foreign born populations
- MPRB is prioritizing regional park investments in parks in these areas: Mississippi Gorge, Above the Falls, and the Missing Link
- The "incompleteness" of Minneapolis's system is the critical equity consideration, when considering race and income/wealth
- Recent community engagement has led to new park designs:
 - Cedar-Riverside residents actively involved in design for upper Gorge (Riverside and **Bohemian Flats**)
 - ATF Master Plan engaged lower income north and northeast residents







Minneapolis Park and Recreation Board Projec

Project Title and Description

Above the Falls RP, Hall's Island and Graco Pa implementation of Hall's Island bridge, boardwalk,


Mississippi Gorge RP Implementation: Design, improvements for Mississippi Gorge Regional park engaged master plan.

Nokomis-Hiawatha RP Implementation: Implem park, including new trail construction around Lake

Example: Brief overview of your 2020 Bonding project proposals

cts	Total Allocation: \$5,280,768
	Equity Toolkit
ark: Design, engineering, and , trails, and facilities.	Race, Ethnicity, Income, Ability
, engineer and implement park k, based on new community-	Race, Ethnicity, National Origin, Ability
nentation of master plan throughout e Hiawatha.	Age, Ability





Dakota County Parks

Increasing use

• Over 2.1M visitors (60% growth over 3 years)

Timely planning and improvements


- All MPs updated by 2021
- Implementation within 2 years
- Integration of NR, VS, Interp, and O&M

Restoring natural resources

- 1,348 acres restored
- 1,371 acres under active restoration or stabilization (58% of system in total)

Focus on inclusion

- Outreach Coordinator
- Awareness and Promotion Plan





Increasing Service to the Underserved

Systemwide Research Findings

- Higher than expected interest in programs and events
- Lack of awareness of parks and greenways
- Desire for different and relevant services and facilities

Dakota County Response

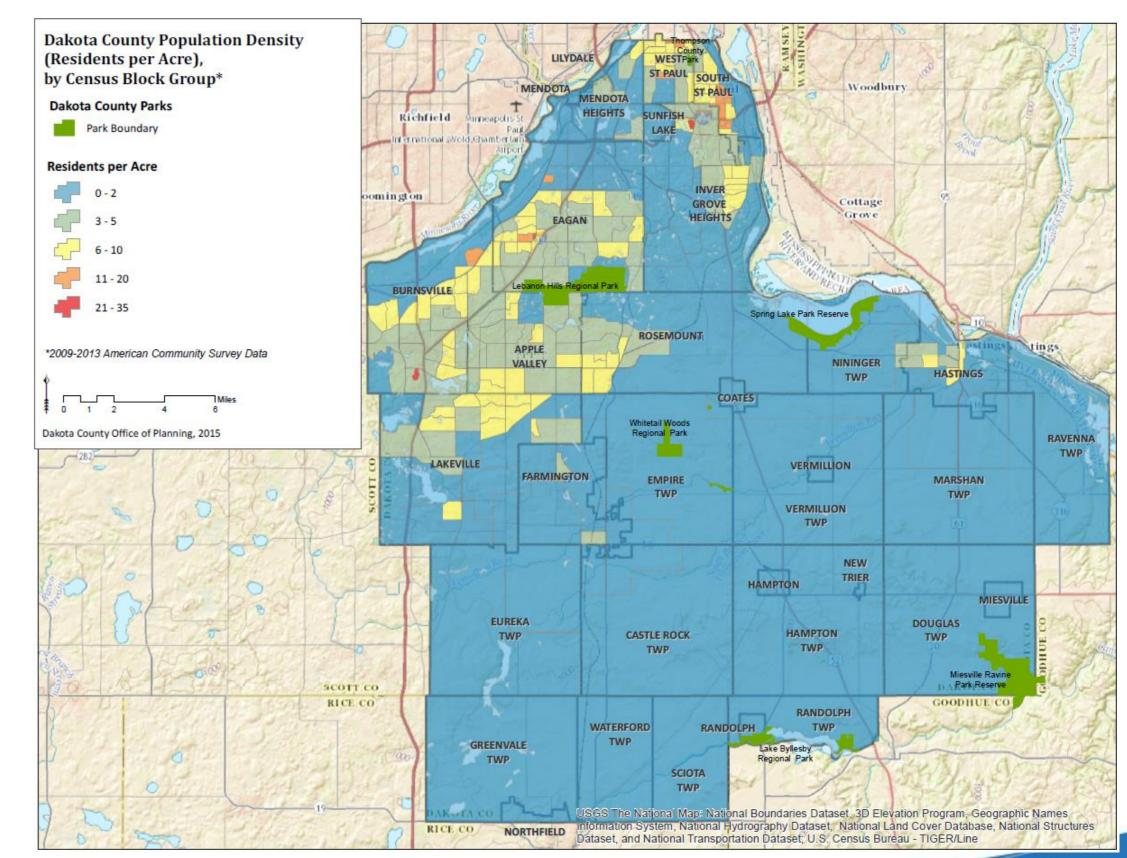
- Increase in events (5 to 14)
- Increase in school programs (2,600 more students)

Spring Lake Park Reserve Planning

- Master Plan update 2019-2020
- Potential to better serve all populations, especially: -Mobility Impaired -Rural -Limited Transportation -Youth -Older -Native / Indigenous












Engagement & Equity Innovations

Equity, Inclusion, & Access – Key Planning **Principles**

- Connect (new) users to park resources
- Leverage Mississippi River Greenway
- Design for physical spaces and design for stories
- Use interpretation as a platform for narratives, not as an authority on them
- Focus on absent or misrepresented messages

Ongoing Engagement Focus


- Dakota people
- Local landowners
- Youth
- Interaction between nature and culture



The Sorg Pot

approximately 2,400 - 1,700 years ago. The nearly 20-inch-tall pot was decorated by pressing reeds and cord or net into the soft its hidden stories.

ore it was fired in an earth kiln; the






Dakota County Projects

Project Title and Description

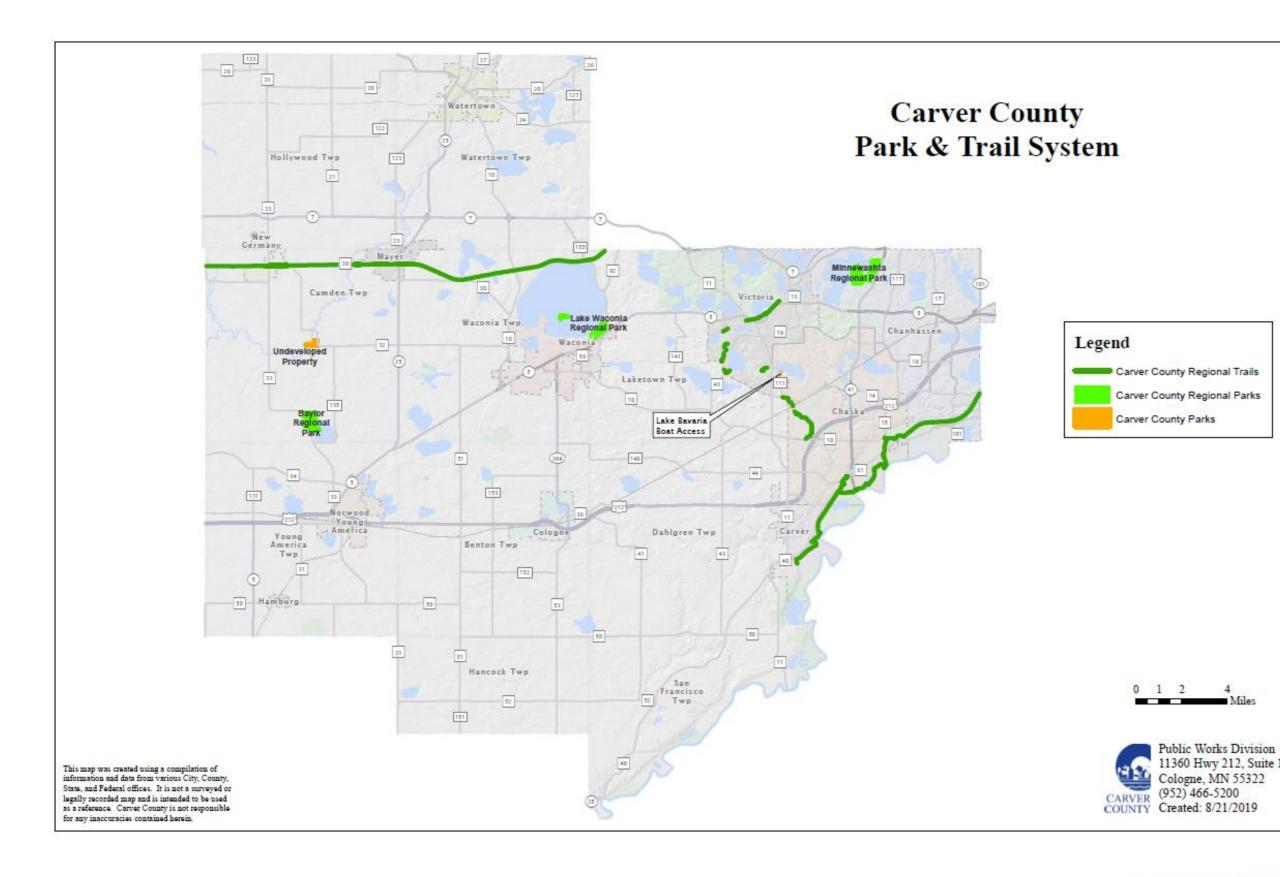
Spring Lake Park Reserve Master Plan Improve research, engagement, restoration, construction, a administration for master plan improvements to rehistoric- and culturally significant sites and facilities throughout the park reserve.

	Total Allocation: \$2,560,682
	Equity Toolkit
ements: Design, engineering, and construction ecreational areas and facilities; es; and natural resources	Age, Race, Ethnicity, Income, National Origin, Ability





Carver County



Carver County Parks and Trails System

- Developing System
 - 3 Regional Parks
 - 3 Regional Trails
 - 2 County Parks
 - 930 acres
 - 14 FTES (Includes Seasonal Staff)
 - 102,000 Population





Highlights of Communities you are trying to better serve

- As the fastest growing Metro. County, Carver County has the highest percentage of youth ages 5-18 years old
 - Collaborative partnerships
 - Outdoor recreation programing
 - Provide affordable and attractive programs
- December 1, 2019
 - Eliminating Park Entrance Fees





Community Engagement/Equity Toolkit Learnings or Innovations

- Carver County is laying the ground work for future generations
 - Land acquisition focused
 - Lake shore property
 - Services all demographics









Carver County Projects

Project Title and Description

Lake Waconia Regional Park Land Acquisition Reim

Example: Brief overview of your 2020 Bonding project proposals



	Total Allocation: \$737,864
	Equity Toolkit
nbursement	Age

Introducing City of Bloomington

Regional Park



Bloomington has nearly 100 local parks and is home to Hyland-Bush-Anderson





Serving all people of Bloomington

- ethnicity, race, ability and income
- well as recently structured a Community Outreach division for the City
- Primarily have been focusing on lower income families and non-white communities

Bloomington's population has been evolving to include a diverse range of age,

Bloomington has hired a Community Outreach Coordinator specific to parks, as





Community Engagement/Equity Toolkit Learnings or Innovations

- restroom is important to new and current park users

Changing restrooms from shared, gender specific, to individual, gender neutral and ADA accessible rooms after community and staff discussion of equity

Through Met Council research, we know having a functioning and comfortable





City of Bloomington Projects

Normandale Lake Restrooms and Maintenance (restroom building & maintenance garage south of the restrooms that meet ADA requirements and new maintenance building.

	Total Allocation: \$653,043
Garage Replacement: Replace	Age, Race, Ethnicity,
the Chalet Rd parking lot with new	National Origin,
aintenance/trash/recycling	Ability



