



Webinar Series for Comprehensive Plan Updates

Local Plans, the RBTN, and Regional Trails

Presented by Steve Elmer and Jan Youngquist October 13, 2016



Introduction

- Transportation Policy Plan defines the Regional Bicycle Transportation Network (RBTN)
- Regional Parks Policy Plan includes the region's vision for a system of Regional Trails







Outline

- Regional Bicycle Transportation Network (RBTN)
- Regional Trails System Planning
- Comparison of RBTN and Regional Trails
- RBTN & Regional Trails in Local Comp Plans
- Other Planning Efforts & Resources







Regional Bicycle Transportation Network Background & Characteristics









Regional Bicycle Planning Roles

- Develop regional policy through Transportation Policy Plan
- Coordinate with local agencies on RBTN implementation
- Identify & address opportunities and conflicts
- Ensure connectivity/continuity in bikeways crossing between jurisdictions









Regional Bicycle System Study

Project Advisory Committee

- Met Council/MnDOT
- Counties, cities & parks
- Bike/transit advocates
- University of Minnesota

Community Engagement

- Suburban "Listening Sessions"
- Public workshops/open houses
- On-line route preference tool









Regional Bicycle Corridor Guiding Principles

- 1. Overcome physical barriers & eliminate gaps
- 2. Facilitate safe and continuous trips to regional destinations
- 3. Function as arteries to connect regional destinations to the transit system
- 4. Accommodate a broad range of cyclist abilities/preferences
- 5. Integrate and/or supplement existing and planned infrastructure
- 6. Provide opportunities to increase bicycle mode share







Regional Bicycle System Study

Bicycle Corridor Analysis Factors:

- Existing/future population density
- Connectivity to regional destinations
- Regional & sub-regional job & activity centers
- Bicycle travel demand
- Connectivity to regional transitway stations and bus transit centers
- Regional system balance and social equity









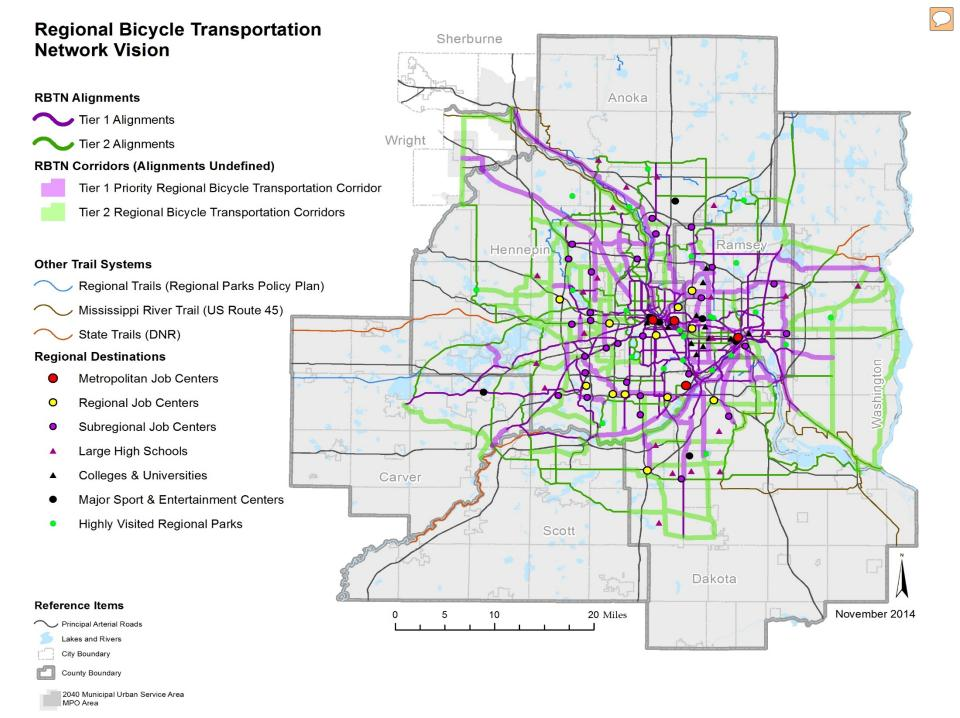
Purpose of the RBTN

- Establish an integrated/seamless network of on- and off-street bikeways
- Provide vision for a "backbone" arterial network for daily bicycle transportation
- Encourage cities, counties, parks agencies, and the state to plan and implement future bikeways









Regional Bicycle Transportation Network

RBTN Alignments

- Align w/existing or planned trails or on-street bikeways
- Include Tiers 1 & 2

RBTN Corridors

- Indicate existing or potential high transportation demand
- Mid & long-range connections to & between regional destinations
- Where specific alignments have not been designated
- Include Tiers 1 & 2







Regional Trails System Planning












Regional Trails System Planning

Met Council Roles:

- Develop policy via Regional Parks Policy Plan
- Identify which trails in the metro area are designated as "regional"
- Review and approve regional trail master plans
- Provide funding assistance for acquisition and development of regional trail corridors









Regional Trails System



Mississippi River Regional Trail—Anoka County

- 40 regional trails
- Link regional parks, park reserves, and trails
- 360 miles open to the public
- Multi-use: walking, biking, inline skating, commuting







Regional Trails

Destination Trails

- Connect regional parks and trails
- Wide corridors located near high quality natural resources and water

Trail itself is a destination

Minnehaha Parkway Regional Trail— Minneapolis Park & Recreation Board

Linking Trails

- Primary intent to connect regional parks and trails
- 10 foot wide trail with 3 foot wide clear zones
- At least 1.5 mile spacing between parallel trails

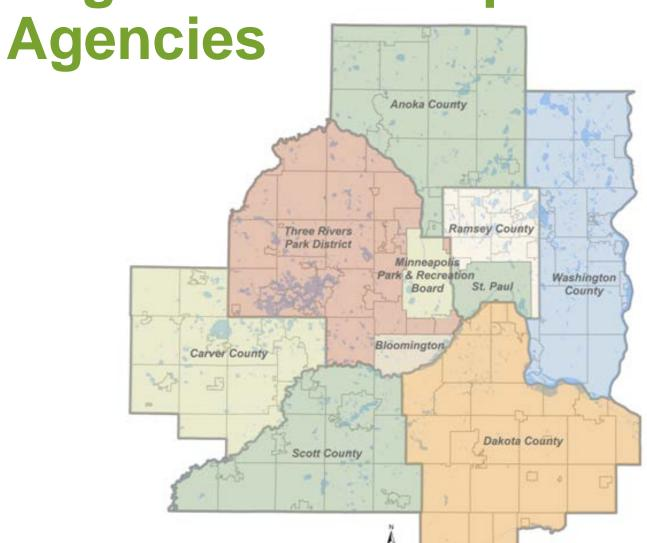


Highway 96 Regional Trail— Ramsey County





Regional Park Implementing











Regional Park Implementing Agency Roles

- Develop master plans for regional trails
- Acquire land, develop, and rehabilitate regional trails
- Operate and maintain the regional system
- Coordinate with local communities



Mississippi River Regional Trail— Dakota County










Regional Trail Master Plans

- Developed by regional park implementing agencies
- Master plans identify:
 - —General trail alignments
 - —Land acquisition needs
 - —Cost estimates
- Approval by Met Council
 - —Eligible for regional parks funding
 - Trail alignments acknowledged in comp plans









Regional Trails

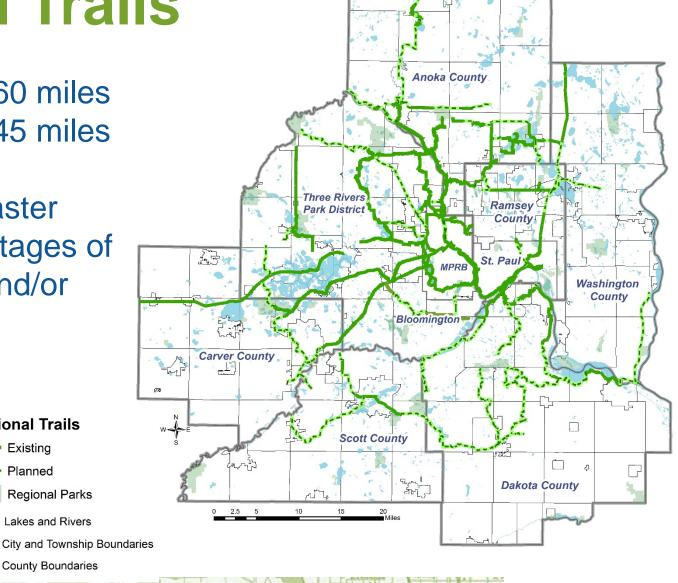
Existing—360 miles

Planned—145 miles have Council approved master plan and in stages of acquisition and/or development

Regional Trails

Existing Planned

Regional Parks Lakes and Rivers











- Rum River Regional Trail
- City of Anoka to Isanti County
- Existing and planned segments
- Linking and destination trail











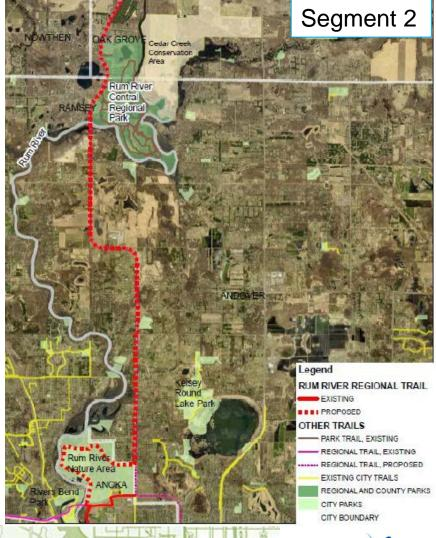


Anoka County PARKS & RECREATION

Open Spaces in Nearby Places









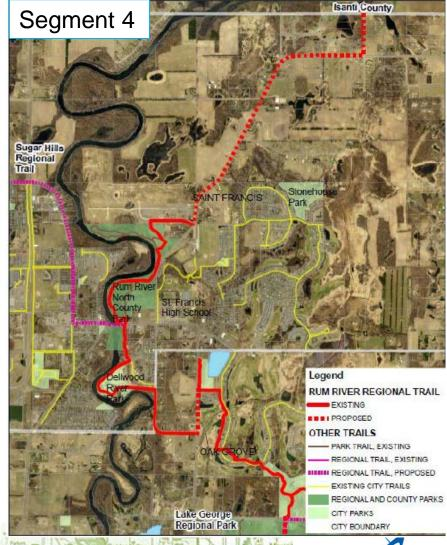




Anoka County PARKS & RECREATION

Open Spaces in Nearby Places





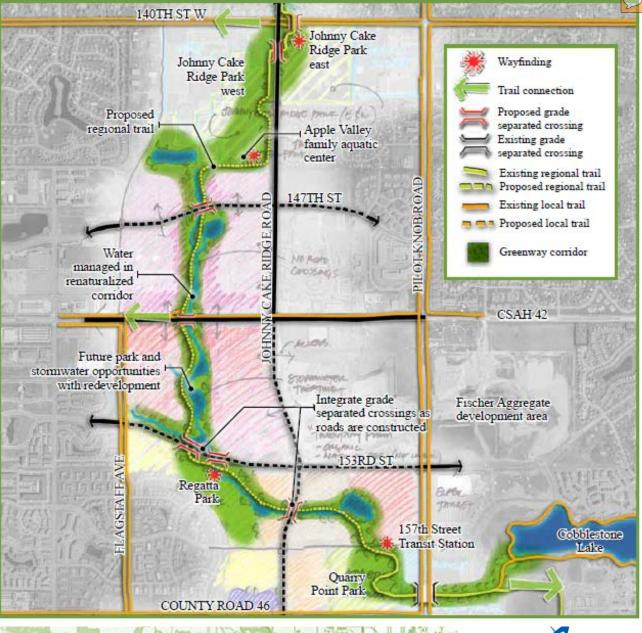




North Creek Regional Trail— Dakota County

North Creek Greenway

MASTER PLAN

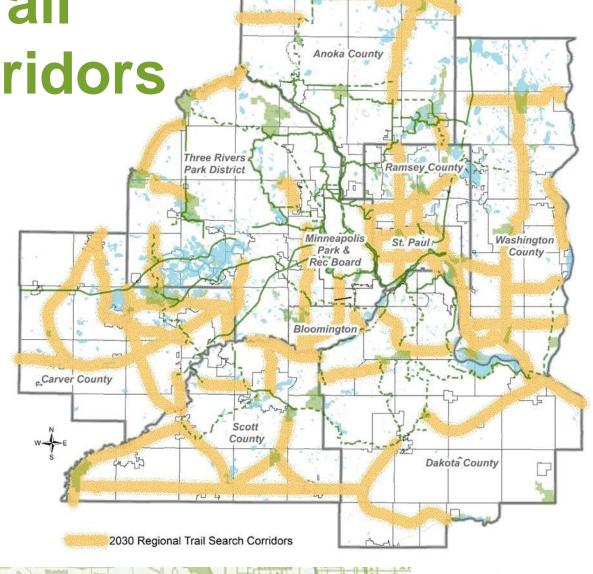






Regional Trail
Search Corridors

- 500 miles
- Connect regional parks and trails
- Alignments to be planned in future
- Include "proposed" trails from 2030 RPPP





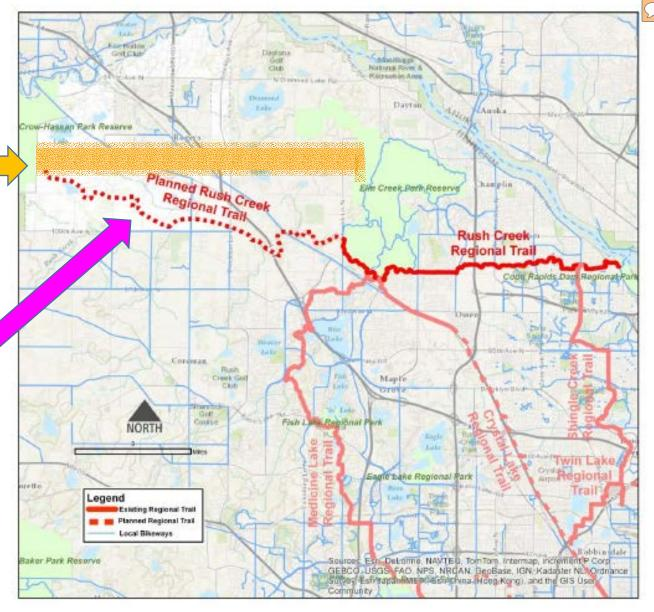




Regional Trail
Search Corridor
(from 2030
Regional Parks
Policy Plan)

Subsequent Planned Alignment





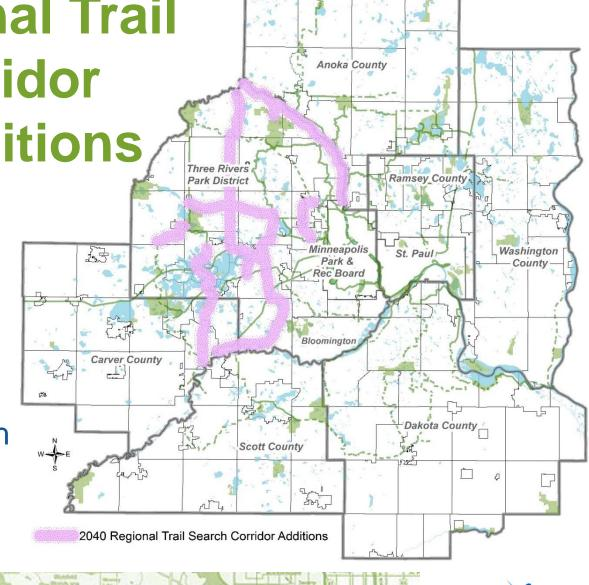






2040 Regional Trail
Search Corridor
System Additions

- 111 miles
- Connect regional parks and trails
- Alignments to be planned in future
- Added to system with 2040 RPPP









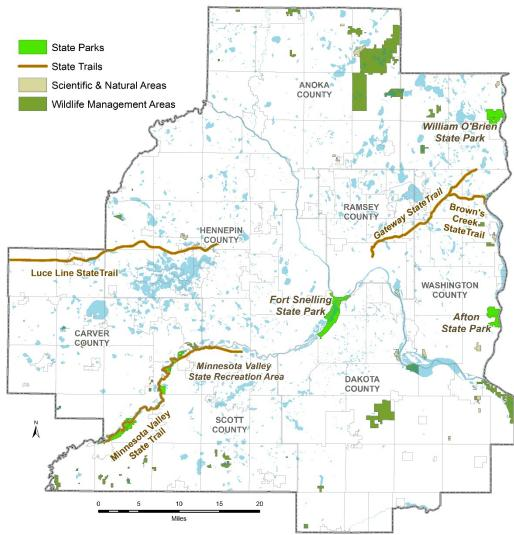
State Trails in the Metropolitan Area



Luce Line State Trail—MN DNR



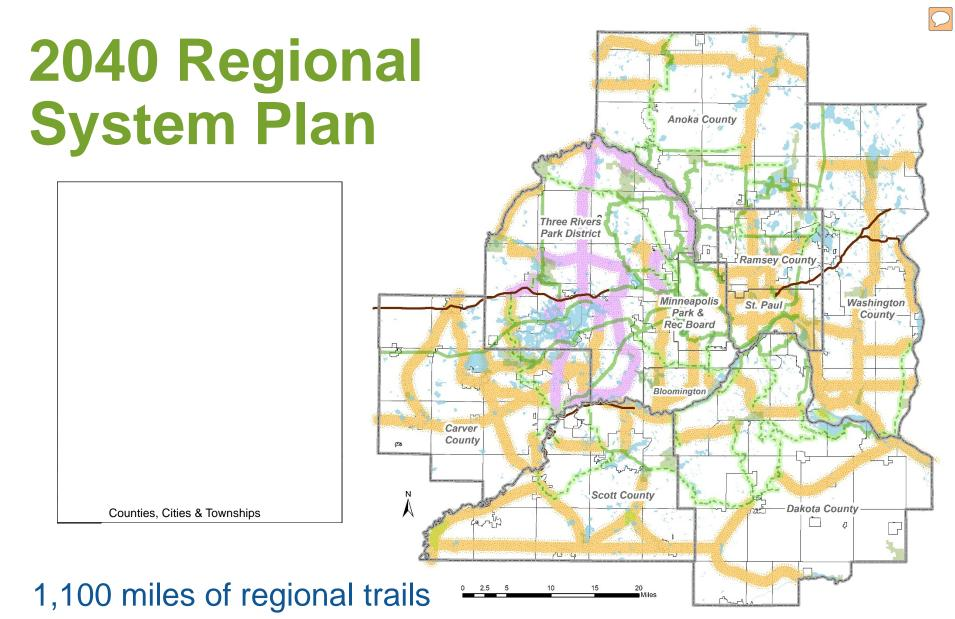
Brown's Creek State Trail—MN DNR















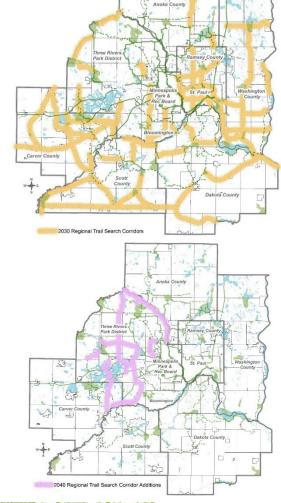


 \bigcirc

Key Changes in 2040 Regional Parks Policy Plan

 All proposed regional trails identified as regional trail search corridors

 New 2040 Regional Trail Search Corridor System Additions










\bigcirc

RBTN & Regional Trails Comparison













RBTN/Regional Trails Comparison

	RBTN	Regional Trails System
Facility Type	On-street bikeways and off-road trails	Primarily off-road trails
Character	Directness of route valued over aesthetics	Aesthetics valued over directness of route
Connections	Regional destinations	Regional parks and trails
Mode	Biking	Biking, walking, inline skating
Constructed/ Operated By	Cities and counties	Regional park implementing agencies
Future Alignments	Must be within and along RBTN corridors	Not required to be within regional trail search corridors





RBTN & Regional Trail Overlap

Regional Bicycle Transportation Network (RBTN) Corridors

Regional Bicycle Transportation Corridors

Regional Trail System

 \sim

Regional Trails (Regional Parks Policy Plan)

Planned Regional Trails

Regional Destinations

- Major Job & Activity Centers
- Regional Job & Activity Centers
- Subregional Job & Activity Centers
- Large High Schools
- ▲ Colleges & Universities
- Major Sport & Entertainment Centers
- Highly Visited Regional Parks

DRAFT

Reference Items

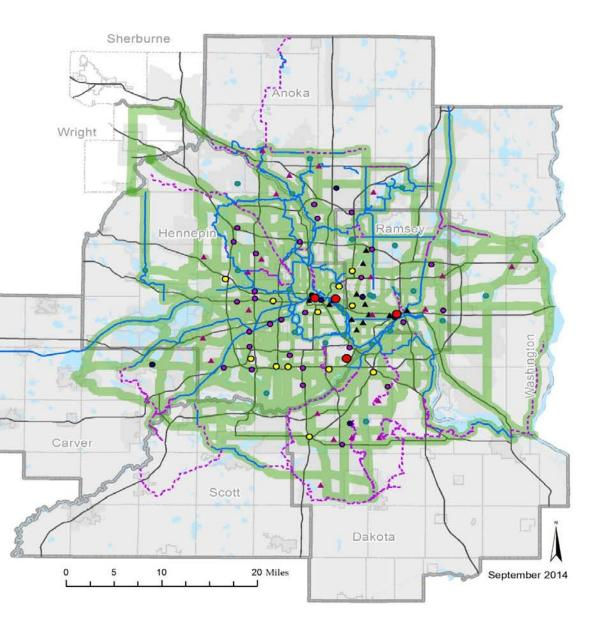
Principal Arterial Roads

Lakes and Rivers

City Boundary

County Boundary

2040 Municipal Urban Service Area MPO Area





Transportation Funding for RBTN Facilities

- Local funds support on-road bikeways/off-road trails
- MnDOT funds applied to on and off-road bikeways
- Implemented with federal transportation funds (Regional Solicitation)
- Regional trails also eligible if tied to a transportation purpose
- RBTN bikeways given priority in Regional Solicitation









Funding for Regional Trails

- Implemented with Federal, State, Met Council, and Local Funds
- With a Council-approved master plan, a regional park implementing agency is eligible for funding from the Council
 - Park Acquisition Opportunity Fund
 - Regional Parks Capital Improvement Program
 - Parks and Trails Legacy Fund



Sam Morgan Regional Trail— Saint Paul









RBTN & Regional Trails in Local Comp Plans











Comprehensive Plan Requirements: Regional Trails

 Describe, map and label all existing/planned regional trails and regional trail search corridors



Make sure to use up to date mapping in your comprehensive plan









2030 Comprehensive Plan



Regional System

The City is fortunate to have two regional trails that loop through the City and extend for miles east and west. The Cedar Lake LRT Regional Trail stretches from Hopkins to the Midtown Greenway in Minneapolis. The North Cedar Lake Regional Trail starts at Highway 169 and Excelsior Boulevard (intersecting with the Cedar Lake LRT) and connects to downtown Minneapolis. Both trails link up with the celebrated Minneapolis Grand Rounds Scenic Byway that encircles most of Minneapolis with 50 miles of off-street trails.

A possible third future regional trail is being studied by Three Rivers Park District. It would follow the Canadian Pacific (CP) railroad corridor and could stretch from the Minnesota River in Bloomington to Hopkins.

The regional trail system is the backbone of the City's bicycle system. It also provides great recreational walking/jogging routes. The regional system has the highest level of use and is the highest priority for snow removal and other maintenance of the pedestrian and bicycle systems.



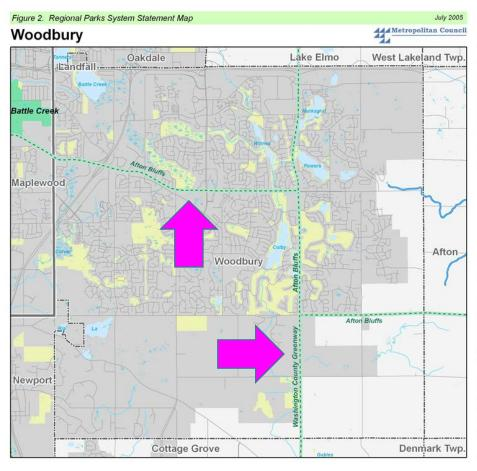




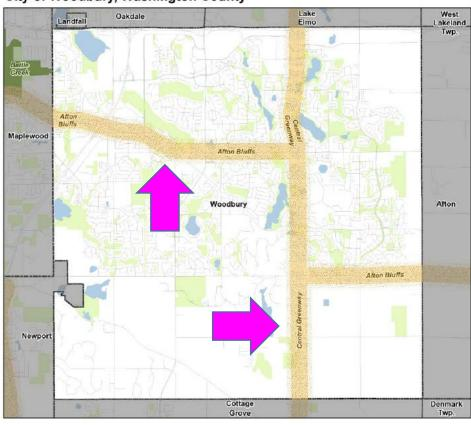


Change in Trail Mapping Example





Regional Parks System City of Woodbury, Washington County



2030 System Statement Proposed trails

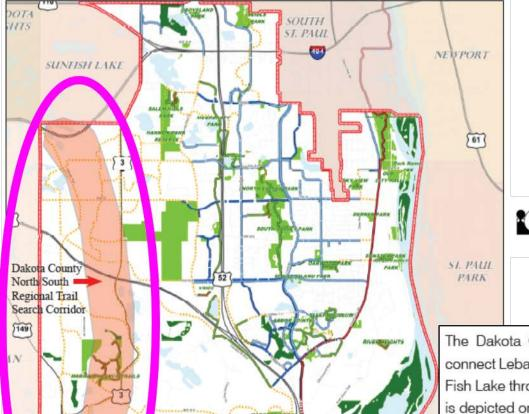
2040 System Statement Regional trail search corridors











Regional Trail Search Corridor Example



The Dakota County North/South Regional Trail search area is shown to connect Lebanon Hills Regional Park to the South Urban Regional Trail to Sun Fish Lake through Inver Grove Heights. A potential route for the regional trail is depicted on the trail master plan and the City should work with the County to develop this regional trail as development happens in the NW area.

2030 Comprehensive Plan



2030 Comprehensive Trail Plan



Բթարթehensive Plan Requirements: Regional Trails

- If there are no regional trails in your community, state that fact in your comprehensive plan
- Describe, map, and label the State trails that are located in your community



Minnesota Valley State Trail— Minnesota DNR



Gateway State Trail— Minnesota DNR





Comprehensive Plan Requirements: Regional Trails

- Depict parcels that are part of regional trail corridors with a land use of "Park" on your Existing Land Use Map
- Guide these parcels with a land use of "Park" on your Future Land Use Map



Rice Creek North Regional Trail—Ramsey County







Comprehensive Plan Requirements: Regional Trails

Planned Land Use Residential (up to 4 units/acre) Residential (4 - 8 units/acre) Rice Creek North Regional Residential (8 - 20 units/acre) **Trail Corridor** High Density Senior Residential Office County Road J W County Road J W Commercial Poplar Mixed Use picture Business Park Rice Creek Tower Light Industrial Institutional Park Recreational Open Space County Road I W



2030 Comprehensive Plan



Natural

Railroad

Open Water





Comprehensive Plan Considerations: Regional Trails

- Collaborate with regional park implementing agency staff
- Plan local trail connections to regional parks and trails
- Coordinate with adjacent communities in planning for local trails that cross jurisdictional boundaries







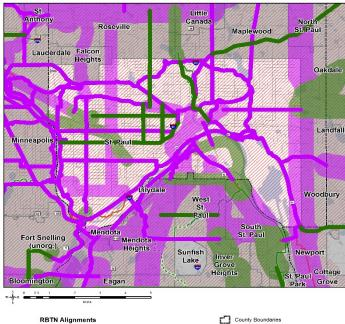




Comprehensive Plan Requirements: RBTN

- Map how RBTN corridors & alignments relate to your city's existing/planned trails & on-street bikeways.
- Highlight local bikeway segments that run within, or intersect with, RBTN corridors, or follow in line with or intersect an RBTN alignment.

Regional Bicycle Transportation Network (RBTN) City of St Paul, Ramsey County















Comprehensive Plan Requirements: RBTN

- Show the Tier 1/Tier 2 designations for all RBTN corridors & alignments.
- Show all regional employment clusters and activity centers identified on the official RBTN map.
- Analyze need for bikeway connections to remove major *physical barriers* on RBTN/local networks.









RBTN Corridors & Alignments

Designation of RBTN Alignments within RBTN Corridors

- For a proposed designation, highlight alignment on RBTN map and note in text that alignment is "proposed for RBTN designation."
- These local bikeway segments must fall within and run along the directional orientation of the RBTN corridor









RBTN Corridors & Alignments

Refinement of RBTN Corridors or Alignments

Two ways to propose Corridor or Alignment refinements:

- Coordinate with Council staff for inclusion in draft TPP Update, or
- Propose in local Comp Plan for later Council adoption via TPP amendment or update.







\bigcirc

Other Considerations

Application of RBTN Guiding Principles:

1. Explore need to eliminate physical barriers and system gaps










\bigcirc

Other Considerations

Application of RBTN Guiding Principles:

2. Facilitate safe & continuous trips to regional destinations










Application of RBTN Guiding Principles:

3. Plan to accommodate a broad range of cyclist abilities and preferences












Application of RBTN Guiding Principles:

4. Integrate and/or supplement existing& planned infrastructure









Application of RBTN Guiding Principles:

5. Improve opportunities to increase bicycle mode share









Application of RBTN Guiding Principles:

6. Consider opportunities to enhance economic development through bikeway planning









Other Regional Planning Efforts & Resources





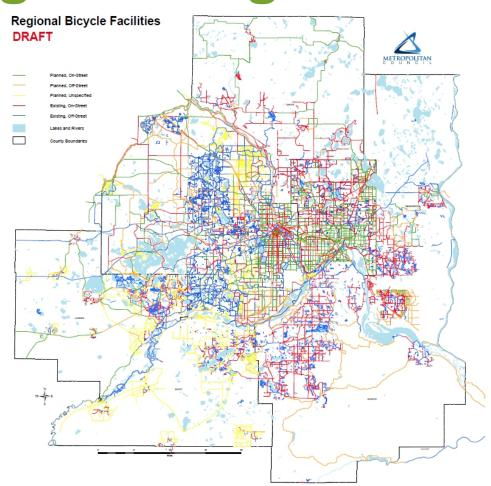




Council Ongoing Planning Efforts

Regional Bicycle System Inventory

- Met Council compiling a regional dataset
- Data assembled from cities by each of seven counties
- Regional attributes have been applied
- Roll-out in early 2017











Council Ongoing Planning Efforts

Regional Bicycle Barriers Study

- 9-month regional study just starting
- Will analyze the region's physical barriers to bicycling
- Will develop a ranked list of potential barrier crossing improvement sites, including six demonstration sites for concept development











Resources



http://metrocouncil.org/Handbook.aspx



http://www.metrocouncil.org/Handbook/PlanIt.aspx



https://gisdata.mn.gov/





Questions?

Steven Elmer, AICP, Planning Analyst Steven.Elmer@metc.state.mn.us

Jan Youngquist, AICP, Planning Analyst Jan. Youngquist@metc.state.mn.us





Upcoming Events

Housing Requirements Discussion

Presented by Lisa Barajas Thursday, October 27, 2016

Comprehensive Planning for Solar Energy Systems

Presented by Eric Wojchik and Brian Ross Thursday, November 10, 2016

Economic Data – What's out there (and How can it Enhance the Comp Plan)

Presented by Todd Graham Thursday, December 1, 2016

