

Application 04786 - 2016 Multiuse Trails and Bicycle Facilities 05285 - Prospect Park Trail Regional Solicitation - Bicycle and Pedestrian Facilities Status: Submitted Submitted Date: 07/15/2016 12:53 PM **Primary Contact** Mr. S Yuzna Jack Name:* Salutation First Name Middle Name Last Name Title: Bridge Engineer **Department:** Public Works Email: Jack.Yuzna@minneapolismn.gov Address: 350 South 5th Street RM 203 City Hall Minneapolis 55415-1390 Minnesota City State/Province Postal Code/Zip 612-673-2415 Phone:* Phone Ext. Fax: Regional Solicitation - Bicycle and Pedestrian Facilities What Grant Programs are you most interested in?

Organization Information

Name: MINNEAPOLIS,CITY OF

Jurisdictional Agency (if different):

Organization Type: City

Organization Website: http://www.ci.minneapolis.mn.us/

Address: DEPT OF PUBLIC WORKS

309 2ND AVE S #300

MINNEAPOLIS Minnesota 55401

City State/Province Postal Code/Zip

County: Hennepin

Phone:* 612-673-3884

Ext.

Fax:

PeopleSoft Vendor Number 0000020971A2

Project Information

Project Name Prospect Park Trail

Primary County where the Project is Located Hennepin

Jurisdictional Agency (If Different than the Applicant):

The objective of the Prospect Park Trail project is to utilize an abandoned railroad bridge crossing I-94 providing internal circulation and connectivity within the Prospect Park Neighborhood, as well as improve access between nearby existing pedestrian and bicycle corridors. I-94 is a major pedestrian barrier that bisects the southern portion of the Prospect Park Neighborhood, a historic neighborhood within the University of Minnesota (U of M) community. To cross I-94 today, pedestrians and bicyclists must utilize nearby roadway bridges that carry high traffic volumes and are often congested. The Prospect Park Trail project will include a new 0.4 mile (12'wide) off-road multi-use trail connection from 27th Ave SE across I-94 to Franklin Ave SE and will provide a safer, dedicated route for non-motorized commuters, as an alternative to existing high traffic roadway bridges.

Brief Project Description (Limit 2,800 characters; approximately 400 words)

Recent abandonment of a section of railroad track, including the overpass over I-94, prompted the City of Minneapolis to initiate active conversations with the Soo Line/Canadian Pacific Railroad Company in interest of acquiring right-of-way needed to construct the trail connection (see attachment for status of discussions). With the timing of abandonment, nearby development occurring and existing pedestrian demand in the area, the city views the Prospect Park Trail project as an otherwise unseized opportunity to bridge the segmented Prospect Park Neighborhood and its connections to the U of M and downtown. Supporting the mindset of seizing such opportunity, this project will be highlighted by the Secretary of Transportation in discussions of Ladders of Opportunity in an upcoming seminar, and given national recognition.

Prospect Park residents enjoy its urban village feel

where it is easy to walk to work, recreation, shopping, and community events. The neighborhood is already home to an extensive pedestrian and trail system that connects where people live and work to Luxton Park and Recreation Centers, Tower Hill Park and Witch's Hat Water Tower, many green spaces, Pratt Elementary School and the U of M. The I-94 freeway separates residents living to the north from downtown Minneapolis and residents living to the south from the U of M campus.

Project Benefits:

- -Off-road multi-use trail removes non-motorized travelers from high traffic roadways
- -Connects between severed portions of a med/high density residential area
- -Improved neighborhood connections to downtown Minneapolis, U of M campus and surrounding amenities
- -Grade-separated, off-road connection within a Tier 1 Regional Bikeway Transportation Network
- -Direct connection to Metro-Transit bus routes on Franklin Ave SE
- -Connects to the East River Parkway Trails along the Mississippi River by existing pedestrian facilities.

Include location, road name/functional class, type of improvement, etc.

<u>TIP Description Guidance</u> (will be used in TIP if the project is selected for funding)

Project Length (Miles)

Off-road trail for peds and bikes between 27th Avenue SE, across I-94, and Franklin Avenue SE

0.34

Project Funding

Are you applying for funds from another source(s) to implement

this project?

No

If yes, please identify the source(s)

Federal Amount \$2,140,800.00

Match Amount \$535,200.00

Minimum of 20% of project total

Project Total \$2,676,000.00

Match Percentage 20.0%

Minimum of 20%

Compute the match percentage by dividing the match amount by the project total

Source of Match Funds City of Minneapolis Funds

A minimum of 20% of the total project cost must come from non-federal sources; additional match funds over the 20% minimum can come from other federal

Preferred Program Year

Select one: 2020

For TDM projects, select 2018 or 2019. For Roadway, Transit, or Trail/Pedestrian projects, select 2020 or 2021.

Additional Program Years: 2017, 2018, 2019

Select all years that are feasible if funding in an earlier year becomes available.

Project Information

County, City, or Lead Agency City of Minneapolis

Zip Code where Majority of Work is Being Performed 55414

(Approximate) Begin Construction Date 06/01/2020
(Approximate) End Construction Date 10/30/2020

Name of Trail/Ped Facility: Prospect Park Trail

(i.e., CEDAR LAKE TRAIL)

TERMINI:(Termini listed must be within 0.3 miles of any work)

From:

(Intersection or Address) 27th Avenue SE and I-94

To:

(Intersection or Address)

Franklin Avenue SE and I-94

DO NOT INCLUDE LEGAL DESCRIPTION; INCLUDE NAME OF ROADWAY IF MAJORITY OF FACILITY RUNS ADJACENT TO A SINGLE CORRIDOR

Or At:

Primary Types of Work

Removals, Ped/Bike Path, Pedestrian Curb Ramps, Crossing Aids, Lighting, Concrete Surfacing

Examples: GRADE, AGG BASE, BIT BASE, BIT SURF, SIDEWALK, SIGNALS, LIGHTING, GUARDRAIL, BIKE PATH, PED RAMPS, BRIDGE, PARK AND RIDE, ETC.

BRIDGE/CULVERT PROJECTS (IF APPLICABLE)

Old Bridge/Culvert No.: 27956

New Bridge/Culvert No.:

Structure is Over/Under (Bridge or culvert name):

Soo Line/Canadian Pacific Rail Bridge over I-94

Specific Roadway Elements

CONSTRUCTION PROJECT ELEMENTS/COST ESTIMATES	Cost
Mobilization (approx. 5% of total cost)	\$30,000.00
Removals (approx. 5% of total cost)	\$60,000.00
Roadway (grading, borrow, etc.)	\$0.00
Roadway (aggregates and paving)	\$0.00
Subgrade Correction (muck)	\$0.00
Storm Sewer	\$0.00
Ponds	\$0.00
Concrete Items (curb & gutter, sidewalks, median barriers)	\$0.00
Traffic Control	\$0.00
Striping	\$0.00
Signing	\$0.00
Lighting	\$0.00
Turf - Erosion & Landscaping	\$0.00
Bridge	\$0.00
Retaining Walls	\$0.00
Noise Wall (do not include in cost effectiveness measure)	\$0.00
Traffic Signals	\$0.00
Wetland Mitigation	\$0.00
Other Natural and Cultural Resource Protection	\$0.00
RR Crossing	\$0.00
Roadway Contingencies	\$0.00
Other Roadway Elements	\$0.00
Totals	\$90,000.00

Specific Bicycle and Pedestrian Elements

CONSTRUCTION PROJECT ELEMENTS/COST ESTIMATES	Cost
Path/Trail Construction	\$743,000.00
Sidewalk Construction	\$0.00
On-Street Bicycle Facility Construction	\$0.00
Right-of-Way	\$1,570,000.00
Pedestrian Curb Ramps (ADA)	\$15,000.00
Crossing Aids (e.g., Audible Pedestrian Signals, HAWK)	\$55,000.00
Pedestrian-scale Lighting	\$75,000.00
Streetscaping	\$0.00
Wayfinding	\$12,000.00
Bicycle and Pedestrian Contingencies	\$24,000.00
Other Bicycle and Pedestrian Elements	\$15,000.00
Totals	\$2,509,000.00

Specific Transit and TDM Elements

CONSTRUCTION PROJECT ELEMENTS/COST ESTIMATES	Cost
Fixed Guideway Elements	\$0.00
Stations, Stops, and Terminals	\$0.00
Support Facilities	\$0.00
Transit Systems (e.g. communications, signals, controls, fare collection, etc.)	\$0.00
Vehicles	\$0.00
Contingencies	\$0.00
Right-of-Way	\$0.00
Other Transit and TDM Elements	\$0.00
Totals	\$0.00

Transit Operating Costs

Number of Platform hours	0
Cost Per Platform hour (full loaded Cost)	\$0.00
Substotal	\$0.00
Other Costs - Administration, Overhead,etc.	\$0.00

Totals

Total Cost \$2,599,000.00

Construction Cost Total \$2,599,000.00

Transit Operating Cost Total \$0.00

Requirements - All Projects

All Projects

1. The project must be consistent with the goals and policies in these adopted regional plans: Thrive MSP 2040 (2014), the 2040 Transportation Policy Plan, the 2040 Regional Parks Policy Plan (2015), and the 2040 Water Resources Policy Plan (2015).

Check the box to indicate that the project meets this requirement. Yes

2. The project must be consistent with the 2040 Transportation Policy Plan. Reference the 2040 Transportation Plan objectives and strategies that relate to the project.

Goal A: Transportation System Stewardship; Objective 1; Strategies A1 and A2 (Page 161) -Preserves and maintains the regional transportation system to incorporate improvements in bicycle and pedestrian facilities while emphasizing safety measures.

Goal B: Safety and Security; Objective 2; Strategy B6 (Page 162) - Implements safety measures that benefit bicyclists and pedestrians in an area where barriers limit mobility.

Goal C: Access to Destinations; Objective 5; (Page 163) Strategies C6 (Page 164), C15 and C16 (Page 165) - Creates a connection to existing educational institutions, residential neighborhoods and commerce centers while crossing over a busy interstate freeway.

List the goals, objectives, strategies, and associated pages:

Goal D. Competitive Economy; Objective 2; Strategy D3 (Page 166) - Improves the connection between the high density residential neighborhood, the University of Minnesota and downtown Minneapolis.

Goal E. Healthy Environment; Objective 3; Strategy E3 (Page 167) - Establishes a multi-use trail that promotes alternative transportation methods and is accessible to users of all ages and persons with disabilities.

Goal F. Leveraging Transportation Investments To Guide Land Use; Objective 3; (Page 169)
Strategies F6 and F7 (Page 170) - Referenced in local government comprehensive plans, and through a collaborative effort to repurpose an abandoned railroad right-of-way, including an existing bridge crossing of I-94, into a multi-use trail for bicyclists and pedestrians.

(Limit 2500 characters; approximately 750 words)

3. The project or the transportation problem/need that the project addresses must be in a local planning or programming document. Reference the name of the appropriate comprehensive plan, regional/statewide plan, capital improvement program, corridor study document [studies on trunk highway must be approved by the Minnesota Department of Transportation and the Metropolitan Council], or other official plan or program of the applicant agency [includes Safe Routes to School Plans] that the project is included in and/or a transportation problem/need that the project addresses.

City of Minneapolis Public Works; 2016 Capital Long-Range Improvement Plan; Bike-Ped Projects: BP002 (Pages 348-352)

City of Minneapolis Comprehensive Plan/The Minneapolis Plan for Sustainable Growth (2009); Chapter 2: Transportation; Policy 2.2: 2.2.3 & 2.2.6 (Page 2-4)

Chapter 5: Public Services and Facilities; Policy 5.4: 5.4.1, 5.4.2 & 5.4.3 (Page 5-6)

Chapter 10: Urban Design; Policy 10.15: 10.15.1, 10.15.2, 10.15.3, 10.15.4 & 10.15.5 (Page 10-20)

City of Minneapolis; Department of Community Planning & Economic Development; Stadium Village University Avenue Station Area Plan (2012) (Pages 7, 47-49, 69, 79, 81, 120, 124, 128-129 & 138.

City of Minneapolis; Stadium Village Station Area Development Issues and Opportunities; Area 6 (2012) (Pages 40-45)

City of Minneapolis; Stadium Village Public Realm and Connectivity Study (2012) (Pages 12, 85, 91)

Hennepin County; 2040 Bicycle Transportation Plan (2015); The 2040 Bikeway System; Multi-Use Trail (Page 50-51, 54)

List the applicable documents and pages:

(Limit 2500 characters; approximately 750 words)

4. The project must exclude costs for studies, preliminary engineering, design, or construction engineering. Right-of-way costs are only eligible as part of bicycle/pedestrian projects, transit stations/stops, transit terminals, park-and-ride facilities, or pool-and-ride lots. Noise barriers, drainage projects, fences, landscaping, etc., are not eligible for funding as a standalone project, but can be included as part of the larger submitted project, which is otherwise eligible.

5.Applicants that are not cities or counties in the seven-county metro area with populations over 5,000 must contact the MnDOT Metro State Aid Office prior to submitting their application to determine if a public agency sponsor is required.

Check the box to indicate that the project meets this requirement. Yes

6.Applicants must not submit an application for the same project in more than one funding sub-category.

Check the box to indicate that the project meets this requirement. Yes

7.The requested funding amount must be more than or equal to the minimum award and less than or equal to the maximum award. The cost of preparing a project for funding authorization can be substantial. For that reason, minimum federal amounts apply. Other federal funds may be combined with the requested funds for projects exceeding the maximum award, but the source(s) must be identified in the application. Funding amounts by application category are listed below.

Multiuse Trails and Bicycle Facilities: \$250,000 to \$5,500,000

Pedestrian Facilities (Sidewalks, Streetscaping, and ADA): \$250,000 to \$1,000,000

Safe Routes to School: \$150,000 to \$1,000,000

Check the box to indicate that the project meets this requirement. Yes

8. The project must comply with the Americans with Disabilities Act.

Check the box to indicate that the project meets this requirement. Yes

9. The project must be accessible and open to the general public.

Check the box to indicate that the project meets this requirement. Yes

10.The owner/operator of the facility must operate and maintain the project for the useful life of the improvement.

Check the box to indicate that the project meets this requirement. Yes

11. The project must represent a permanent improvement with independent utility. The term independent utility means the project provides benefits described in the application by itself and does not depend on any construction elements of the project being funded from other sources outside the regional solicitation, excluding the required non-federal match. Projects that include traffic management or transit operating funds as part of a construction project are exempt from this policy.

Check the box to indicate that the project meets this requirement. Yes

12. The project must not be a temporary construction project. A temporary construction project is defined as work that must be replaced within five years and is ineligible for funding. The project must also not be staged construction where the project will be replaced as part of future stages. Staged construction is eligible for funding as long as future stages build on, rather than replace, previous work.

Check the box to indicate that the project meets this requirement. Yes

13. The project applicant must send written notification regarding the proposed project to all affected state and local units of government prior to submitting the application.

Check the box to indicate that the project meets this requirement. Yes

Requirements - Bicycle and Pedestrian Facilities Projects

1.All projects must relate to surface transportation. As an example, for multiuse trail and bicycle facilities, surface transportation is defined as primarily serving a commuting purpose and/or that connect two destination points. A facility may serve both a transportation purpose and a recreational purpose; a facility that connects people to recreational destinations may be considered to have a transportation purpose.

Check the box to indicate that the project meets this requirement. Yes

Multiuse Trails on Active Railroad Right-of-Way:

2.All multiuse trail projects that are located within right-of-way occupied by an active railroad must attach an agreement with the railroad that this right-of-way will be used for trail purposes.

Check the box to indicate that the project meets this requirement.

Safe Routes to School projects only:

3.All projects must be located within a two-mile radius of the associated primary, middle, or high school site.

Check the box to indicate that the project meets this requirement.

4.All schools benefitting from the SRTS program must conduct after-implementation surveys. These include the student travel tally form and the parent survey available on the National Center for SRTS website. The school(s) must submit the after-evaluation data to the National Center for SRTS within a year of the project completion date. Additional guidance regarding evaluation can be found at the MnDOT SRTS website.

Check the box to indicate that the applicant understands this requirement and will submit data to the National Center for SRTS within one year of project completion.

Requirements - Bicycle and Pedestrian Facilities Projects

Measure A: Project Location Relative to the RBTN

Select one:

Tier 1, Priority RBTN Corridor

Tier 1, RBTN Alignment

Tier 2, RBTN Corridor

Tier 2, RBTN Alignment

Direct connection to an RBTN Tier 1 corridor or alignment

Yes

Direct connection to an RBTN Tier 2 corridor or alignment

OR

Project is not located on or directly connected to the RBTN, but is part of a local system and identified within an adopted county, city or regional parks implementing agency plan.

Upload Map

1468444059447_Project to RBTN Orientation.pdf

Measure A: Population Summary

Existing Population Within One Mile (Integer Only) 33056

Existing Employment Within One Mile (Integer Only) 32363

Upload the "Population Summary" map 1467036933081_Population Summary.pdf

Measure A: Project Location and Impact to Disadvantaged Populations

Select one:

Project located in Area of Concentrated Poverty with 50% or more of residents are people of color (ACP50):

Project located in Area of Concentrated Poverty:

Projects census tracts are above the regional average for population in poverty or population of color:

Yes

Project located in a census tract that is below the regional average for population in poverty or populations of color or includes children, people with disabilities, or the elderly:

The Prospect Park Trail project will improve safety and livability for disadvantaged people by creating safe and convenient access between directly adjacent high density residential housing (including student housing), Metro Transit stops on Franklin Ave and the University of Minnesota Campus. The U of M is a culturally diverse population with a student body population of over 50,000 and has a workforce of over 23,000. This project will fill a gap in a system that connects the U of M campus to its surrounding neighborhoods and amenities and will improve connections for students and employees that rely on non-motorized transportation and transit. Providing safe and convenient multi-modal connections is a significant benefit to any community; especially in an environment where the population is highly dependent on non-motorized transportation both by choice and economic status.

Response (Limit 2,800 characters; approximately 400 words)

In addition to serving students and employees needing non-motorized access to the U of M campus, this project will provide positive impact to elderly and children by providing an off-road connection to Luxton Park and Recreation Center which houses indoor and outdoor amenities and activities for all ages. The University Good Samaritan Center and Good Samaritan Society (senior housing and services) is located less than 1/10th of a mile from the existing railroad crossing that will provide off-road grade separation of 1-94 and direct connection to Luxton Park, the only nearby open green space for its residents. The University Kindercare daycare facility will also gain a safe off-road connection to the park via the new multi-use trail connection, currently under construction as part of the student housing development, coupled with the Prospect Park Trail project that will include a mid-block crossing aid of 27th Ave SE.

The existing on-street facilities on 27th Ave SE (3,600 ADT), Franklin Ave SE (6,100 ADT) and through the intersections of these roadways with East River Pkwy (13,250 ADT) makes it difficult and unsafe for children, elderly, and people with disabilities to travel through the Prospect Park Neighborhood. The Prospect Park Neighborhood and the rest of the U of M community is known for its walkability and very livable environment. The southern portion of the Prospect Park neighborhood has been exempt from this since it was severed decades ago. This project will connect the southern portion of the neighborhood to the livable environment to the north of I-94, which enables residents and students to live without a car and be active with all the opportunities this area of Minneapolis provides.

The response should address the benefits, impacts, and mitigation for the populations affected by the project.

Upload Map

1467054779291_Socio-Economic Conditions.pdf

Measure B: Affordable Housing

City/Township

Segment Length in Miles (Population)

City of Minneapolis

0.34

0

Total Project Length

Total Project Length (Total Population)

0.34

Affordable Housing Scoring - To Be Completed By Metropolitan Council Staff

City/Township	Segment Length (Miles)	Total Length (Miles)	Score	Segment Length/Total Length	Multiplied by Segment percent
Item Deleted	0	0.34	0	0	0
		0	0	0	0

Affordable Housing Scoring - To Be Completed By Metropolitan Council Staff

Total Project Length (Miles)

0.34

Total Housing Score

0

Measure A: Gaps, Barriers and Continuity/Connections

Check all that apply:

Gap improvements can be on or off the RBTN and may include the following:

- Providing a missing link between existing or improved segments of a regional (i.e., RBTN) or local transportation network;
- •Improving bikeability to better serve all ability and experience levels by:
- Providing a safer, more protected on-street facility;
- •Improving crossings at busy intersections (signals, signage, pavement markings); OR
- •Improving a bike route or providing a trail parallel to a highway or arterial roadway along a lower-volume neighborhood collector or local street. Barrier crossing improvements (on or off the RBTN) can include crossings (over or under) of rivers or streams, railroad corridors, freeways, or multi-lane highways, or enhanced routes to circumvent the barrier by channeling bicyclists to existing safe crossings or grade separations. (For new barrier crossing projects, data about the nearest parallel crossing (as described above) must be included in the application to be considered for the full allotment of points under this criterion).

Closes a transportation network gap and/or provides a facility that crosses or circumvents a physical barrier

Yes

Improves continuity and/or connections between jurisdictions (on or off the RBTN) (e.g., extending a specific bikeway facility treatment across jurisdictions to improve consistency and inherent bikeability)

Improves Continuity and/or Connections Between Jurisdictions

The Prospect Park Trail project circumvents a major physical barrier in the Prospect Park Neighborhood, which is I-94, through use of an existing abandoned railroad and bridge overpass. I-94 currently bisects the Prospect Park Neighborhood in which the environment and average resident's interests and lifestyle highly support and desire non-motorized transportation between where they live, work, shop and recreate. This trail project, connecting over I-94, will be a highly used off-road trail connection for residents, students and recreational users between the university campus, downtown Minneapolis, surrounding parks and regional trail connections.

Response (Limit 2,800 characters; approximately 400 words)

This segment of I-94 includes 8 lanes of traffic (4 in each direction), and carries 154,000 vehicles a day. As common of interstate corridors, vehicle and pedestrian crossings are only allowed and physically possible through grade-separation. All modes of traffic in this area are forced to cross I-94 via the 27th Ave bridge or the Franklin Ave bridge. The pedestrian environment is equally unfriendly on both, including shared on-road bicycle lanes and 6' sidewalks with only a curb dividing pedestrians from vehicle traffic. Both bridges are crossed by a two-way urban street, with 30 mph posted speed and average daily traffic ranging from 3,600 (27th Ave) to 6,100 (Franklin Ave) vehicles per day. The Prospect Park Trail project will connect 27th Ave and Franklin Ave diagonally in locations that will allow majority of non-motorized trips through this area to avoid the existing roadway bridge crossings of I-94. An existing nearby pedestrian bridge crossing of 1-94 is just under a ½ mile southeast of the proposed multi-use trail crossing. However, this crossing is not ADA compliant or suitable for bicyclists and in-line skaters due to access on one end being several flights of stairs. Its location in the southeast corner of the neighborhood and terminals

connecting into local streets makes it inconvenient and out of the way for majority of the non-motorized trips in this area.

Crossing I-94 on either roadway bridge from any direction requires traveling through the six-legged intersection where 27th Ave, Franklin Ave and East River Pkwy meet. This intersection has seven conflict points between pedestrians/bicyclists and the 13,250 vehicles that travel through it each day, resulting in two crashes involving a bicyclist in the last ten years. The Prospect Park Trail and grade-separated connection of I-94 will allow majority of non-motorized trips in the area to avoid this unsafe intersection. The diagonal direction of the multi-use off-road trail connection is more convenient for a non-motorized traveler than sharing the corridor with high amounts of traffic and having to follow the grid system of the roadways.

Measure B: Project Improvements

The Prospect Park Trail project will address safety issues associated with pedestrians and bicyclists sharing the bridge crossings of I-94 with high levels of vehicle traffic. This project will also address the issue of non-motorized travelers through the area being required to travel through the high traffic, six-legged intersection of 27th Ave SE, Franklin Ave SE and East River Pkwy. There have been four crashes involving a bicyclist in the past ten years:

- One crash involving a bicycle was reported at the intersection of 27th Avenue SE and Yale Street
- Two crashes involving a bicycle were reported at the intersection of 27th Avenue SE, Franklin Avenue SE, and East River Parkway
- One crash involving a bicycle was reported at the intersection of Franklin Avenue SE and Thornton Street

Response (Limit 2,800 characters; approximately 400 words)

The Prospect Park Trail project will result in the elimination of several conflict points along 27th Ave SE. Franklin Ave SE and their intersection with East River Pkwy. Final design of the trail will include studying crossing treatments warranted on 27th Ave SE and Franklin Ave SE at the extents of the trail project to provide the safest at-grade roadway crossing for trail users. It is anticipated that the mid-block crossing to be implemented on 27th Ave SE will be a highly used crossing since it will connect directly into a continuing trail link on the west of 27th Ave SE, planned as part of a student housing development currently under construction. In addition to providing warranted crossing treatments, the location of the mid-block crossing will contribute to its safety as it is located on a straight segment of 30 mph roadway that provides adequate sightlines and stopping distance for approaching vehicles from each direction.

The existing bridge structure is in good condition with no corrosion or deficiencies that would result in future rehab to maintain its use as a multi-use trail crossing for at least the 20 year project life requirement. To eliminate future concerns for safety in terms of crime, security lighting, cameras and call boxes will be installed as part of the trail project. A minimum of 6 foot fence will be installed on each side of the trail, within the sidewalls of the bridge to eliminate the safety concern associated with individuals hiding behind support columns. The highly anticipated use of this proposed multi-use trail bridge will be the most influential factor in assuring the safety of future trail users. High density residential, including student housing, at each end of the trail project will significantly contribute to the number of trail users present throughout the daytime and evening hours.

Measure A: Multimodal Elements

The Prospect Park Trail project will improve safety for trail users by providing an off-road multi-use trail connection that will allow non-motorized travelers to avoid crossing and traveling along the adjacent busy and often congested roadways. The multi-use trail will be a 12' wide concrete surface connection from 27th Ave SE, across 1-94, to Franklin Ave SE. The proposed trail width, surface type and safe roadway crossings will integrate all modes and skill levels of non-motorized transportation. This new off-road trail connection will remove several conflict points between vehicles and pedestrians/bicyclists crossing I-94 using one of the existing roadway bridges and on-street connections in the project area. The southeastern extent of the project connects to Franklin Ave SE, a metro transit bus route with several transit stops nearby.

Response (Limit 1,400 characters; approximately 200 words)

The proposed off-road trail connection will improve the travel experience by providing trail users the following:

- A safe route separated from high vehicle traffic corridors.
- Connection to Luxton Park Recreation and Community Center, which provides indoor and outdoor amenities to all ages.
- Connection of the severed northern portion of the neighborhood to the East River Pkwy Trails (along the Mississippi River) that is part of the Grand Rounds Scenic Byway, one of the country's longest continuous systems of public urban parkways.

Transit Projects Not Requiring Construction

If the applicant is completing a transit or TDM application that is operations only, check the box and do not complete the remainder of the form. These projects will receive full points for the Risk Assessment.

Park-and-Ride and other transit construction projects require completion of the Risk Assessment below.

project is not located on an identified historic bridge

Measure A: Risk Assessment 1)Project Scope (5 Percent of Points) Meetings or contacts with stakeholders have occurred Yes 100% Stakeholders have been identified 40% Stakeholders have not been identified or contacted 2)Layout or Preliminary Plan (5 Percent of Points) **Layout or Preliminary Plan completed** 100% **Layout or Preliminary Plan started** Yes Layout or Preliminary Plan has not been started Anticipated date or date of completion 12/30/2016 3)Environmental Documentation (5 Percent of Points) **EIS** EA PM Yes **Document Status:** Document approved (include copy of signed cover sheet) 100% **Document submitted to State Aid for review** 75% date submitted Document in progress; environmental impacts identified; review request letters sent 50% **Document not started** Yes Anticipated date or date of completion/approval 06/01/2017 4)Review of Section 106 Historic Resources (10 Percent of Points) No known historic properties eligible for or listed in the National Register of Historic Places are located in the project area, and Yes

100%

Historic/archeological review under way; determination of no historic properties affected or no adverse effect anticipated

80%

Historic/archaeological review under way; determination of adverse effect anticipated

40%

Unsure if there are any historic/archaeological resources in the project area

0%

Anticipated date or date of completion of historic/archeological review:

Project is located on an identified historic bridge

5) Review of Section 4f/6f Resources (10 Percent of Points)

4(f) Does the project impacts any public parks, public wildlife refuges, public golf courses, wild & scenic rivers or public private historic properties?6(f) Does the project impact any public parks, public wildlife refuges, public golf courses, wild & scenic rivers or historic property that was purchased or improved with federal funds?

No Section 4f/6f resources located in the project area

100%

No impact to 4f property. The project is an independent bikeway/walkway project covered by the bikeway/walkway Negative Declaration statement; letter of support received

100%

Section 4f resources present within the project area, but no known adverse effects

Yes

80%

Project impacts to Section 4f/6f resources likely coordination/documentation has begun

50%

Project impacts to Section 4f/6f resources likely coordination/documentation has not begun

30%

Unsure if there are any impacts to Section 4f/6f resources in the project area

0%

6)Right-of-Way (15 Percent of Points)

Right-of-way, permanent or temporary easements not required

100%

Right-of-way, permanent or temporary easements has/have been acquired

100%

Right-of-way, permanent or temporary easements required, offers made	
75%	
Right-of-way, permanent or temporary easements required, appraisals made	
50%	
Right-of-way, permanent or temporary easements required, parcels identified	Yes
25%	
Right-of-way, permanent or temporary easements required, parcels not identified	
0%	
Right-of-way, permanent or temporary easements identification has not been completed	
0%	
Anticipated date or date of acquisition	06/01/2017
7)Railroad Involvement (25 Percent of Points)	
No railroad involvement on project	
100%	
Railroad Right-of-Way Agreement is executed (include signature page)	100%
Railroad Right-of-Way Agreement required; Agreement has been initiated	
60%	
Railroad Right-of-Way Agreement required; negotiations have begun	Yes
40%	
Railroad Right-of-Way Agreement required; negotiations not begun	
0%	
Anticipated date or date of executed Agreement	06/01/2017
8)Interchange Approval (15 Percent of Points)*	
*Please contact Karen Scheffing at MnDOT (Karen.Scheffing@state.m to determine if your project needs to go through the Metropolitan Coun Interchange Request Committee.	
Project does not involve construction of a new/expanded interchange or new interchange ramps	Yes
100%	
Interchange project has been approved by the Metropolitan Council/MnDOT Highway Interchange Request Committee	
100%	
Interchange project has not been approved by the Metropolitan Council/MnDOT Highway Interchange Request Committee	

9)Construction Documents/Plan (10 Percent of Points)

Construction plans completed/approved (include signed title sheet)

100%

Construction plans submitted to State Aid for review

75%

Construction plans in progress; at least 30% completion

50%

Construction plans have not been started Yes

0%

Anticipated date or date of completion 11/01/2017

10)Letting

Anticipated Letting Date 06/01/2020

Measure A: Cost Effectiveness

Total Project Cost (entered in Project Cost Form): \$2,599,000.00

Enter Amount of the Noise Walls: \$0.00

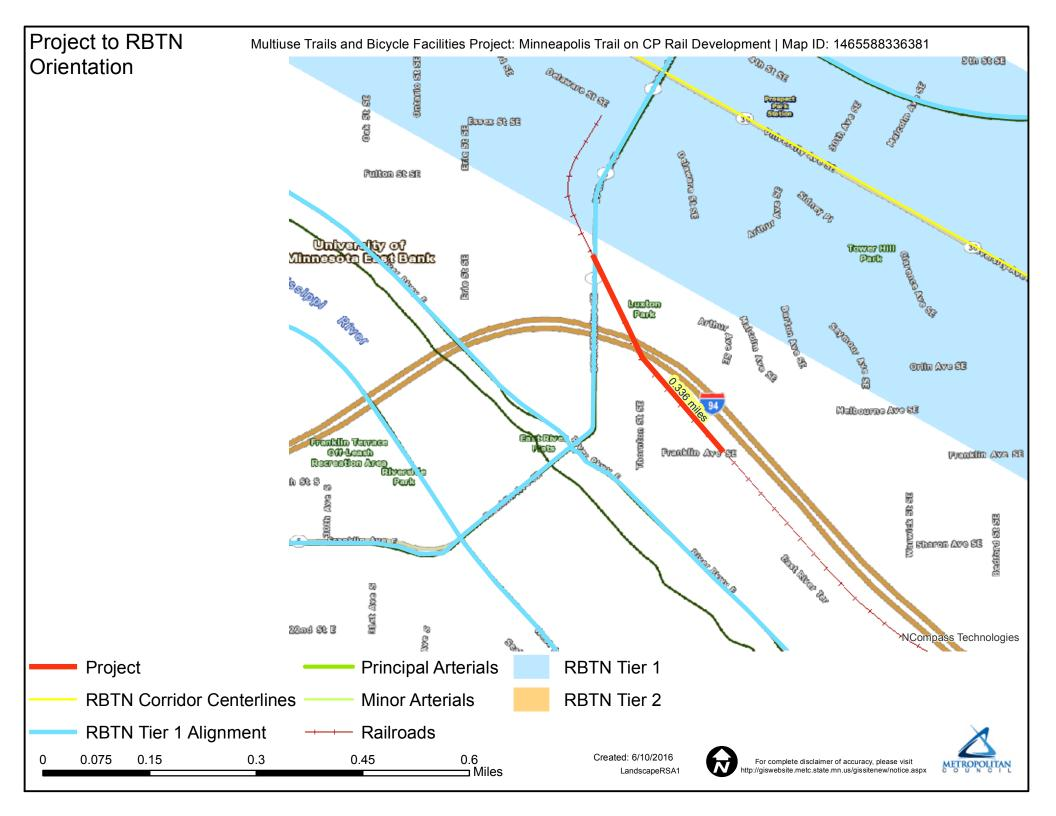
Total Project Cost subtract the amount of the noise walls: \$2,599,000.00

Points Awarded in Previous Criteria

Cost Effectiveness \$0.00

Other Attachments

File Name	Description	File Size
Bicycle Sytem Map Surrounding Prospect Park Trail Project.pdf	Map showing existing and planned bikeways surrounding the Prospect Park Trail project, connecting to the University of Minnesota and Downtown Minneapolis.	119 KB
Decision and Notice of Interim Trail Use or Abandonment recvd 10-19-15.pdf	Decision and Notice of Interim Trail Use or Abandonment from the Soo Line/Canadian Pacific Railroad company to the City of Minneapolis.	309 KB
Existing Conditions Photos.pdf	Project Area Existing Conditions Photos	1.9 MB
ProspectParkTrail MnDOT letter of support.pdf	2016 MnDOT Letter of Support for Prospect Park Trail Project	105 KB
Prospect_Park_Trail_11x17L 7_07-15- 2016_3.pdf	Prospect Park Trail Project Location Map	3.3 MB
Railroad Discussions Summary Memo.pdf	Summary of Active Discussion with the Railroad	52 KB



Population Summary Multiuse Trails and Bicycle Facilities Project: Minneapolis Trail on CP Rail Development | Map ID: 1465588336381 1277 818 1876 1281 5522 2490 1450 705 University of Tower Hill Minnesota East Bank Results Within ONE Mile of project: Luxton Total Population: 33056 Park Total Employment: 32363 1298 1367 Yale Ave. 5897 1283 1514 Melbourne AV 543 East River ranklin Terrace Off-Leash1295 Recreation Area 2743 erside Flats 1100 Park 1284 996 480 Metropolitan Council Project School 2010 TAZ 0.6 Created: 6/10/2016 0.075 0.15 0.3 0.45 For complete disclaimer of accuracy, please visit

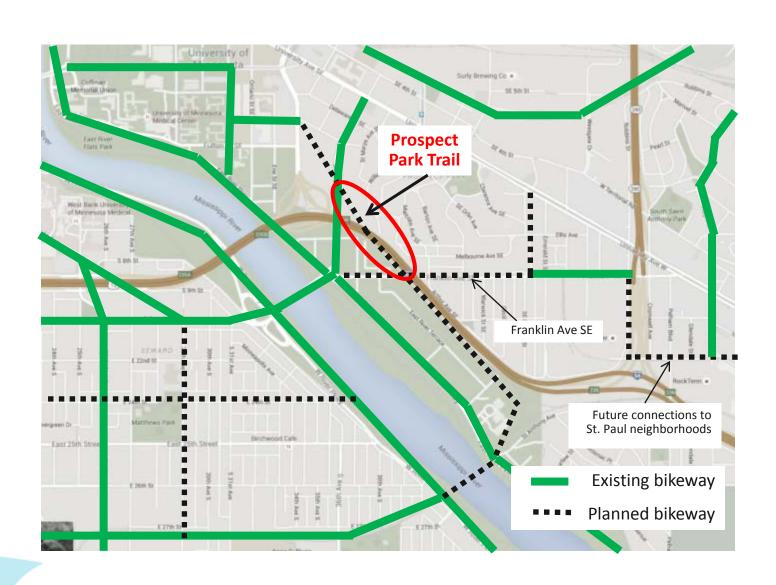
⊐ Miles

LandscapeRSA4

http://giswebsite.metc.state.mn.us/gissitenew/notice.aspx

Socio-Economic Conditions Multiuse Trails and Bicycle Facilities Project: Minneapolis Trail on CP Rail Development | Map ID: 1465588336381 500 S0 SE Beer 51:53 7 7 9 9 Results Project census tracts are above Fullon St SE the regional average for population in poverty or population of color: University of Winnesote East Bank (0 to 18 Points) Luxton Park OFFITT AND SE ත්තෙ මල මල Melbonine Ave SE Frankillo Vervece Promititin Ave SE @GH-Leasth Franklin Ave 58 Recreation Area 22md 58 B NCompass Technologies Above reg'l avg conc of race/poverty **Project** Area of Concentrated Povertry > 50% residents of color School Area of Concentrated Poverty Created: 6/10/2016 0.075 0.15 0.3 0.45 0.6 For complete disclaimer of accuracy, please visit ⊐ Miles http://giswebsite.metc.state.mn.us/gissitenew/notice.aspx LandscapeRSA2

Attachment 2 – Bicycle System Map



SURFACE TRANSPORTATION BOARD

DECISION AND NOTICE OF INTERIM TRAIL USE OR ABANDONMENT

Docket No. AB 57 (Sub-No. 62X)

SOO LINE RAILROAD COMPANY—ABANDONMENT EXEMPTION—IN HENNEPIN COUNTY, MINN.

Decided: October 13, 2015

Soo Line Railroad Company d/b/a Canadian Pacific (Soo Line) filed a verified notice of exemption under 49 C.F.R. pt. 1152 subpart F—<u>Exempt Abandonments</u> to abandon a 0.4-mile line of railroad between milepost 0.59 +/- (approximately 100 feet southeast of the bridge that crosses Interstate 94) and milepost 0.99 +/- at or near Essex Street, S.E. (East side spur) in Hennepin County, Minn. (the Line). Notice of the exemption was served and published in the <u>Federal Register</u> on September 14, 2015 (80 Fed. Reg. 55,173). The exemption is scheduled to become effective on October 14, 2015.

The Board's Office of Environmental Analysis (OEA) served an environmental assessment (EA) in this proceeding on September 18, 2015, recommending that a historic preservation condition be imposed on any decision granting abandonment authority. In the EA, OEA stated that Soo Line served an historic report on the Minnesota State Historic Preservation Office (SHPO), pursuant to 49 C.F.R. § 1105.8(c). OEA also stated that the SHPO has requested additional information from Soo Line so that the SHPO could evaluate potential impacts to historic and archaeological resources. Thus, OEA was unable to consider the SHPO's opinion before determining if the rail line may be potentially eligible for listing or listed in the National Register of Historic Places (National Register). Therefore, OEA recommended that Soo Line be required to retain its interest in and take no steps to alter the historic integrity of all historic properties including sites, buildings, structures, and objects within the project right-of-way (the Area of Potential Effect) that are eligible for listing or listed in the National Register until the Section 106 process of the National Historic Preservation Act (NHPA), 54 U.S.C. § 30618 (formerly 16 U.S.C. § 470f), has been completed. OEA also recommended that Soo Line be required to report back to OEA regarding any consultations with the SHPO and the public and be prohibited from filing its consummation notice or initiate any salvage activities related to abandonment (including removal of tracks and ties) until the Section 106 process has been completed and the Board has removed this condition.

OEA issued its final EA on October 9, 2015, noting that no comments to the EA were received by the October 5, 2015 due date and reiterating that the previously recommended historic preservation condition be imposed. Accordingly, the historic preservation condition recommended by OEA in the EA will be imposed.

In the EA, OEA states that the right-of-way may be suitable for other public use following abandonment and salvage of the Line. On September 24, 2015, the City of Minneapolis (the City) filed a request for issuance of a notice of interim trail use (NITU) to negotiate with Soo Line for acquisition of the Line for use as a trail under the National Trails System Act, 16 U.S.C.§ 1247(d), and 49 C.F.R. § 1152.29. The City has also submitted a statement of willingness to assume full responsibility for the management of, for any legal liability arising out of the transfer or use of (unless the user is immune from liability, in which case it need only indemnify the railroad against any potential liability), and for the payment of any and all taxes that may be levied or assessed against, the right-of-way, as required under 49 C.F.R. § 1152.29, and has acknowledged that the use of the right-of-way for trail purposes is subject to the user's continuing to meet its responsibilities described above and subject to possible future reconstruction and reactivation of the right-of-way for rail service. In a letter filed on October 2, 2015, Soo Line notified the Board that it is willing to negotiate an agreement for interim trail use with the City.

Because the City's request complies the requirements of 49 C.F.R. § 1152.29, and Soo Line is willing to negotiate with the City for trail use, a NITU will be issued to the City. The parties may negotiate an agreement during the 180-day period prescribed below. If the parties reach a mutually acceptable final agreement, no further Board action is necessary. If no agreement is reached within 180 days, Soo Line may fully abandon the Line, subject to any outstanding conditions. See 49 C.F.R. § 1152.29(d)(1). Use of the right-of-way for trail purposes is subject to any future use of the property for restoration of railroad operations.

Based on OEA's recommendation, the proposed abandonment, if implemented as conditioned, will not significantly affect either the quality of the human environment or the conservation of energy resources.

It is ordered:

- 1. This proceeding is reopened.
- 2. Upon reconsideration, the notice served and published in the Federal Register on September 14, 2015, exempting the abandonment of the Line described above, is modified to the extent necessary to implement interim trail use/rail banking as set forth below to permit the City to negotiate with Soo Line for trail use of the subject Line for a period of 180 days commencing from the service date of this decision and notice (until April 10, 2016). The abandonment is also subject to the condition that the City shall: (1)(a) retain its interest in and take no steps to alter the historic integrity of all historic properties, including sites, buildings, structures, and objects within the project right-of-way (the Area of Potential Effect) that are eligible for listing or listed in the National Register until the Section 106 process of the NHPA, has been completed, (b) report back to OEA regarding any consultations with the SHPO and the public, and (c) not file its consummation notice or initiate any salvage activities related to abandonment (including


removal of tracks and ties) until the Section 106 process has been completed and the Board has removed this condition.

- 3. If an interim trail use/rail banking agreement is reached, it must require the trail user to assume, for the term of the agreement, full responsibility for: (i) managing the right-of-way; (ii) any legal liability arising out of the transfer or use of the right-of-way (unless the sponsor is immune from liability, in which case it need only indemnify the railroad against any potential liability), and (iii) the payment of any and all taxes that may be levied or assessed against, the right-of-way.
- 4. Interim trail use/rail banking is subject to possible future reconstruction and reactivation of the right-of-way for rail service and to the trail sponsor's continuing to meet its responsibilities for the right-of-way described in paragraph 3 above.
- 5. If an interim trail use agreement is reached (and thus, interim trail use is established), the parties shall jointly notify the Board within 10 days that an agreement has been reached. See 49 C.F.R. § 1152.29(d)(2) and (h).
- 6. If interim trail use is implemented, and subsequently the trail sponsor intends to terminate trail use on all or any portion of the right-of-way covered by the interim trail use agreement, it must send the Board a copy of this decision and notice and request that it be vacated on a specified date.
- 7. If an agreement for interim trail use/rail banking is reached by April 10, 2016, interim trail use may be implemented. If no agreement is reached by that time, Soo Line may fully abandon the line. See 49 C.F.R. § 1152.29(d)(1).
 - 8. This decision is effective on its date of service.

By the Board, Rachel D. Campbell, Director, Office of Proceedings.

SURFACE TRANSPORTATION BOARD WASHINGTON, D.C. 20423-0001

OFFICIAL BUSINESS
PENALTY FOR PRIVATE USE, \$300
RETURN AFTER FIVE DAYS



\$00.485



ZIP 20423 011D11631274


AB 57 62 X | 199738

Corey M. Conover Minneapolis City Of Lakes 350 S. Fifth Street, Room 210 Minneapolis, MN 55415 United States

Mple. City Attys. Office

001 1 8 5012

RECEIVED



Existing Conditions Photos






































Minnesota Department of Transportation

M M M

Metro District 1500 West County Road B-2 Roseville, MN 5511

July 8, 2016

Don Pflaum Transportation Engineer, Public Works City of Minneapolis Minneapolis, MN 55114

RE: Regional Solicitation Application for the Prospect Park Trail project

Dear Mr. Pflaum:

Thank you for requesting a letter of support from MnDOT for the Metropolitan Council/Transportation Advisory Board (TAB) 2016 Regional Solicitation. Your application for the Prospect Park Trail project impacts MnDOT right of way on I-94.

MnDOT, as the agency with jurisdiction over I-94, would allow the improvements included in the application for Prospect Park Trail project. Details of any future maintenance agreement with the City would be determined during project development to define how the improvements will be maintained; however, ped/bike amenities that impact MnDOT right of way are normally owned and maintained by the local agency.

This project has no funding from MnDOT. In addition, the Metro District currently has no discretionary funding in year 2020 of the State Transportation Improvement Program (STIP) or year 2021 of the Capital Highway Investment Plan (CHIP) to assist with construction or assist with MnDOT services such as final design or construction engineering of the project. Please continue to work with MnDOT Area staff to assist in identifying additional project funding if needed.

Sincerely,

Scott McBride, P.E. Metro District Engineer

Cc: Elaine Koustsoukos, Metropolitan Council

John Griffith, MnDOT Metro District – West Area Manager Brian Isaacson, MnDOT Metro District – I-94 Project Manager

An Equal Opportunity Employer







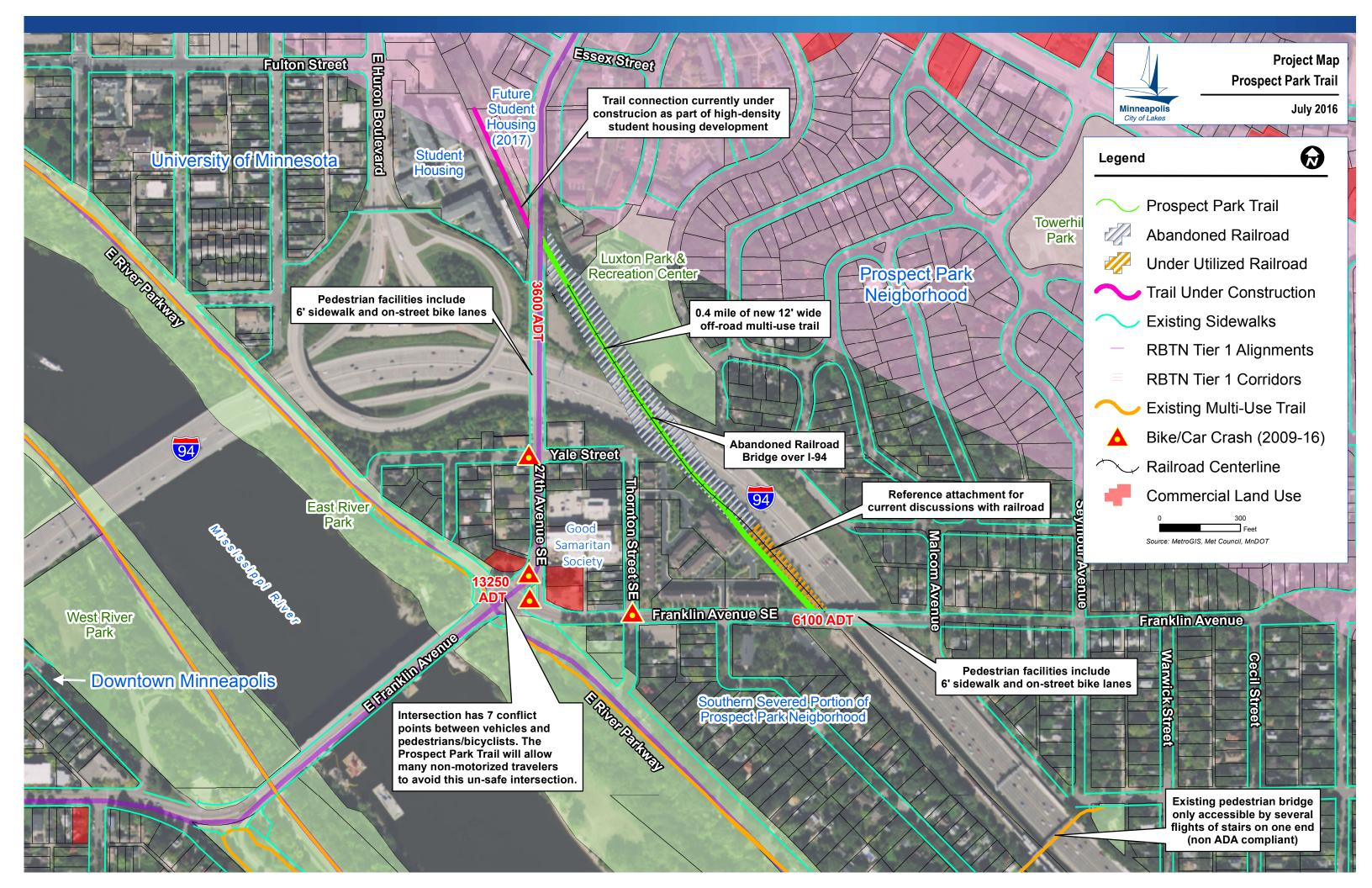














BOLTON & MENK, INC.

Consulting Engineers & Surveyors

12224 Nicollet Avenue • Burnsville, MN 55337 Phone (952) 890-0509 • Fax (952) 890-8065 www.bolton-menk.com

Date: July 7, 2016

To: Regional Solicitation Grant Application Review Committee

From: Bruce D. Firkins, PE LS – Bolton & Menk

Jack Yuzna, PE – City of Minneapolis, Department of Public Works

Subject: Summary of Active Discussions with Canadian Pacific Railroad

Summary

Canadian Pacific filed notice of exemption to the Surface Transportation Board (STB) to abandon a section of its Soo Line Railroad Company ("East side spur") track from near Essex Street SE to 100 feet south of I-94 and the exemption became effective on 10/14/2015. The City of Minneapolis filed a 9/23/15 petition to the STB "To Acquire or Use Right-of-Way of a Rail Line to Be Abandoned for Interim Trail Use and Rail Banking Pursuant to 16 USC 1247(b)" effective upon Council approval in October 2015. Pursuant to the City request and a filing by SHPO that abandonment would not affect listed or historic properties, the STB reopened the proceeding on 12/11/15 with a modified NITU for that portion of the rail line lying south of 27th Ave SE citing acknowledgment by Soo Line of willingness to negotiate with the City of Minneapolis for interim trail use/rail banking.

Discussions have proceeded between Canadian Pacific and the City pursuant to use of the abandoned segment of the Soo Line for interim trail use together with acquisition of additional Soo Line property for trail use between the south end of the 2015 abandonment and Franklin Ave. CP has advised the City that the property between Franklin and the 2015 abandonment is still active for use by a CP local partner, but is not currently occupied for active rail purposes in its entirety. Because of the uncertainty of the exact limits of ownership of the railroad through this corridor and the need to exactly determine how a trail would affect existing track clearance, CP and City have agreed that an accurate property survey of the area of interest should be completed as soon as practical to establish the amount of property involved, allow formal appraisal in anticipation of acquisition and allow more informed internal CP discussions on rail needs north of Franklin. Once the exact extent of property required for trail use is determined for the whole trail corridor, an appraisal can be performed as per applicable acquisition requirements. Additional proceedings before the STB, and associated costs, may also be required to cover added areas to be abandoned.