

### Application

19842 - 2024 Multiuse Trails and Bicycle Facilities

20141 - Vadnais Boulevard Regional Trail

Regional Solicitation - Bicycle and Pedestrian Facilities

Status: Submitted

Submitted Date: 11/09/2023 10:21 AM

### **Primary Contact**

Feel free to edit your profile any time your information changes. Create your own personal alerts using My Alerts.

Name:\* He/him/his Scott

Pronouns First Name Middle Name Last Name

Title: Senior Transportation Planner

Department: Ramsey County

Email: scott.mareck@co.ramsey.mn.us

Address: 1425 Paul Kirkwold Drive

\* Arden Hills Minnesota 55112

City State/Province Postal Code/Zip

Phone:\* 651-266-7140

Phone Ext.

Michael

Mareck

Fax: 651-266-7110

What Grant Programs are you most interested in? Regional Solicitation - Roadways Including Multimodal Elements

### **Organization Information**

Jurisdictional Agency (if different):

Name: RAMSEY COUNTY

Organization Type: County Government

Organization Website:

Address: DEPT OF PUBLIC WORKS

1425 PAUL KIRKWOOD DR

\* ARDEN HILLS Minnesota 55112

City State/Province Postal Code/Zip

County: Ramsey

Phone:\* 651-266-7100

Fax:

PeopleSoft Vendor Number 0000023983A30

#### **Project Information**

Project Name Vadnais Boulevard Regional Trail

Primary County where the Project is Located Ramse

Cities or Townships where the Project is Located: City of Vadnais Heights and City of Little Canada

Jurisdictional Agency (If Different than the Applicant):

Brief Project Description (Include location, road name/functional class, Construction of a multiuse 10 foot bituminous trail and 6 foot boulevard along type of improvement, etc.)

Vadnais Boulevard (CSAH 16)/Centerville Road (CSAH 59) extending approximately 2.3 miles from Rice Street to Koehler Road in the cities of Vadnais Heights and Little Canada, Ramsey County.

(Limit 2,800 characters; approximately 400 words)

TRANSPORTATION IMPROVEMENT PROGRAM (TIP) DESCRIPTION - will be used in TIP if the project is selected for funding. See MnDOT's TIP description guidance.

Include both the CSAH/MSAS/TH references and their corresponding street names in the TIP Description (see Resources link on Regional Solicitation webpage for examples).

**Project Length (Miles)** 

to the nearest one-tenth of a mile

**Project Funding** 

Are you applying for competitive funds from another source(s) to implement this

If yes, please identify the source(s)

**Federal Amount** \$5,500,000.00 **Match Amount** \$3,043,521.00

Minimum of 20% of project total

**Project Total** \$8,543,521.00

For transit projects, the total cost for the application is total cost minus fare revenues.

**Match Percentage** 35.62%

Minimum of 20%

Compute the match percentage by dividing the match amount by the project total

Source of Match Funds CSAH and Local

A minimum of 20% of the total project cost must come from non-federal sources; additional match funds over the 20% minimum can come from other federal sources

**Preferred Program Year** 

Select one: 2028

Select 2026 or 2027 for TDM and Unique projects only. For all other applications, select 2028 or 2029.

**Additional Program Years:** 

Select all years that are feasible if funding in an earlier year becomes available.

#### **Project Information**

If your project has already been assigned a State Aid Project # (SAP or SP)

Please indicate here SAP/SP#.

Location

County, City, or Lead Agency Ramsev County

Name of Trail/Ped Facility: Vadnais Boulevard/Centerville Road Regional Trail

(example; OEDAR LAKE TRAIL)

IF TRAIL/PED FACILITY IS ADJACENT TO ROADWAY:

Road System **CSAH** 

(TH, CSAH, MSAS, CO. RD., TWP. RD., CITY STREET)

Road/Route No. 16 and 59

(Example: 53 for CSAH 53)

Name of Road Vadnais Boulevard/Centerville Road

(Example: 1st ST., Main Ave.)

TERMINI: Termini listed must be within 0.3 miles of any work

From:

**CSAH** Road System

(TH, CSAH, MSAS, CO. RD., TWP. RD., CITY STREET)

Road/Route No. 49

(Example: 53 for CSAH 53)

Name of Road Rice Street

(Example: 1st ST., Main Ave.)

**CSAH** Road System

DO NOT INCLUDE LEGAL DESCRIPTION; INCLUDE NAME OF ROADWAY

IF MAJORITY OF FACILITY RUNS ADJACENT TO A SINGLE CORRIDOR

Road/Route No. 14

(Example: 53 for CSAH 53)

Name of Road	Koehler Road
(Example: 1st ST., Main Ave.)	

In the City/Cities of:

(List all cities within project limits) IF TRAIL/PED FACILITY IS NOT ADJACENT TO ROADWAY:

Termini: Termini listed must be within 0.3 miles of any work

From: To: Or

At:

In the City/Cities of:

(List all cities within project limits)

Primary Types of Work (Check all that apply)

Multi-Use Trail Yes

Reconstruct Trail Resurface Trail

**Bituminous Pavement** Yes Concrete Walk Yes

Pedestrian Bridge Signal Revision

Landscaping Yes

Other (do not include incidental items) Stormsewer/drainage

BRIDGE/CULVERT PROJECTS (IF APPLICABLE)

Old Bridge/Culvert No.: New Bridge/Culvert No.: Structure is Over/Under (Bridge or culvert name):

Zip Code where Majority of Work is Being Performed 55127 Approximate Begin Construction Date (MO/YR) 04/03/2028 Approximate End Construction Date (MO/YR) 11/01/2028 Miles of Pedestrian Facility/Trail (nearest 0.1 miles): 2.3 Miles of trail on the Regional Bicycle Transportation Network (nearest 0.1 miles): 1.2 Is this a new trail?

### Requirements - All Projects

### **All Projects**

1. The project must be consistent with the goals and policies in these adopted regional plans: Thrive MSP 2040 (2014), the 2040 Transportation Policy Plan (2018), the 2040 Regional Parks Policy Plan (2018), and the 2040 Water Resources Policy Plan (2015).

Check the box to indicate that the project meets this requirement.

Yes

Vadnais Heights and Little Canada

2. The project must be consistent with the 2040 Transportation Policy Plan. Reference the 2040 Transportation Plan goals, objectives, and strategies that relate to the project.

Strategies B1 (Page 2.5), B6 (Page 2.6)

Goal C: Access to Destinations (Page 2.10), Objectives A, D and E

Strategies C1 (Page 2.10), C2 (Page 2.11), C15 (Page 2.22), C16 (Page 2.23), C17 (Page 2.24)

Goal D: Competitive Economy (Page 2.26), Objective B

Strategy D3 (Page 2.27)

Goal E: Healthy Environment (Page 2.30), Objective C

Strategy E3 (Page 2.31)

Goal F: Leveraging Transportation Investments to Guide Land Use, Objective C

Strategy F6 (Page 2.38)

(Limit 2,800 characters; approximately 400 words)

<sup>3.</sup> The project or the transportation problem/need that the project addresses must be in a local planning or programming document. Reference the name of the appropriate comprehensive plan, regional/statewide plan, capital improvement program, corridor study document [studies on trunk highway must be approved by the Minnesota Department of Transportation and the Metropolitan Council], or other official plan or program of the applicant agency [includes Safe Routes to School Plans] that the project is included in and/or a transportation problem/need that the project addresses.

List the applicable documents and pages: Unique projects are exempt Connected Ramsey Communities Bicycle Network (attached) from this qualifying requirement because of their innovative nature.

Ramsey County 2023-2027 Transportation Improvement Program (TIP) - Page 17

https://www.ramseycounty.us/residents/roads-transportation/future-road-projects/transportation-improvement-program

(Linit 2,800 characters; approximately 400 words)

4. The project must exclude costs for studies, preliminary engineering, design, or construction engineering. Right-of-way costs are only eligible as part of transit stations/stops, transit terminals, park-and-ride facilities, or pool-and-ride lots. Noise barriers, drainage projects, fences, landscaping, etc., are not eligible for funding as a standalone project, but can be included as part of the larger submitted project, which is otherwise eligible. Unique project costs are limited to those that are federally eligible.

#### Check the box to indicate that the project meets this requirement.

5. Applicant is a public agency (e.g., county, city, tribal government, transit provider, etc.) or non-profit organization (TDM and Unique Projects applicants only). Applicants that are not State Aid cities or counties in the seven-county metro area with populations over 5,000 must contact the MnDOT Metro State Aid Office prior to submitting their application to determine if a public agency sponsor is required.

Check the box to indicate that the project meets this requirement.

Ye

6. Applicants must not submit an application for the same project in more than one funding sub-category.

Check the box to indicate that the project meets this requirement.

Yes

7. The requested funding amount must be more than or equal to the minimum award and less than or equal to the maximum award. The cost of preparing a project for funding authorization can be substantial. For that reason, minimum federal amounts apply. Other federal funds may be combined with the requested funds for projects exceeding the maximum award, but the source(s) must be identified in the application. Funding amounts by application category are listed below in Table 1. For unique projects, the minimum award is \$500,000 and the maximum award is the total amount available each funding cycle (approximately \$4,000,000 for the 2024 funding cycle).

Multiuse Trails and Bicycle Facilities: \$250,000 to \$5,500,000

Pedestrian Facilities (Sidewalks, Streetscaping, and ADA): \$250,000 to \$2,000,000

Safe Routes to School: \$250,000 to \$1,000,000

Check the box to indicate that the project meets this requirement. Yes

8. The project must comply with the Americans with Disabilities Act (ADA).

Check the box to indicate that the project meets this requirement.

9. In order for a selected project to be included in the Transportation Improvement Program (TIP) and approved by USDOT, the public agency sponsor must either have a current Americans with Disabilities Act (ADA) self-evaluation or transition plan that covers the public right of way/transportation, as required under Title II of the ADA. The plan must be completed by the local agency before the Regional Solicitation application deadline. For future Regional Solicitation funding cycles, this requirement may include that the plan has undergone a recent update, e.g., within five years prior to application.

The applicant is a public agency that employs 50 or more people and has a completed ADA transition plan that covers the public right of way/transportation.

Date plan completed: 06/02/1997

Link to plan: pdf for plan is provided below.

The applicant is a public agency that employs fewer than 50 people and has a completed ADA self-evaluation that covers the public right of way/transportation.

Date self-evaluation completed:

Link to plan:

Upload plan or self-evaluation if there is no link

Upload as PDF

10. The project must be accessible and open to the general public.

Check the box to indicate that the project meets this requirement.

11. The owner/operator of the facility must operate and maintain the project year-round for the useful life of the improvement. This includes assurance of year-round use of bicycle, pedestrian, and transit facilities, per FHWA direction established 8/27/2008 and updated 4/15/2019. Unique projects are exempt from this qualifying requirement.

Check the box to indicate that the project meets this requirement.

12. The project must represent a permanent improvement with independent utility. The term ?independent utility? means the project provides benefits described in the application by itself and does not depend on any construction elements of the project being funded from other sources outside the regional solicitation, excluding the required non-federal match.

Projects that include traffic management or transit operating funds as part of a construction project are exempt from this policy.

Check the box to indicate that the project meets this requirement.

13. The project must not be a temporary construction project. A temporary construction project is defined as work that must be replaced within five years and is ineligible for funding. The project must also not be staged construction where the project will be replaced as part of future stages. Staged construction is eligible for funding as long as future stages build on, rather than replace, previous work.

Check the box to indicate that the project meets this requirement.

Check the box to indicate that the project meets this requirement.

Yes

### Requirements - Bicycle and Pedestrian Facilities Projects

1. All projects must relate to surface transportation. As an example, for multiuse trail and bicycle facilities, surface transportation is defined as primarily serving a commuting purpose and/or that connect two destination points. A facility may serve both a transportation purpose and a recreational purpose; a facility that connects people to recreational destinations may be considered to have a transportation purpose.

Check the box to indicate that the project meets this requirement.

Yes

#### Multiuse Trails on Active Railroad Right-of-Way:

2. All multiuse trail projects that are located within right-of-way occupied by an active railroad must attach an agreement with the railroad that this right-of-way will be used for trail purposes

Check the box to indicate that the project meets this requirement.

Upload Agreement PDF

Check the box to indicate that the project is not in active railroad right-of-way. Yes

#### Multiuse Trails and Bicycle Facilities projects only:

3. All applications must include a letter from the operator of the facility confirming that they will remove snow and ice for year-round bicycle and pedestrian use. The Minnesota Pollution Control Agency has a resource for best practices when using salt. Upload PDF of Agreement in Other Attachments.

Check the box to indicate that the project meets this requirement.

V۵

Upload PDF of Agreement in Other Attachments.

#### Safe Routes to School projects only:

4. All projects must be located within a two-mile radius of the associated primary, middle, or high school site.

#### Check the box to indicate that the project meets this requirement.

5. All schools benefitting from the SRTS program must conduct after-implementation surveys. These include the student travel tally form and the parent survey available on the National Center for SRTS website. The school(s) must submit the after-evaluation data to the National Center for SRTS within a year of the project completion date. Additional guidance regarding evaluation can be found at the MnDOT SRTS website.

Check the box to indicate that the applicant understands this requirement and will submit data to the National Center for SRTS within one year of project completion.

### Requirements - Bicycle and Pedestrian Facilities Projects

Specific Roadway Elements	
CONSTRUCTION PROJECT ELEMENTS/COST ESTIMATES	Cost
Mobilization (approx. 5% of total cost)	\$551,200.00
Removals (approx 5% of total cost)	\$451,136.00
Roadway (grading, borrow, etc.)	\$0.00
Roadway (aggregates and paving)	\$0.00
Subgrade Correction (muck)	\$0.00
Storm Sewer	\$2,011,350.00
Ponds	\$0.00
Concrete Items (curb & gutter, sidewalks, median barriers)	\$0.00
Traffic Control	\$63,600.00
Striping	\$26,500.00
Signing	\$26,500.00
Lighting	\$0.00
Turf - Erosion & Landscaping	\$514,100.00
Bridge	\$795,000.00
Retaining Walls	\$530,000.00
Noise Wall (not calculated in cost effectiveness measure)	\$0.00
Traffic Signals	\$0.00
Wetland Mitigation	\$0.00
Other Natural and Cultural Resource Protection	\$0.00
RR Crossing	\$0.00
Roadway Contingencies	\$1,007,000.00
Other Roadway Elements	\$0.00
Totals	\$5,976,386.00

### Specific Bicycle and Pedestrian Elements CONSTRUCTION PROJECT ELEMENTS/COST ESTIMATES

Cost

Path/Trail Construction \$818,983.00

Sidewalk Construction	\$560,104.00
On-Street Bicycle Facility Construction	\$0.00
Right-of-Way	\$0.00
Pedestrian Curb Ramps (ADA)	\$22,048.00
Crossing Aids (e.g., Audible Pedestrian Signals, HAWK)	\$0.00
Pedestrian-scale Lighting	\$159,000.00
Streetscaping	\$0.00
Wayfinding	\$0.00
Bicycle and Pedestrian Contingencies	\$1,007,000.00
Other Bicycle and Pedestrian Elements	\$0.00
Totals	\$2,567,135.00

Specific '	Transit and	I TDM E	lements
------------	-------------	---------	---------

CONSTRUCTION PROJECT ELEMENTS/COST ESTIMATES	Cost
Fixed Guideway Elements	\$0.00
Stations, Stops, and Terminals	\$0.00
Support Facilities	\$0.00
Transit Systems (e.g. communications, signals, controls, fare collection, etc.)	\$0.00
Vehicles	\$0.00
Contingencies	\$0.00
Right-of-Way	\$0.00
Other Transit and TDM Elements	\$0.00
Totals	\$0.00

### **Transit Operating Costs**

Number of Platform hours	0
Cost Per Platform hour (full loaded Cost)	\$0.00
Subtotal	\$0.00
Other Costs - Administration, Overhead, etc.	\$0.00

### **PROTECT Funds Eligibility**

One of the newfederal funding sources is Promoting Resilient Operations for Transformative, Efficient, and Cost-Saving Transportation (PROTECT). Please describe which specific elements of your project and associated costs out of the Total TAB-Eligible Costs are eligible to receive PROTECT funds. Examples of potential eligible items may include: storm sewer, ponding, erosion control/landscaping, retaining walls, new bridges over floodplains, and road realignments out of floodplains.

INFORMATION: Promoting Resilient Operations for Transformative, Efficient, and Cost-Saving Transportation (PROTECT) Formula Program Implementation Guidance (dot.gov).

Response:

Storm Sewer \$2,011,350; Erosion Control/Landscaping \$514,100; Retaining Wall \$530,000

### **Totals**

 Total Cost
 \$8,543,521.00

 Construction Cost Total
 \$8,543,521.00

 Transit Operating Cost Total
 \$0.00

### Measure A: Project Location Relative to the RBTN

Select one

Tier 1, Priority RBTN Corridor

Tier 1, RBTN Alignment

Tier 2, RBTN Corridor Yes

Tier 2, RBTN Alignment

Direct connection to an RBTN Tier 1 corridor or alignment

Direct connection to an RBTN Tier 2 corridor or alignment

OR

Project is not located on or directly connected to the RBTN but is part of a local system and identified within an adopted county, city or regional parks implementing agency plan.

Upload Map

1698247439091 RBTN Map.pdf

Please upload attachment in PDF form

#### **Measure A: Population Summary**

Existing Population Within One Mile (Integer Only)
Existing Employment Within One Mile (Integer Only)

Upload the "Population Summary" map

Please upload attachment in PDF form

32215 17034

1698247676717 Population-Employment Map.pdf

### Measure A: Engagement

i. Describe any Black, Indigenous, and People of Color populations, low-income populations, disabled populations, youth, or older adults within a ½ mile of the proposed project. Describe how these populations relate to regional context. Location of affordable housing will be addressed in Measure C.

ii. Describe how Black, Indigenous, and People of Color populations, low-income populations, persons with disabilities, youth, older adults, and residents in affordable housing were engaged, whether through community planning efforts, project needs identification, or during the project development process.

iii. Describe the progression of engagement activities in this project. A full response should answer these questions:

- 1. What engagement methods and tools were used?
- 2. How did you engage specific communities and populations likely to be directly impacted by the project?
- 3. What techniques did you use to reach populations traditionally not involved in community engagement related to transportation projects?
- 4. How were the project?s purpose and need identified?
- 5. How was the community engaged as the project was developed and designed?
- 6. How did you provide multiple opportunities for of Black, Indigenous, and People of Color populations, low-income populations, persons with disabilities, youth, older adults, and residents in affordable housing to engage at different points of project development?
- 7. How did engagement influence the project plans or recommendations? How did you share back findings with community and re-engage to assess responsiveness of these changes?
- 8. If applicable, how will NEPA or Title VI regulations will guide engagement activities?

Response:

A U.S. Census demographic profile analysis within 1/2 mile of the project indicates 1,315 persons 17 or younger, 1,039 persons 65 years or older, 1,381 BIPOC, 641 persons with a disability and 632 persons with income below the poverty level. More information on this analysis can be found under Other Attachments.

These individuals as well as the general public were engaged in purpose and need and project scope decisions regarding the project through a 18 month trail feasibility planning study of the Vadnais Boulevard/Centerville Road project corridor completed in 2022. This study included a variety of engagement methods including in-person and virtual open house meetings, a project website with an interactive project comment map, online project surveys and social media outreach. See this project website link for more information about the public engagement process and input received:

https://www.ramseycounty.us/residents/roads-transportation/future-road-projects/future-road-construction-projects/vadnais-boulevard-trail-design

(Limit 2,800 characters; approximately 400 words):

Measure B: Disadvantaged Communities Benefits and Impacts

Describe the project?s benefits to Black, Indigenous, and People of Color populations, low-income populations, children, people with disabilities, youth, and older adults. Benefits could relate to:

- ? pedestrian and bicycle safety improvements;
- 2 public health benefits:
- ? direct access improvements for residents or improved access to destinations such as jobs, school, health care, or other;
- ? travel time improvements;
- ? gap closures:
- ? new transportation services or modal options;
- ? leveraging of other beneficial projects and investments;
- ? and/or community connection and cohesion improvements.

This is not an exhaustive list. A full response will support the benefits claimed, identify benefits specific to Disadvantaged communities residing or engaged in activities near the project area, identify benefits addressing a transportation issue affecting Disadvantaged communities specifically identified through engagement, and substantiate benefits with data.

Acknowledge and describe any negative project impacts to Black, Indigenous, and People of Color populations, low-income populations, children, people with disabilities, youth, and older adults. Describe measures to mitigate these impacts. Unidentified or unmitigated negative impacts may result in a reduction in points.

Below is a list of potential negative impacts. This is not an exhaustive list.

- ? Decreased pedestrian access through sidewalk removal / narrowing, placement of barriers along the walking path, increase in auto-oriented curb cuts, etc.
- ? Increased speed and/or ?cut-through? traffic.
- ? Removed or diminished safe bicycle access.
- ? Inclusion of some other barrier to access to jobs and other destinations.

#### Response:

As a result of the Vadnais Boulevard/Centerville Road Regional Trail project, young children, elderly, disabled, BIPOC and other disadvantaged communities will enjoy improved access to the 1,252 acre Vadnais Snail Lakes Regional Park, Vadnais Heights Elementary School and the Academy for Sciences and Agriculture Charter School. The new trail will also follow the south banks of Vadnais Lake, a 622 acre lake that provides abundant fishing and an important clean water source for North Metro communities. Additionally, the new Vadnais Boulevard/Centerville Road Regional Trail will provide a much needed multimodal connection to the only Metro Transit line serving Vadnais Heights along Rice Street, the western city border.

The presence of this separated trail will greatly reduce the level of stress and overall safety of bikers and walkers compared to the current condition along Vadnais Boulevard/Centerville Road where vulnerable bicyclists and pedestrians must travel along an unprotected adjacent wide shoulder at risk of being struck by speeding and inattentive drivers.

Other than a temporary disturbance to adjacent property owners and bikers and walkers during construction, there are no expected negative impacts of the project.

(Limit 2,800 characters; approximately 400 words):

#### Measure C: Affordable Housing Access

Describe any affordable housing developments?existing, under construction, or planned?within ½ mile of the proposed project. The applicant should note the number of existing subsidized units, which will be provided on the Socio-Economic Conditions map. Applicants can also describe other types of affordable housing (e.g., naturally-occurring affordable housing, manufactured housing) and under construction or planned affordable housing that is within a half mile of the project. If applicable, the applicant can provide self-generated PDF maps to support these additions. Applicants are encouraged to provide a self-generated PDF map describing how a project connects affordable housing residents to destinations (e.g., childcare, grocery stores, schools, places of worship).

Describe the project?s benefits to current and future affordable housing residents. Examples may include:

- ? specific direct access improvements for residents
- ? improved access to destinations such as jobs, school, health care or other;
- ? new transportation services or modal options;
- ? and/or community connection and cohesion improvements.

This is not an exhaustive list. Since residents of affordable housing are more likely not to own a private vehicle, higher points will be provided to roadway projects that include other multimodal access improvements. A full response will support the benefits claimed, identify benefits specific to residents of affordable housing, identify benefits addressing a transportation issue affecting residents of affordable housing specifically identified through engagement, and substantiate benefits with data.

Response:

There are 507 publicly subsidized rental housing units within 1/2 mile of the project according to attached Met Council socioeconomic map, this includes the 5 Star Manufactured Home Community located on the south side of Vadnais Boulevard at the intersection of Vadnais Boulevard and Twin Lake Road.

Additional City of Vadnais Heights prepared mapping of affordable housing, multifamily housing and senior housing within 1/2 mile of the project area can be found in the other attachments.

As a result of the Vadnais Boulevard/Centerville Road Regional Trail project, these affordable housing residents will enjoy improved access Vadnais Lake, Vadnais Snail Lake Regional Park, Vadnais Height Elementary School, the Academy for Science and Agriculture School and Metro Transit Route 62 that provides service along Rice Street.

(Linit 2,800 characters; approximately 400 words):

#### **Measure D: BONUS POINTS**

Project is located in an Area of Concentrated Poverty:

Project?s census tracts are above the regional average for population in poverty or population of color (Regional Environmental Justice Area):

Project located in a census tract that is below the regional average for population in poverty or populations of color (Regional Environmental Justice Area):

Upload the ?Socio-Economic Conditions? map used for this measure.

1698265294066 Socio-Economic Map.pdf

#### Measure A: Bikeway Network Gaps, Physical Barriers, and Continuity of Bicycle Facilities

PART 1: Qualitative assessment of project narrative discussing how the project will close a bicycle network gap, create a new or improved physical bike barrier crossing, and/or improve continuity and connections between jurisdictions.

Specifically, describe how the project would accomplish the following: Close a transportation network gap, provide a facility that crosses or circumvents a physical barrier, and/or improve continuity or connections between jurisdictions.

Bike system gap improvements include the following:

- Providing a missing link between existing or improved segments of a local transportation network or regional bicycle facility (i.e., regional trail or RBTN alignment);
- Improving bikeability to better serve all ability and experience levels by:
  - Providing a safer, more protected on-street facility or off-road trail;
  - o Improving safety of bicycle crossings at busy intersections (e.g., through signal operations, revised signage, pavement markings, etc.); OR
  - Providing a trail adjacent or parallel to a highway or arterial roadway or improving a bike route along a nearby and parallel lower-volume neighborhood collector or local street

Physical bicycle barrier crossing improvements include grade-separated crossings (over or under) of rivers and streams, railroad corridors, freeways and expressways, and multi-lane arterials, or enhanced routes to circumvent the barrier by channeling bicyclists to existing safe crossings or grade separations. Surface crossing improvements (at-grade) of major highway and rail barriers that upgrade the bicycle facility treatment or replace an existing facility at the end of its useful life may also be considered as bicycle barrier improvements. (For new barrier crossing projects, distances to the nearest parallel crossing must be included in the application to be considered for the full allotment of points under Part 1).

Examples of continuity/connectivity improvements may include constructing a bikeway across jurisdictional lines where none exists or upgrading an existing bicycle facility treatment so that it connects to and is consistent with an adjacent jurisdiction?s bicycle facility.

#### Response:

Vadnais Boulevard is located along a Met Council Tier 2 RBTN. Bikers and walkers currently utilize a paved shoulder along Vadnais Boulevard/Centerville Road that offers no protection from vehicles that regularly drive at speeds exceeding the posted speed limits. Inattentive driving is also a significant problem in this corridor with drivers regularly veering out of the through travel lane onto the adjacent paved shoulder where bikers and walkers are vulnerable with no protection from being struck. The vulnerability of bicyclists and pedestrians in this corridor is a serious concern with Critical Crash Rates along Vadnais Boulevard and Centerville Road twice that of other similar roadways in Minnesota.

The separated trail with 6 foot boulevard will mitigate the speeding vehicle and inattentive driving issues that are currently prevalent and provide a much safer and low stress environment for bicyclists and pedestrians to enjoy Vadnais Lake, Vadnais Snail Lakes Regional Park. The new trail will also provide Vadnais Heights and Little Canada residents access to the only Metro Transit fixed route bus service in this area along Rice Street.

The project will also provide a much needed multimodal connection to the only fixed route transit service to serve Vadnais Heights and Little Canada along Rice Street along with providing a future connection to the Trout Brook Regional Trail. A proposed alignment for the Trout Brook Regional Trail illustrating where this new regional trail is envisioned to connect to the Vadnais Boulevard Regional Trail is provided in the "Other Attachments".

(Linit 2,800 characters: approximately 400 words)

PART 2: Regional Bicycle Barrier Crossing Improvements and Major River Bicycle Barrier Crossings

#### DEFINITIONS:

Regional Bicycle Barrier Crossing Improvements include crossings of barrier segments within the ?Regional Bicycle Barrier Crossing Improvement Areas? as updated in the 2019 Technical Addendum to the Regional Bicycle Barriers Study and shown in the RBBS online map (insert link to forthcoming RBBS Online Map). Projects must create a new regional barrier crossing, replace an existing regional barrier crossing at the end of its useful life, or upgrade an existing barrier crossing to a higher level of bike facility treatment, to receive points for Part 2.

Major River Bicycle Barrier Crossings include all existing and planned highway and bicycle/pedestrian bridge crossings of the Mississippi, Minnesota and St. Croix Rivers as identified in the 2018 update of the 2040 Transportation Policy Plan. Projects must create a new major river bicycle barrier crossing, replace an existing major river crossing at the end of its useful life, or upgrade the crossing to a higher level of bike facility treatment, to receive points for Part 2.

Projects that construct new or improve existing Regional Bicycle Barrier Crossings or Major River Bicycle Barrier Crossings will be assigned points as follows: (select one)

Tier 1

Tier 1 Regional Bicycle Barrier Crossing Improvement Area segments & any Major River Bicycle Barrier Crossings

Tier 2 Yes

Tier 2 Regional Bicycle Barrier Crossing Improvement Area segments

Tier 3

Tier 3 Regional Bicycle Barrier Crossing Improvement Area segments

Non-tiered

Crossings of non-tiered Regional Bicycle Barrier segments

No improvements

No Improvements to barrier crossings

If the project improves multiple regional bicycle barriers, check box.

Multiple

Projects that improve crossing of multiple regional bicycle barriers receive bonus points (except Tier 1 & MRBBCs)

#### Measure B: Deficiencies corrected or safety problems addressed

Response:

An analysis of crash data from 2013 to 2022 indicates 89 total crashes along Vadnais Boulevard/Centerville Road from Rice Street to Koehler Road/County Road E. Crash types included 1 pedestrian, 3 bicyclist, 23 single vehicle run off the road, 2 single vehicle other, 4 sideswipe same direction, 2 sideswipe opposing direction, 21 rear end, 5 head-on, 10 left-turn, 11 angle and 7 other (see attached crash analysis).

The bike and pedestrian crashes specifically involved 1 minor injury bike crash at the intersection of Rice Street and Vadnais Boulevard; 1 possible injury pedestrian crash at the intersection of Centerville Road and County Road E/Koehler Road; 1 possible injury bicycle crash at the intersection of Centerville Road and County Road E/Koehler Road and 1 serious injury bicycle crash at the intersection of Centerville Road and County Road E/Koehler Road (see attached crash analysis).

The Critical Crash Rate (CCR) for the Vadnais Boulevard/Centerville Road Corridor during the analysis period from 2012 to 2022 was 2.47 This means that during the analysis period the Vadnais Boulevard/Centerville Road corridor experienced total crashes at more than twice the rate of other similar roadways in Minnesota (see attached crash analysis).

Many bikers and pedestrians along Vadnais Boulevard/Centerville Road have experienced near miss collisions with vehicles due to the lack of a separated trail facility and the need to utilize an existing paved shoulder that offers no protection from speeding vehicles and inattentive drivers who regularly veer onto the unprotected paved shoulder. These concerns are well documented in public outreach associated with the 2022 Vadnais Boulevard/Centerville Road Trail Study. More information about this study analysis and the public concerns received about Vadnais Boulevard/Centerville Road can be found on the project website located at:

https://www.ramseycounty.us/residents/roads-transportation/future-road-projects/future-road-construction-projects/vadnais-boulevard-trail-design

The separated trail project will provide a buffer along Vadnais Boulevard/Centerville Road protecting bicyclists and pedestrians from the prevalence of speeding vehicles and inattentive drivers currently present. The separated trail facility is expected to dramatically improve bicycle and pedestrian safety and significantly lower the level of stress for bikers and pedestrians. This expectation is based on a Texas Transportation Institute study finding that a separated bike lane or separated bike trail can improve safety by 41 to 53 percent. The Crash Modification Factor (CMF) Clearinghouse also indicates that a separated bike lane or separated bike trail can reduce bike and pedestrian crashes by up to 45 percent.

(Limit 2,800 characters; approximately 400 words)

#### Response:

There are no existing transit routes serving Vadnais Boulevard or Centerville Road along the project segment. However, the project will provide a critical new multimodal connection to Metro Transit Route 62, the only Metro Transit route serving Vadnais Heights and Little Canada, located on the very western border of Vadnais Heights along Rice Street.

The proposed trail project safely integrates all modes of transportation (bicyclists, pedestrians, transit and vehicles) by providing this new transit connection for bikers and pedestrians, while at the same time, also creating much needed physical separation of bikers and pedestrians from vehicular traffic.

(Linit 2,800 characters; approximately 400 words)

**Upload Transit map** 

1698332742831 Transit Map.pdf

#### **Transit Projects Not Requiring Construction**

If the applicant is completing a transit application that is operations only, check the box and do not complete the remainder of the form. These projects will receive full points for the Risk Assessment.

Park-and-Ride and other transit construction projects require completion of the Risk Assessment below.

Check Here if Your Transit Project Does Not Require Construction

#### Measure A: Risk Assessment - Construction Projects

#### 1. Public Involvement (20 Percent of Points)

Projects that have been through a public process with residents and other interested public entities are more likely than others to be successful. The project applicant must indicate that events and/or targeted outreach (e.g., surveys and other web-based input) were held to help identify the transportation problem, how the potential solution was selected instead of other options, and the public involvement completed to date on the project. The focus of this section is on the opportunity for public input as opposed to the quality of input. NOTE: A written response is required and failure to respond will result in zero points.

Multiple types of targeted outreach efforts (such as meetings or online/mail outreach) specific to this project with the general public and partner agencies have been used to help identify the project need.

Yes

100%

At least one meeting specific to this project with the general public has been used to help identify the project need.

50%

At least online/mail outreach effort specific to this project with the general public has been used to help identify the project need.

50%

No meeting or outreach specific to this project was conducted, but the project was identified through meetings and/or outreach related to a larger planning effort.

25%

No outreach has led to the selection of this project.

0%

Describe the type(s) of outreach selected for this project (i.e., online or in-person meetings, surveys, demonstration projects), the method(s) used to announce outreach opportunities, and how many people participated. Include any public website links to outreach opportunities.

#### Response:

Identification of the project purpose, need and scope was the result of extensive public input from the 2022 Vadnais Boulevard Trail Study. This study included a variety of engagement methods including four in-person and virtual open house meetings, a project website with an interactive project comment map, online project surveys and social media outreach. Direct postcard mailings were used to notify project area residents of the in-person meetings. Public engagement summaries, presentation slides, recordings of meetings and other details about this public engagement process can be found at this project website link:

https://www.ramseycounty.us/residents/roads-transportation/future-road-projects/future-road-construction-projects/vadnais-boulevard-trail-design

Additionally, letters of support from the Academy of Sciences and Agriculture and Vadnais Heights Elementary School are attached. These are two schools directly along the project segment that have been involved in the public engagement process for this project. Students that travel to and from these schools on a daily basis will benefit greatly from the project improvements.

(Linit 2,800 characters; approximately 400 words)

#### 2. Layout (25 Percent of Points)

Layout includes proposed geometrics and existing and proposed right-of-way boundaries. A basic layout should include a base map (north arrow, scale; legend,\* city and/or county limits; existing ROW, labeled; existing signals;\* and bridge numbers\*) and design data (proposed alignments; bike and/or roadway lane widths; shoulder width;\* proposed signals;\* and proposed ROW). An aerial photograph with a line showing the project?s termini does not suffice and will be awarded zero points. \*If applicable

Layout approved by the applicant and all impacted jurisdictions (i.e., cities/counties/MnDOT. If a MnDOT trunk highway is impacted, approval by MnDOT must have occurred to receive full points. A PDF of the layout must be attached along with letters from each jurisdiction to receive points.

100%

A layout does not apply (signal replacement/signal timing, stand-alone streetscaping, minor intersection improvements). Applicants that are not certain whether a layout is required should contact Colleen Brown at MnDOT Metro State Aid? colleen.brown@state.mn.us.

100%

For projects where MnDOT trunk highways are impacted and a MnDOT Staff Approved layout is required. Layout approved by the applicant and all impacted local jurisdictions (i.e., cities/counties), and layout review and approval by MnDOT is pending. A PDF of the layout must be attached along with letters from each jurisdiction to receive points.

75%

Layout completed but not approved by all jurisdictions. A PDF of the layout must be attached to receive points.

50%

Layout has been started but is not complete. A PDF of the layout must be attached to receive points.

25%

Layout has not been started

0%

Attach Layout

1698333673909\_Preliminary Layout Concept North Alignment.pdf

Please upload attachment in PDF form

**Additional Attachments** 

Please upload attachment in PDF form

3. Review of Section 106 Historic Resources (15 Percent of Points)

No known historic properties eligible for or listed in the National Register of Historic Places are located in the project area, and project is not located on an identified historic bridge
100%
There are historical/archeological properties present but determination of ?no historic properties affected? is anticipated.
100%
Historic/archeological property impacted; determination of ?no adverse effect? anticipated
80%
Historic/archeological property impacted; determination of ?adverse effect? anticipated
40%
Unsure if there are any historic/archaeological properties in the project area.
0%
Project is located on an identified historic bridge
4. Right-of-Way (25 Percent of Points)
Right-of-way, permanent or temporary easements, and MnDOT agreement/limited-use permit either not required or all have been acquired
100%
Right-of-way, permanent or temporary easements, and/or MnDOT agreement/limited-use permit required - plat, legal descriptions, or official map

complete 50%

Right-of-way, permanent or temporary easements, and/or MnDOT agreement/limited-use permit required - parcels identified

Right-of-way, permanent or temporary easements, and/or MnDOT agreement/limited-use permit required - parcels not all identified 0%

Yes

Yes

5. Railroad Involvement (15 Percent of Points)

No railroad involvement on project or railroad Right-of-Way agreement is executed (include signature page, if applicable)

Yes

100% Signature Page

Please upload attachment in PDF form

Railroad Right-of-Way Agreement required; negotiations have begun

50%

Railroad Right-of-Way Agreement required; negotiations have not begun.

0%

#### **Measure A: Cost Effectiveness**

Total Project Cost (entered in Project Cost Form): \$8,543,521.00
Enter Amount of the Noise Walls: \$8,543,521.00

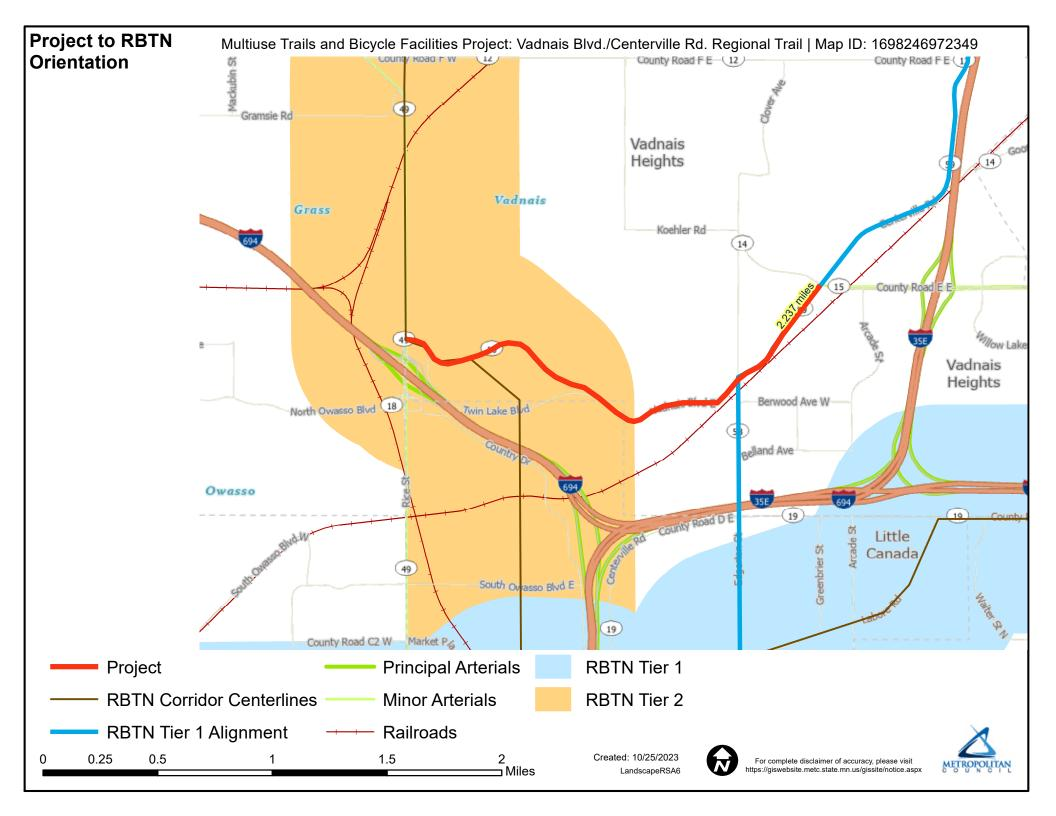
Total Project Cost subtract the amount of the noise walls: \$0.00

Points Awarded in Previous Criteria

Cost ⊞fectiveness \$0.00

**Other Attachments** 

File Name	Description	File Size
20231109_VadnaisTrail_WinterMaintenanceAgreementLetter_VHtoMetCouncil.pdf Vadnais Heights Snow and Ice Removal Letter		32 KB
Academy of Sciences and Agriculture Letter of Support.pdf	Academy of Sciences & Agriculture Letter of Support	97 KB
City of Vadnais Heights Prepared Affordable_MF_Senior Housing.pdf	City of Vadnais Heights Prepared Affordable Housing, Multifamily Housing and Senior Housing Map	1.3 MB
Connected Ramsey County communities bicycle network_24x36.pdf	Connected Ramsey Communities Bicycle Network	4.5 MB
Little Canada Signed Local Match Resolution.pdf	Little Canada Resolution of Support	596 KB
Project Location Map.pdf	Project Location Map	2.6 MB
Trout Brook Regional Trail Conceptual Alignments.pdf	Trout Brook Regional Trail Preliminary Alignment	1.4 MB
US Census Demographic Profile.pdf	U.S. Census Demographic Profile	2.2 MB
Vadnais Boulevard Trail North Alignment 2023 Cost Estimtate.pdf	Engineer's 2023 Cost Estimate	95 KB
Vadnais Boulevard-Centerville Road Regional Trail One-Pager.pdf	Vadnais Boulevard/Centerville Road Regional Trail One-Pager	545 KB
Vadnais Boulevard-Rice Street to Koehler Road - Crash Analysis.pdf	Crash Analysis	491 KB
Vadnais Heights Elementary Letter of Support.pdf	Vadnais Heights Elementary School Letter of Support	73 KB
Vadnais Heights Signed Local Match Resolution.pdf	Vadnais Heights Resolution of Support	54 KB



#### Population/Employment Multiuse Trails and Bicycle Facilities Project: Vadnais Blvd./Centerville Rd. Regional Trail | Map ID: 1698246972349 2202 235 Summary Vadnais isie Rd Heights V97†11ais Grass Results Within ONE Mile of project: Total Population: 32215 Total Employment: 17034 Vadnais H47951ts Berwood Ave W win Lake Blvd 1153 selland Ave Owasso County Road D E Little Canada County 2047 County 79 and C2 W Market P. Keller Pkw Labore Rd





Created: 10/25/2023

LandscapeRSA4



### **Socio-Economic Conditions** Multiuse Trails and Bicycle Facilities Project: Vadnais Blvd./Centerville Rd. Regional Trail | Map ID: 1698246972349 Blaine Hugo Lino Lakes Results Total of publicly subsidized rental housing units in census tracts within 1/2 mile: 507 White Arden Bear Twp. Project located in census tract(s) Hills North Oaks that are ABOVE the regional average for population in poverty or Fridley population of color. Shoreview 10 White Grant Vadnais Bear Lake Heights 36 Roseville Maplewood 120 Lake Elmo Qakdale. 280 5 (61) Minneapolis St. Paul

14

Miles

Lines Regional Environmental Justice Area

Area of Concentrated Poverty

10.5

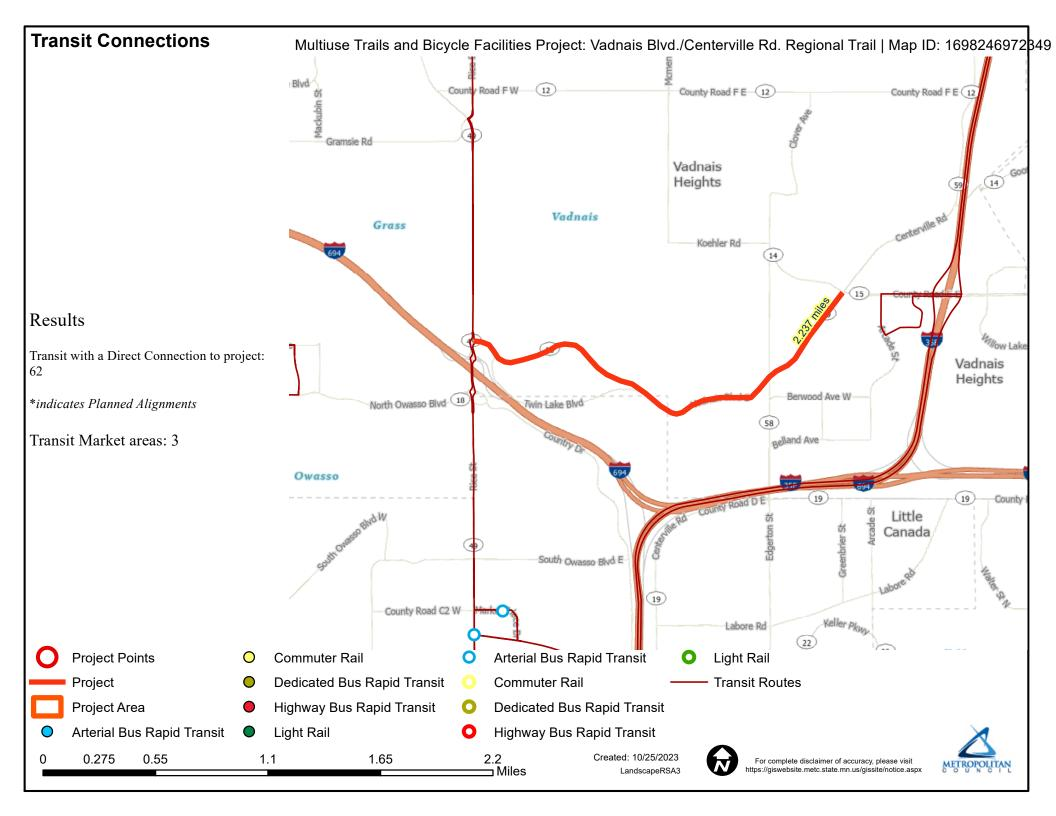
1.75

3.5

Created: 10/25/2023 LandscapeRSA2









### **Appendix D. Trail Design Concepts**

Figure 12. North Side Concept – Rice Street Approach

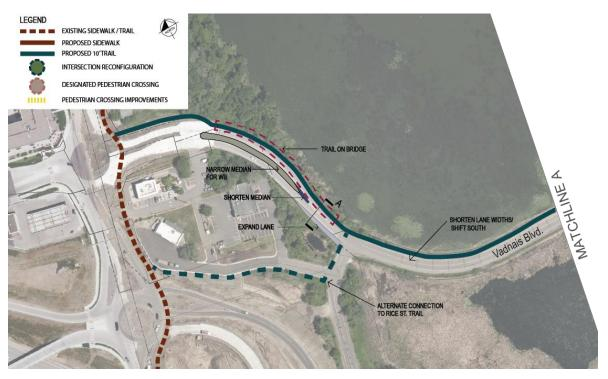


Figure 13. Typical Section A – West End Bridge Structure, North Side Concept

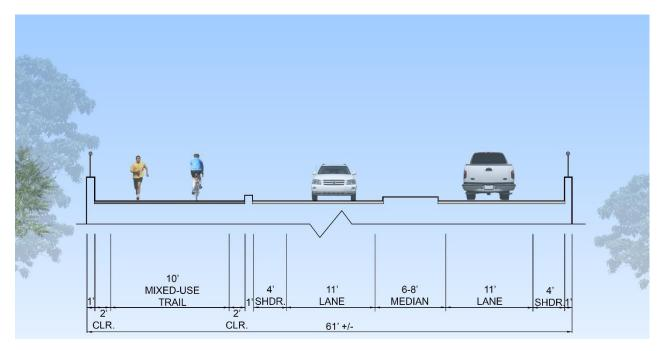




Figure 16. North Side Concept – Vadnais Lake Causeway



Figure 17. Typical Section B – Vadnais Lake Causeway, North Side Concept

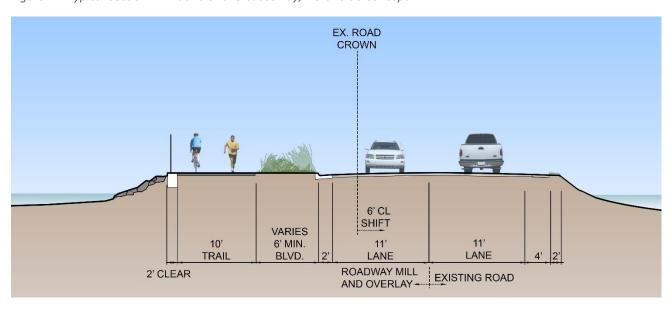




Figure 20. North Side Concept – Regional Park/School Area



Figure 21. Typical Section C – Regional Park/School Area, North Side Concept

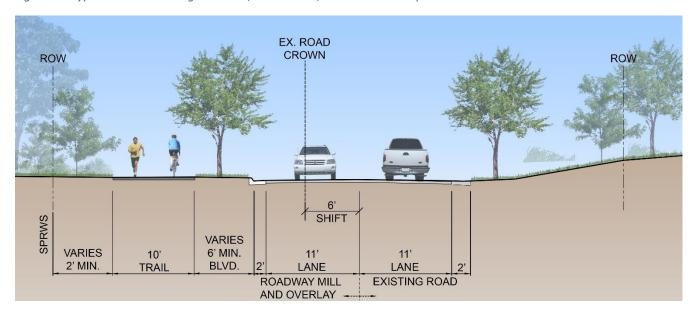




Figure 24. North Side Concept – Twin Lake Court Area



Figure 25. Typical Section D – Twin Lake Court Area, North Side Concept

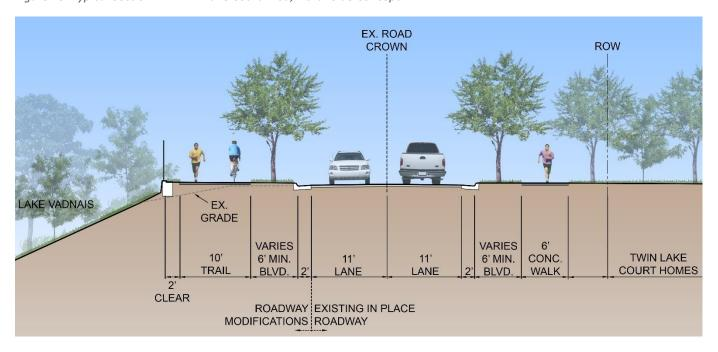




Figure 28. North Side Concept – John Mitchell Preserve Area

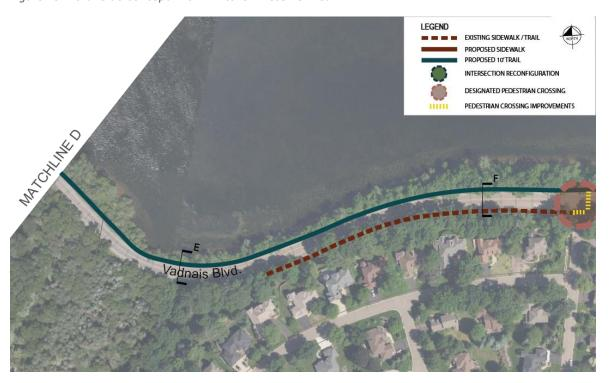


Figure 29. Typical Section E – John Mitchell Preserve Area, North Side Concept

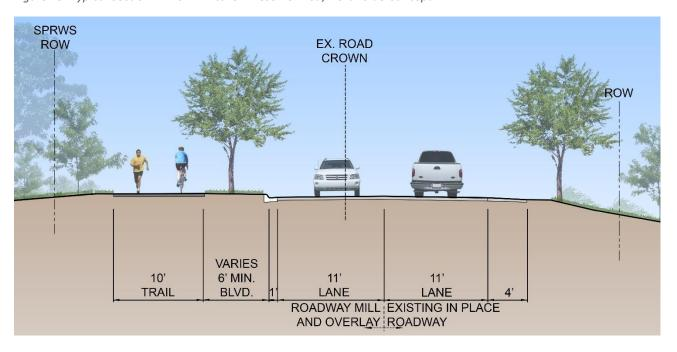




Figure 30. North Side Concept – John Mitchell Preserve Area

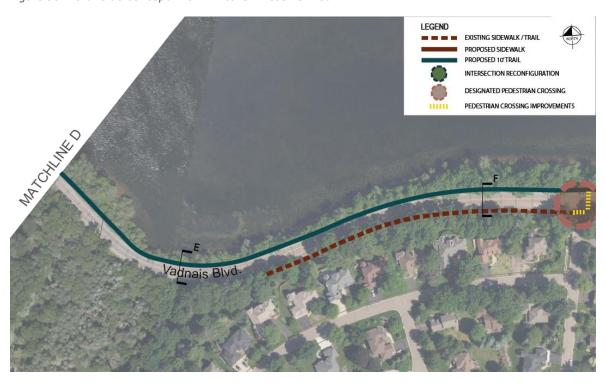


Figure 31. Typical Section F – John Mitchell Preserve Area, North Side Concept

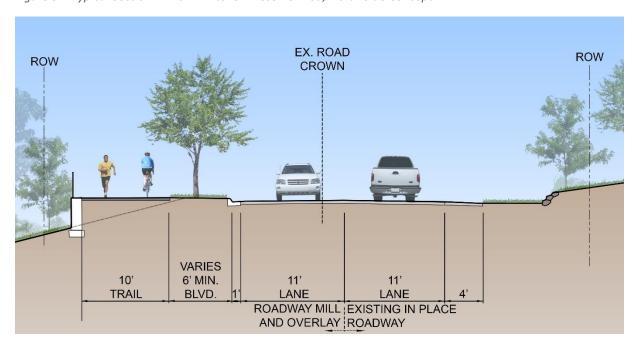




Figure 36. North Side Concept – Vadnais Lake Trailhead Area



Figure 37. Typical Section G – Vadnais Lake Trailhead Area, North Side Concept Alternative 1

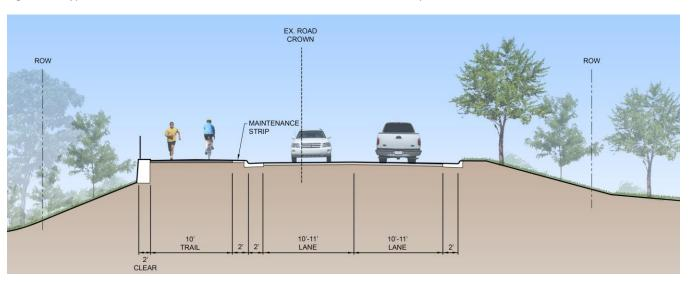




Figure 38. North Side Concept – Vadnais Lake Trailhead Area



Figure 39. Typical Section G – Vadnais Lake Trailhead Area, North Side Concept Alternative 2, Southerly Roadway Shift

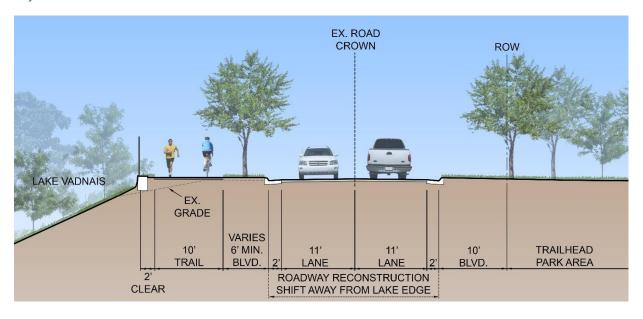




Figure 43. Typical Section H - Edgerton Street to County Road E - Alternative 1: Widen footprint to trail side

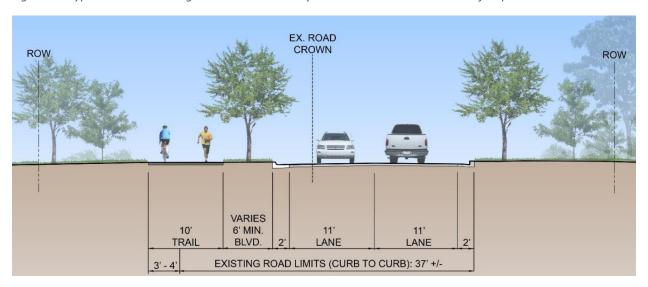


Figure 44. Typical Section H - Edgerton Street to County Road E - Alternative 2: Widening balanced east/west

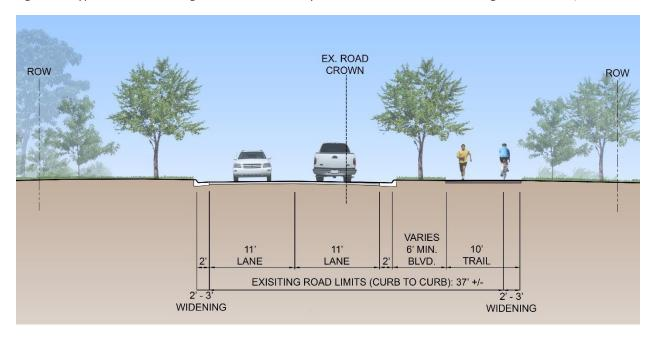
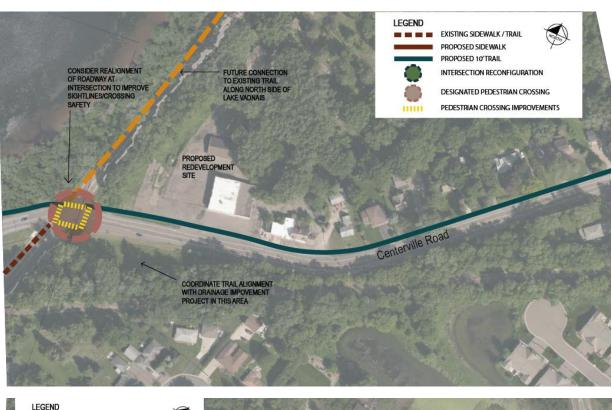




Figure 45. North Side Concept – Edgerton Street to County Road E







### **Appendix F. North Trail Design Layout**

Figure 46. Rice Street Approach

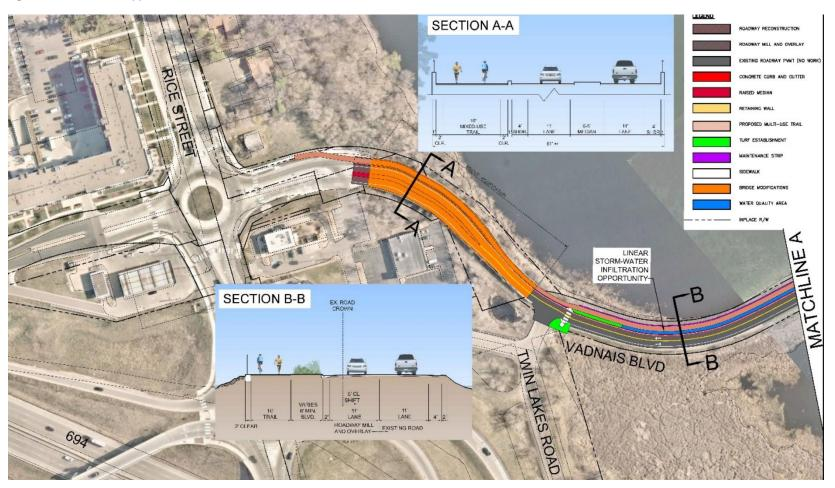




Figure 47. Vadnais Lake Causeway

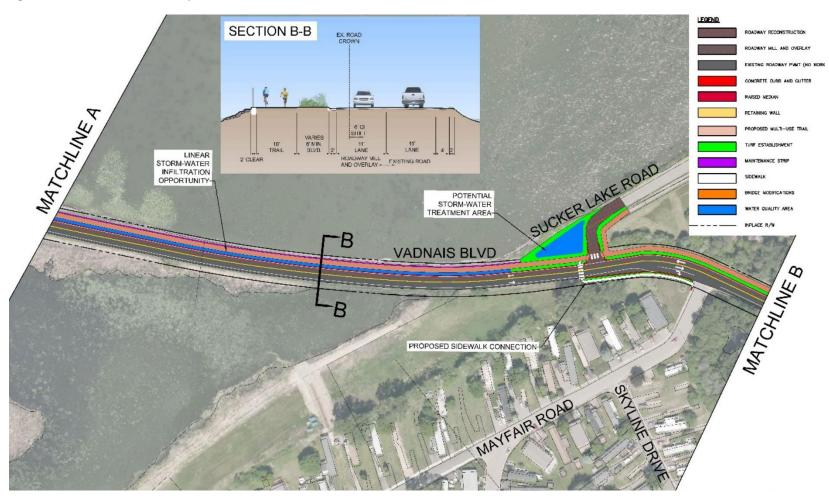




Figure 48. Regional Park/School Area

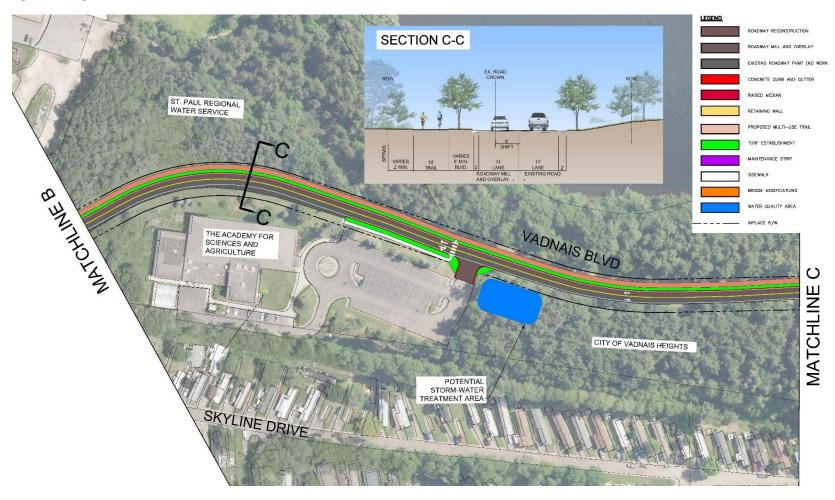




Figure 49. Twin Lake Court Area

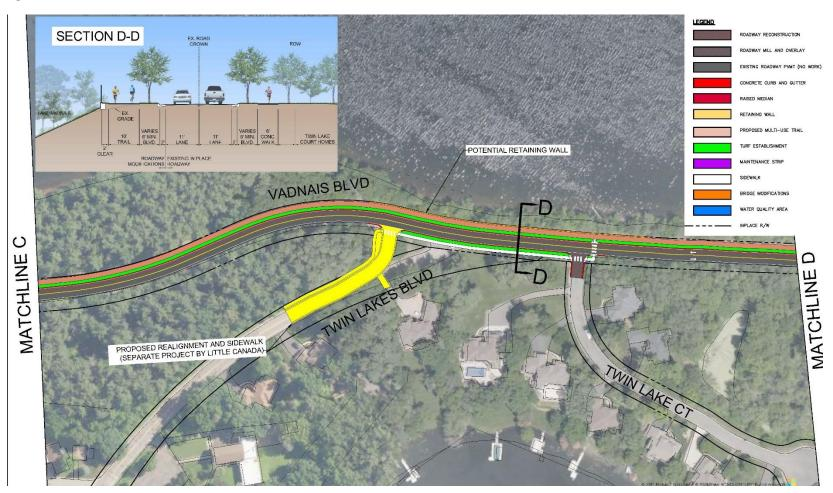




Figure 50. John Mitchell Preserve Area

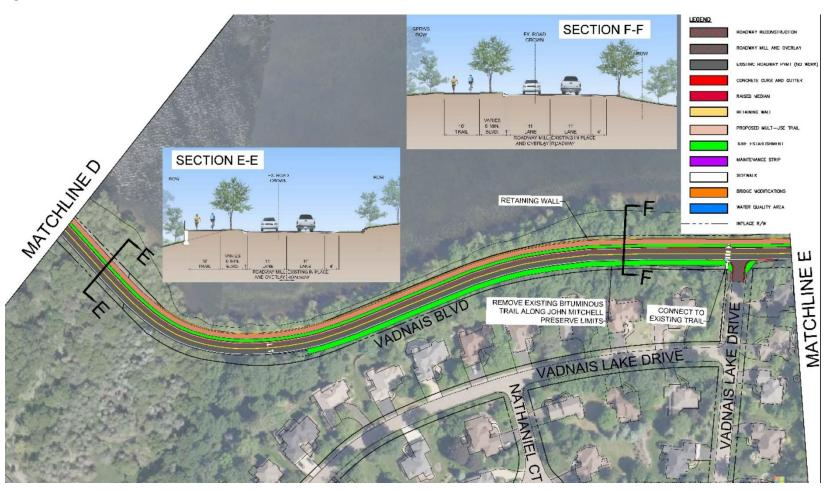
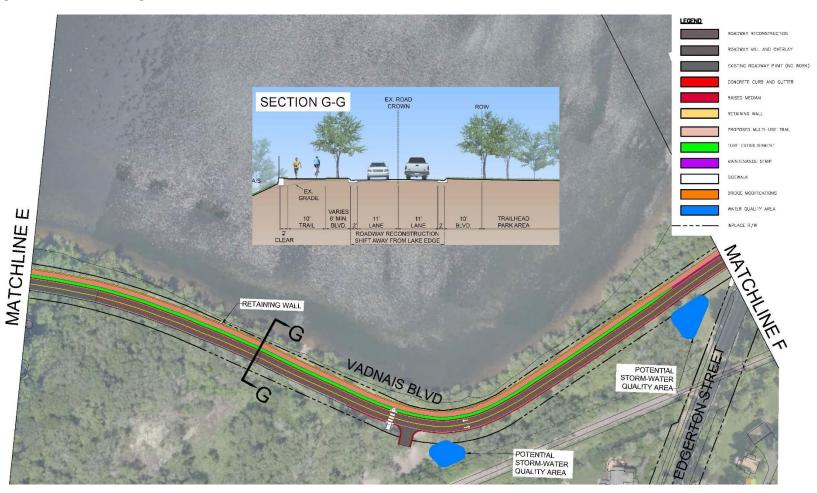




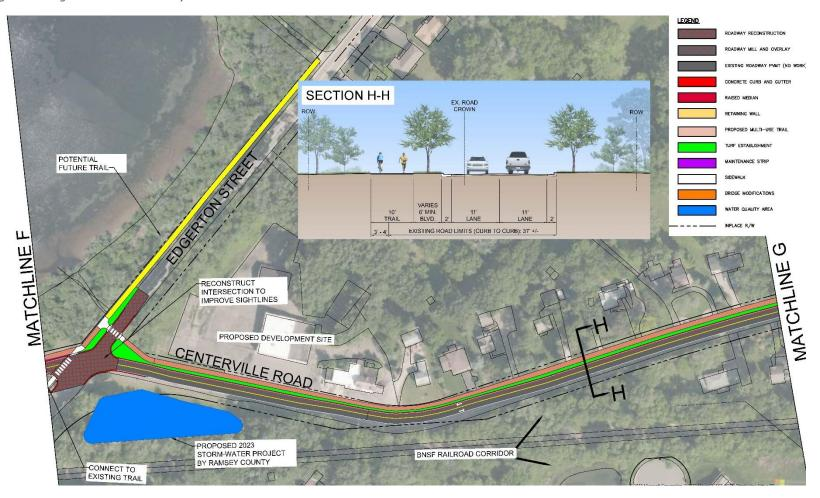
Figure 51. Vadnais Lake Regional Park Trailhead Area



# Vadnais Boulevard Trail Design Study



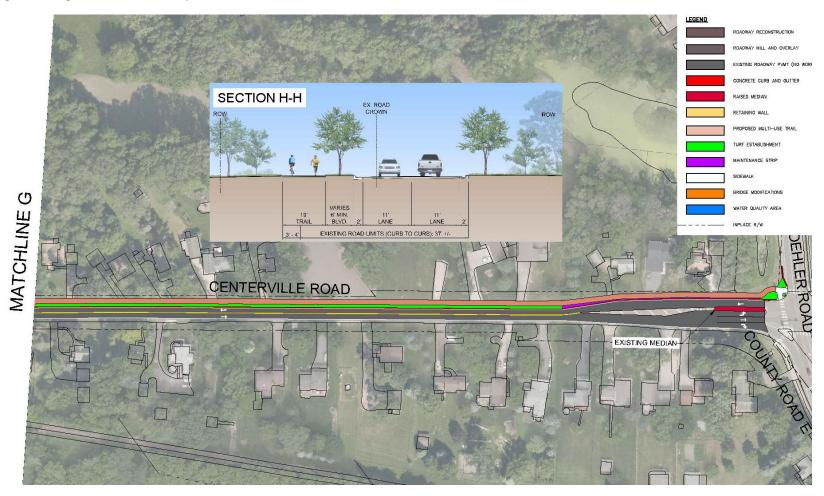
Figure 52. Edgerton Street to County Road E



# Vadnais Boulevard Trail Design Study



Figure 53. Edgerton Street to County Road E



Jim Hauth Public Works Director

**651.204.6050** *Phone* 651.204.6100 *Fax* jim.hauth@cityvadnaisheights.com



The City of Vadnais Heights 800 East County Road E Vadnais Heights, MN 55127

November 8, 2023

Elaine Koutsoukos Metropolitan Council 390 Robert Street North Saint Paul, MN 55101

Subject: Vadnais Boulevard Regional Trail - Snow and Ice Removal

Ms. Koutsoukos,

The purpose of this letter is to confirm that the City of Vadnais Heights accepts full responsibility to remove ice and snow from the proposed Vadnais Boulevard Regional Trail extending from Rice Street to Koehler Road to allow for year round bicycle and pedestrian use.

Sincerely,

Jim maum Dublic Works Discot

**Public Works Director** 



Metropolitan Council 390 Robert Street St. Paul, Minnesota 55101

AFSA K-12 #4074

Subject: Vadnais Boulevard Regional Trail – Regional Solicitation Submittal

Dear Metropolitan Council,

I am writing on behalf of the Academy for Sciences and Agriculture (AFSA) Charter School to strongly support the Ramsey County Vadnais Boulevard Regional Trail grant for the 2024 Metropolitan Council Regional Solicitation process. This trail will enhance pedestrian safety, foster multimodal connectivity, and provide valuable transit links to the community.

This trail aligns with our community's vision for active transportation and reduced vehicular congestion. This addition will provide our students with a safe pedestrian access along a major county road connecting inaccessible neighborhoods to the school. The completed regional trail system, showcases the community's dedication to enhancing local trail networks and the safety of children as they travel between school and their homes.

This addition would also provide a vital link between the core of Vadnais Heights and the Metro Transit bus route 62D along Rice Street, where a portion of students access our school. This strengthens public transit options and improves accessibility by bridging a current gap to the only Metro Transit fixed route bus line in the City of Vadnais Heights.

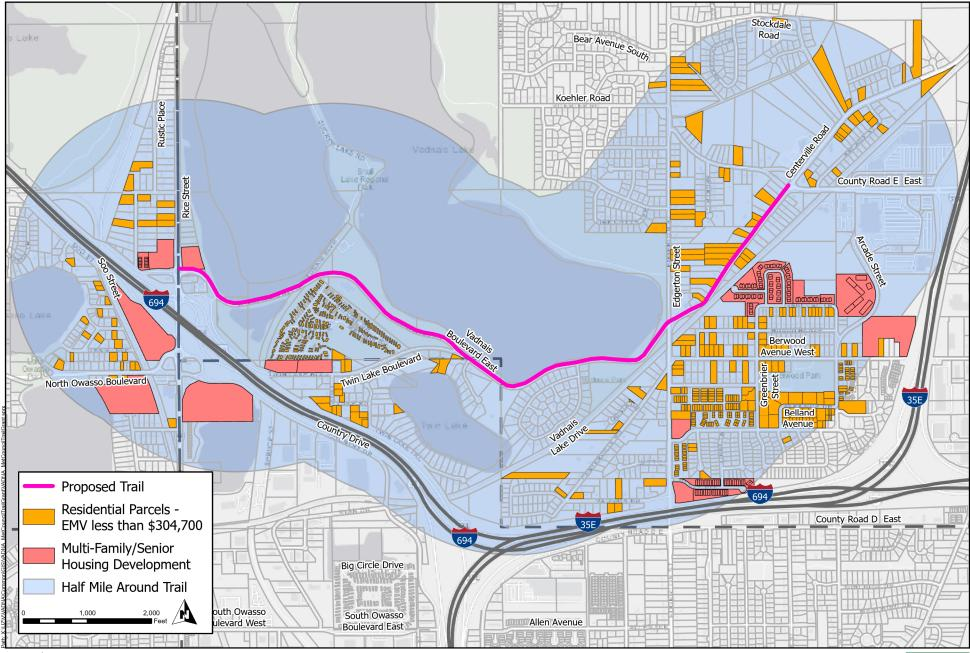
Lastly, the planned extension of the Metropolitan Council Tier 2 Regional Bicycle Trail Network along Trout Brook Regional Trail, extending to Vadnais Snail Lake Regional Park, is an exciting prospect for recreation and natural exploration. The Vadnais Boulevard Regional Trail will be an important link connecting multiple communities to the system.

We enthusiastically endorse the Ramsey County Vadnais Boulevard Regional Trail grant application, appreciating its multiple benefits for our children's safety, the community's safety, accessibility, sustainability and livability. Thank you for your consideration.

Sincerely,

Becky Meyer, Executive Director

AFSA K-12

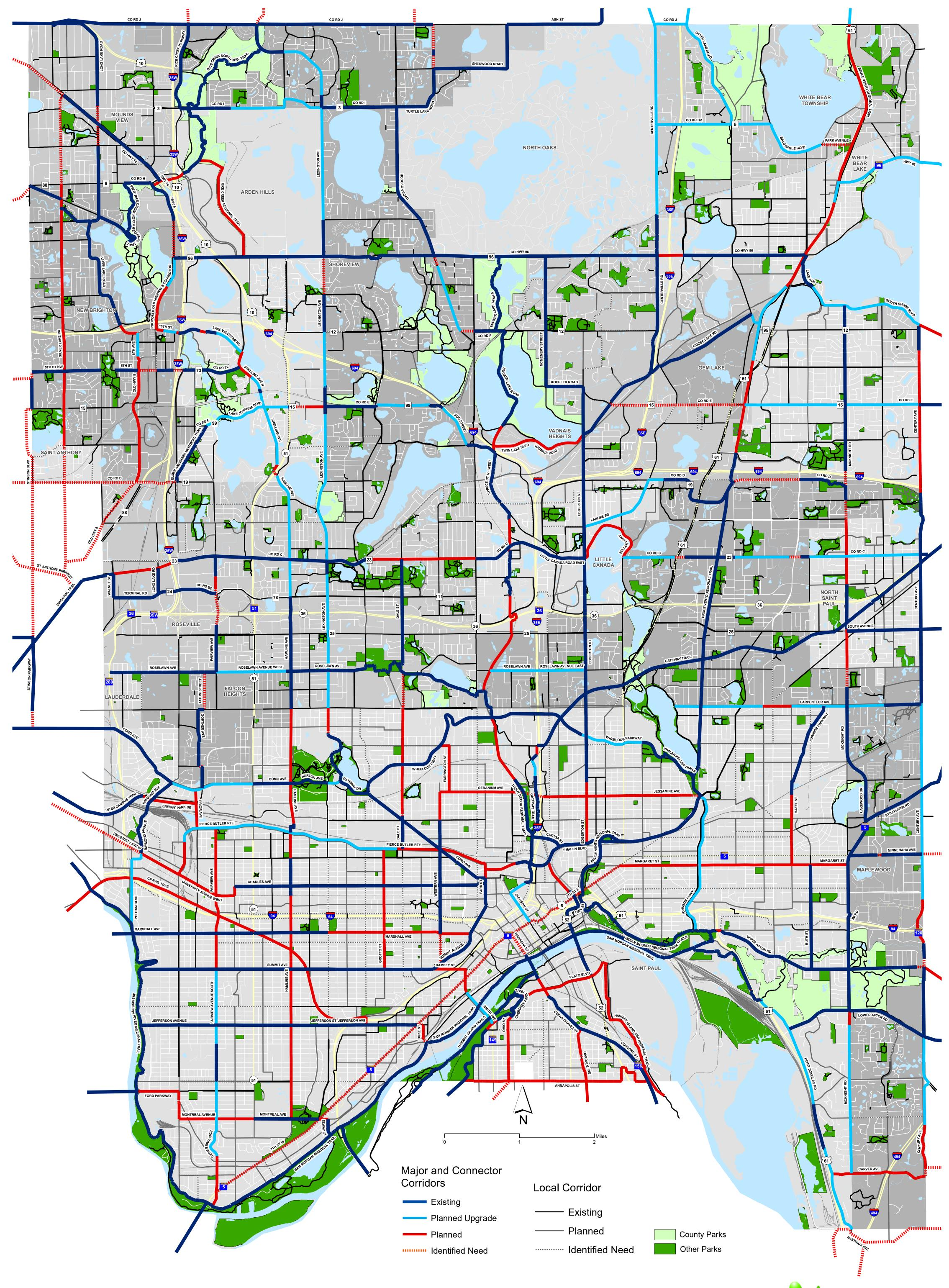




AFFORDABLE HOUSING AND MULTI-FAMILY RESIDENTIAL DEVELOPMENT LOCATED WITHIN 1/2 MILE AROUND PROPOSED VADNAIS BOULEVARD TRAIL Vadnais Heights, Minnesota



# Connected Ramsey Communities Bicycle Network







#### RESOLUTION CITY OF LITTLE CANADA RAMSEY COUNTY, MINNESOTA

# RESOLUTION APPROVING RAMSEY COUNTY GRANT APPLICATION AND COMMITMENT OF LOCAL FUNDS FOR VADNAIS BOULEVARD TRAIL PROJECT BETWEEN RICE STREET AND COUNTY ROAD E

**WHEREAS,** Ramsey County did a study of trail options along Vadnais Boulevard east of Rice Street and west of Koehler Road/County Road E; and,

**WHEREAS**, Ramsey County is considering the Vadnais Boulevard Trail Project to run east of Rice Street and west of Koehler Road/County Road E; and,

**WHEREAS**, the project would be funded with grant funds, Ramsey County funds, City of Little Canada funds, and the City of Vadnais Heights funds per Ramsey County's cost share policy; and

**WHEREAS**, Ramsey County intends to apply for Federal Regional Solicitation funds for funding years 2028 and 2029.

#### **NOW, THEREFORE BE IT RESOLVED,** that the City of Little Canada:

- 1.—Supports Ramsey County submitting for Federal Regional Solicitation Funds to help fund the Vadnais Boulevard Trail project.
- 2. Commits to the local funding match required as part of the Federal Regional Solicitation funding and Ramsey County's Cost Share Policy.

This Resolution was declared duly passed and adopted and was signed by the Mayor and attested to by the City Administrator this 24<sup>th</sup> day of May, 2023.

Thomas Fischer, Mayor

ATTEST:

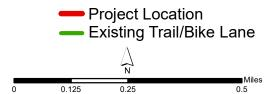
Christopher Heineman, City Administrator

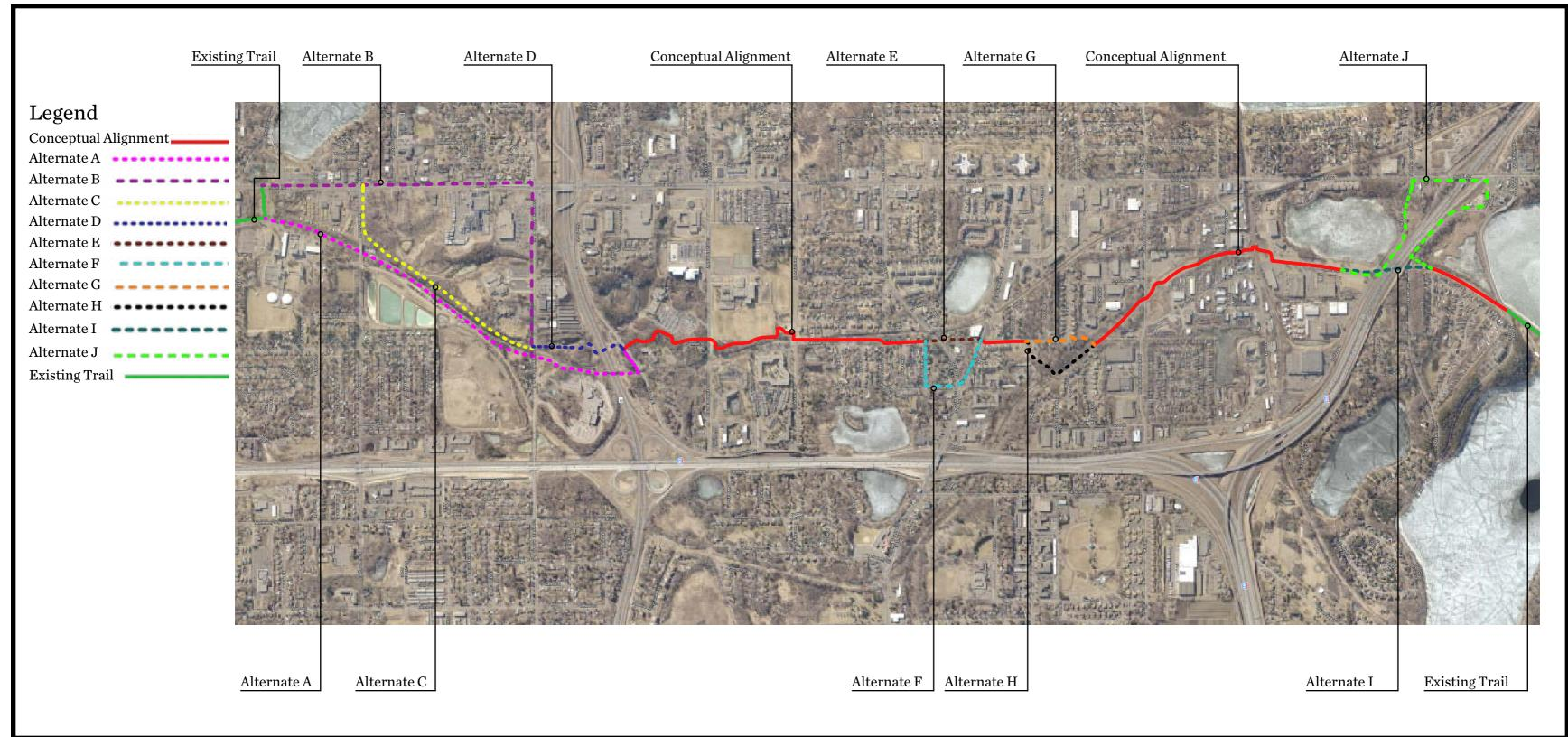
## 2024 Regional Solicitation Multiuse Trail Project

Project Location Map: Vadnais Boulevard (CSAH 16)/ Centerville Road (CSAH 59) Regional Trail











Contact Information:

2015 Van Dyke Street Maplewood, MN 55109

PH: 651-748-2500

Trout Brook Regional Trail - North Extension Conceptual Alignment



## **Build Your Own Profile**



# **Custom Geographic Profile**

At-a-glance facts about residents, households, and workforce. Data are largely derived from the U.S. Census Bureau. When a data point is missing or considered unreliable, it will not display or be labeled suppressed. See information about geographic profile sources.

Selected geography: Custom selection area



#### **Population**

Decennial Census	Custom Profile
2020	6,564

#### Age

Age (2017-2021)	Custom Prof	ile
Under 5 years	332	5.7%
5-9 years	500	8.5%
10-14 years	352	6.0%
15-17 years	131	2.2%
18-24 years	346	5.9%
25-34 years	923	15.7%
35-44 years	576	9.8%
45-54 years	740	12.6%
55-64 years	922	15.7%
65-74 years	582	9.9%
75-84 years	283	4.8%

174

#### Sex

Sex (2017-2021)		Custom Profile		
Male			2,655	45.3%
Female			3,207	54.7%

#### Race & Ethnicity

Race & Ethnicity (2017-2021)	Custom Pro	file
White	4,228	72.1%
Of Color	1,381	23.6%
Black or African American alone	561	9.6%
American Indian and Alaskan Native alone	suppressed	
Asian or Pacific Islander alone	433	7.4%
Other alone	suppressed	
Two or more races alone	189	3.2%
Hispanic or Latino (of any race)	suppressed	

#### Language

Language spoken (2017-2021)	Custom F	Profile
Population (5 years and older)	5,530	100.0%
English only	4,819	87.1%
Language other than English	suppressed	
Speaks English less than "very well"	370	6.7%

#### Disability

Disability status (2017-2021)	Custom	Profile
Total population for whom disability status is determined	5,862	100.0%
Population with a disability	641	10.9%

#### Nativity

Nativity (2017-2021) Custom Profile

#### Residency

Residence one year ago (2017-2021)	Custom I	Profile
Population (1 year and over in US)	5,836	100.0%
Same residence	5,335	91.4%
Different residence in the U.S.	499	8.5%
Different residence outside the U.S.	suppressed	

#### Income & Poverty

Household income (2021 dollars) (2017-2021)	<b>Custom Profile</b>	
Total households	2,662	100.0%
Less than \$35,000	663	24.9%
\$35,000-\$49,999	336	12.6%
\$50,000-\$74,999	377	14.2%
\$75,000-\$99,999	410	15.4%
\$100,000 or more	876	32.9%
Median household income (2021 dollars)	\$ 68,494	100.0%

Poverty (2017-2021) Custom F		Profile
All people for whom poverty status is determined	5,862	100.0%
With income below poverty	632	10.8%
With income 100-149 of poverty	525	9.0%
With income 150-199 of poverty	suppressed	
With income 200 of poverty or higher	4,593	78.4%
17 years and younger (percent of people under age 18)	suppressed	
18-24 (percent of people age 18-24)	suppressed	
25-34 (percent of people age 25-34)	suppressed	
35-44 (percent of people age 35-44)	suppressed	
45-54 (percent of people age 45-54)	suppressed	
55-64 (percent of people age 55-64)	97	10.5%
18-64 (percent of people 18-64)	297	8.5%
65 years and older (percent of people age 65+)	129	12.4%

#### Health Coverage

Health coverage (2017-2021)	Custom Pr	ofile
Total population age 65 and under for whom health insurance coverage status is determined	4,823	82.3%
Population 65 and under without health insurance coverage	201	4.2%

#### Housing

Housing		
Il housing units (2017-2021) Custom Profile		
Total housing units	2,888	100.0%
Owned and Rental Housing (2017-2021)	Custom	Profile
Vacant housing units (seasonal units included)	226	7.8%
Occupied housing units	2,662	92.2%
Average household size	. 0.9	100.0%
Owner-occupied	1,761	61.0%
Average household size	0.9	100.0%
Renter-occupied	901	31.2%
Average household size	0.9	100.0%
Year built (2017-2021)	Custom	Profile
2010 or later	291	10.1%
2000-2009	115	4.0%
1970-1999	1,804	62.5%
1940-1969	565	19.5%
1939 or earlier	114	3.9%
Households (2017-2021)	Custom Profile	
Total households	2,662	100.0%
Households by type (2017-2021)	Custom	Duafila
Family households		
	1,469	55.2%
With children under 18 years	631	23.7%
Married-couple family households	1,110	41.7%
With children under 18 years	375	14.1%
Single-person family households	359	13.5%
With children under 18 years	256	9.6%
Nonfamily households	1,193	44.8%
Householder living alone	1,002	37.6%
65 years and over	471	17.7%

Households with one or more children under 18 years	631	23.7%
Households with one or more people 65 years and over	856	32.1%
Year householder moved into unit (2017-2021)	Custom	Profile
Moved in 2010 or later	1,505	56.5%
Moved in 2000-2009	465	17.4%
Moved in 1990-1999	350	13.1%
Moved in 1989 or earlier	342	12.9%
Cost-burdened households (2017-2021)	Custom	Profile
All households for which cost burden is calculated	2,624	100.0%
Cost-burdened households	835	31.8%
Owner households for which cost burden is calculated	1,752	100.0%
Cost-burdened owner households	328	18.7%
Renter households for which cost burden is calculated	871	100.0%
Cost-burdened renter households	507	58.2%
Rent paid (2017-2021)	Custom	Profile
Households paying rent	872	100.0%
Median rent paid (2021 dollars)	\$ suppressed	

#### Transportation

Vehicles per household (2017-2021)		Custom I	Profile
No vehicles		suppressed	
1 vehicle available		1,111	41.7%
2 vehicles available	•	965	36.3%
3 or more vehicles available		496	18.6%
Transportation to work (2017-2021)		Custom I	Profile
Workers (16 years and older)		2,827	100.0%
Car, truck, or van (including passengers)		2,480	87.7%
Public transportation		suppressed	
Walked, biked, worked at home, or other		337	11.9%
Travel time to work (2017-2021)		Custom I	Profile
Total workers age 16+ (not home based)		2,549	100.0%
Less than 10 minutes		suppressed	
10-19 minutes		733	28.7%

20-29 minutes	705	27.7%
30 minutes or longer	931	36.5%

#### Workforce

Educational attainment (2017-2021)	Custom	Profile
Population (25 years and older)	4,200	100.0%
Less than high school	283	6.7%
High school diploma or GED	1,061	25.3%
Some college or associate's degree	1,364	32.5%
Bachelor's Degree	892	21.2%
Graduate or professional degree	600	14.3%
High school graduate or higher	3,917	93.3%
Bachelor's degree or higher	1,491	35.5%
Working Adults (2017-2021)	Custom	Profile
Total civilian non-institutionalized population, age 18-64	3,508	100.0%
Working age adults who are employed	2,798	79.8%
Civilian labor force	2,965	100.0%
Unemployed	167	5.6%
Total employed workers (LEHD) (2020)	Custom	Profile
Total employed workers	2,475	100.0%
Westerness (0000)		D (1)
Worker age (2020)	Custom	
Age 29 or younger	583	23.6%
Age 30 to 54	1,256	50.7%
Age 55 or older	636	25.7%
Workers by earnings (2020)	Custom	Profile
\$15,000 per year or less	473	19.1%
\$15,001 to \$39,999 per year	620	25.1%
\$40,000 or more per year	1,382	55.8%
\$40,000 or more per year	1,382	55.8%
\$40,000 or more per year  Workers by industry of employment (2020)	1,382 <b>Custom</b>	
Workers by industry of employment (2020)	Custom	Profile
Workers by industry of employment (2020)  Accommodation and food services	Custom	Profile

Construction	108	4.4%
Educational services	68	2.8%
Finance and insurance	176	7.1%
Health care and social assistance	457	18.5%
Information	43	1.7%
Management of companies and enterprises	132	5.3%
Manufacturing	349	14.1%
Mining, quarrying, and oil and gas extraction	suppressed	
Other services (excluding public administration)	98	4.0%
Professional, scientific, and technical services	195	7.9%
Public administration	suppressed	
Real estate and rental and leasing	40	1.6%
Retail trade	224	9.1%
Transportation and warehousing	68	2.7%
Utilities	suppressed	
Whalesale treeds	457	
Wholesale trade	153	6.2%
wholesale trade	153	6.2%
Workers by race (2020)	Custom P	
Workers by race (2020)	Custom P	Profile
Workers by race (2020) White alone	<b>Custom P</b> 1,882	Profile 76.1%
Workers by race (2020) White alone Black or African American alone	<b>Custom P</b> 1,882 215	<b>Profile</b> 76.1% 8.7%
Workers by race (2020) White alone Black or African American alone American Indian or Alaska Native alone	<b>Custom P</b> 1,882 215 12	76.1% 8.7% 0.5%
Workers by race (2020) White alone Black or African American alone American Indian or Alaska Native alone Asian alone	Custom P 1,882 215 12 310	76.1% 8.7% 0.5%
Workers by race (2020) White alone Black or African American alone American Indian or Alaska Native alone Asian alone Native Hawaiian or Other Pacific Islander alone	Custom P  1,882  215  12  310  suppressed	76.1% 8.7% 0.5% 12.5%
Workers by race (2020) White alone Black or African American alone American Indian or Alaska Native alone Asian alone Native Hawaiian or Other Pacific Islander alone Two or more race groups	Custom P  1,882  215  12  310  suppressed  55	76.1% 8.7% 0.5% 12.5%
Workers by race (2020) White alone Black or African American alone American Indian or Alaska Native alone Asian alone Native Hawaiian or Other Pacific Islander alone Two or more race groups	Custom P  1,882  215  12  310  suppressed  55	76.1% 8.7% 0.5% 12.5% 2.2% 4.8%
Workers by race (2020) White alone Black or African American alone American Indian or Alaska Native alone Asian alone Native Hawaiian or Other Pacific Islander alone Two or more race groups Hispanic or Latino (of any race)	Custom P  1,882  215  12  310  suppressed  55  118	76.1% 8.7% 0.5% 12.5% 2.2% 4.8%
Workers by race (2020) White alone Black or African American alone American Indian or Alaska Native alone Asian alone Native Hawaiian or Other Pacific Islander alone Two or more race groups Hispanic or Latino (of any race)  Workers by educational attainment (2020)	Custom P  1,882  215  12  310  suppressed  55  118  Custom	76.1% 8.7% 0.5% 12.5% 2.2% 4.8%
Workers by race (2020) White alone Black or African American alone American Indian or Alaska Native alone Asian alone Native Hawaiian or Other Pacific Islander alone Two or more race groups Hispanic or Latino (of any race)  Workers by educational attainment (2020) Less than high school	Custom P  1,882  215  12  310  suppressed  55  118  Custom 1	76.1% 8.7% 0.5% 12.5% 2.2% 4.8%  Profile 7.1%

#### LEARN HOW TO USE THE BUILD YOUR OWN CUSTOM PROFILE TOOL:

VIEW THE VIDEO

READ THE GUIDE

Minnesota Compass is a project of Wilder Research @2023. All rights reserved.

Vadnais Boulevard/Centerville Road Regional Trail

							_		- 0		-
North	ı Ali	gnn	nent	De	etai	led (	Cost I	Estima	ate (	202	3\$)

Item No.	Item Description	Unit	Unit Cost	Total Estimated Quantities	Total Estimated Cost - 2022\$	Total Estimated Cost - 2023\$ (2022 x 1.06)
2021.501	MOBILIZATION	LUMP SUM	\$420,000.00	1	\$420,000	\$445,200
2021.601	CONSTRUCTION SURVEYING	LUMP SUM	\$60,000.00	1	\$60,000	\$63,600
2031.502	FIELD OFFICE TYPE D	EACH	\$40,000.00	1	\$40,000	\$42,400
2101.524	CLEARING AND GRUBBING ALLOWANCE	LUMP SUM	\$25,000.00	1	\$25,000	\$26,500
2104.503	REMOVE SEWER PIPE/CULVERT	LIN FT	\$10.00	500	\$5,000	\$5,300
2104.503	SAWING BIT PAVEMENT (FULL DEPTH)	LIN FT	\$8.00	11000	\$88,000	\$93,280
2104.503	REMOVE CURB & GUTTER	LIN FT	\$8.00	200	\$1,600	\$1,696
2104.504	REMOVE PAVEMENT	SQ YD	\$15.00	17500	\$262,500	\$278,250
2104.504	REMOVE DRIVEWAY PAVEMENT	SQ YD	\$25.00	600	\$15,000	\$15,900
2104.518	REMOVE CONCRETE SIDEWALK	SQ FT	\$3.50	1000	\$3,500	\$3,710
2104.601	MISCELLANEOUS REMOVALS ALLOWANCE	LUMP SUM	\$25,000.00	1	\$25,000	\$26,500
			4			
2106.507	SELECT GRANULAR EMBANKMENT (CV)	CU YD	\$35.00	1675	\$58,625	\$62,143
2106.507	EXCAVATION - COMMON	CU YD	\$30.00	2000	\$60,000	\$63,600
2106.507	COMMON EMBANKMENT (CV)	CU YD	\$15.00	4000	\$60,000	\$63,600
2211.507	AGGREGATE BASE (CV) CLASS 5	CU YD	\$50.00	3000	\$150,000	\$159,000
2232.504	MILL BITUMINOUS SURFACE (2.0")	SQ YD	\$10.00	12200	\$122,000	\$129,320
2360.509	TYPE SP 12.5 WEARING COURSE MIX (5;L)	TON	\$95.00	2600	\$247,000	\$261,820
2360.509	TYPE SP 12.5 BIT PATCHING MIX (4;L)	SY	\$60.00	200	\$12,000	\$12,720
2401.601	BRIDGE MODIFICATION ALLOWANCE	LUMP SUM	\$750,000.00	1	\$750,000	\$795,000
2411.603	RETAINING WALL	SQ FT	\$50.00	10000	\$500,000	\$530,000
2502 502	CTORAL CENTER	LINIET	¢00.00	10000		
2503.503	STORM SEWER PIPE	LIN FT	\$90.00	10000	\$900,000	\$954,000
2506.502	STORM SEWER STRUCTURE	EACH	\$4,500.00	50	\$225,000	\$238,500
2506.601	WATER QUALITY ALLOWANCE	LUMP SUM	\$300,000.00	1	\$300,000	\$318,000

2521.518	4" CONCRETE WALK	SQ FT	\$8.00	5550	\$44,400	\$47,064
2521.518	6" CONCRETE WALK	SQ FT	\$12.00	3000	\$36,000	\$38,160
2521.518	3" BITUMINOUS WALK	SQ FT	\$4.00	112000	\$448,000	\$474,880
2531.503	CONCRETE CURB & GUTTER DESIGN B624	LIN FT	\$35.00	13500	\$472,500	\$500,850
2531.504	6" CONCRETE DRIVEWAY PAVEMENT	SQ YD	\$90.00	700	\$63,000	\$66,780
2531.504	TRAIL LIGHTING ALLOWANCE	LUMP SUM	\$100,000.00	1	\$150,000	\$159,000
2531.618	TRUNCATED DOMES	SQ FT	\$65.00	320	\$20,800	\$22,048
2563.601	TRAFFIC CONTROL ALLOWANCE	LUMP SUM	\$60,000.00	1	\$60,000	\$63,600
2571.524	LANDSCAPING ALLOWANCE	LUMP SUM	\$100,000.00	1	\$100,000	\$106,000
2573.601	EROSION CONTROL ALLOWANCE	LUMP SUM	\$100,000.00	1	\$100,000	\$106,000
2574.507	BOULEVARD TOPSOIL BORROW	CU YD	\$35.00	3000	\$105,000	\$111,300
2575.504	SODDING TYPE SALT TOLERANT	SQ YD	\$10.00	18000	\$180,000	\$190,800
2582.501	SIGNING AND STRIPING ALLOWANCE	LUMP SUM	\$50,000.00	1	\$50,000	\$53,000
	CONTINGENCY (30%)	LUMP SUM	\$1,900,000	1	\$1,900,000	\$2,014,000
	TOTAL TRAIL CONSTRUCTION				\$8,100,000	\$8,543,521
	TOTAL TRAIL CONSTRUCTION	1	1		30,100,000	30,343,321



# Vadnais Boulevard/Centerville Road Regional Trail - Multiuse Trail and Bicycle Facilities Application

Applicant: Ramsey County

**Project Location:** Vadnais Boulevard/Centerville Road: Rice Street to Koehler Road

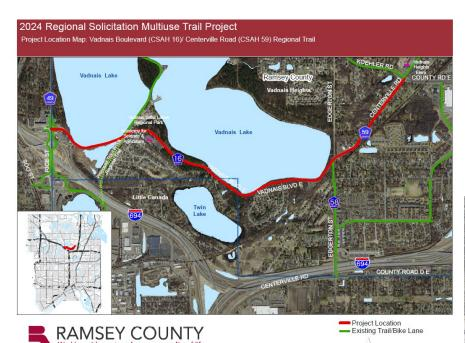
Total Project Cost:\$8,543,521Requested Federal Dollars:\$5,500,000Local Match Dollars:\$3,043,521

#### **Project Description:**

Construction of a 2.3 mile 10 foot wide bituminous multiuse trail and 6 foot boulevard along Vadnais Boulevard (CSAH 16)/Centerville Road (CSAH 59) extending from Rice Street to Koehler Road in the City of Vadnais Heights and the City of Little Canada, Ramsey County.

#### **Project Benefits:**

The Vadnais Boulevard/Centerville Road Regional Trail follows a Met Council Tier 2 RBTN and traverses the picturesque 1,252 acre Vadnais Snail Lakes Regional Park and East and West Vadnais Lakes. Other key connections include the future Trout Brook Regional Trail, Vadnais Heights Elementary School, the Academy for Science and Agriculture, a new Safe Routes to School trail along Koehler Road and the only Metro Transit route to serve Vadnais Heights and Little Canada along Rice Street. Bicyclists and pedestrians will enjoy a significantly improved level of safety and reduced level of stress when utilizing the new separated trail compared to the current situation where an unprotected wide shoulder must be utilized. Critical Crash Rates in the corridor have been more than two times that of other similar roadways over the most recent 10 year period.







Segment: Vadnais Boulevard: Rice Street to Koehler Road

Period: 2013-2022 (10 yrs)





## 89 Crashes (by severity)

- 1 K (Fatal)
- 3 A (Serious Injury)
- 8 B (Minor Injury)
- 13 C (Possible Injury)
- 64 PDO (Property Damage Only)

## 89 Crashes (by type)

- 1 Pedestrian
- 3 Bike
- 23 Single Vehicle Run Off Road
- 2 Single Vehicle Other
- 4 Sideswipe Same Direction
- 2 Sideswipe Opposing
- 21 Rear End
- 5 Head On

- 10 Left Turn
- 11 Angle
- 7 Other

# Basic segment crash performance

10
1
3
8
13
64
2.2
3500

Segment Crash Rate = 3.17 per million
vehicle-miles
Segment Severity Rate = 4.66
Segment Crash Density = 4 crashes per
mile per year

Critical Rate	Crash Rate	K	m	AADT	Length	Period(yrs)
2.47	1.8	2.576	28.105	3500	2.2	10





## Rice St. (CSAH 49) & Vadnais Blvd. (CSAH 16)

### 26 Crashes (by severity)

- 2 B (Minor Injury)
- 2 C (Possible Injury)
- 22 PDO (Property Damage Only)

### 26 Crashes (by type)

- 1 Bike
- 1 Single Vehicle Run-off Rd
- 1 Sideswipe Same Direction
- 14 Rear End
- 1 Head on
- 2 Left Turn
- 2 Angle
- 4 Other

Intersection Configuration changed in 2019-2020 All other intersections have three or less crashes

## Vadnais Blvd. (CSAH 16)/Centerville Rd (CSAH 59) & Edgerton St. (CSAH 58)



### 4 Crashes (by severity)

- 1 Fatal
- 2 Possible Injury
- 1 PDO (Property Damage Only)

### 4 Crashes (by type)

- 1 Single Vehicle Other
- 1 Sideswipe Opposing
- 2 Angle

## Centerville Rd (CSAH 59) & Koehler Rd. (CSAH 14)/County Rd. E (CSAH 15)



### 32 Crashes (by severity)

- 1 A (Serious Injury)
- 5 B (Minor Injury)
- 6 C (Possible Injury)
- 20 PDO (Property Damage Only)

### 32 Crashes (by type)

- 1 Pedestrian
- 2 Bike
- 4 Single Vehicle Run-off Rd
- 1 Sideswipe Same Direction •
- 1 Sideswipe Opposing

- 3 Head on
- 8 Left Turn
- 5 Angle 1 Other

6 Rear End

All other intersections have three or less crashes

Rice St. (CSAH 49) & Vadnais Blvd. (CSAH 16)

# Basic intersection crash performance

Input Analysis Period (in years)	10
Input # of Fatal Crashes at Intersection (Not # of Persons Killed)	0
Input # of 'A' Severity Crashes at Intersection	0
Input # of 'B' Severity Crashes at Intersection	2
Input # of 'C' Severity Crashes at Intersection	2
Input # of Property Damage Crashes at Intersection	22
Input Average # of Vehicles Entering Intersection Daily *	17500

\*Average number of vehicles entering intersection can be calculated by adding ADTs for all of the intersection legs, and then dividing that by 2. This assumes that directional split of the roadway for the average day is 50/50.

Calculate		CCR=1.6
Intersecti	on Crash Rate = 0.41	per
million en	itering vehicles	
Intersecti	on Severity Rate = 0.5	
Intersecti	on Crash Density = 2.6	;
crashes p	er year	

Vadnais Blvd. (CSAH 16)/Centerville Rd (CSAH 59) & Edgerton St. (CSAH 58)

# Basic intersection crash performance

Input Analysis Period (in years)	10
Input # of Fatal Crashes at Intersection (Not # of Persons Killed)	1
Input # of 'A' Severity Crashes at Intersection	0
Input # of 'B' Severity Crashes at Intersection	2
Input # of 'C' Severity Crashes at Intersection	0
Input # of Property Damage Crashes at Intersection	1
Input Average # of Vehicles Entering Intersection Daily *	7200

\*Average number of vehicles entering intersection can be calculated by adding ADTs for all of the intersection legs, and then dividing that by 2. This assumes that directional split of the roadway for the average day is 50/50.

Calculate	CCR=0.41
Intersection Crash Rate = 0.15	per
million entering vehicles	
Intersection Severity Rate = 0.4	46
Intersection Crash Density = 0	.4
crashes per year	

Period(yrs) Critical Rate Crash Rate Critical Rate Crash Rate AADT AADT Period(yrs) m m 1.60 1.4 1.282 63.875 17500 10 0.41 0.18 2.576 26.28 7200

Centerville Rd (CSAH 59) & Koehler Rd. (CSAH 14)/County Rd. E (CSAH 15)

Basic intersection crash

performance

Input Analysis Period (in years)	10
Input # of Fatal Crashes at Intersection (Not # of Persons Killed)	0
Input # of 'A' Severity Crashes at Intersection	1
Input # of 'B' Severity Crashes at Intersection	5
Input # of 'C' Severity Crashes at Intersection	6
Input # of Property Damage Crashes at Intersection	20
Input Average # of Vehicles Entering Intersection Daily *	9700

\*Average number of vehicles entering intersection can be calculated by adding ADTs for all of the intersection legs, and then dividing that by 2. This assumes that directional split of the roadway for the average day is 50/50.

Calculate	CCR=0.87
Intersection Crash Rate = 0.9	per
million entering vehicles	
Intersection Severity Rate = 1.44	
Intersection Crash Density = 3.2	
crashes per year	

Critical Rate	Crash Rate	K	m	AADT	Period(yrs)
0.87	0.54	2.576	35.405	9700	10





Sara Svir Principal

3645 Centerville Rd., Vadnais Heights, MN 55127 (651) 653-2858

October 9th, 2023

Metropolitan Council 390 Robert Street St. Paul, Minnesota 55101

Subject: Vadnais Boulevard Regional Trail – Regional Solicitation Submittal

Dear Metropolitan Council,

I am writing on behalf of Vadnais Heights Elementary School (White Bear Lake Area Schools - ISD 624) to strongly support the Ramsey County Vadnais Boulevard Regional Trail grant for the 2024 Metropolitan Council Regional Solicitation process. This trail will enhance pedestrian safety, foster multimodal connectivity, and provide valuable transit links to the community.

This trail aligns with our community's vision for active transportation and reduced vehicular congestion. This addition will provide our students with safe pedestrian access along a major county road connecting inaccessible neighborhoods to the school. The completed regional trail system showcases the communities dedication to enhancing local trail networks and the safety of children as they travel between school and their homes.

This addition would also provide a vital link between the core of Vadnais Heights and the Metro Transit bus route 62D, which strengthens public transit options and improves accessibility by bridging a current gap to the only Metro Transit fixed route bus line in the City of Vadnais Heights.

Lastly, the planned extension of the Metropolitan Council Tier 2 Regional Bicycle Trail Network along Trout Brook Regional Trail, extending to Vadnais Snail Lake Regional Park, is an exciting prospect for recreation and natural exploration. The Vadnais Boulevard Regional Trail will be an important link connecting multiple communities to the system.

We enthusiastically endorse the Ramsey County Vadnais Boulevard Regional Trail grant application, appreciating its multiple benefits for our children's safety, the communities safety, accessibility, sustainability and livability. Thank you for your consideration.

Sincerely,

(Sara A. (Svir

Sara Svir, Principal Vadnais Heights Elementary

#### CITY OF VADNAIS HEIGHTS COUNTY OF RAMSEY STATE OF MINNESOTA

# RESOLUTION NO. #23-0\$-76

# RESOLUTION APPROVING RAMSEY COUNTY GRANT APPLICATION AND COMMITMENT OF LOCAL FUNDS FOR VADNAIS BOULEVARD TRAIL PROJECT BETWEEN RICE STREET AND KOEHLER ROAD/COUNTY ROAD E

WHEREAS, Ramsey County did a study of trail options along Vadnais Boulevard east of Rice Street and west of Koehler Road

**WHEREAS**, Ramsey County is considering the Vadnais Boulevard Trail Project to run east of Rice Street and west of Koehler Road/County Road E

WHEREAS, the project would be funded with grant funds, Ramsey County funds, City of Vadnais Heights funds and City of Little Canada funds per Ramsey County's cost share policy; and

**WHEREAS**, Ramsey County intends to apply for Federal Regional Solicitation funds for funding years 2028 and 2029

#### NOW, THEREFORE BE IT RESOLVED, that the City of Vadnais Heights:

- 1. Supports Ramsey County submitting for Federal Regional Solicitation Funds to help fund the Vadnais Boulevard Trail project.
- 2. Commits to the local funding match required as part of the Federal Regional Solicitation funding and Ramsey County's Cost Share Policy.

This Resolution was declared duly passed and adopted and was signed by the Mayor and attested to by the City Administrator this **2** day of **May**, 2023.

Attest:

Mike Krachmer, Mayor

Kevin Watson, City Administrator

(SEAL)