Business Advisory Committee

February 6, 2024



•

113A

BROOKLYN PARK | CRYSTAL | ROBBINSDALE | MINNEAPOLIS

T Metro Transit

13A



Today's Topics

- Call to Order and Welcome
- Approval of December 5 BAC Meeting Minutes
- Metro Transit Safety and Security Initiatives
- Network Now Update
- 2024 Schedule Overview
- Anti-Displacement Update





The public can submit written comments to Nkongo Cigolo (<u>Nkongo.Cigolo@metrotransit.org</u>)

Metro Transit Safety and Security Initiatives





Metro Transit Police Department Update

Chief Ernest Morales III



Chief's Vision Plan: Mission First, People Always


Committed to Our Staff

5

by building a strong culture & prioritizing the overall well-being of each & every member of the MTPD.

- **Committed to Training & Education** by giving everyone the opportunity to grow with the department.
- Committed to Our Community by investing in innovative solutions & building & strengthening partnerships to address larger societal issues – together.
- **Committed to Trust & Integrity** through open communication & operating with transparency.
- Committed to Technology

by continuously looking ahead to what's ahead, while using state of the art equipment & data *now* to guide our methods.



Chief Morales on the Listening Sessions Tour January 3, 2024



Chief's Vision Plan: *Mission First, People Always cont.*

I am committed to leading the Metro Transit Police Department into its brightest chapter yet by building a culture that is well-respected throughout Minnesota & beyond.

That culture is one that encourages collaboration, promotes innovation, & proactively addresses emerging challenges with strategic solutions.

A culture where the professional & personal growth & wellbeing of each & every member of the MTPD is paramount to our overall success.

At the MTPD, we take pride in leading with integrity, empathy, & professionalism.

estw

6





Q1 to Q4 2023 Data: Key Takeaways

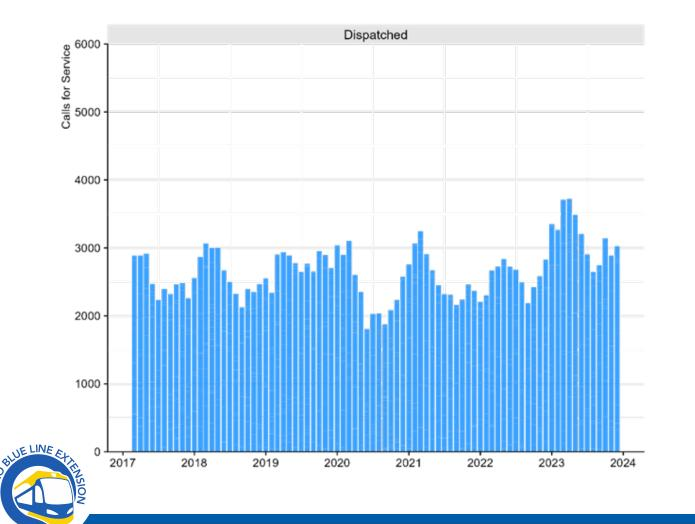
- Overall Crime Down 25%
- **Top 7 Down 13%**
- **Officer-Initiated Calls Up 24%**
- Customer LRT Complaints Down 44%







Q1 to Q4 2023 Data: Dispatch Calls For Service

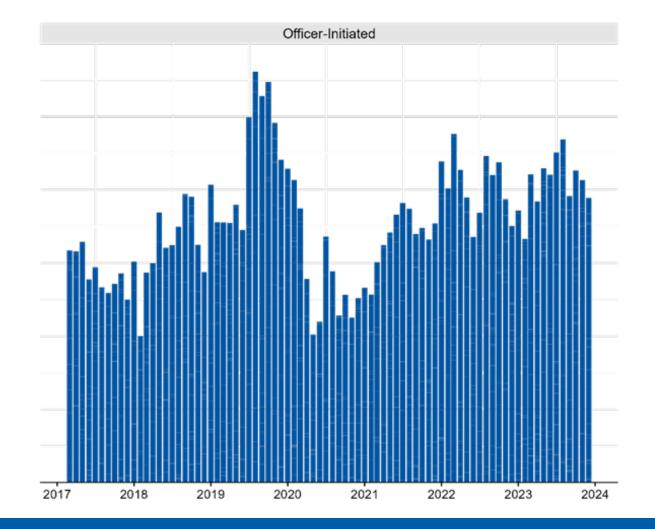


- **1** Q1 to Q2: **+10**%
- **1** Q2 to Q3: **+6%**
- **↓** Q3 to Q4: **-34**%



Q1 to Q4 2023 Data: Officer-Initiated Calls For Service

Q1 to Q2: +1%
Q2 to Q3: -20%
Q3 to Q4: +53%
Q1 to Q4: +23%

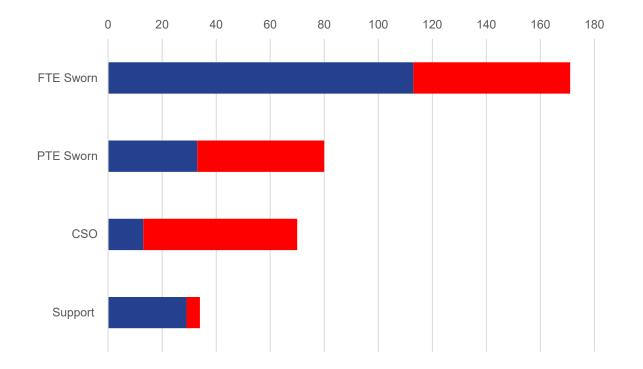


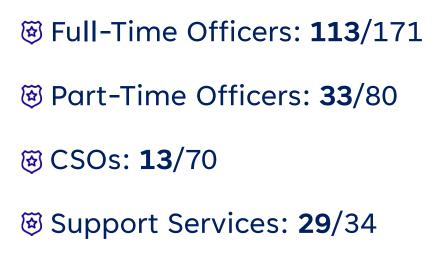


9



Q1 to Q4 2023 Data: Staffing







Filled Authorized

10



CSO Pathways Program

- No law enforcement experience or degree required
- Earn 12+ college credits at no cost
- New CSOs eligible for up to \$18,000 tuition reimbursement

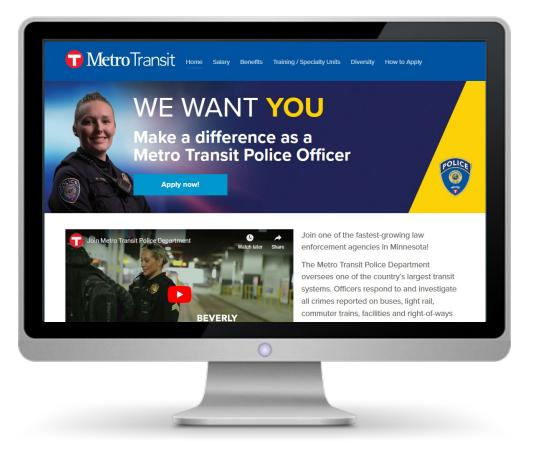


19 condidates celebrate completing their preparatory work, January 25, 2024



Recruitment Campaign

- Recruitment website metrotransit.org/joinMTPD
- On trains, buses, transit centers, bus shelters, kiosks, & digital signage
- Targeted in & out of state videos

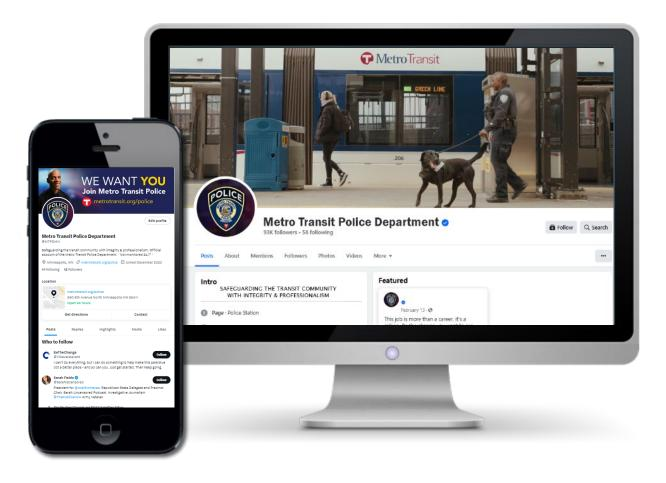






MTPD Social Media

- Hired new Principal Communications Specialist & Public Information Officer (PIO)
- Feb. 5 launch on Facebook, Instagram, & X/Twitter
- @MetroTransitPD on Facebook & Instagram
- @MTPDMN on X/Twitter





Network Now Update





Network Now Sophia Ginis

Network Now will:

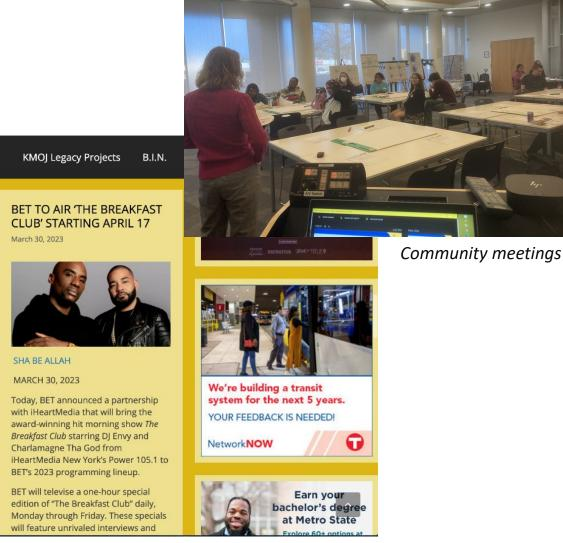
- Provide a history of service adjustments since 2019
- Analyze changes
- Outline what should Metro Transit's network should look like now
 - Prioritize service improvements

Including in the project:

- New or redesigned routes
- Frequency or span improvements
- Resolve discontinued service and facility closures
- METRO line implementation
- Micro Transit possibilities

Where we've been: engagement to developed the foundation

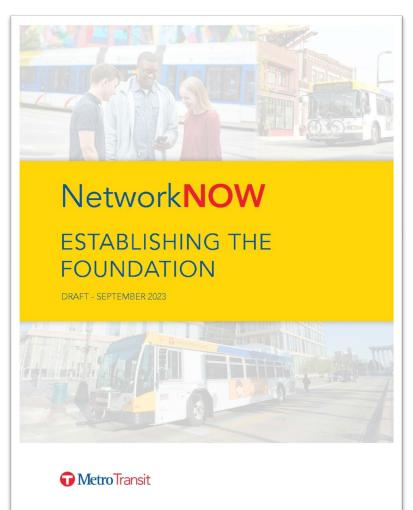
- Over 5,000 points of contact with more than 6,000 unique comments
- Feedback received via:
 - Survey
 - Intercept conversations
 - Group and individual meetings
 - Customer Relations



Ad on KMOJ's webpage

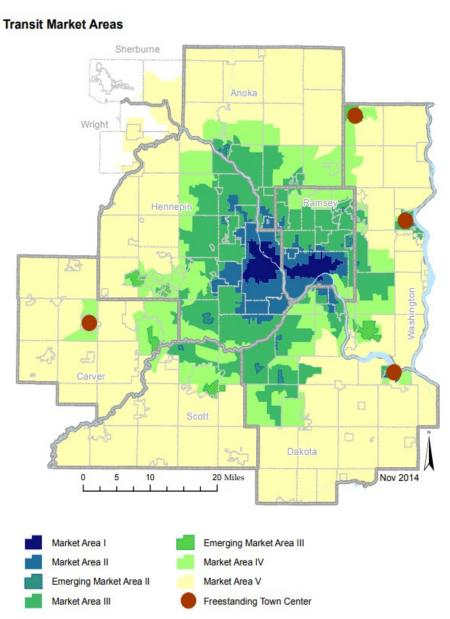
Establishing the Foundation Report

- Outcome: created principles to evaluate service changes/improvements
- Outlines regional policy guidance
- Details network performance, changes since 2019, and opportunities
- Captures stakeholder feedback



Report highlight: policy for determining service

- Transit Market Areas
 - Used to guide level of service
 - Five demand levels, based on population density, employment density, intersection density, and auto availability
 - Currently being updated by the Met Council (staff coordination has occurred)



Ū

Land use helps make transit work

- Poor quality and lack of places to walk vs. high quality sidewalks
- High speed roads vs. short crossing distances
- Lots of driveways and far apart destinations vs. mix of uses (houses, stores, and workplaces)



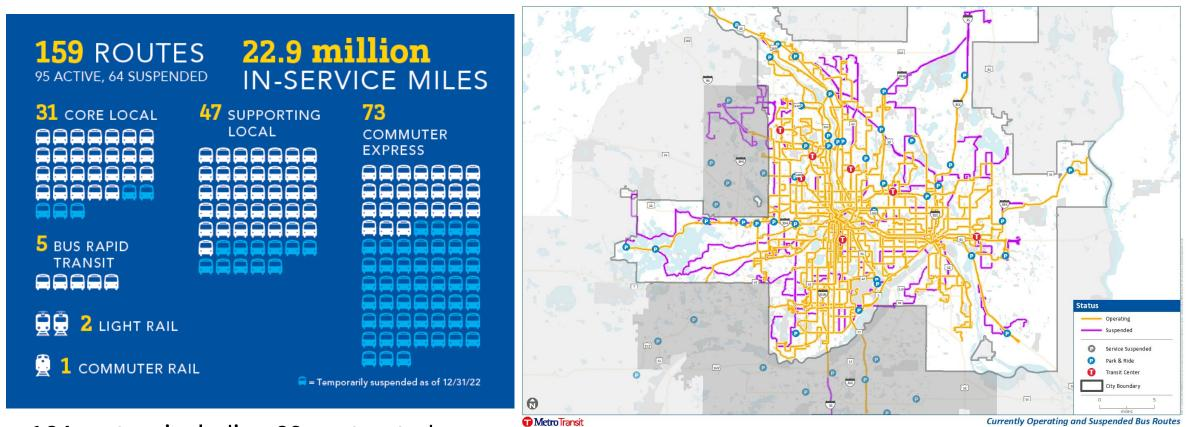


Opportunities! *Coordination/Monitoring*

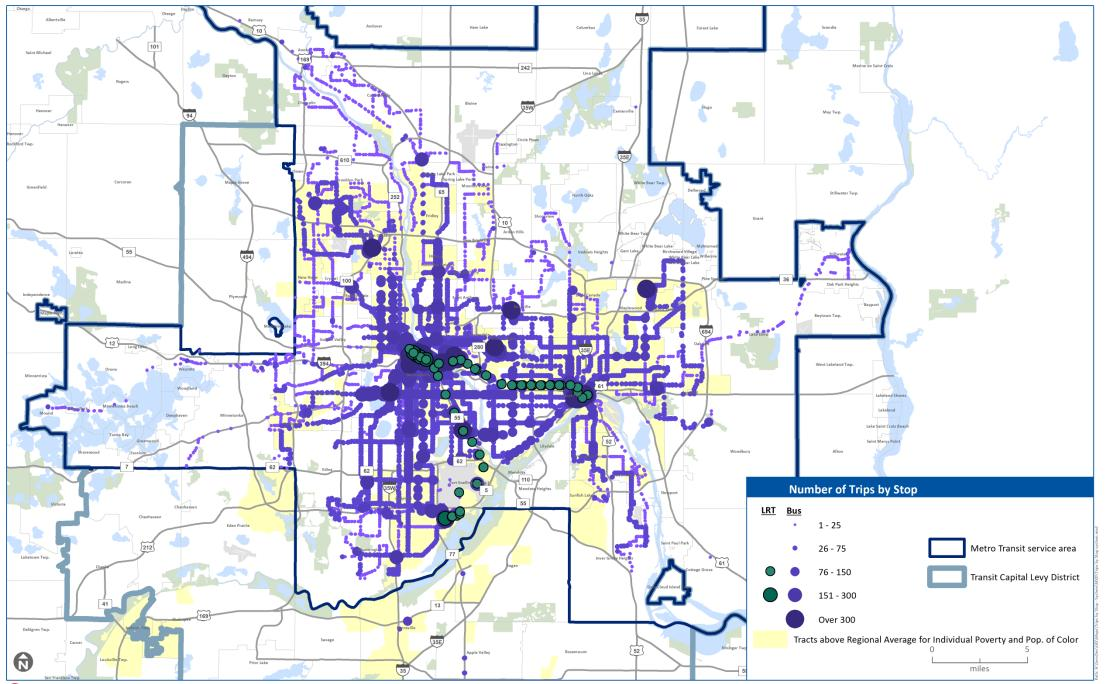
- Large transitway projects
- Roadway projects
- Major developments & growth (Metro Transit wants to know)
- Unmet demand

T

Report highlight: service changes



- 164 routes, including 39 contracted
- 67 suspended routes, including 12 contracted

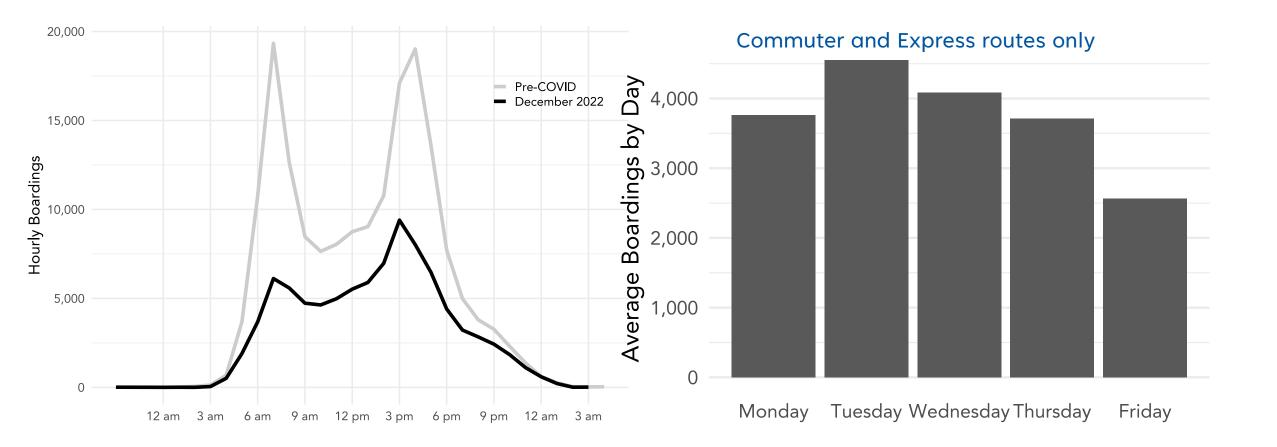


Tetro Transit

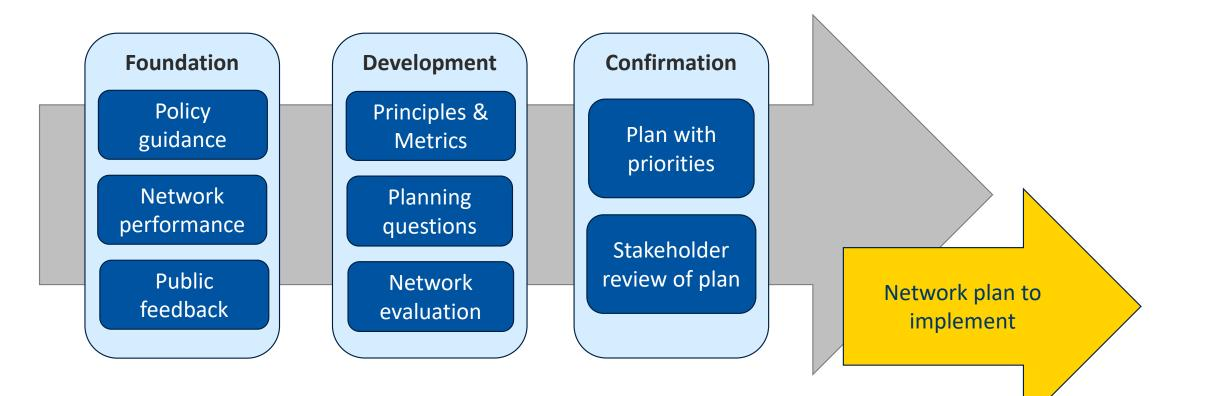
Weekday Trips by Bus Stop & Light Rail Station - December 2023 Date: 1/22/2024

22

Report highlight: ridership trends



How we will make decisions



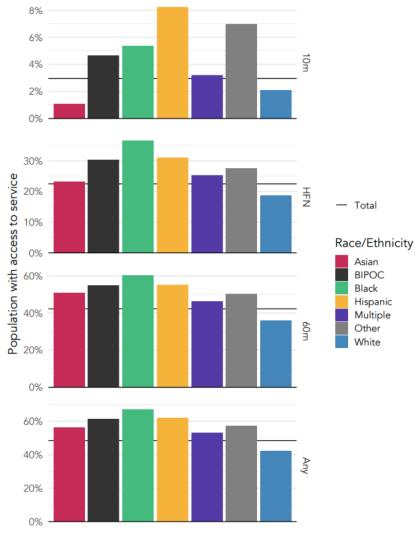
Principles

- 1. Adapt service to changes in transit markets and travel patterns.
- 2. Prepare for new METRO and high-frequency routes.
- 3. Maintain the reliability of our scheduled service consistently over time.
- 4. Build on success to grow ridership, adding service where people use transit the most.
- 5. Provide access to opportunities and services with a focus on advancing equity and reducing regional disparities.

Example evaluation

Principle: Provide access to opportunities and services with a focus on advancing equity and reducing regional disparities. **Options:** New route options/ micro transit expansion/restructuring service to reach new development/ shifting demand for service

Measure: Equity: % BIPOC or low-income within X distance of frequent service/any service



Sample output from previous Service Equity Study

Current external project steps & timeline





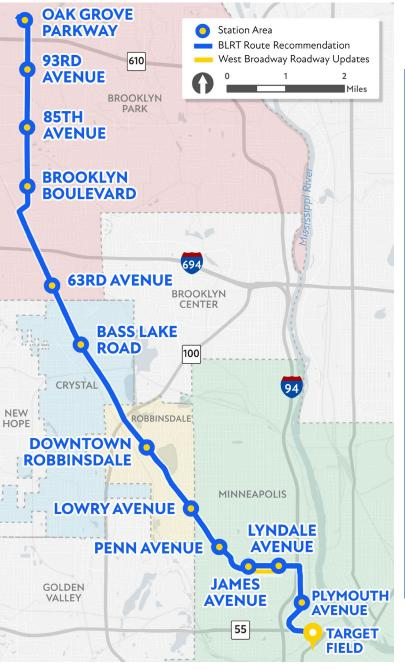
Next steps

2024 Schedule Overview





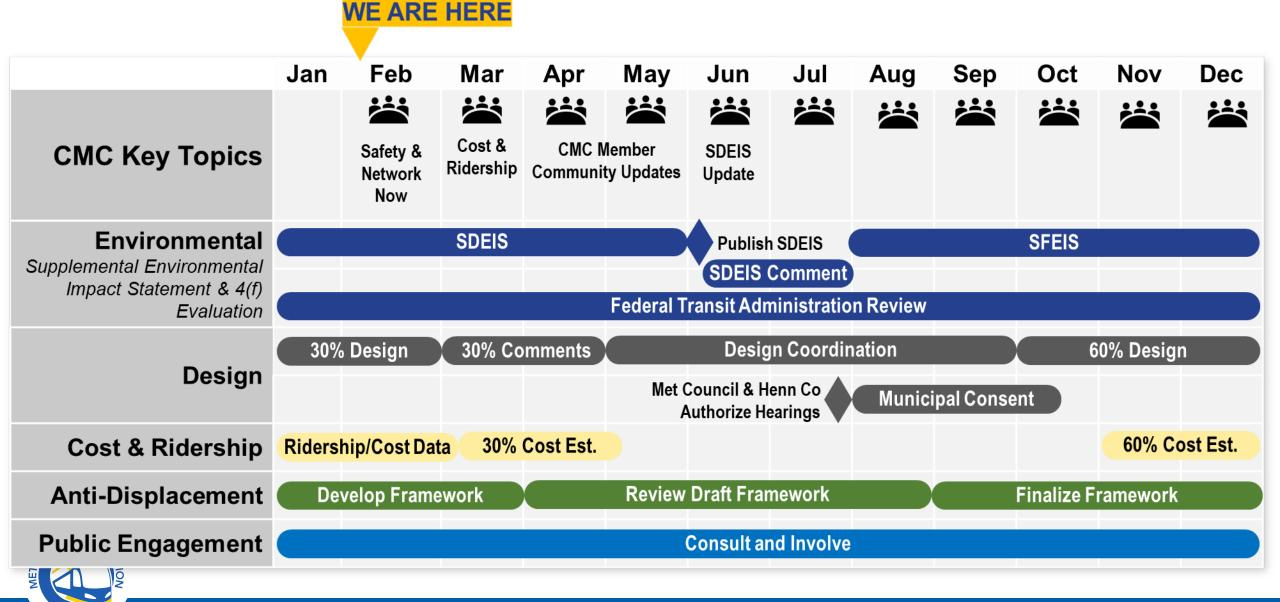
- 13.4 miles & 12 new stations
- Connecting Minneapolis, Robbinsdale, Crystal, Brooklyn Park and surrounding communities to fast, frequent, all-day service across the METRO system
- Single seat ride to existing Blue Line stops downtown, MSP Airport and Mall of America
- Focus on building community prosperity through anti-displacement strategies before, during, and after construction



Next steps

- Updated post-COVID ridership and initial cost information: March 2024
- Supplemental Draft Environmental Impact Statement: Spring 2024
- Municipal Consent process to confirm final route: Summer 2024
- Updated 60% cost estimate: Fall 2024
- Final Design: 2024-2025
- Construction starts: 2026-2027
- Anticipated opening: 2030

2024 Schedule



Update on Funding Grant Applications

U.S. DOT Thriving Communities Regional Pilot Program \$ 1,998,725 (pending)	 Purpose: Technical assistance for corridor cities, capacity building, shared learning, and corridor studies Timeline: 2024 – 2026
Reconnecting Communities and Neighborhood Community Planning Grant \$ 750,000 (pending)	 Purpose: Analysis for extending 21st Avenue over I-94 in North Minneapolis Timeline: 2024 – 2025
Pilot Program for Transit-Oriented Development (TOD) Planning \$ 700,000 (Pending)	 Purpose: Multimodal transportation plan, economic development strategy, housing and development strategy, visioning, climate change and resiliency strategy, community and stakeholder engagement Timeline: 2025 – 2026
Department of Transportation Rebuilding American Infrastructure with Sustainability and Equity (RAISE) Grant Program Funding TBD	 Purpose: Reconstruction of West Broadway between Lyndale and West River Parkway Timeline: 2028 – 2033

Anti-displacement Update



Next steps progress

Create a regional group to continue conversations about corridor-wide implementation of anti-displacement strategies

- / 2
- Create local government groups to receive recommendations and begin policy making processes
- 3
- Create dedicated regional anti-displacement fund



Align anti-displacement research and recommendations with Blue Line Extension federal processes like supplemental environmental impact statement

√5

Develop corridor-wide anti-displacement policy agenda for 2024 state legislative session



Illustrations by Cori Nakamura Lin





Corridor Partnership Collaboration update

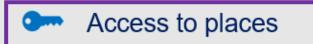
Most recent meeting: January 25th



- Legislative process and one-pager takeaway
- Thriving Communities Program Grant update
- Workplan [framework] timeline
- Existing agency programs, policies, resources
- Corridor tour
- ADWG reconvening



Workplan [framework] topics



Accountability metrics



Architectural design



Architectural elements [cultural]



Business support



Community ownership – land subsidy



Cultural placemaking

- Development and preservation
 Infrastructure improvements
 Relocation
 Right of way acquisition
 Safety
 Workforce
 - Environmental justice



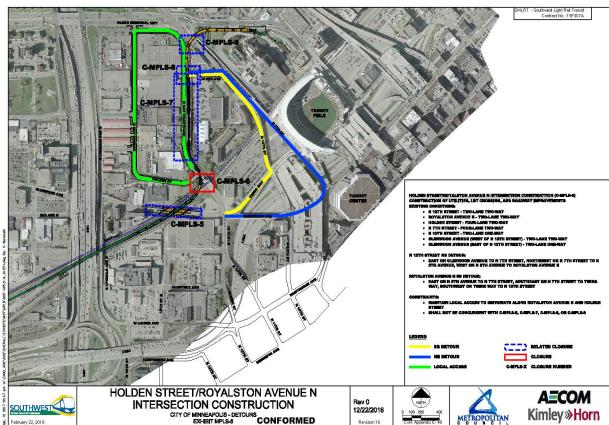
쀻

Engagement plan

Access to places

Maintenance of Access Planning:

- Engage with the Community
 - Understand business operation needs
 - Business and access point inventory
- Engineering & Design Planning Efforts
 - Develop maintenance of traffic/access plans
 - Ongoing consultation with municipal partners
 - Develop access specifications for construction bidding



Sample Maintenance of Traffic Exhibit



Access to places Continued

Maintenance of Access Implementation

- Construction access meetings with stakeholders
- Apply notification requirements per specifications
- Signage
- 24-hour construction hotline
- Maintenance of access inspections
- Weekly construction update notifications
- Emergency response



3.03 COMMUNITY IMPACT MITIGATION

01 31 20 PUBLIC

- A. Participate with the CAR to maintain access (parking, deliveries, pedestrian, bus stops) and participate in meetings with affected property owners.
- B. Develop Access Plans for businesses and residents whose driveway or access is impacted by construction and provide maps showing existing and planned patron, delivery, and resident access during any construction period. The Access Plans shall include times of business operation and deliveries. The SPO Community Outreach Office or CAR will make the initial contacts with the property owners, tenants, and customers, set up the initial meetings with the CONTRACTOR, and will participate in the meetings between property owners, tenants, customers, and the CONTRACTOR. The Access Plans shall be completed at least 14 Days prior to construction where a business or residence is impacted. If the CONTRACTOR proposes a change in an Access Plan, submit a revised Access Plan to the CAR at least 14 Days in advance of the impact.
- C. Public notification requirements: Provide the following notification and requirements to CAR in writing via the Project Management System

	Written notification of Construction beginning in an area shall be given to CAR 45 Days prior to work being done (or fencing going up) in order to give general public 30 Day notice. Construction notification to include general overview of construction activities.
	Access Plans shall be submitted to CAR 14 Days prior to construction (or fence going up) in order to give impacted business or residence a 10 Day notice. Written notice and personal contact to private property at least 72-hours prior to actual roadway or driveway closure.
	Utility work requiring shut-offs shall be submitted to CAR 21 Days prior to work or as defined in Section 01 14 00 Utility Coordination, whichever is greater, in order that written notice to impacted properties can be provided by the
REVISION 2	JANUARY 29, 201 CIVI
	n

Sample Public Involvement Specifications

Stay connected

BlueLineExt.org

- For the latest project updates and to sign up for our newsletter
- Connect with staff for your questions or schedule a presentation
- Follow us:
 - Twitter: @BlueLineExt
 - Facebook: MetroBlueLineExtension

A service of the Metropolitan Council

