







#### **Today's Topics**

- Call to Order and Welcome & Public Invitation
- Approval of July 13 Meeting Summary
- Community and Business Advisory Committees Report
- Project Update
- Minneapolis Design Update
- Anti-Displacement
- Next Steps





## Approval of July 13 Meeting Summary



#### **Public Invitation**

- 15 minutes allotted to receive public comments
  - Up to 3 minutes per speaker
- Speakers who have pre-registered will be called in order
- If there are more speakers than the time allotted, comments may be submitted in writing to <a href="Nkongo.Cigolo@metrotransit.org">Nkongo.Cigolo@metrotransit.org</a>



### Community and Business Advisory Committees Report



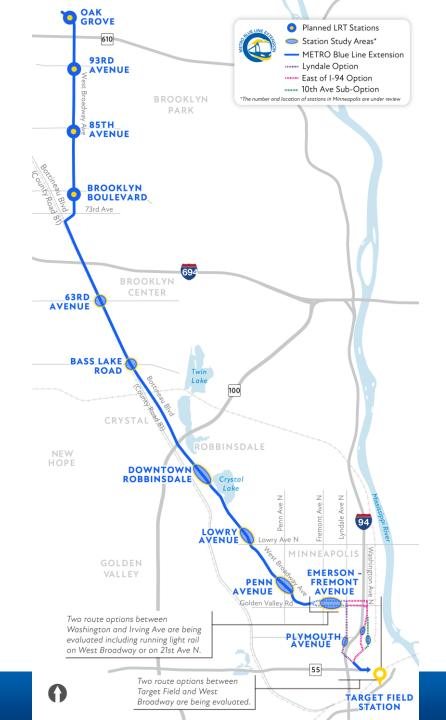
## Project Update



#### **Blue Line LRT Extension**

- BLRT Extension located in Hennepin County directly connecting downtown Minneapolis, Robbinsdale, Crystal and Brooklyn Park and communities in the northwest metro
- Modified route adopted in June 2022, with options
- Anti-Displacement recommendations report published for comment in May 2023
- Policy recommendation on route in Sept 2023 for inclusion in Supplemental Draft Environmental Impact Statement





#### **Project Schedule**

#### **Blue Line Extension Community Supported Route:**

- Best meets the project Principles and Goals
- Grounded in community feedback through collaboration with stakeholders
- Supported by project corridor communities and decision-makers



LRT projects are complex and unforeseen challenges arise. Schedules and timelines are subject to change.

#### Timeline to Publish SDEIS and Initiate Municipal Consent

							WE													
	2023											2024								
	Feb	Mar	Apr	May	Jun	Jul	Aug	Sep	Oct	Nov	Dec	Jan	Feb	Mar	Apr	May	Jun	Jul	Aug	Sep
CMC Meeting	$\square$	$\overline{\mathbf{Z}}$	Ø	<b>7</b>	$\overline{\square}$	$\square$														
Brooklyn Park	X			X	X															
Crystal		X		X	X															
Robbinsdale			X	X	X															
Minneapolis				X	X	X														
Anti- Displacement	X	X	X	X	X	X														
Supplemental Environmental Impact Statement										TA view :1	F	FTA Review #2		Rev	FTA eview #3		Publish SDEIS		Prepare SFEIS	
Municipal Consent																			unicip onsent	

#### **CMC Proposed Action in September**

- A proposed CMC resolution will confirm:
  - Line a singular alignment for the Blue Line Extension tracks
  - Lanes how the roadway system accommodates the tracks
  - Stations the location for planned stations
- Guides the preparation of the environmental document for FTA's review
- Forms the basis for development of the Municipal Consent plans



# Minneapolis Design Decisions for SDEIS

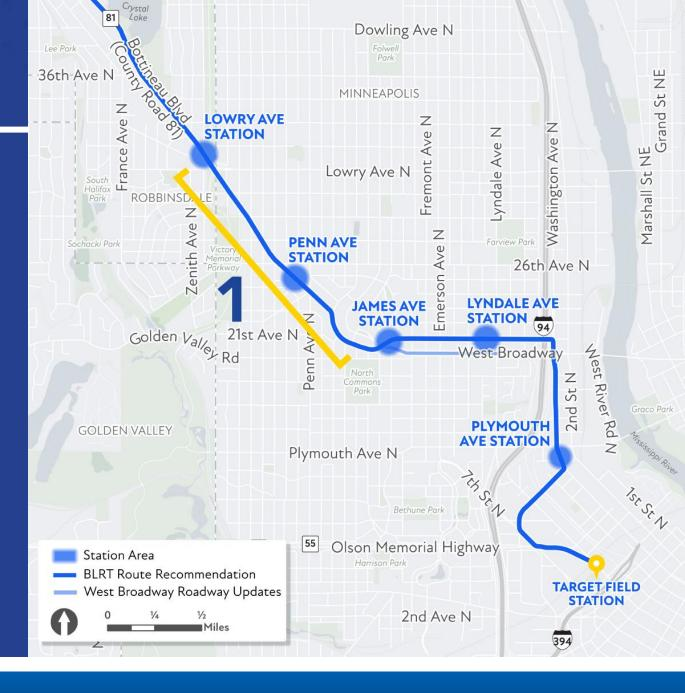


### Minneapolis Blue Line Route



- 1. Penn Avenue Station Area
- 2. West
  Broadway and
  21st Avenue
- 3. 21st Avenue Extension
- 4. Plymouth Station on Washington Avenue
- 5. Transitway for a portion of 10th Avenue

# 1. Penn Avenue Station Area








#### **Penn Avenue Station**

- METRO C Line connection
- Capri Theater
- NEON food incubator









## **Engagement Specific to this Segment**

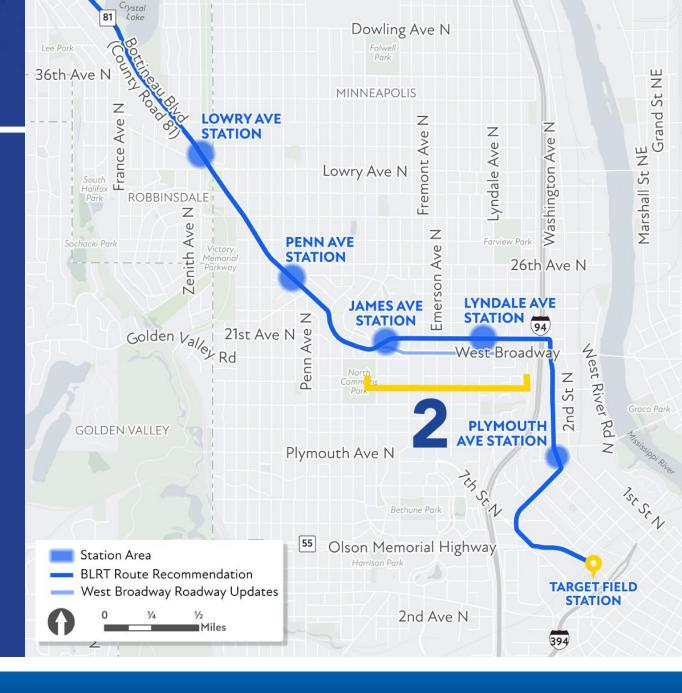
#### **West Broadway Business Meetings**

- Parking
- Resources for businesses

- Safety and security
- Vision for West Broadway

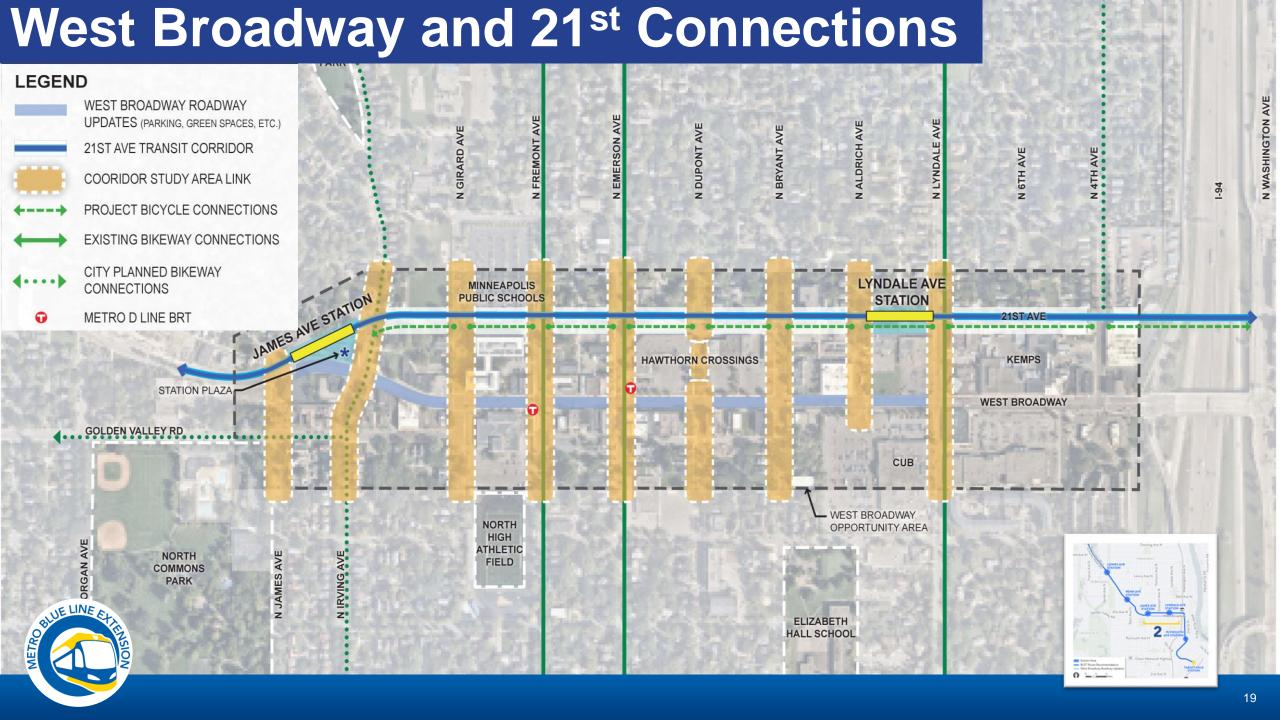


# 2. West Broadway and 21st










#### **West Broadway Potential Improvements**



#### **James Ave Station**

- YMCA
- Minneapolis Public
   Schools Davis Center
- METRO D Line Service







#### Lyndale Ave Station

- Juxtaposition
- Masjid An-Nur
- Kemps
- METRO D Line











## 21<sup>st</sup> Ave/West Broadway Engagement Overview

Began discussions of tracks on West Broadway or 21st Avenue in summer 2021

- Workshops
- One-on-one meetings
- Driveway chats
- Door-knocking

- Phone calls/emails
- Surveys
- Listening sessions
- Business meetings

#### Engagement Summary – West Broadway/21<sup>St</sup> Avenue



#### Common themes for **supporting** 21<sup>st</sup> Avenue:

- Fewer impacts to environmental justice properties along West Broadway
- Less traffic impacts
- Potential for new housing
- Deter criminal activities
- West Broadway needs a new look

#### Common **concerns** about 21<sup>st</sup> Avenue:

- Residential building impacts
- Farther and less visible from the business destinations
- Concern about noise and safety near residential properties



#### **Engagement Summary - Station Placement**

#### **Positives**

- Provides transit connections
- Additional stops
- Business opportunities to northside communities
- Spurring new developments
- Robust anti-displacement to bridge any gaps

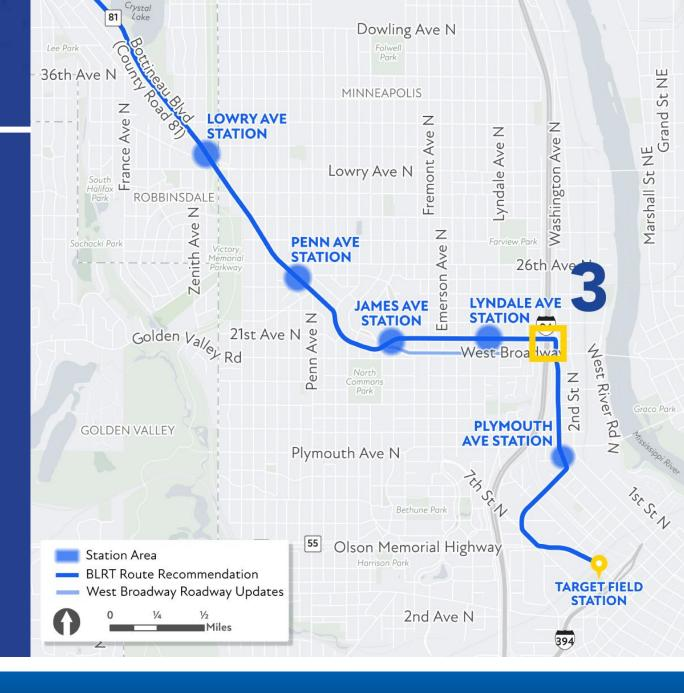
#### Concerns


- Delayed route selection impacts to business planning
- Loss of business during construction
- Loss of parking
- Building impacts
- Safety concerns and impacts on the community with various abilities





# 3. 21<sup>st</sup> Avenue Extension







#### 21st Ave Extension







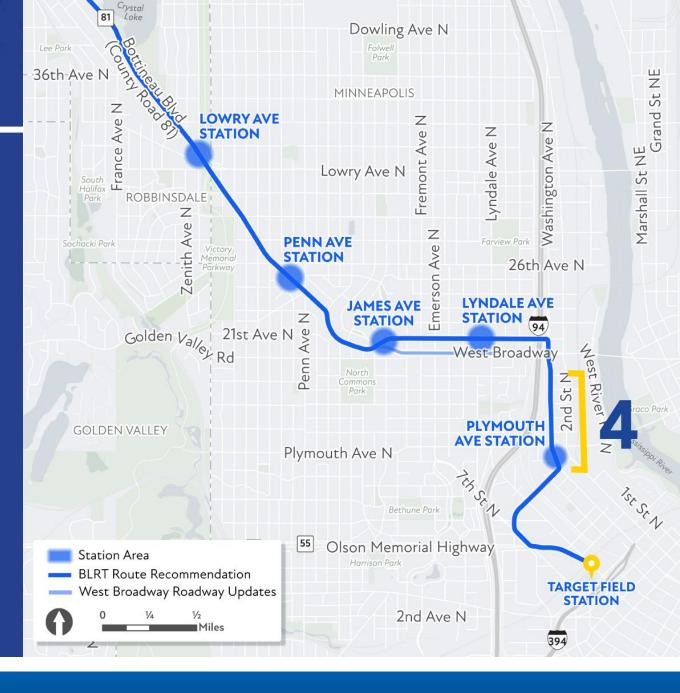
**LEGEND** 


SIDEWALK





# 4. Plymouth Station on Washington









### Recent East of I-94 Engagement Overview

- In-person meetings and events:
  - Saturday 7/22, Twin Cities International School
  - Saturday 7/22, Outdoor Summer Event
  - Tuesday 7/25, Metro Transit North Loop Garage
  - Door-knocking on 7/17 and 7/27
  - In-person meetings with businesses
- Virtual meetings and events:
  - Thursday 7/27
  - Phone and email outreach to businesses, residents, neighborhood groups
- Interactive feedback map
- On-going online survey



# Recent East of I-94 Feedback

### Common themes supporting East of I-94:

 Serves affordable housing and highdensity destinations, connects residents to/from North Loop neighborhood

#### **Common concerns**

 Parking impacts on businesses/ residents, additional traffic, safety for children around LRT Live polling at the 7/25 Community Meeting

If light rail is advanced east of I-94 which option do you prefer: East of I-94 (east of the interstate) or East of I-94 sub-option (10th Ave)?

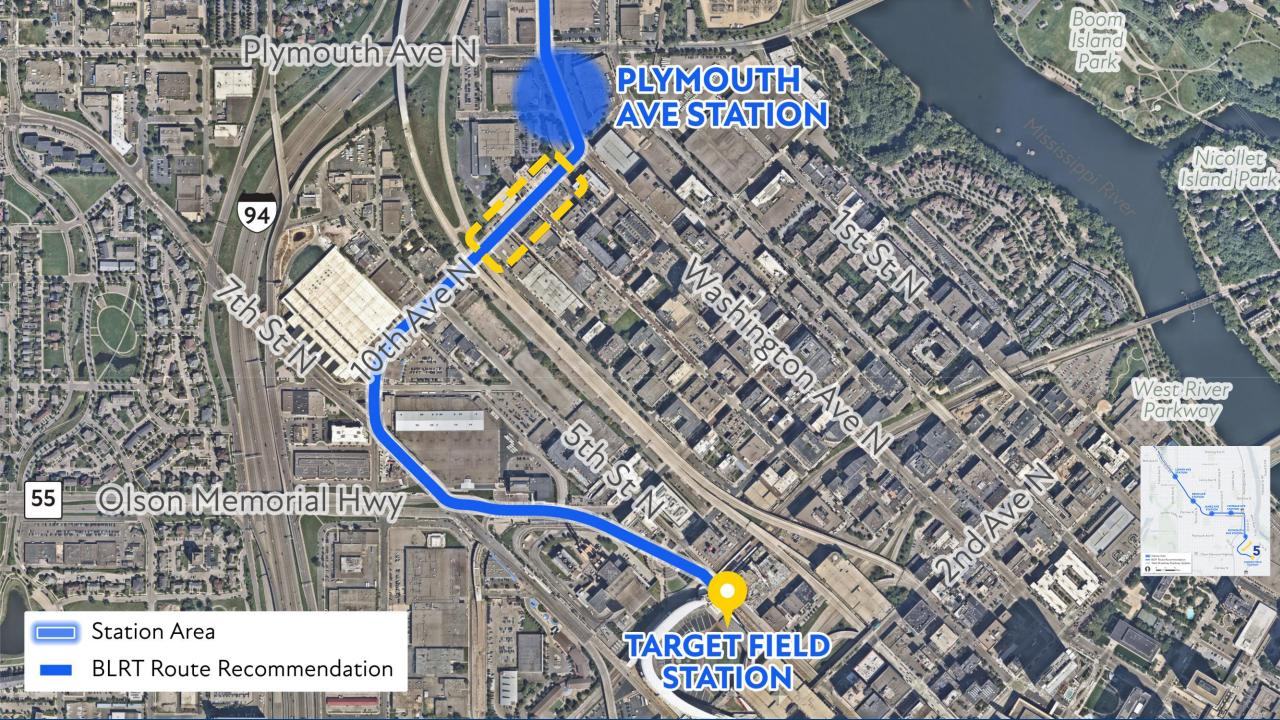




# 5. Transitway for a portion of 10<sup>th</sup> Ave





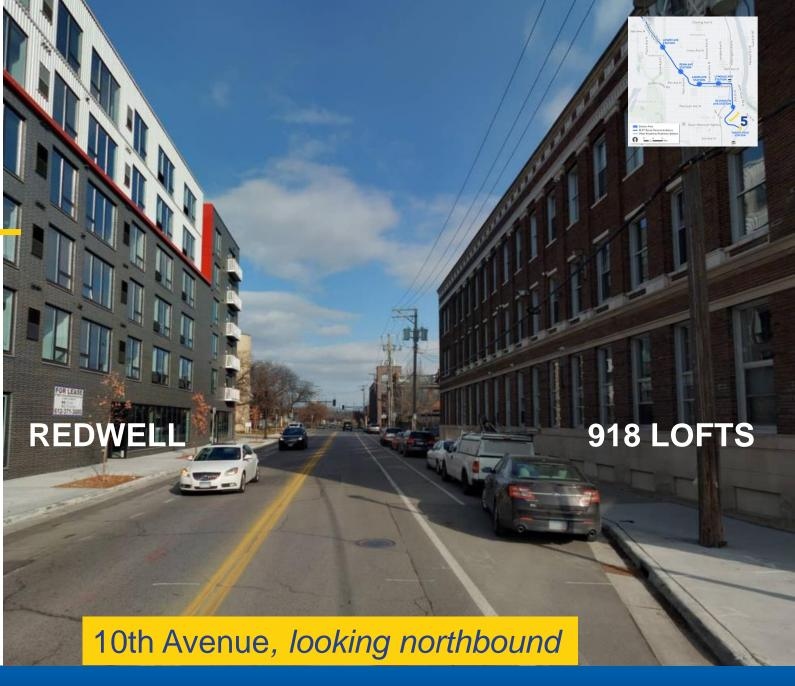


### 10th Ave: Existing Conditions

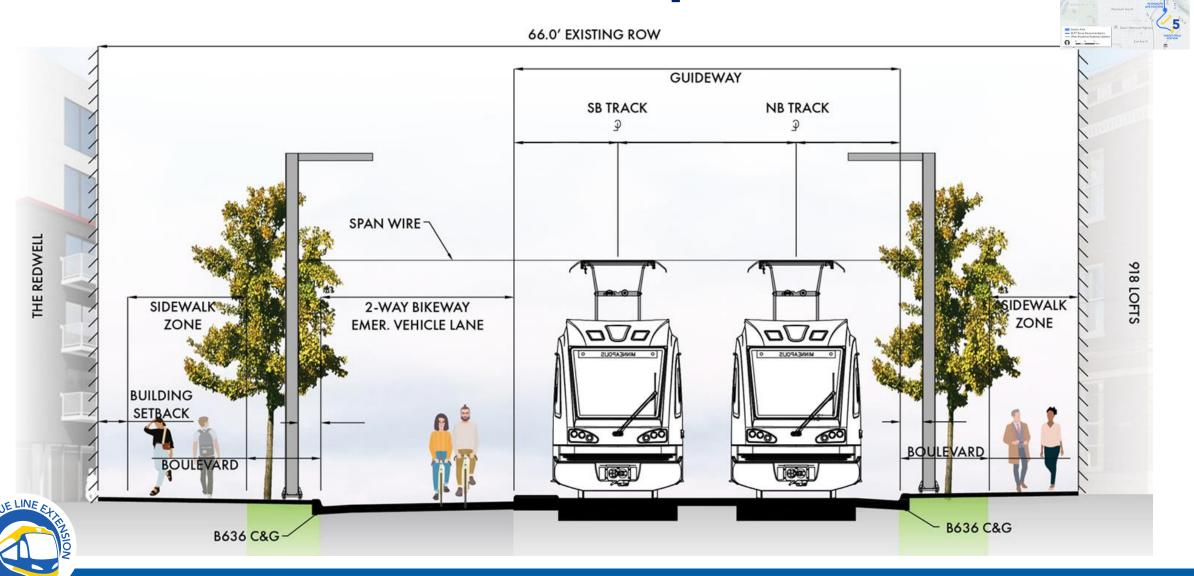
#### Roadway includes:

- Sidewalks
- Bike lanes
- Two-way car traffic
- Some on-street parking
- Some street trees

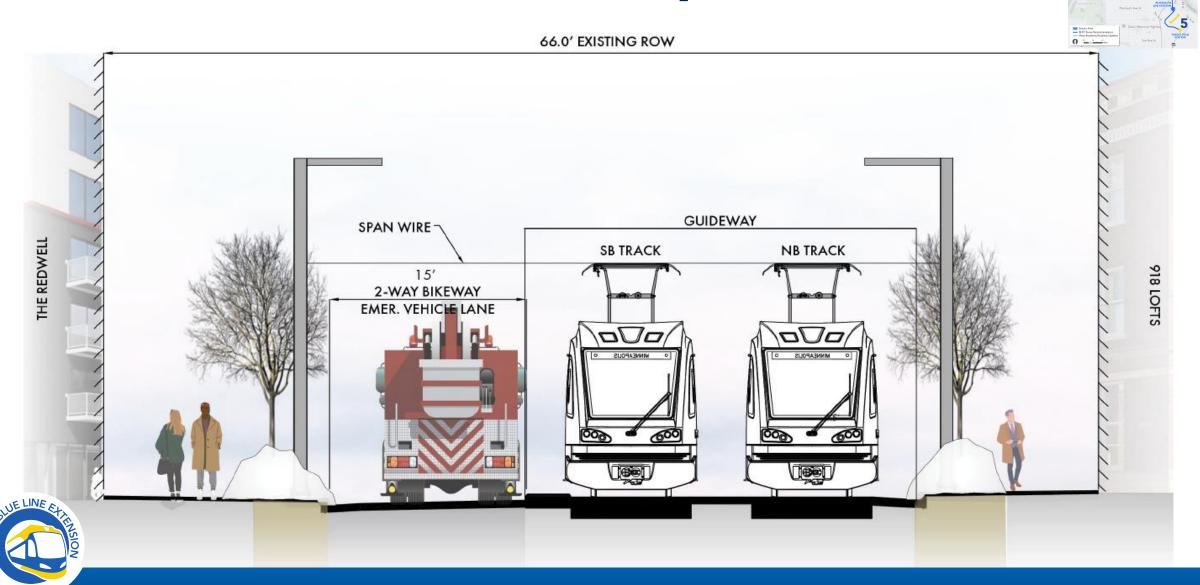




### 10th Ave: Transit Mall Option

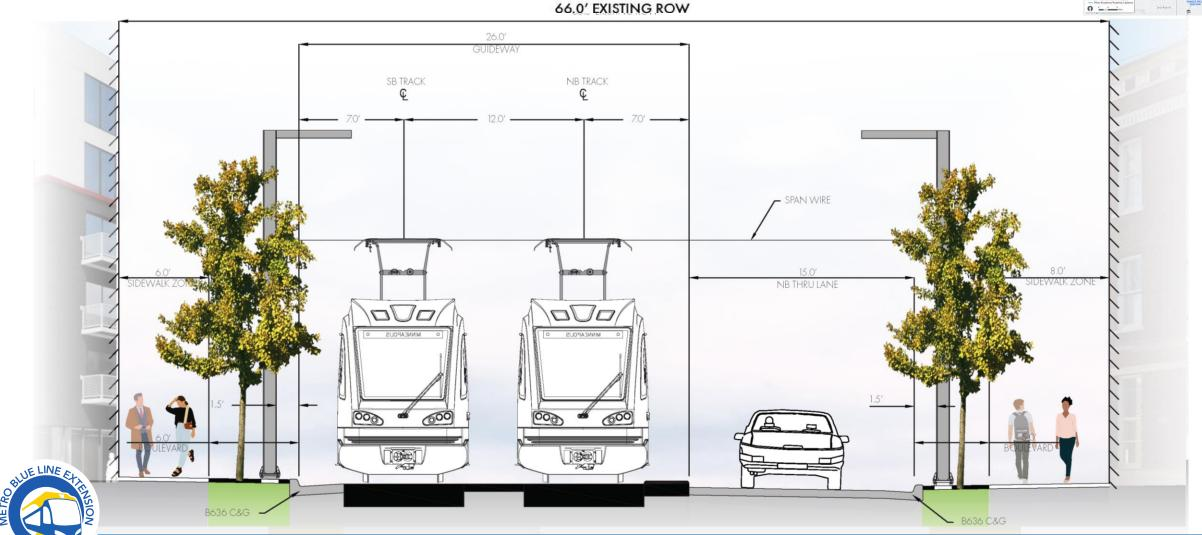


# 10<sup>th</sup> Ave: Transit Mall Option



### 10th Ave: One-way Northbound

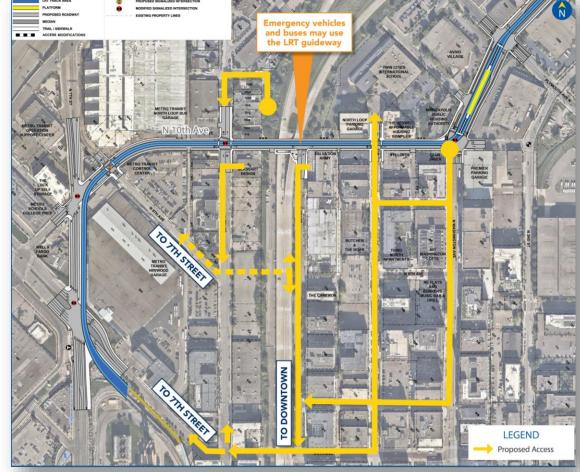




### 10th Ave Area: Potential Vehicle Access



■ ■ Access Modifications

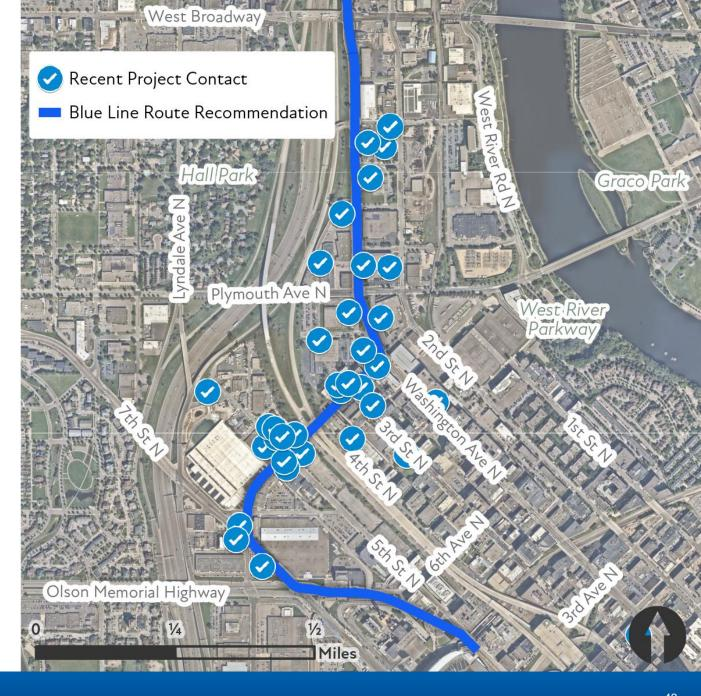




# 10th Ave Area: Continuing Engagement







### **Interactive Feedback Map**

#### Route Comments

#### **Prefer East of I-94**

- Displacement on Lyndale
- Development opportunities
- Impact on businesses (North Loop)
- Impact on residents (on Lyndale)

#### Prefer East of I-94 sub-option

More accessible/serves more people

#### **Prefer Lyndale**

- Development opportunities
- Serves more people and destinations

54 comments from 3/19 through 7/22

#### **Prefer West Broadway**

Avoids impact on residents

#### **Prefer 21st**

West Broadway is too busy

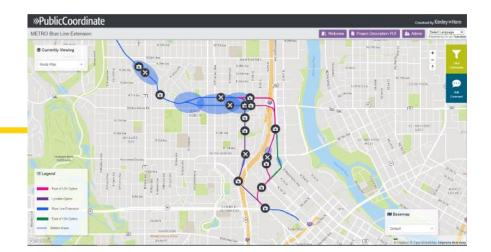


### **Interactive Feedback Map**

#### General Comments

- Concerns about displacement and project cost
- Concerns about parking
  - East of I-94 south of Plymouth
- Concerns about business impact
  - Flyover bridge south of 17<sup>th</sup> Ave
- Desire for lane reductions/lower traffic speeds on West Broadway
- Development opportunities
- Route needs to serve people and destinations





# Anti-displacement Update



### **Anti-displacement Update**

- Survey responses
- Timeline for Anti-Displacement work
- Corridor partner meeting

YourBlueLine.org/Anti-displacement ✓ 6,300 unique visits to web page

✓ Full report downloaded more than 1,000 times





# **Anti-displacement Survey Responses**

- What desired outcomes of anti-displacement strategies are most important to you?
  - Community empowerment and transparency in the decision-making process and support of residents and businesses throughout all phases of the project were the most desired outcomes of anti-displacement strategies
- Which anti-displacement strategies would you personally prioritize?
  - Affordable housing preservation/development, limitation of investor purchasing/corporate ownership, and small business support were anti-displacement strategies that should be prioritized
- Are there other anti-displacement policies or strategies you think should be considered?
  - Themes included commitment to community development that specifically increases safety, walkability and urban amenities in the corridor and economic renewal and opportunity to local businesses as a result of the Blue Line Extension


### **Anti-displacement Timeline**

	2023									2024							
	Jul	Aug	Sep	Oct	Nov	Dec	Jan	Feb	Mar	Apr	May	Jun	Jul	Aug	Sep		
Project Timeline	Route Selection F				eview #1	F	FTA Review #2		FTA Review #3		Publish SDEIS		Prepare SFEIS				
				Tirence	T WATERON WE						1 0011511 00210		Municipal Consent				
Anti-displacement Timeline																	
Develop Implementation Framework						Release Dra			raft	Finalize Framework							
Resourcing	Resourcing Coordinated Budget/Staffing/IGR Strategies																
Engaging with Community and Agency Partners Co-Develop Meeting Schedule and Engagement Strategy																	
Community Engagement	Community Engagement																

Community Engagement

Develop Community Engagement Plan

Late Q3 Convening with ADWG [Transition to Community Prosperity Advisory Committee]



# **Corridor Partner Meeting**

- Action per CMC Resolution:
  - Work in partnership with the project sponsors
  - Coordinate, explore, and develop a proposed framework and public engagement plan with community members, public, non-profit, philanthropic, and private sector partners
  - In order for the project to attain the Report's recommended outcomes, including securing funds needed for implementation
  - For anti-displacement measures before, during and after the construction of the Blue Line Extension.







# Next Steps



### **CMC Next Steps**

- Next CMC meeting is September 14
  - Proposed resolution for end-to-end track alignment and stations
  - Meeting has been extended to 2 hours



### Stay connected

#### BlueLineExt.org

- For the latest project updates and to sign up for our newsletter
- Connect with staff for your questions or schedule a presentation
- Follow us:
  - Twitter: @BlueLineExt
  - Facebook: MetroBlueLineExtension



