Corridor Management Committee

December 14, 2023



BROOKLYN PARK | CRYSTAL | ROBBINSDALE | MINNEAPOLIS

7 Metro Transit

13A

.

113A



Today's Topics

- Call to Order & Public Invitation
- Approval of November 9 Meeting Summary
- Community and Business Advisory Committees Reports
- Metro Transit General Manager CMC Update
- Design Update
- Communications Update
- Anti-Displacement Update





The public can submit written comments to Nkongo Cigolo (<u>Nkongo.Cigolo@metrotransit.org</u>)

Public Invitation

- 15 minutes allotted to receive public comments
 - Up to 3 minutes per speaker
- Speakers who have pre-registered will be called in order
- If there are more speakers than the time allotted, comments may be submitted in writing to <u>Nkongo.Cigolo@metrotransit.org</u>



Approval of November 9 Meeting Summary



Community and Business Advisory Committees Report



Metro Transit General Manager CMC Update



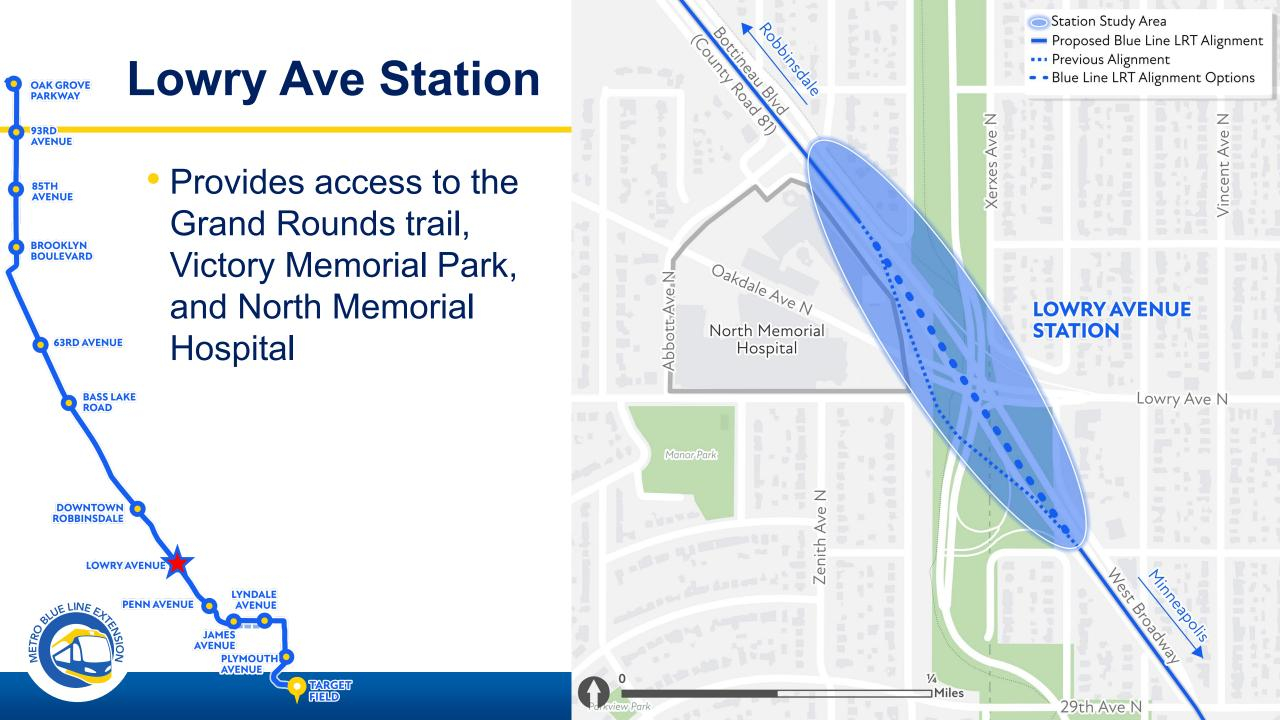
Design Update



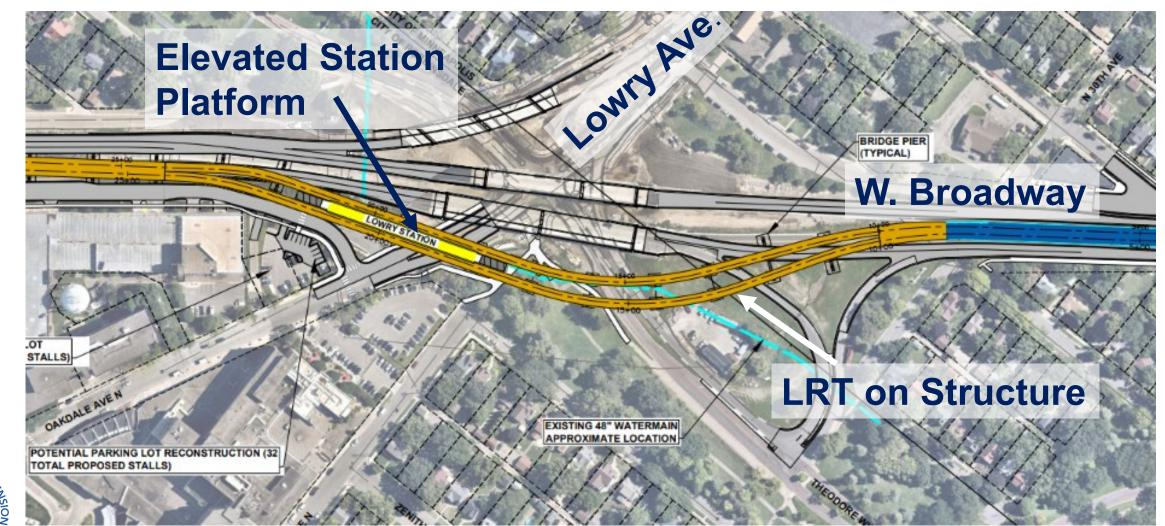
New Project Staff Introductions

- Shahin Khazrajafari Deputy Project Director (Hennepin County)
- Kyle Mianulli Communications Administrator (Hennepin County)
- Ryan Kronzer Assistant Director of Design and Engineering (Metro Transit)
- Nat Gorham Transit Director (MnDOT Metro District)





Lowry Station: Original Concept





Lowry Station: Challenges of Elevated LRT

- Station access
- Station and access visibility
- LRT bridge required
- Park impacts
- Lack of broad stakeholder support



Lowry Station: At-Grade Concept

LOWNAVE W. Broadway **At-grade Station Platform** EXISTING 48" WATERMAIN APPROXIMATE LOCATION Wirth PKW



Lowry Station: Benefits of At-Grade

At-grade station access

- More direct routes to the station from surrounding neighborhoods
- Better access to station for all abilities
- Connection to North Memorial Hospital without crossing roadway
- Opportunity for better station visibility
- Opportunity to activate area around the station



Lowry Station Concept Visualization





Lowry Ave Station At Grade – Looking South

Looking South





Intersection of Theodore Wirth Pkwy and Lowry Ave Looking South

Lowry Station Concept Visualization

Looking West





Intersection of Theodore Wirth Pkwy and Lowry Ave Looking West

Lowry Station: Next Steps


- Continue to work with Project Partners
- Determine roadway and intersection configuration
- Advance design for better access and connectivity



Communications Update



Reaching our Audience – 2023 Communications





2023 Campaigns



"The Blue Line will be a Christi S. LIFELINE for communities."

Community Resident



- 2 Hennepin County led campaigns, March October
 - "Your community, your Blue Line"
 - Community voices
- Print, digital, radio, out of home
- Focus on local, cultural media outlets
- Ads in English and Spanish
- Target geographic areas, BIPOC audiences











Outlets and Results

 12.9 million views 51,297 clicks 			Community media		
			Spokesman Recorder	El Minnesota De Hoy	
			Mshale	Hmong Times	
Outpor	formediaduct	Star Tribune	Minn Post		
Outper	formed indust	Pioneer Press	North News		
			New Prensa	KMTV	
			The Circle		
	Radio		Out of home		
	KMOJ	KFAI	Transit	Gas Station TV	
	La Raza	iHeartRadio	Digital		
	WREY	Native Roots Radio	Google display	Facebook	
STATE OF THE STATE	TC Radio Network		Instagram	YouTube	



Campaign Recap Video





2024 Look Ahead

- Refine and focus communications strategy
- Create more ways for more people to connect with project
 - Video strategies, Podcast, community partnerships
- Continue to leverage traditional channels to build awareness, drive engagement in new ways
 - Storytelling, highlight community voices, focused content for target audiences
- Convene city communicators on regular basis to coordinate, collaborate
- Continue proactively working with media to share accurate project information, stories



Anti-displacement Update



Corridor Partnership Collaboration Update

Workplan [framework] information gathering:

- Identify goals and outcomes
- List of subject matter experts
- Existing agency programs, policies, resources
- Action steps to achieve recommended outcomes
- Technical analysis
- Partner identification
- Existing and additional funding identification
- Policy and program actions

Next Meeting: January 25th





Workplan [framework] Topics

- Access to places
- 5 Accountability metrics
- Architectural design
- Architectural elements [cultural]
- **Business support**



Community ownership - land subsidy



Cultural placemaking

- Development and preservation Π Infrastructure improvements
 - Relocation
 - Right of way acquisition
 - Safety
 - Workforce
 - Environmental justice



(*

恩

쌯

Engagement plan



Workplan Topic Matrix



Illustrations by Cori Nakamura Lin



		Outside of the Project		Inside of the Project		
D		Planning: Years 2024-2026	Engineering: Years 2024-2026			
	Now	 Community ownership Cultural placemaking Development/preservation plans Engagement plan 		Access/staging plans Architectural design Environmental justice Relocation Right of way acquisition Safety design elements		
			Å	Workforce planning & recruitment		
Timing		Implementation: Years 2027-2030	Construction: Years 2027-2030			
	Later	 Accountability metrics Development/preservation benefits Small business support 	►	Access to places Architectural elements [cultural] Environmental justice mitigation Infrastructure improvements		
	How					

Stay connected

BlueLineExt.org

- For the latest project updates and to sign up for our newsletter
- Connect with staff for your questions or schedule a presentation
- Follow us:
 - Twitter: @BlueLineExt
 - Facebook: MetroBlueLineExtension



