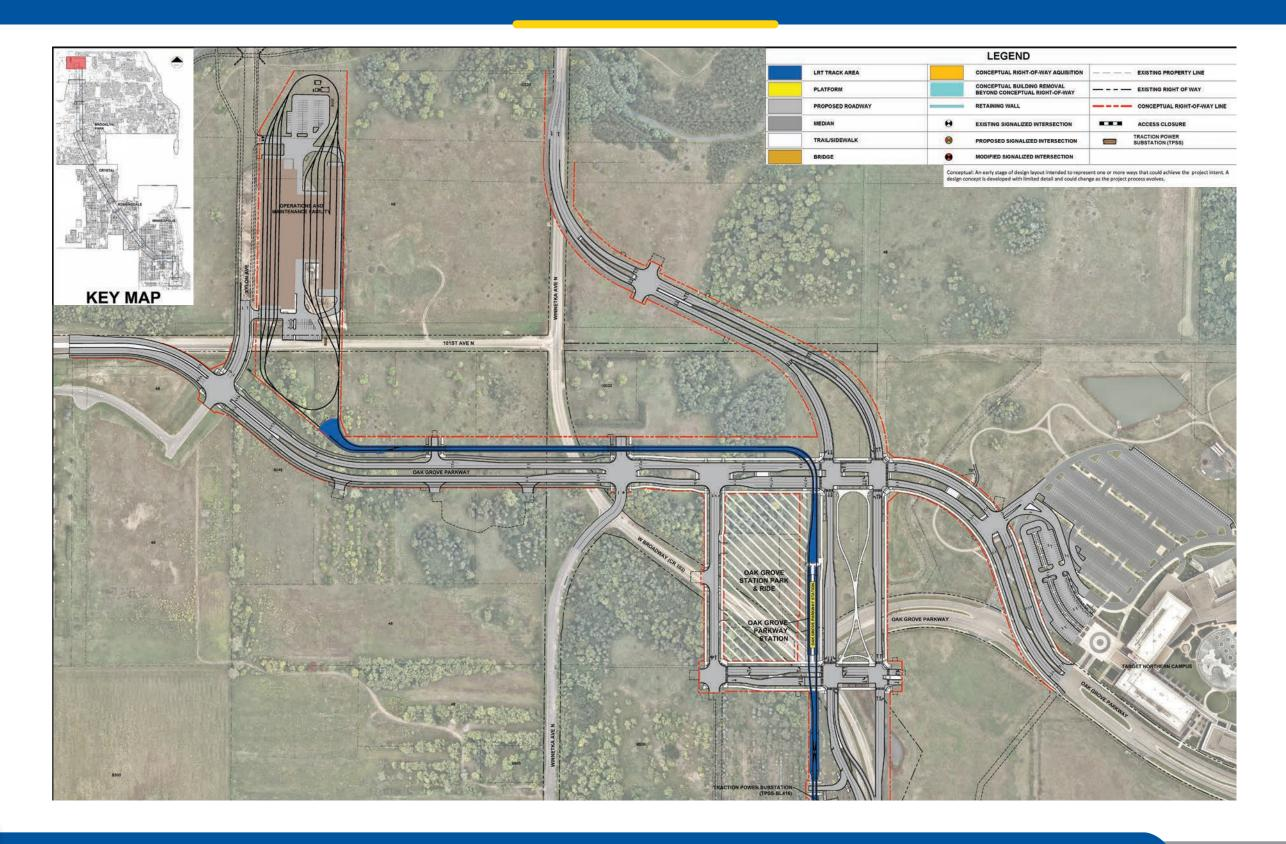
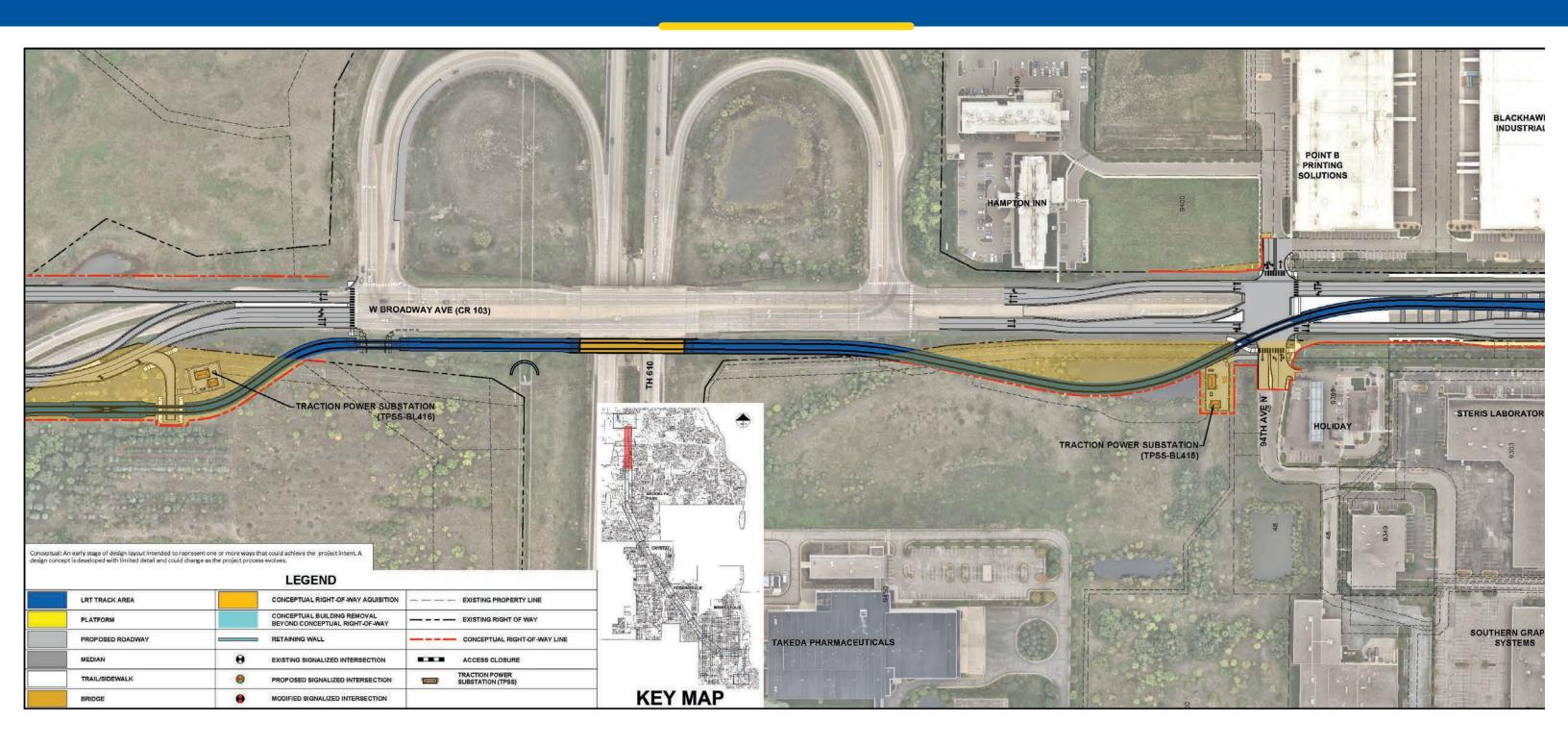
OAK GROVE STATION AND PARK & RIDE



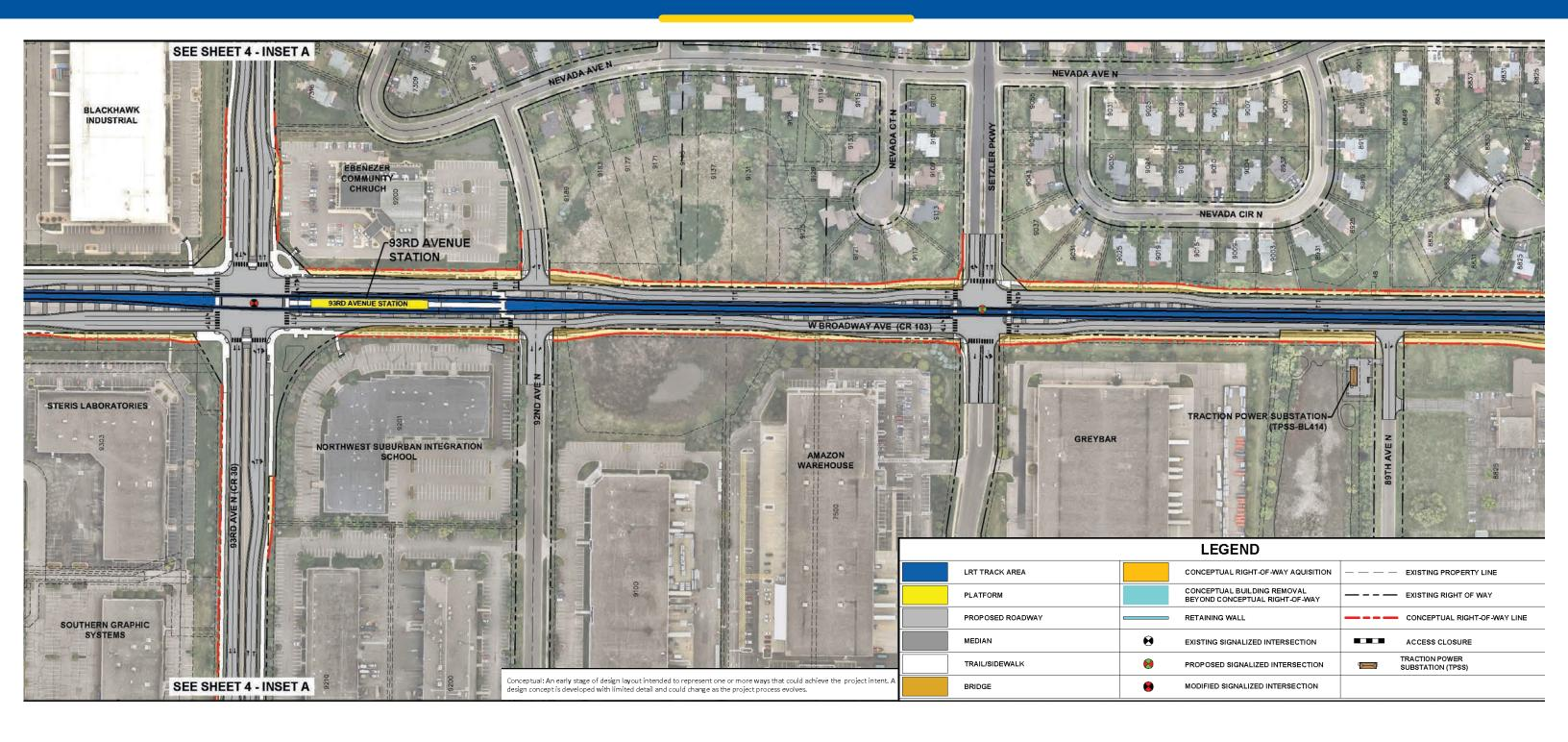


HWY 610





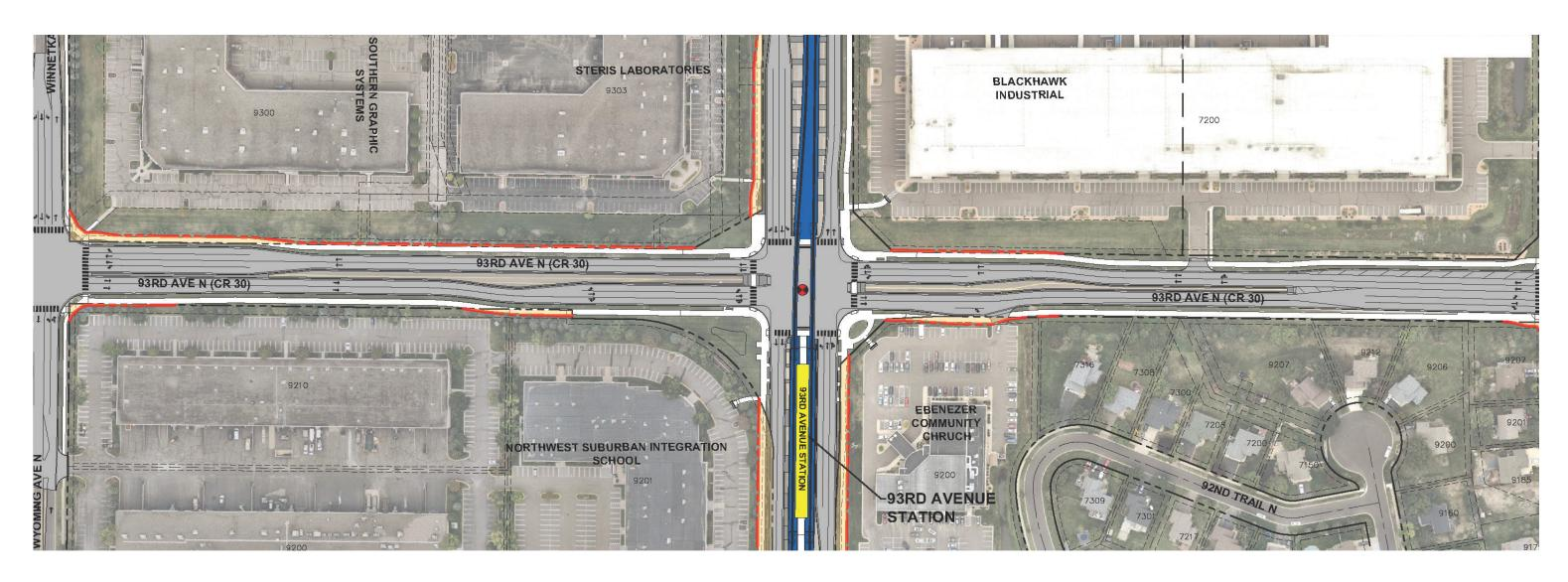
93RD AVENUE STATION







93RD AVENUE STATION



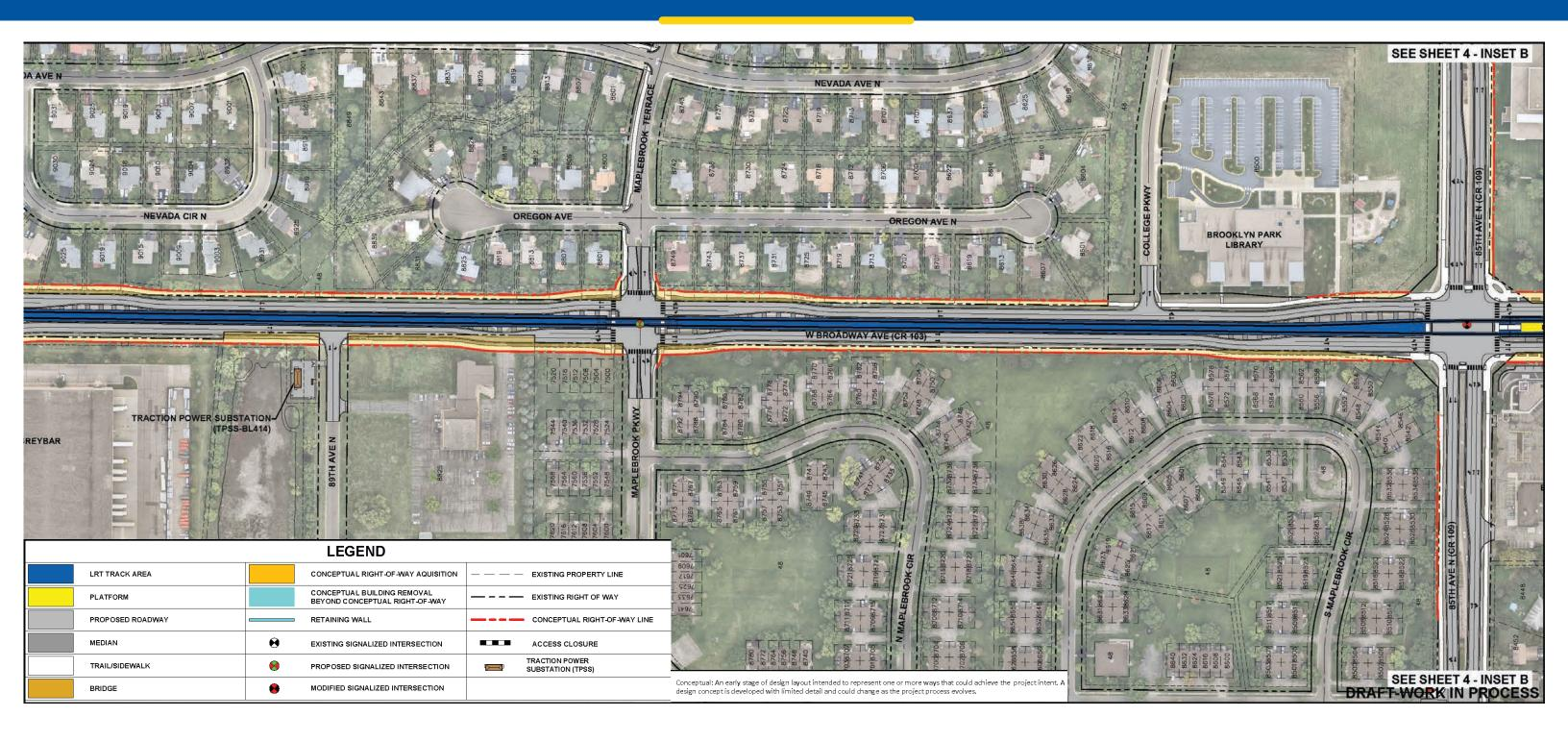
LEGEND				
LRT TRACK AREA		CONCEPTUAL RIGHT-OF-WAY AQUISITION	— — — EXISTING PROPERTY LINE	F
PLATFORM		CONCEPTUAL BUILDING REMOVAL BEYOND CONCEPTUAL RIGHT-OF-WAY	— — — EXISTING RIGHT OF WAY	
PROPOSED ROADWAY		RETAINING WALL	CONCEPTUAL RIGHT-OF-WAY LINE	
MEDIAN	8	EXISTING SIGNALIZED INTERSECTION	ACCESS CLOSURE	
TRAIL/SIDEWALK	8	PROPOSED SIGNALIZED INTERSECTION	TRACTION POWER SUBSTATION (TPSS)	
BRIDGE	•	MODIFIED SIGNALIZED INTERSECTION		
				_

Conceptual: An early stage of design layout intended to represent one or more ways that could achieve the project intent. A design concept is developed with limited detail and could change as the project process evolves.





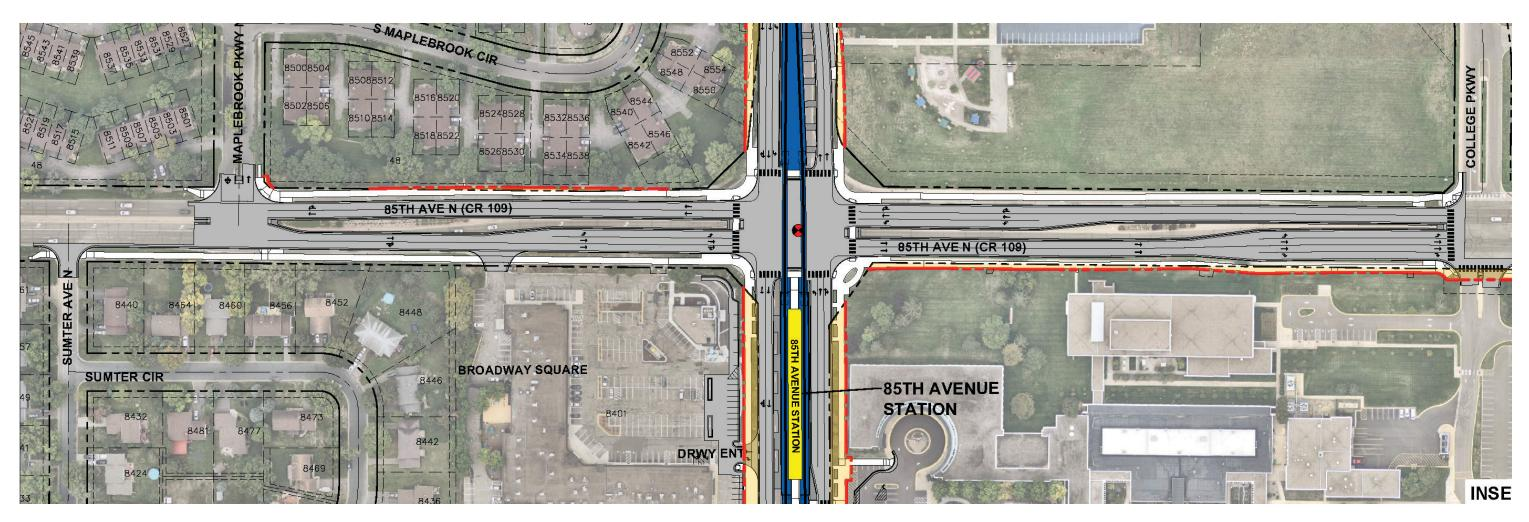
85TH AVENUE TO 89TH AVENUE







85TH AVENUE STATION



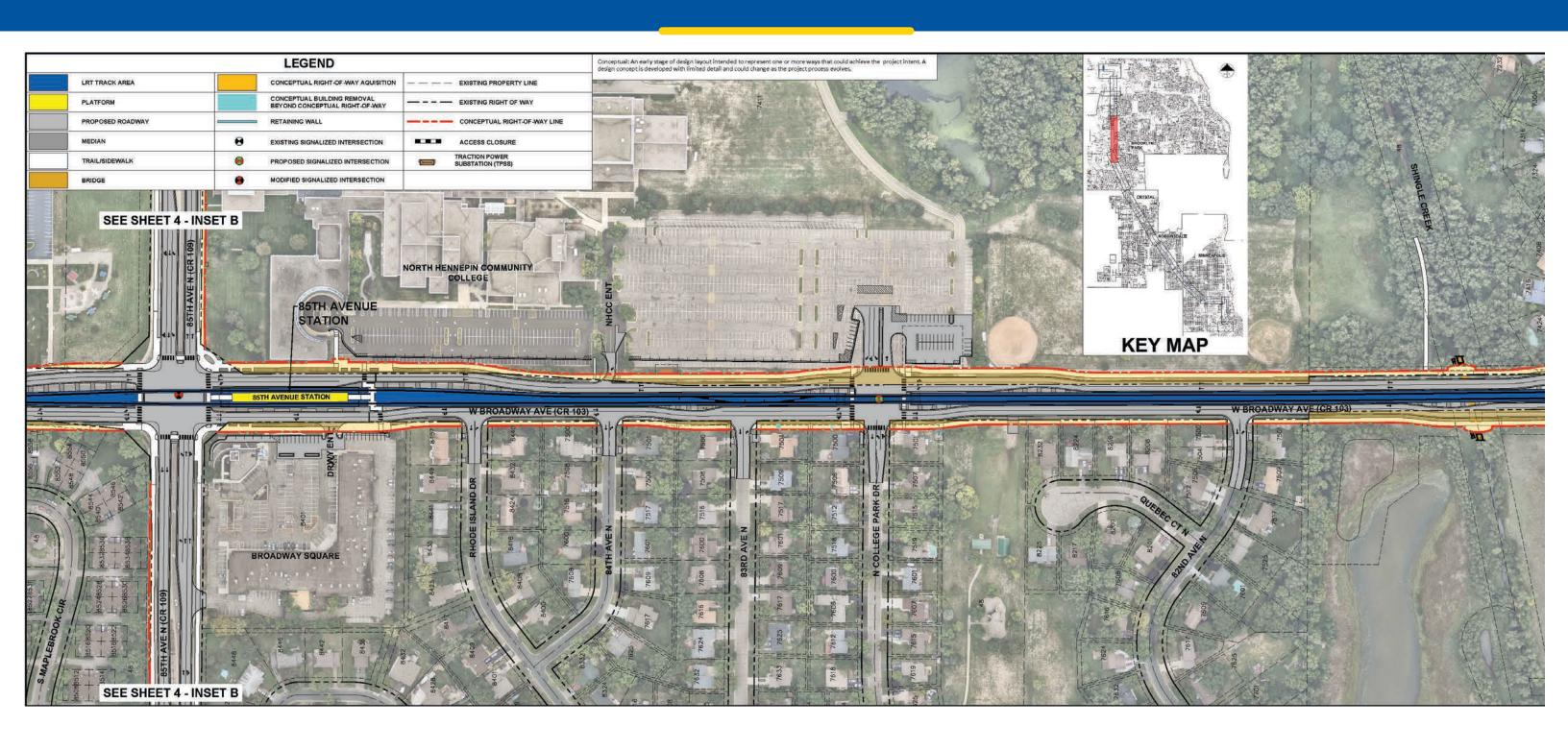
LEGEND				
LRT TRACK AREA		CONCEPTUAL RIGHT-OF-WAY AQUISITION	— — — EXISTING PROPERTY LINE	
PLATFORM		CONCEPTUAL BUILDING REMOVAL BEYOND CONCEPTUAL RIGHT-OF-WAY	— — — EXISTING RIGHT OF WAY	
PROPOSED ROADWAY		RETAINING WALL	CONCEPTUAL RIGHT-OF-WAY LINE	
MEDIAN	•	EXISTING SIGNALIZED INTERSECTION	ACCESS CLOSURE	
TRAIL/SIDEWALK	8	PROPOSED SIGNALIZED INTERSECTION	TRACTION POWER SUBSTATION (TPSS)	
BRIDGE	•	MODIFIED SIGNALIZED INTERSECTION		

Conceptual: An early stage of design layout intended to represent one or more ways that could achieve the project intent. A design concept is developed with limited detail and could change as the project process evolves.





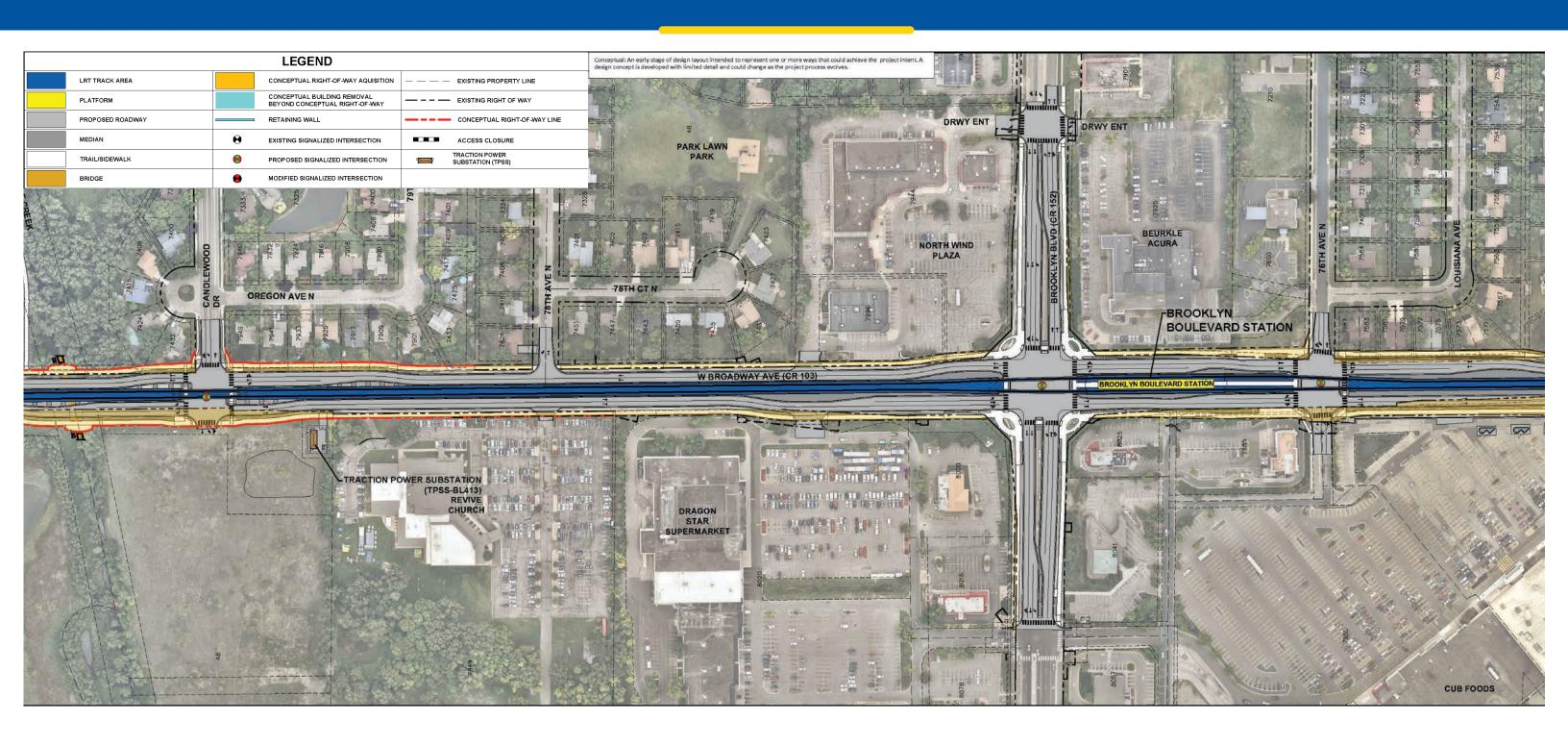
85TH AVENUE STATION





METRO BLUE LINE EXTENSION March 2024

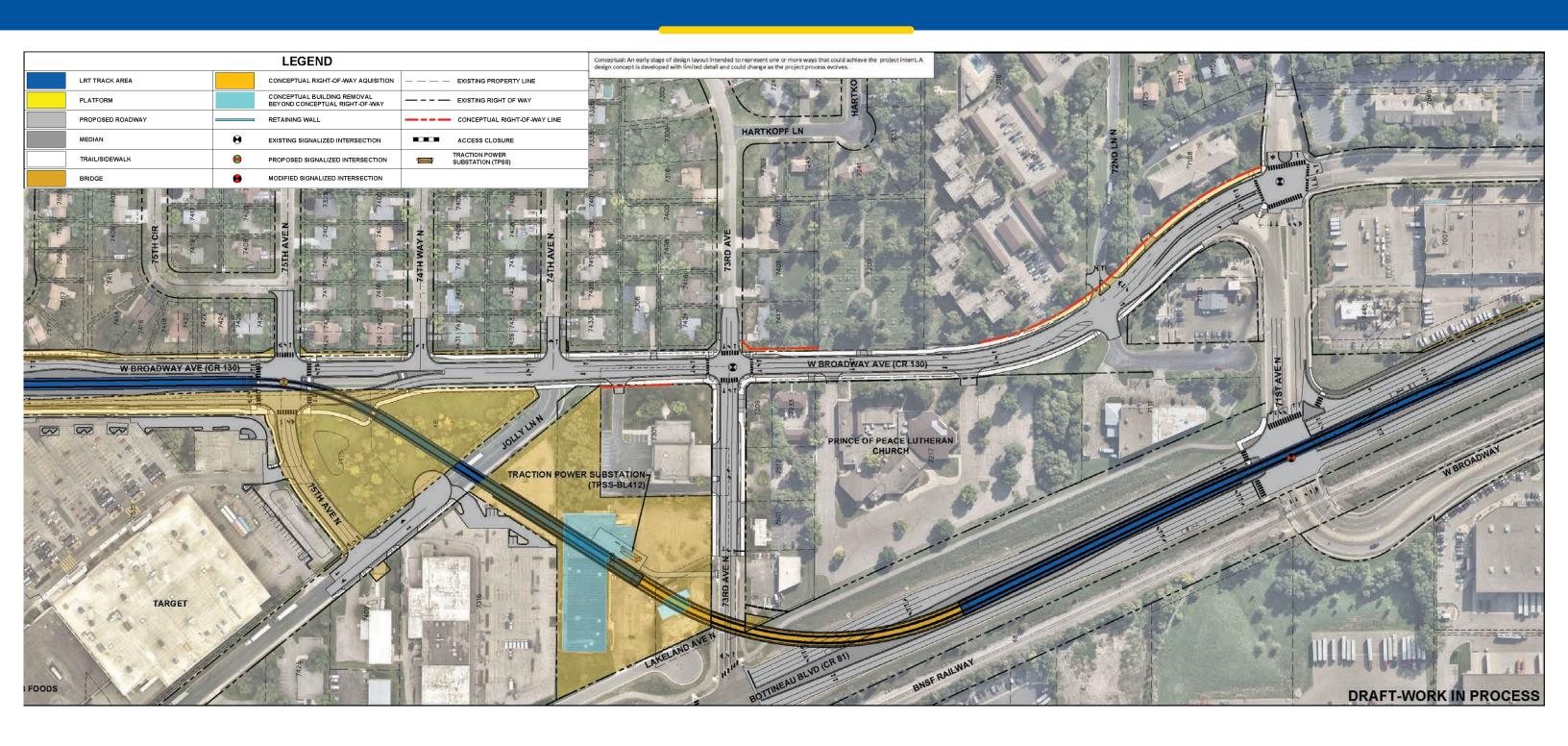
BROOKLYN BOULEVARD STATION





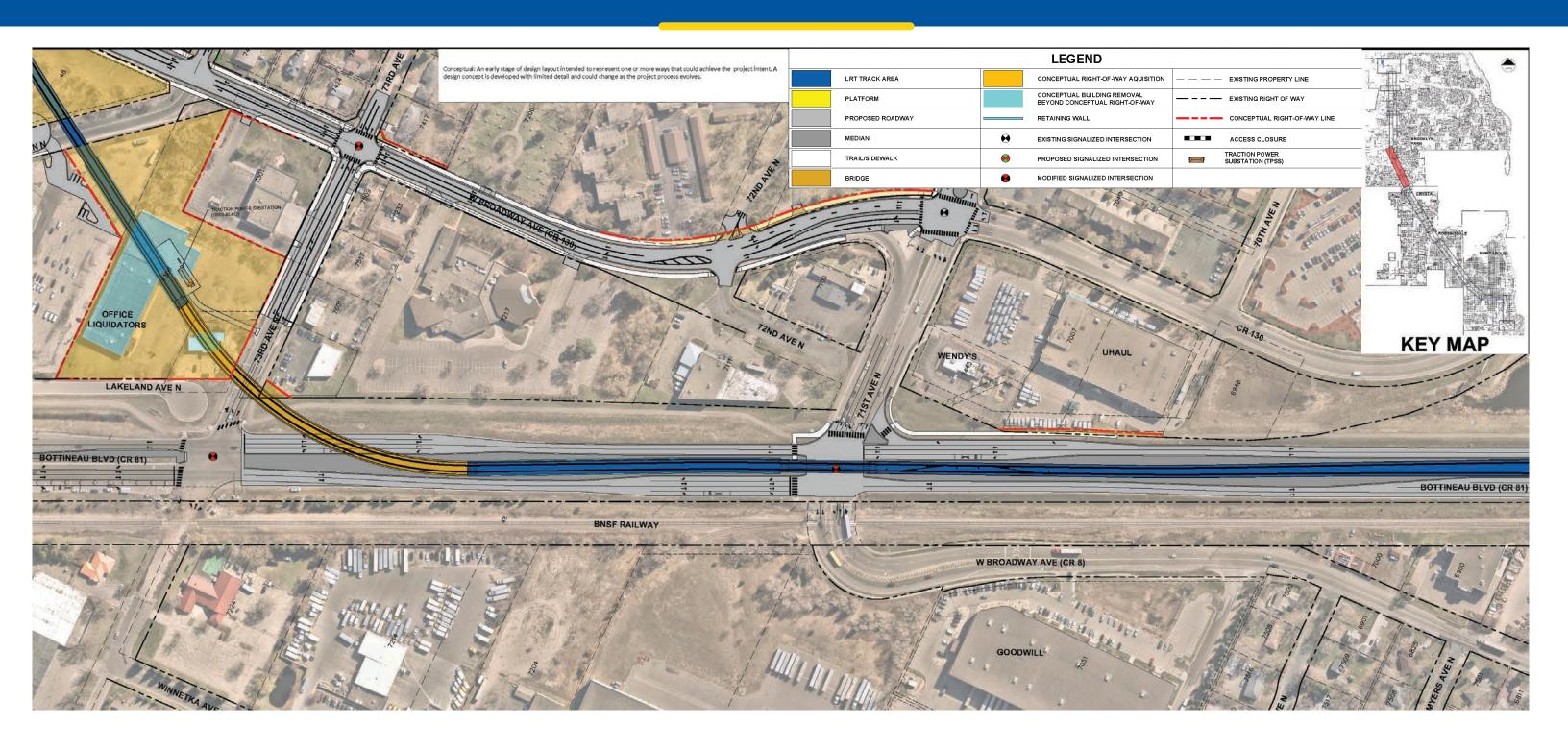


WEST BROADWAY AVENUE TO BOTTINEAU BLVD



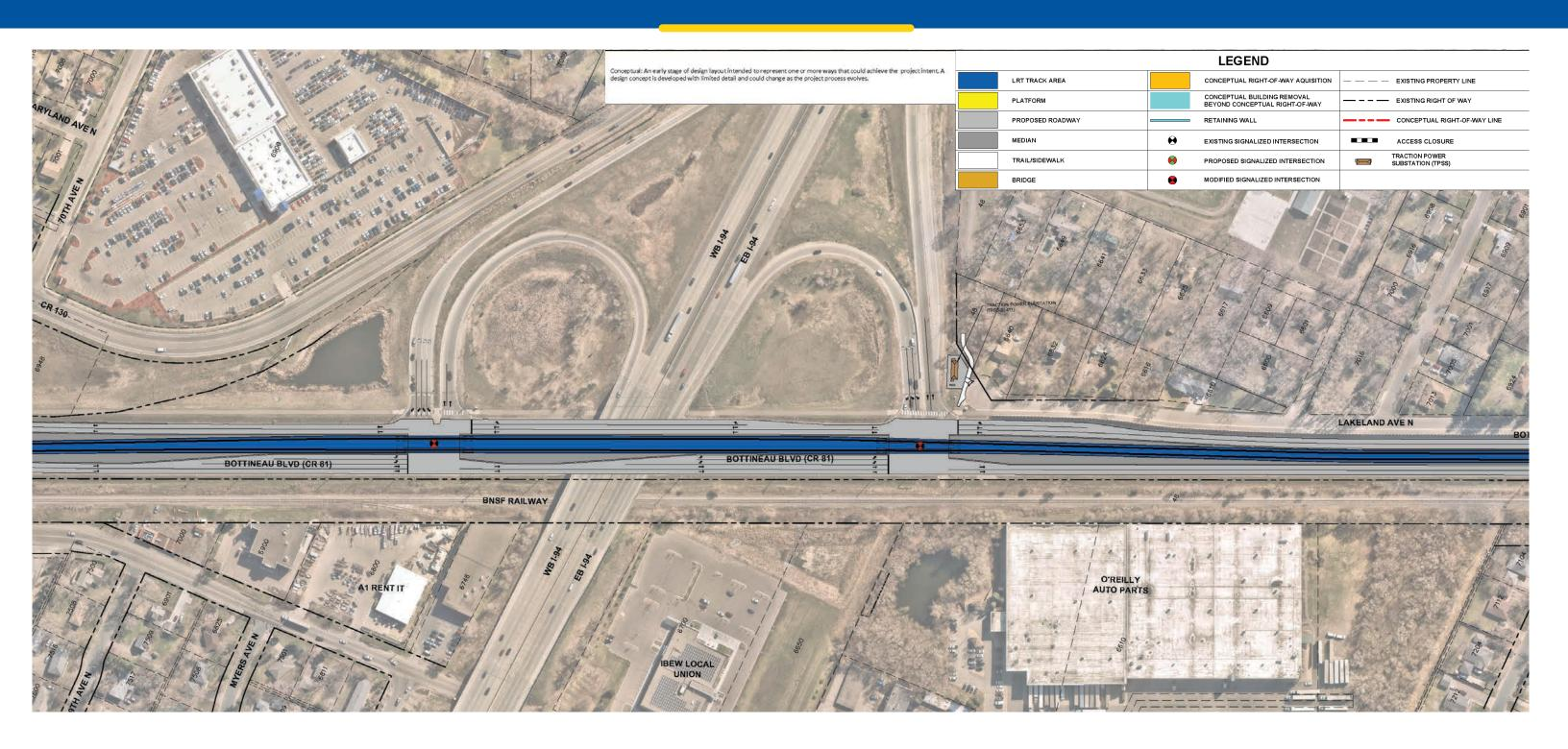


71ST AVENUE AND BOTTINEAU BLVD





1-94





63RD AVENUE STATION

