





View from LRT platform towards pedestrian overpass



View from sidewalk looking Northwest







Aerial view of 63rd Ave Station





Blue Line LRT Extension

BROOKLYN PARK BROOKLYN BLVD STATION DESIGN CONCEPTS

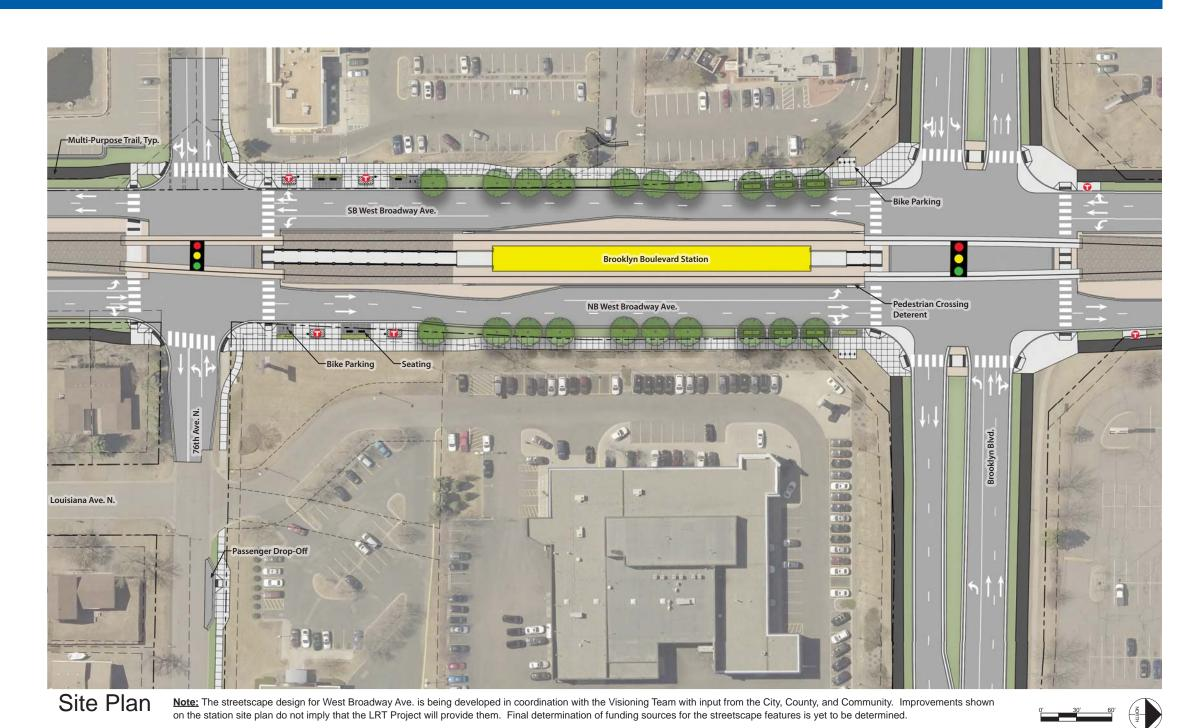




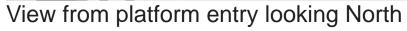














View from sidewalk looking Northwest





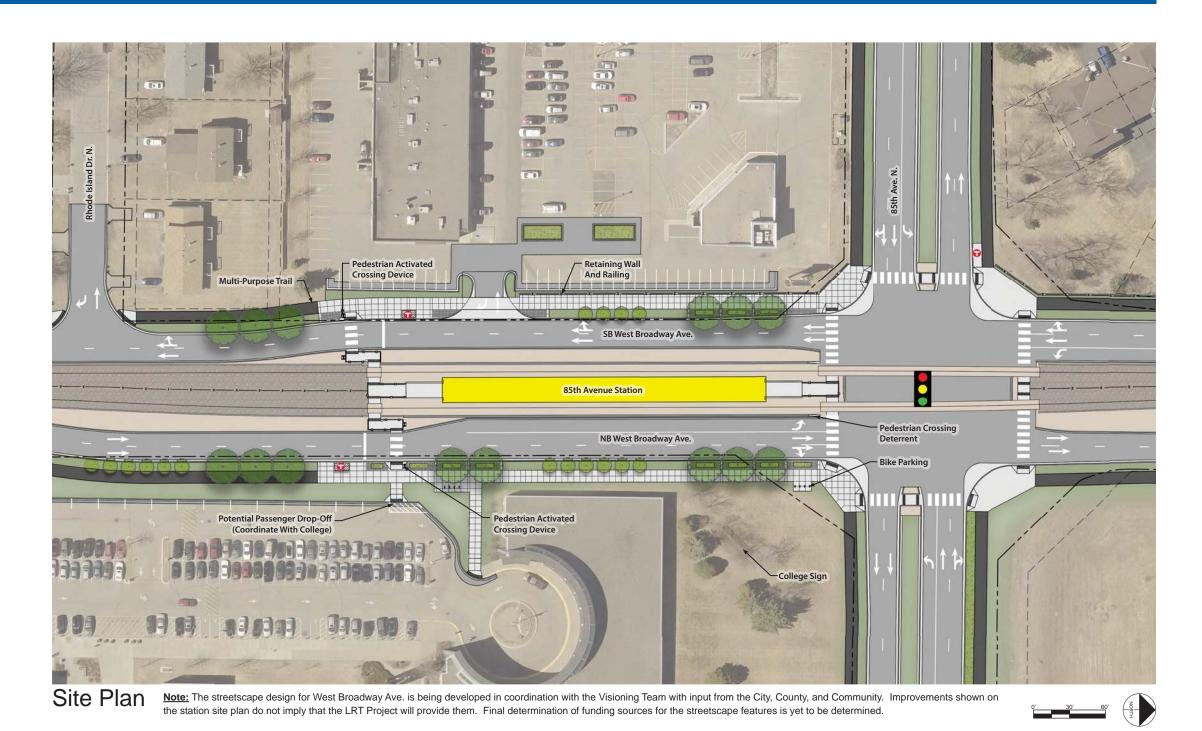




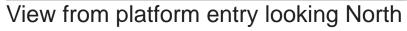


CONTEXT & CHARACTER WORKSHOPS











View from sidewalk looking Southeast





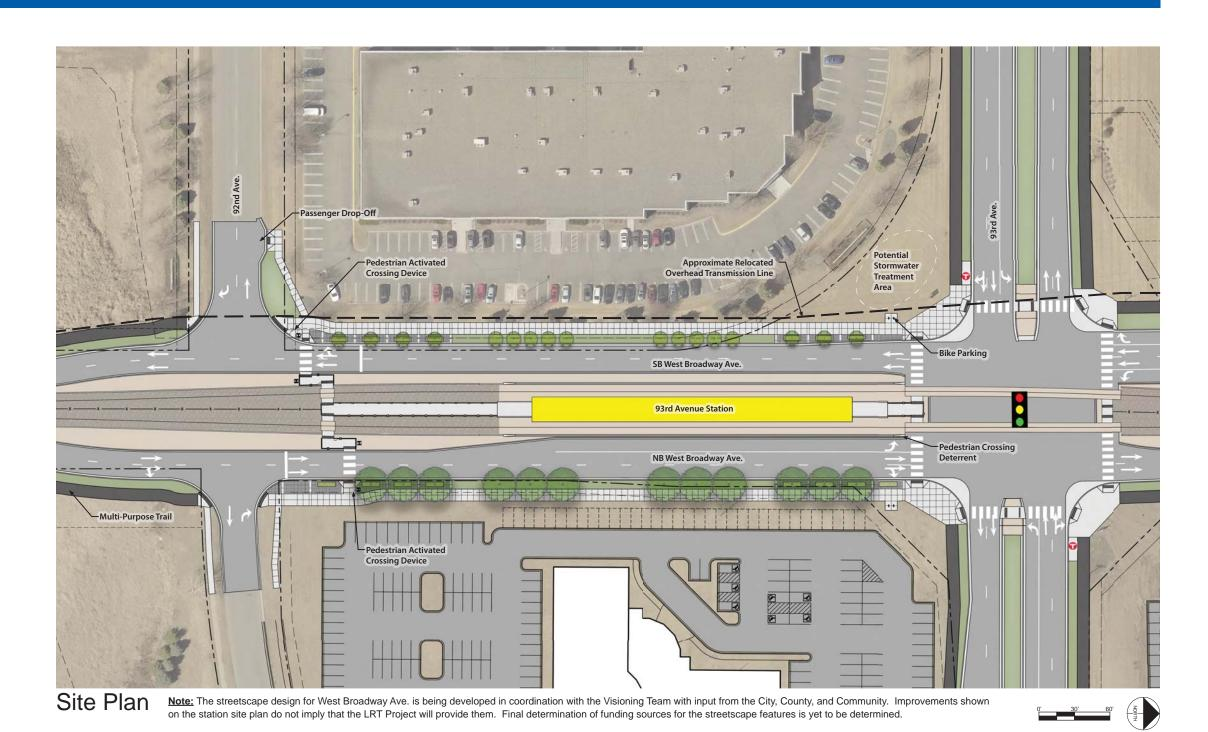




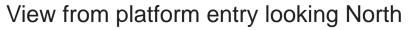


CONTEXT & CHARACTER WORKSHOPS







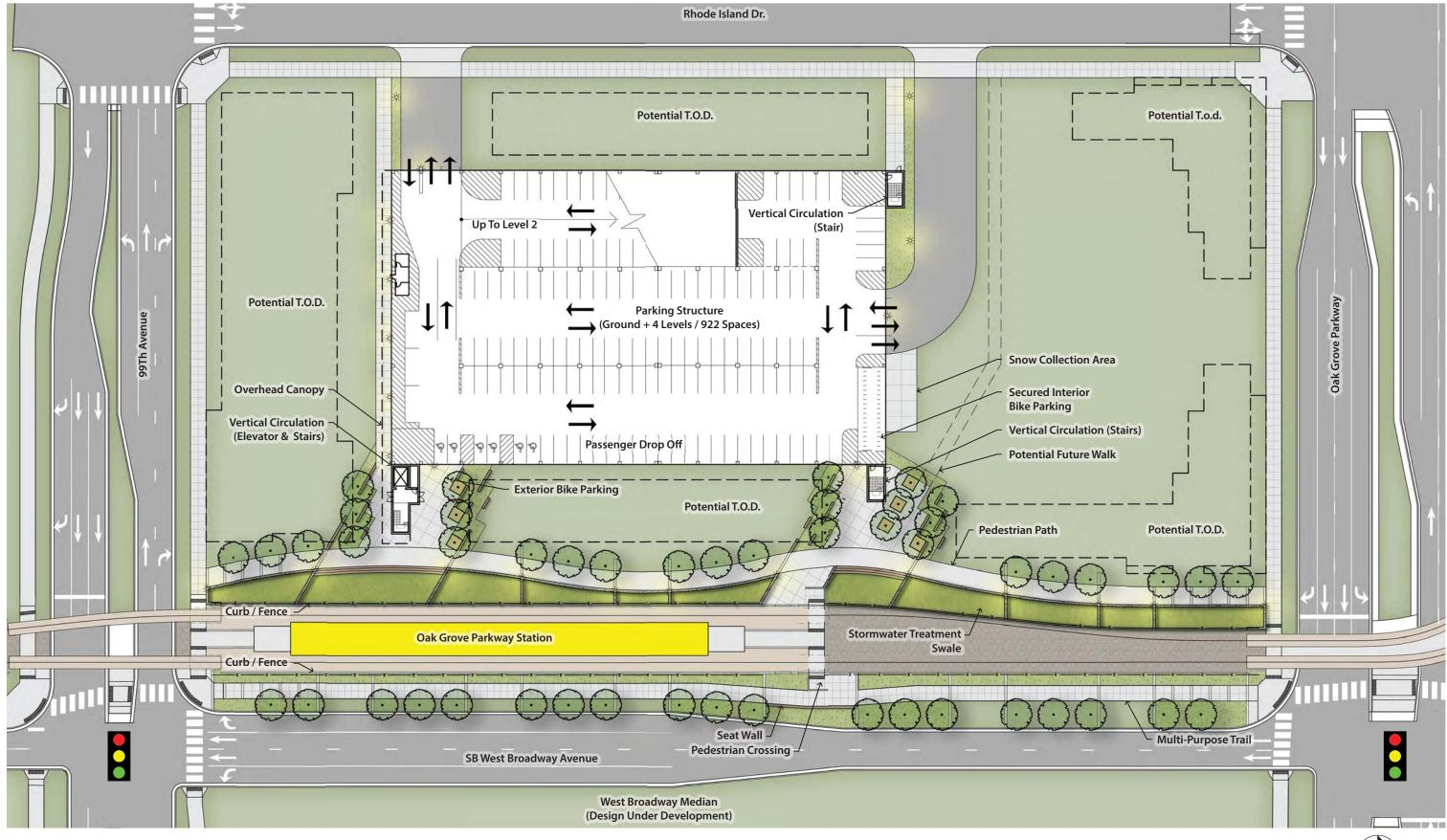


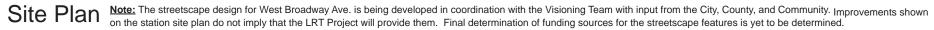


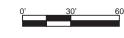
View from sidewalk looking Northwest











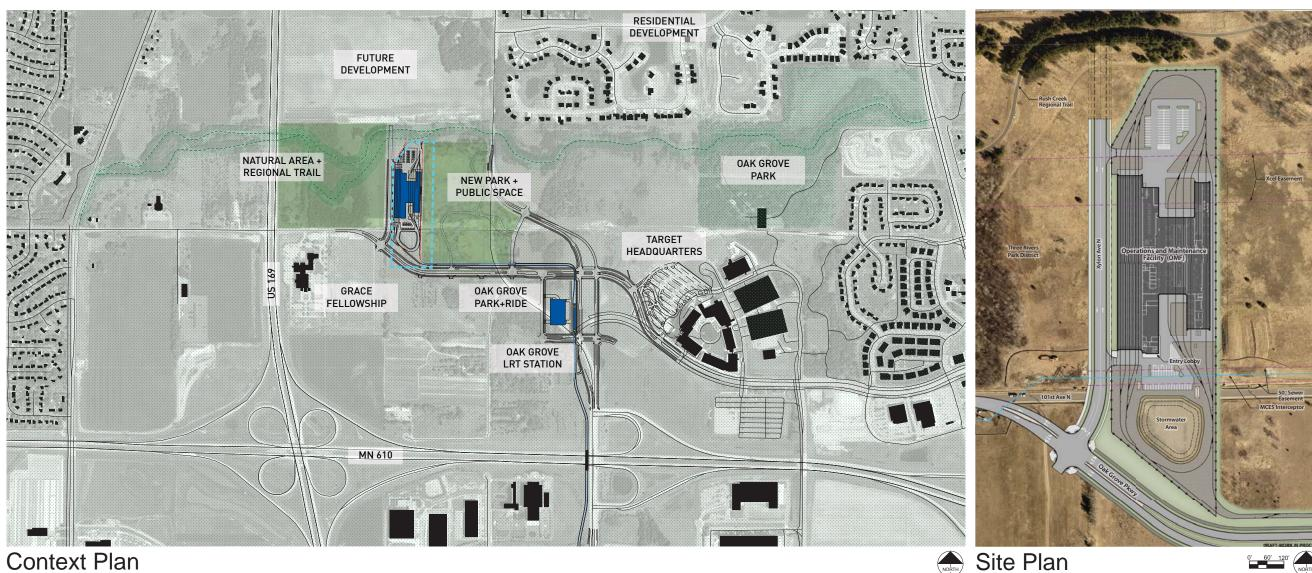


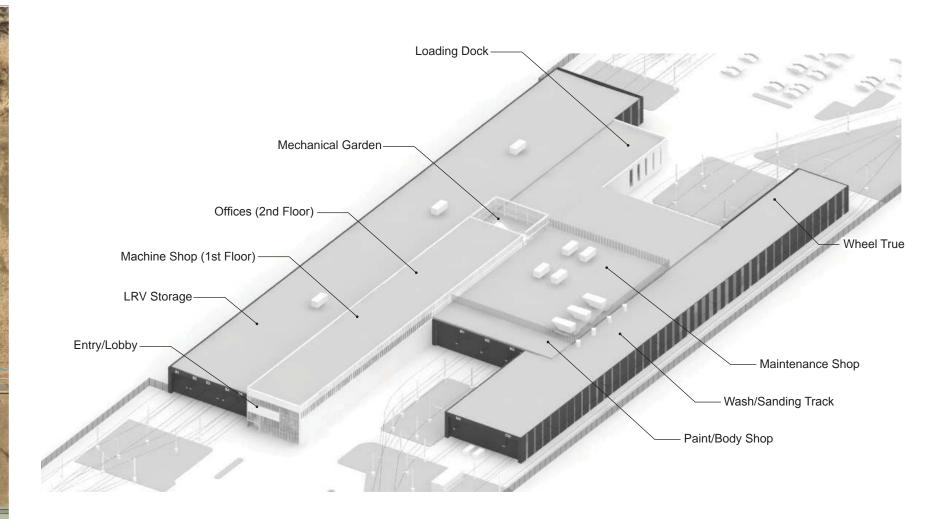




Blue Line LRT Extension

BROOKLYN PARK OPERATIONS AND MAINTENANCE FACILITY (OMF)





Site Plan **Aerial Perspective**



West elevation from Three Rivers Park



Southwest view from Xylon Ave N



View from entry gate



View of Southeast corner



View of main entry



