WELCOME

Welcome to the

METRO Blue Line

Extension

Open House





PROJECT GOALS



GOAL 1

Improve transit access and connections to jobs and regional destinations



GOAL 2

Improve frequency and reliability of transit service to communities in the corridor



GOAL 3

Provide transit improvements that maximize transit benefits, while being cost competitive and economically viable



GOAL 4

Support communities' development goals



GOAL 5

Promote healthy communities and sound environmental practices including efforts to address climate change



GOAL 6

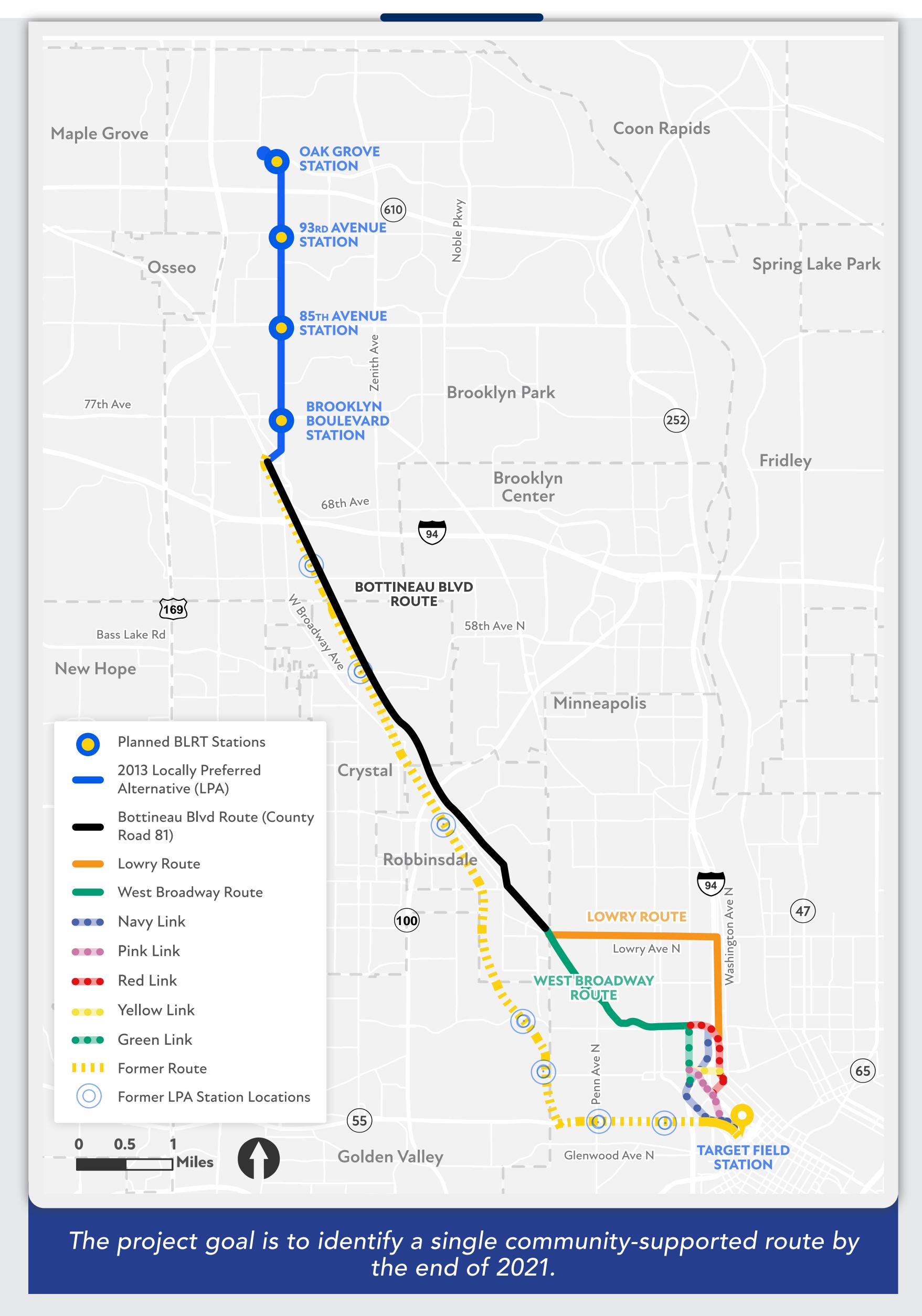
Advance local and regional equity and work towards reducing regional racial disparities

ROUTES FOR CONSIDERATION

These routes provide opportunities to deliver a light rail project that maximizes community benefits and connects people to jobs, education, healthcare and other key destinations.

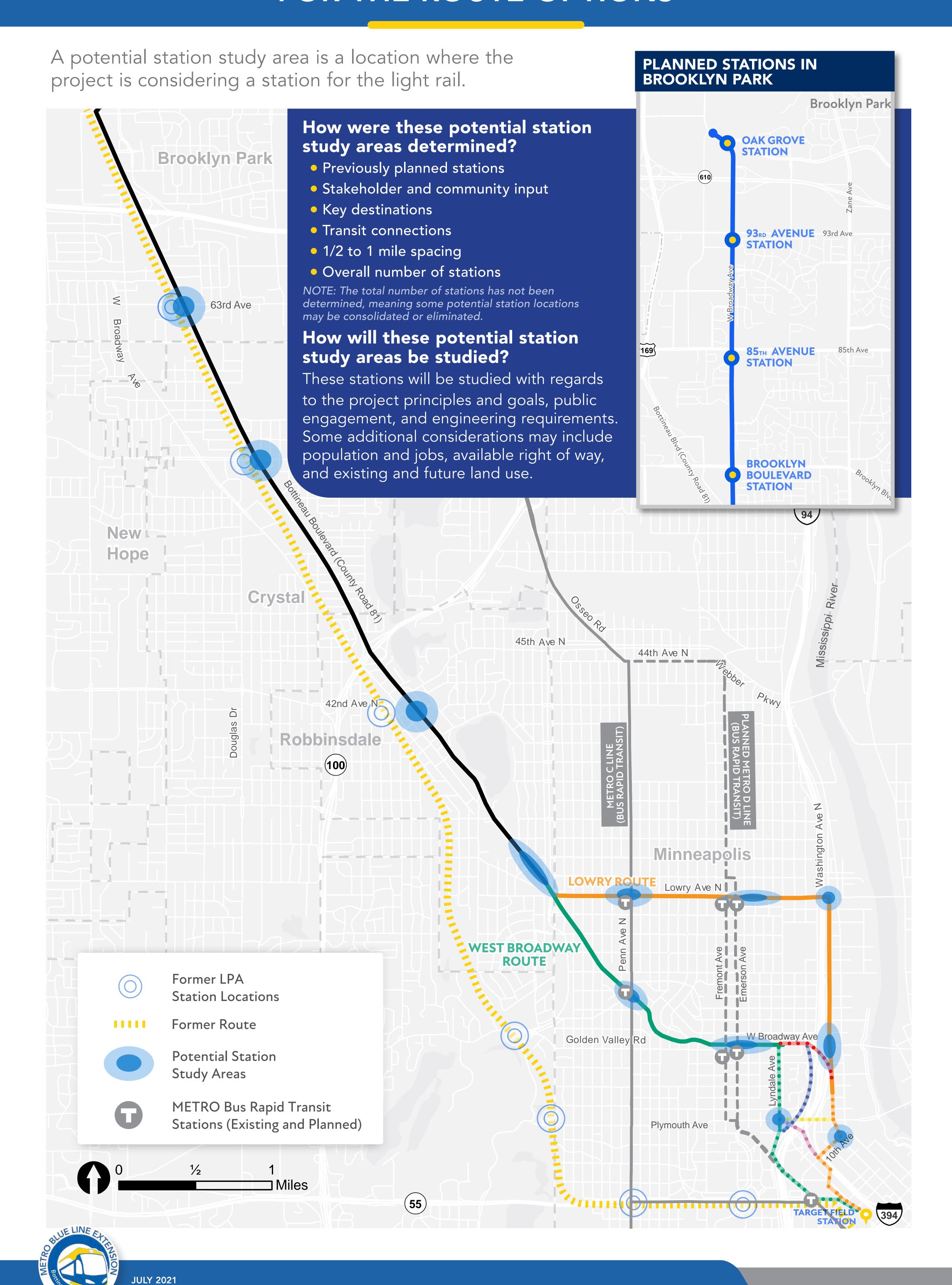
Three unique areas in the corridor for the Blue Line Extension have been identified (shown on map).

The routes shown represent the best apparent options to extend the METRO Blue Line Extension based on previous community input, technical considerations and past project work.





POTENTIAL STATION STUDY AREAS FOR THE ROUTE OPTIONS



BOTTINEAU BLVD (COUNTY ROAD 81) TRAFFIC OPERATIONS

The Blue Line Extension project would reduce the number of vehicle travel lanes on Bottineau Blvd (County Road 81) in Crystal from six lanes to four lanes in order to accommodate the tracks.





How would this impact traffic operations on Bottineau Blvd (County Road 81)?

Based on traffic modeling completed for this project, reducing Bottineau Blvd (County Road 81) to four travel lanes, two in each direction, and adding LRT would not result in substantial additional traffic congestion or delays.

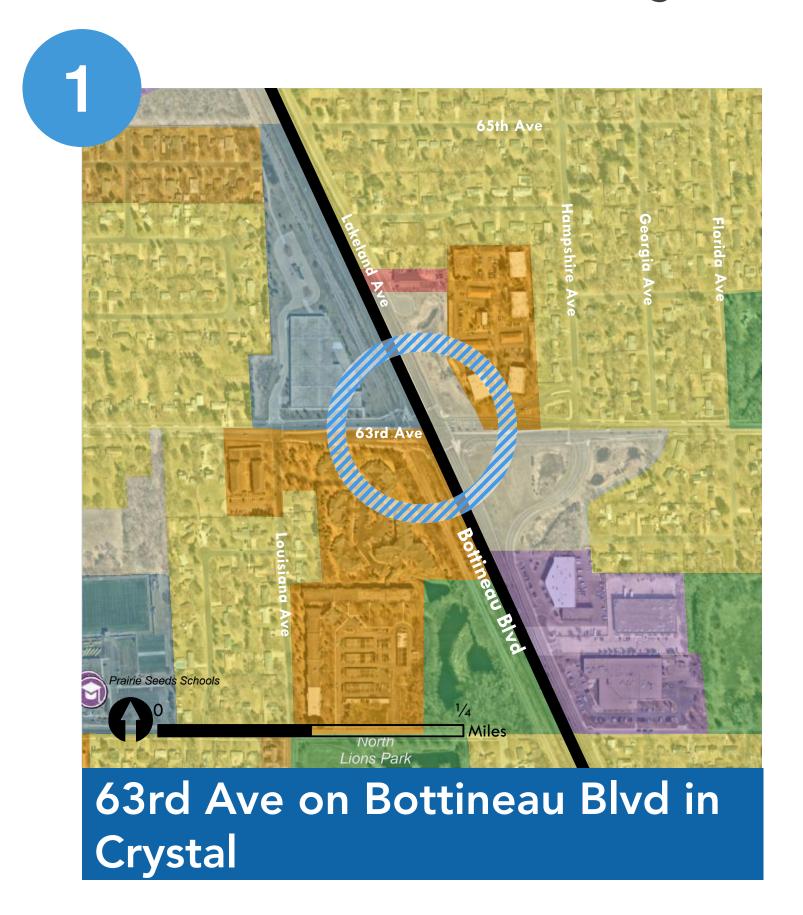
Why are we proposing reducing travel lanes on Bottineau Blvd (County Road 81)?

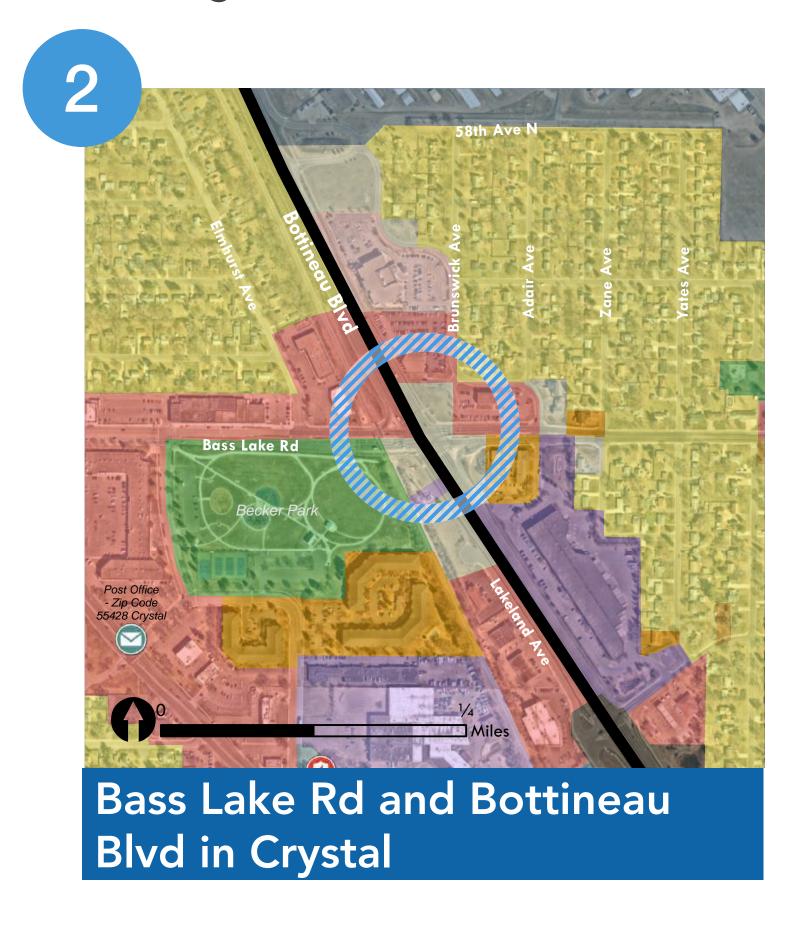
- To make room for the lightrail guideway without widening the overall width of the public right-of-way
- To balance the many transportation needs and modes along the corridor
- To support city, county, and state sustainability goals to lower greenhouse gas emissions and reduce vehicle miles traveled

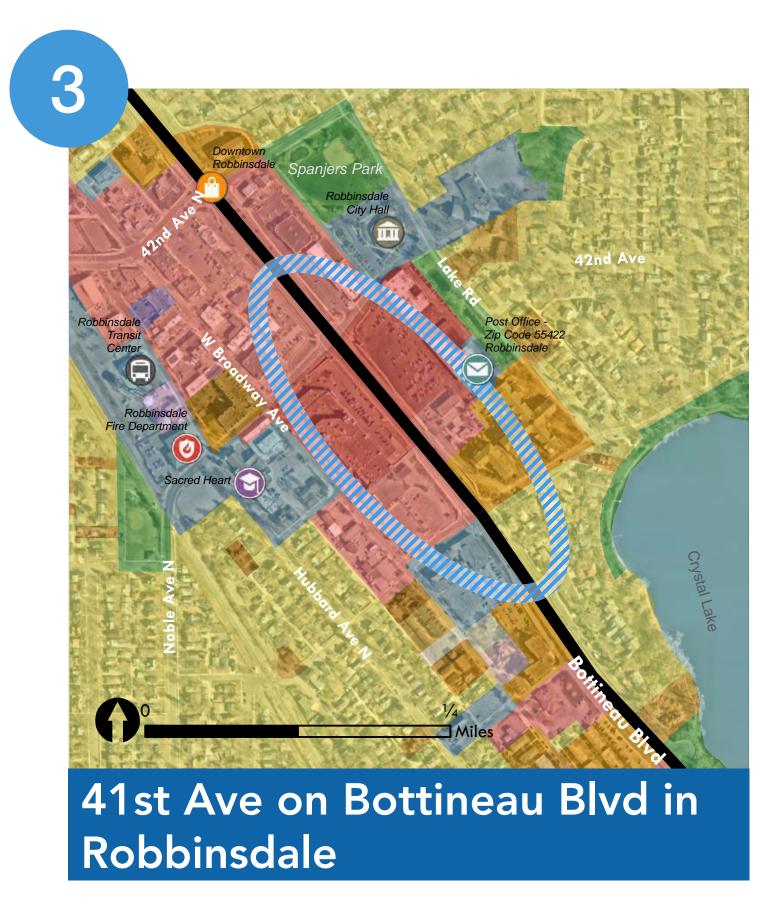


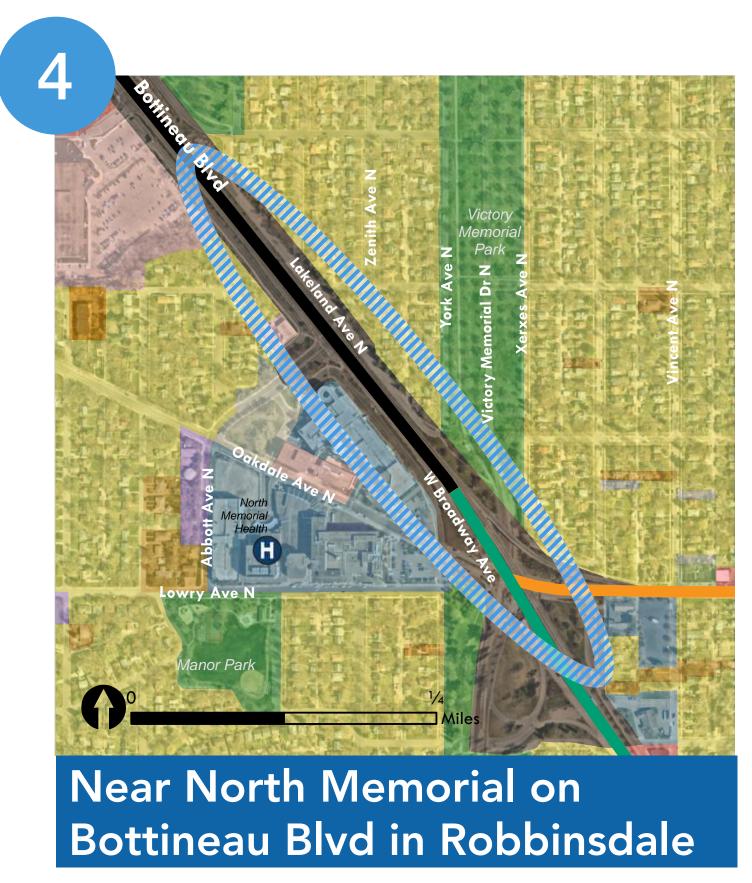
STATION STUDY AREAS CRYSTAL & ROBBINSDALE

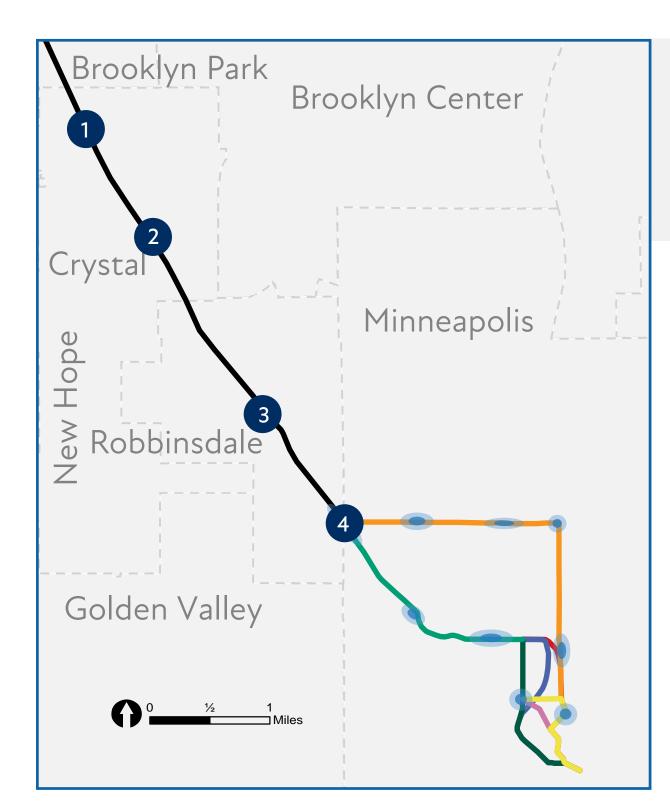
A potential station study area is a location where the project is considering a station for the light rail.











Note: The total number of stations has not been determined, meaning some potential station locations may be consolidated or eliminated.

- Station Study Areas
- **2013** Locally Preferred Alternative (LPA)
- Bottineau Blvd Route
- Green Link
- Lowry Route
- Navy Link
- Pink Link
- Red Link
- West Broadway Route
- Yellow Link
- ─ METRO C Line
- METRO D Line
- METRO Stations

Existing Land Use

- Single Family Detached
- Multifamily and Single Family

 Attached (Town Homes, Dupley's of
- Attached (Town Homes, Duplex's etc.)
- Retail and Other Commercial
- Office
- Mixed Use Residential
- Mixed Use Industrial
- Mixed Use Commercial and Other
- Industrial and Utility
- Institutional
- Park, Recreational or Preserve
- Major Highway
- Railway
- Airport
- . Undeveloped
- Water







P BOTTINEAU BLVD (COUNTY ROAD 81) NEAR THE CRYSTAL AIRPORT, CRYSTAL

EXISTING

This is a visualization of a section of Bottineau Blvd (County Road 81) in Crystal as it exists today.



CONCEPT

This visualization represents how light rail could fit in Crystal along Bottineau Blvd (County Road 81). This picture uses the typical width of the roadway at this location.



BOTTINEAU BLVD (COUNTY ROAD 81) SOUTH OF BASS LAKE ROAD, CRYSTAL

EXISTING

This is a visualization of a section of Bottineau Blvd (County Road 81) in Crystal as it exists today.



CONCEPT

This visualization represents how light rail could fit in Crystal along Bottineau Blvd (County Road 81). This picture uses the typical width of the roadway at this location.



P BOTTINEAU BLVD (COUNTY ROAD 81) AT 48TH AVE, CRYSTAL

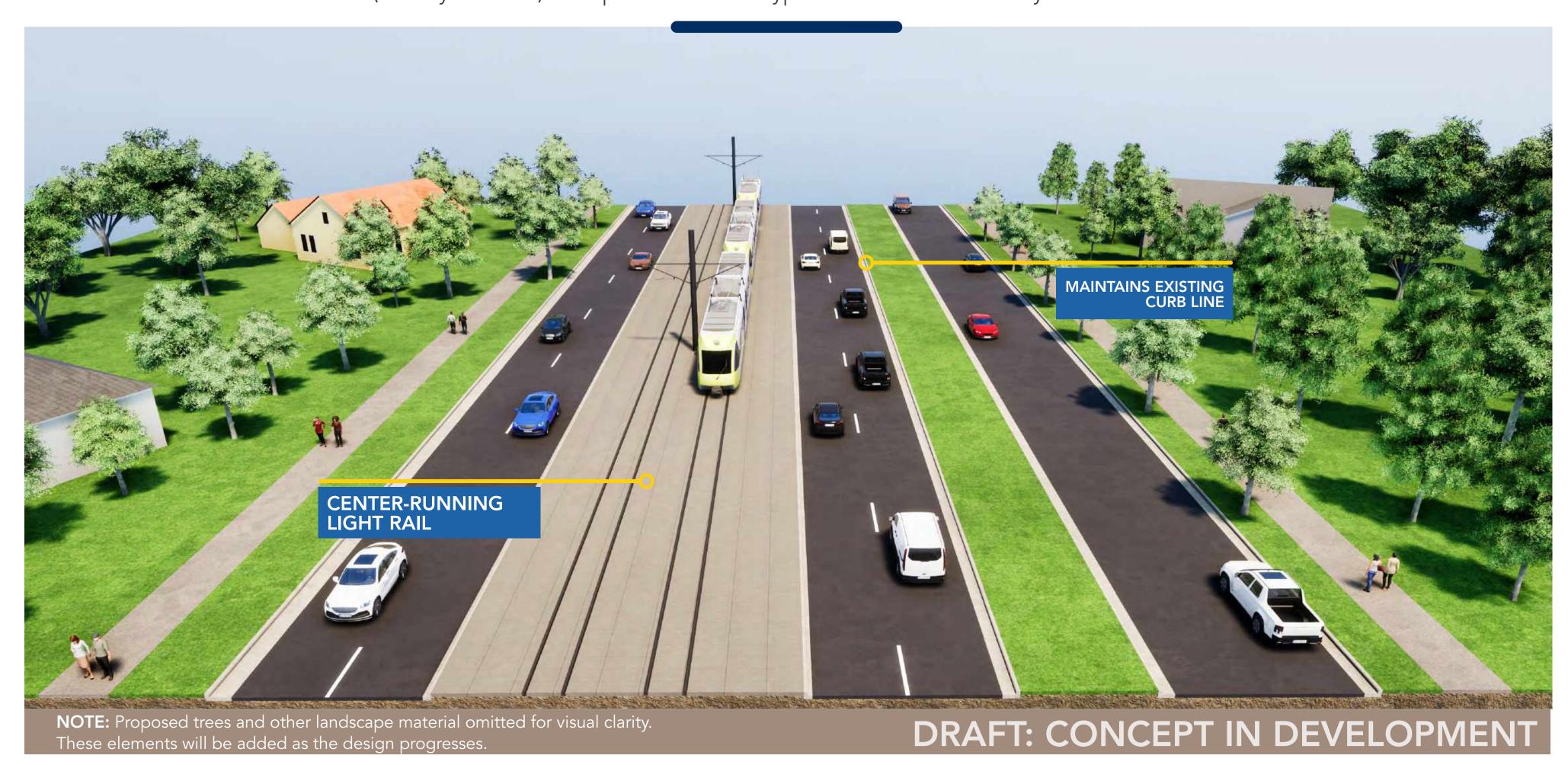
EXISTING

This is a visualization of a section of Bottineau Blvd (County Road 81) in Crystal as it exists today.



CONCEPT

This visualization represents how light rail could fit in Crystal along Bottineau Blvd (County Road 81). This picture uses the typical width of the roadway at this location.



SCHEDULE/NEXT STEPS

We're here

1 year

1.5 to 2 years

1.5 to 2 years

3 to 4 years

Identify community supported route

Blue Line Extension Community Supported Route:

- Best meets the ProjectPrinciples and Goals
- Grounded in community feedback through collaboration with stakeholders
- Supported by Project corridor communities and decision-makers

Environmental review

Document benefits and impacts of the project

Municipal Consent

Seek city support of the LRT design

Engineering

Develop construction ready design plans Construction and Full Funding Grant Agreement

Federal funding

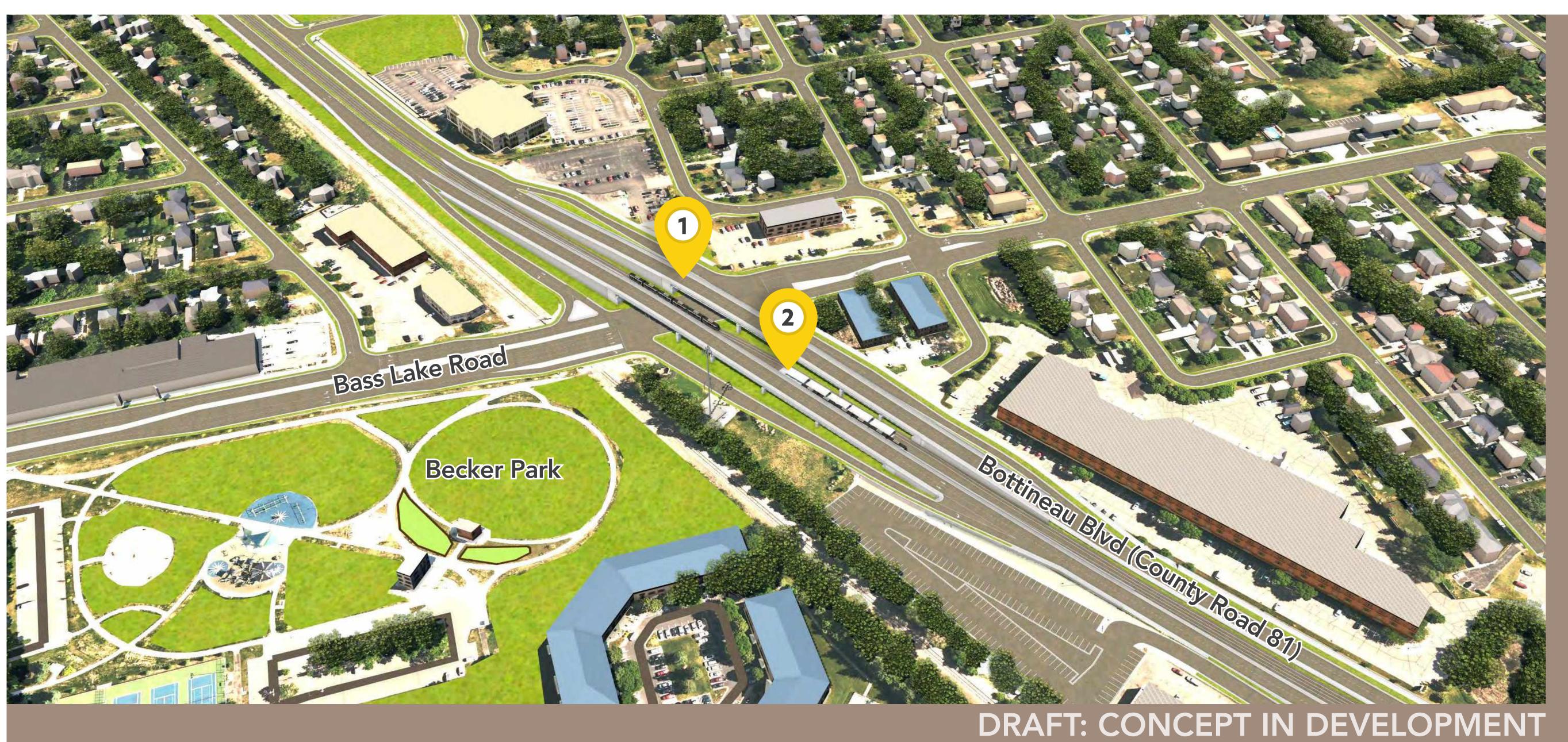
Goal—Line opens in 2028


Light Rail Transit projects are complex and unforeseen challenges arise. Schedules and timelines are subject to change.

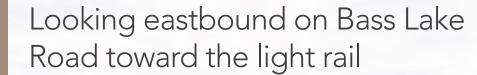


BASS LAKE ROAD STATION: CONCEPT

These visualizations show a vehicle overpass at Bass Lake Road with an at-grade station.









Looking north at the station platform





Safe pedestrian access to the station is a priority and will be designed with further input from the public.



Bottineau bridges over Bass Lake Road

At-grade light rail station



