


# **Corridor Management Committee**

September 2, 2015



# **Today's Topics**

- SDEIS Comment Summary
- Project Update
  - Submittal
    § New Starts Application
  - § Municipal Consent Schedule
  - Source Steps: 6 Month Look Ahead





# **SDEIS Comment Summary**

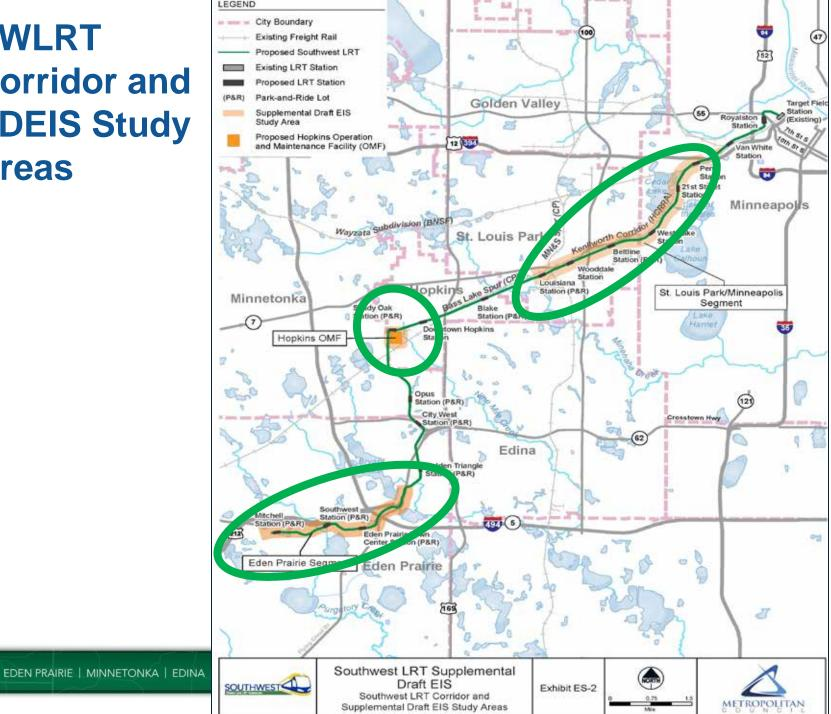


## Why was a Supplemental Draft EIS Needed?

- Federal Transit Administration (FTA) and Met Council determined design adjustments made to the project since publication of the Draft EIS could result in new adverse impacts
- The following areas warranted specific review:
   § Portions of Eden Prairie
  - Section 5 Section 5 Section 6 Sec
  - § Portions of St. Louis Park and Minneapolis



#### **SWLRT Corridor and SDEIS Study Areas**



5

## **Public Comment Period**

- Public comment period began on May 22 when the SDEIS was published
- Public comment period was extended from 45 to 60 calendar days
- Comments were submitted by email, mail or in person at a public hearing
- Public comment period concluded July 21, 2015



## **SDEIS Comment Summary**

- 205 comments received
- Breakdown by method:
  - § 43 people testified during the June 16, 17 and 18 public hearings
  - § 162 comments received in writing via email, letter or comment card
- Breakdown by commenter:
  - § 43 business/organizations
  - § 18 government
  - § 144 individuals
- All comments posted at swlrt.org



## SDEIS Comment Summary (con't.)

#### Top Five Comments/Themes

- § Noise and vibration
- § Safety and security
- § NEPA process
- § General opposition to freight rail co-location
- § Visual and aesthetics



#### **Next Steps**

- Prepare and Publish Final EIS
  - Solution Analyze comments and develop responses with environmental/engineering staff
  - Separation Respond to substantive comments received on the Draft EIS and Supplemental Draft EIS
  - Identify measures to avoid, minimize and mitigate adverse impacts of the project
- Issue Record of Decision (ROD)
  - 5 Document agency's decision and basis for decision
  - Itemize and adopt mitigation commitments
  - 5 Document Final Section 4(f) Finding
  - 5 Document final Section 106 Agreement



## **Project Update**



# **Met Council July 8 Action**

- 14.5 miles new track
- 15 new stations
  - § 1 deferred station
- 34,000 average weekday rides in 2040





## **Eden Prairie Town Center Station**

- Station and associated roadway improvements are planned to be in place by 2040
- Construct underground infrastructure constructed with base project:
  - Station foundations
  - 5 Duct bank



## **Revised Scope Summary**

- Reduces cost by \$250 million
- Retains
  - § 15 of 17 of stations constructed with intent to build Eden Prairie Town Center Station in the future
  - § 94% of ridership
  - § 90% of corridor length
  - § 96% of jobs in the corridor served
- Connects LRT to existing SouthWest Station transit hub



# **Local Financial Commitments**

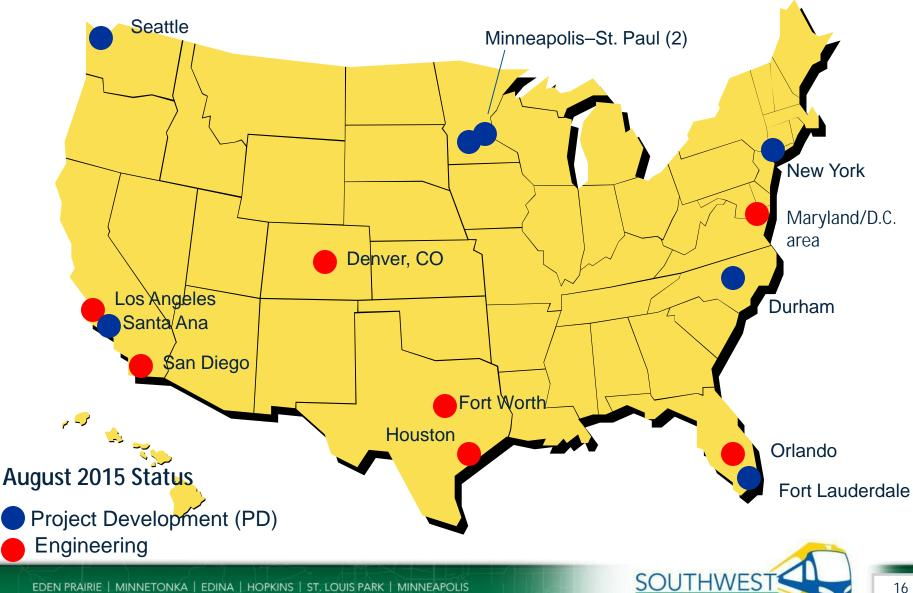
Source	Amount (millions)	Status/Comments
CTIB	\$496	Committed
HCRRA	\$165	Committed
State of Minnesota	\$165	\$27M Committed \$138M Future Commitment
In-Kind Land	\$30	Hennepin County 7/21/15
Local Commitments	\$12.5	<ul> <li>\$5M Hennepin County Committed 7/7/15</li> <li>\$3M Hennepin County Committed 7/21/15</li> <li>\$2M Minnetonka Committed 7/13/15</li> <li>\$2M St. Louis Park Committed 7/27/15</li> <li>\$0.5M Hopkins Committed 7/7/15</li> </ul>
Other	\$18.5	To be identified
Total	\$887	



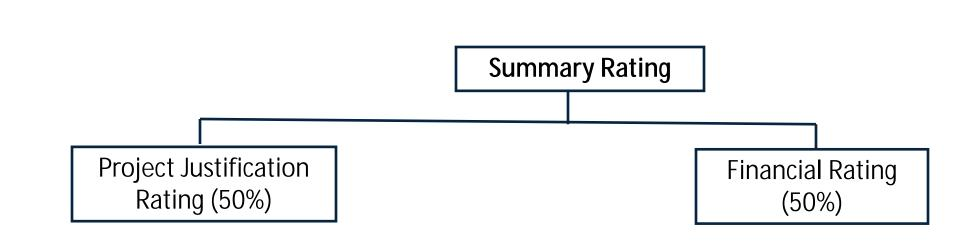
# **New Starts Application Submittal**



#### **Peer New Starts Projects**

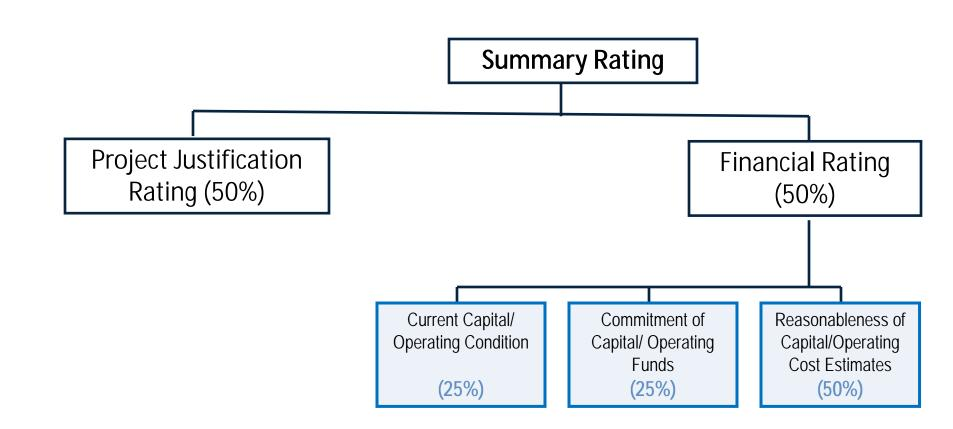


#### **New Starts Rating Components**



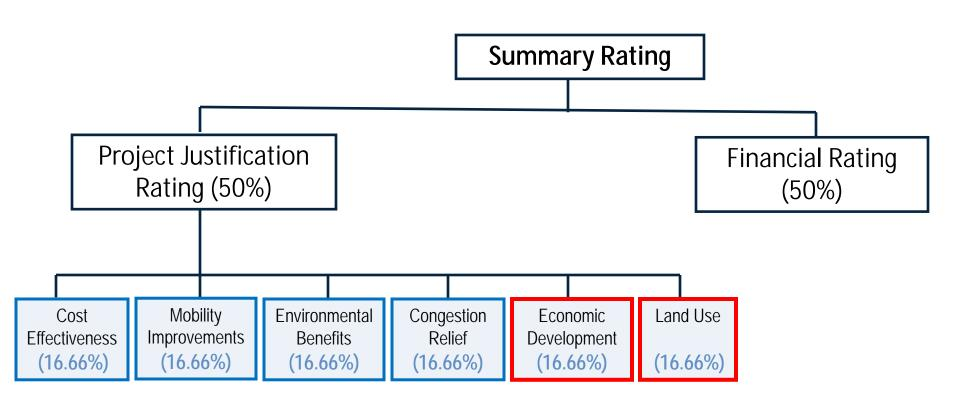


### **New Starts Rating Components**





## **New Starts Rating Components**






## **New Starts Application Submittal**

- Submitted New Starts Application by Aug 3 deadline
- Approximately 2040 staff hours to prepare
- Measures a project in areas of:
  - § Mobility improvements
  - § Environmental benefits
  - § Congestion relief
  - § Cost effectiveness
  - § Transit supportive land use policies
  - § Economic development
  - § Local financial commitment



#### **Executive Summary from the Land Use and Economic Development Sections**



Southwest LRT will connect the dynamic Southwest Corridor with more than 290,000 jobs along the entire METRO Green Line. Building on more than \$115 million in regional transit-oriented development investments, enforceable regional growth policies and transit supportive zoning adopted or under consideration at every Southwest LRT station, this project warrants a high rating.



#### **New Starts Application Submittal (2015)** Land Use Quantitative Metrics

Criteria	Green Line Extension	FTA Rating
Employees Served By the System	291,000*	High
Average Population Density (Per Square Mile)	3,049	Low-Medium
Parking Cost Per Day (CBD)	\$12.55	Medium-High
Parking Spaces Per Employee (CBD)	0.34	Medium
Affordable Housing Measurement	1.54	Medium

\* FTA rating for Employees Served by the System uses total employment along the entire line on which a no-transfer ride from the proposed project's stations can be reached (Green Line from Downtown St Paul to Eden Prairie Southwest Station).



# New Starts Application Submittal (2015)

**Economic Development: Transit-Supportive Plans & Policies** 

Criteria	Performance	FTA Rating Under Review
Plans and policies for TOD in place	<ul> <li>Regional TOD policy has been adopted</li> <li>Station area plans have been developed for all stations</li> </ul>	
TOD zoning & implementation tools available	• Transit-supportive zoning adopted in some station areas, planning for TOD zoning underway in all others	
Programs that support TOD established	<ul> <li>Southwest LRT Community Works</li> <li>Metro Transit Office of TOD</li> <li>Hennepin County TOD Program</li> <li>TOD Livable Communities grant program</li> </ul>	



# **Municipal Consent Schedule**



24

## **Municipal Consent Process\***

Agency	Open House/ Public Hearing Date	<b>Board Action Date</b>
Joint Met Council/Hennepin County/ HCRRA	Aug 27	n/a
Minnetonka (confirmed)	Sept 14	Sept 14
Minneapolis T&PW (confirmed)	Sept 15	Sept 15
Eden Prairie (confirmed)	Sept 15	Sept 15
Hopkins	Sept 15	Sept 15
St. Louis Park (confirmed)	Sept 21	Sept 21
Hennepin County	Aug 27	Sept 22
Minneapolis Council	n/a	Sept 25

\*All Dates Tentative Until Confirmed By Official Notice



## August 27, 2015 Joint Public Hearing

- Held by Met Council, Hennepin County and Hennepin County Regional Railroad Authority
- Received verbal testimony from 26 people
- Themes:
  - Support for the project
  - Sources over rail safety, water resources and equity







## **Next Steps: 6 Month Look Ahead**



#### **Six Month Project Schedule**

	Schedule
Complete Municipal Consent Approval Process	Oct 11, 2015
Develop Section 106 Memorandum of Agreement	Q3-Q4 2015
Complete 60% design Station design renderings	Q4 2015
Submit Clean Water Act Section 404 Permit Application to US Corps of Engineers	Q1 2016
Complete 90% design	Q1 2016
Submit state/local environmental permit applications	Q1 2016
Publish Final Environmental Impact Statement (FEIS) and Issue Record of Decision (ROD)	Q2 2016
EDEN PRAIRIE   MINNETONKA   EDINA   HOPKINS   ST. LOUIS PARK   MINNEAPOLIS	SOUTHWEST Green Line LRT Extension

## **Overall Project Schedule**

	Schedule
Complete Municipal Consent Approval Process	Oct 11, 2015
Publish Final Environmental Impact Statement (FEIS) and Issue Record of Decision(ROD)	Q2 2016
Entry into Engineering	Q2 2016
Full Funding Grant Agreement	Q4 2016
Heavy Construction	2017-2019
Revenue Service Date	2020



## **Construction Phase**

- Convene contractor conference in October
- Types of construction
  - § Civil
  - **§** Operations and Maintenance Facility
  - § Bridges and retaining walls
  - Systems (electrical and communications)
  - § Track
  - § Utilities



# **Types of Work**

#### Civil Contracts

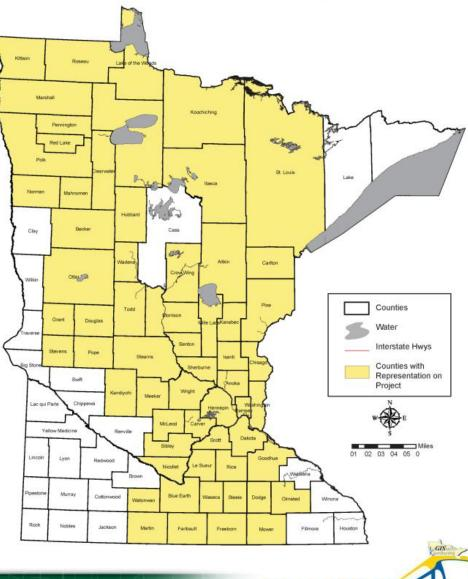
- § Track
- § Bridges and retaining walls
- Stations
- § Electrical
- Soadway, curb, gutter, sidewalks
- § Traffic signals, striping and signage
- 9 Public utilities
- § Underground systems elements

- Systems
  - § Train signal systems
  - § Communications
  - § Traction power/electrical
- O&M Facility
  - Suilding shop, admin and train storage areas
  - Site work
  - § Track
  - Mechanical, electrical, plumbing



#### CCLRT Construction Workers Homes by County

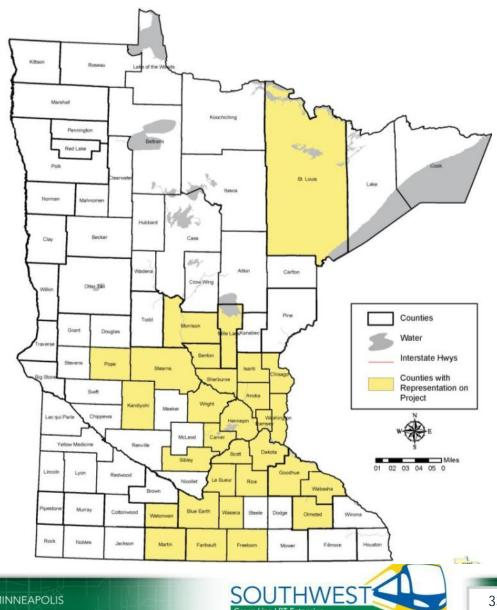
\$256 million CCLRT payroll benefits communities statewide




## **CCLRT Subs and Suppliers by County**

#### **Examples:**

- Aggregate Industries
- Amcon Construction
- **Bituminous** Roadways
- Hardrives
- Safety Signs



## **Construction Activities: Utility Work**







#### **Construction Activities: Roadwork**



#### **Roadway Paving**



#### **Construction Activities: Track Work**







## **Construction Activities: Stations**



#### **Construction Activities: Systems**





# **Construction Communication**

- 24-hour construction hotline
- Public meetings
- Construction tours
- Neighborhood updates
- Media
- Website
- Weekly construction update





## **Weekly Construction Updates**

- Describe impacts to traveling public
  - § Road closures, detours
  - Sidewalks, ped crossings and trails
  - Bus detours and station relocations
- Provide contact information
- Highlight upcoming work



Support corridor businesses: Dine out and catch a show



Das Simonson (eit) and James Thissen of Caffe Biaggio want pissers-by to know that they can still dine at the tails in restaurant al 2356 University Ave. W. in St. Paul despite LRT construction on the street in front of them. To reach the restaurant's parking lot and front door that are behind a chain link fence separating the sidewak from construction, orange siggs on University Avenue that any Business Access" point people to Raymond Street, the nearest cross street, where guests can enter the parking lot behind the building and go around to the east side of the building. For more details about how to reach the restaurant during construction, visit: wave-caffeblagado com

Artistic director Peter Hansen and the 100-plus seat

Greenlin Theatre are in the shadow quite literally of LRT construction at 2400 University Ave. W. in St. Paul. But the show must go on. Hansen warks the atergoers planning to attend performances of Anton Chekhor's play. "Unce 'Vanya, 'this weekend on Friday, Sat-

urday and Sunday and next weekend on April 22 and April 23 to know that they can park for free in the lot behind US Bank kity comer to the the theater at Raymond and University wrenues and on streets around the building. Honson said theater-goers frequently visit, nearby Coffe Biaggio before and after plays. For more

information, visit www.premin-theatre.org or call651-

For more ideas, go to: www.discovercentralcorridor.com or www.twitter.com/discoverce1rt



Highlights and Upcoming Work

 Snelling is reduced to one lane in each direction between Spruce Tree and Sherburne; lanes shifted to west side of Snelling

228-7008

- University at Snelling reduced to one lane in each direction on the south side of the road.
- Construction preparation along University between Aldine and Syndicate will start the week of April 18
  and construction is anticipated to begin starting the week of April 25
- Highway 280 will be closed April 29-May 2 for University Avenue bridge work.
- Crews start work on retaining wall on south side of University between Prior and Cleveland, sidewalk on south side of University closed. Use sidewalk on the north side of University as alternate route.









## **More Information**

Online:

www.SWLRT.org

Email: <u>SWLRT@metrotransit.org</u>

Twitter:

www.twitter.com/southwestlrt

