

# **Executive Change Control Board**

January 26, 2015



# **Today's Topics**

- Adopt Bylaws
- Report on Eligibility Assessment of the List of Locally Requested Capital Investments





# **Adopt Bylaws**



# **Bylaws**

- Quorum
  - Minimum of three of the five voting members
- Voting
  - Majority vote of the quorum present
- Regular meetings
- Special meetings
- Emergency meetings
  - Quorum in an emergency
- Minutes, books, and records



## **Locally Requested Capital Investments**



# **Locally Requested Capital Investments**

## • Definition:

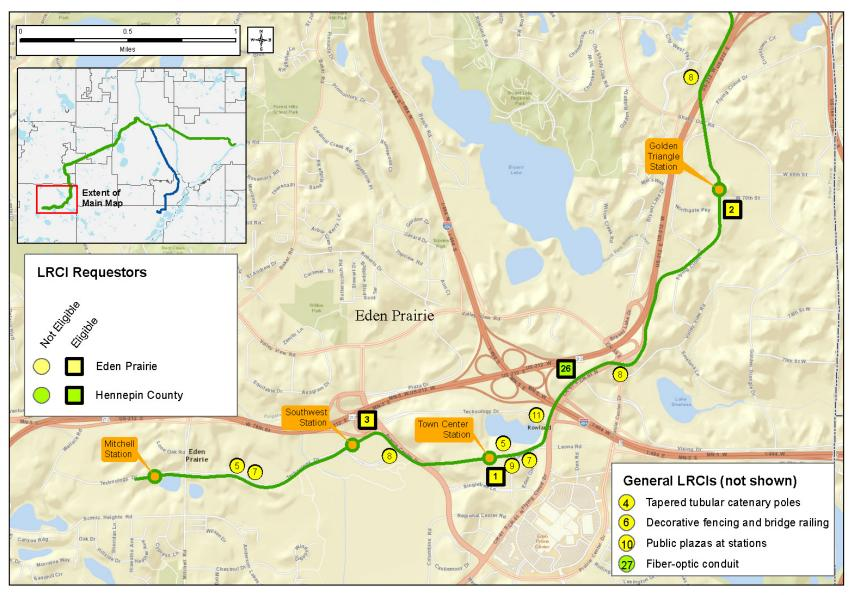
 Improvements to a level beyond what is required for the functionality of the project

### Framework:

- Not part of the approved project budget (i.e., below the line) but could be included as part of construction bid packages
- Requires environmental clearance through the project
- Assumes 100% non-FFGA local funding



#### Southwest LRT Locally Requested Capital Investments (LRCIs): Eden Prairie

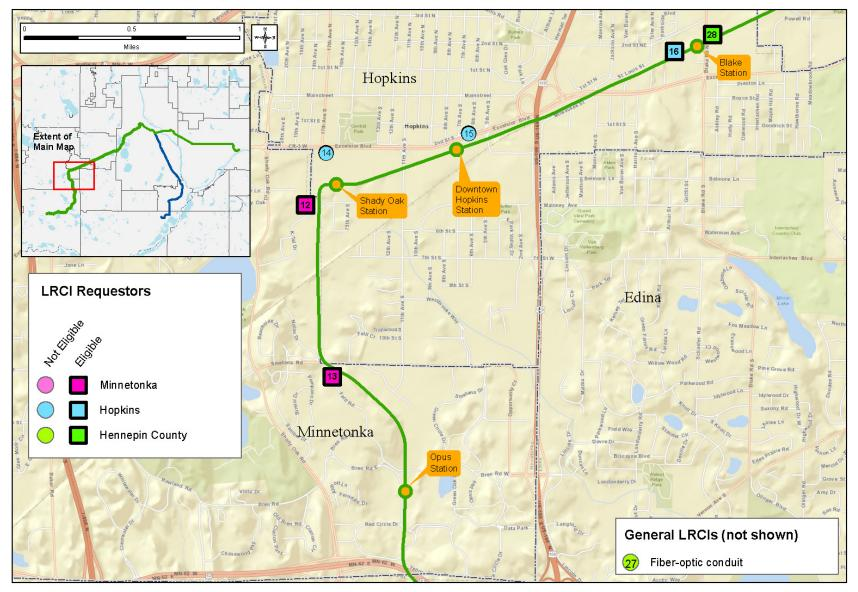




EDEN PRAIRIE | MINNETONKA | EDINA | HOPKINS | ST. LOUIS PARK | MINNEAPOLIS

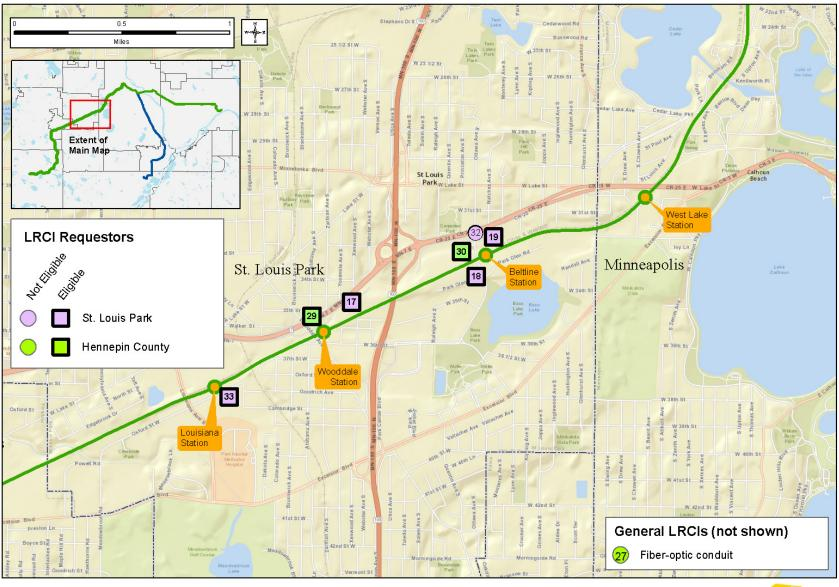
7

#### Southwest LRT Locally Requested Capital Investments (LRCIs): Minnetonka & Hopkins





#### Southwest LRT Locally Requested Capital Investments (LRCIs): St. Louis Park





#### Southwest LRT Locally Requested Capital Investments (LRCIs): Minneapolis



## Locally Requested Capital Investments Process: Non-FFGA Funding\*

| Event  | Timeline        |
|--|-----------------|
| Project partners request LRCIs   | Sept 2014       |
| SPO evaluates LRCI impacts on project schedule                           | Oct 2014        |
| Project partners identify funding  | Nov/Dec 2014    |
| Execute Master Funding Agreement   | Q4 2014/Q1 2015 |
| Execute Subordinate Funding Agreement for design and environmental costs | Q4 2014/Q1 2015 |
| Conduct Environmental Reviews  | Q1 2015         |
| Complete Design  | Q4 2015         |
| Execute Subordinate Funding Agreement for construction costs             | Q1/Q2 2016      |
| Construction   | 2016-2018       |

\*Non-FFGA Funding could include local funds, federal or state grant secured by others, or other funding source outside of the approved project budget.

## **Next Steps**

 Present LRCI eligibility list to SWLRT Corridor Management Committee



# **More Information**


Online:

www.SWLRT.org

Email: <u>SWLRT@metrotransit.org</u>

Twitter:

www.twitter.com/southwestlrt







### Status of Locally Requested Capital Investments

January 26, 2015

### Table 1: LRCI Status by Category

|  | Eden<br>Prairie | Minne-<br>tonka | Hopkins | St. Louis<br>Park | Mpls. | Hennepin<br>Co. |
|--|-----------------|-----------------|---------|-------------------|-------|-----------------|
| Roadway Improvements:  |                 |                 |         | ·                 |       | •               |
| Deemed eligible for<br>contingency                                 | 1               | 12              |         | 17–19             |       |                 |
| 100% non-FFGA local<br>funding                                     | 11              |                 |         |                   |       |                 |
| 100% non-FFGA local funding &<br>constructed outside SWLRT Project |                 |                 |         |                   |       |                 |
| Deemed not eligible for<br>contingency                             | -               | _               | _       |                   |       | _               |
| Streetscape/Landscape/Aesthetic Im                                 | provements      | :               |         |                   |       |                 |
| Deemed eligible for<br>contingency                                 |                 | 13              | 16      |                   |       |                 |
| 100% non-FFGA local<br>funding                                     |                 |                 |         |                   |       |                 |
| 100% non-FFGA local funding &<br>constructed outside SWLRT Project |                 |                 |         |                   | 25    |                 |
| Deemed not eligible for<br>contingency                             | 4–10            |                 |         | 32                |       |                 |
| Pedestrian/Bicycle Improvements:                                   |                 |                 |         |                   |       |                 |
| Deemed eligible for<br>contingency                                 | 2, 3            |                 |         | 33                |       | 26,<br>28–30    |
| 100% non-FFGA local<br>funding                                     |                 |                 |         |                   |       |                 |
| 100% non-FFGA local funding &<br>constructed outside SWLRT Project |                 |                 |         |                   | 20–24 |                 |
| Deemed not eligible for<br>contingency                             |                 |                 |         |                   |       |                 |
| Utility Improvements:  |                 |                 |         |                   |       |                 |
| Deemed eligible for<br>contingency                                 |                 |                 |         |                   |       |                 |
| 100% non-FFGA local<br>funding                                     |                 |                 |         |                   |       | 27, 31          |
| 100% non-FFGA local funding &<br>constructed outside SWLRT Project |                 |                 |         |                   |       |                 |
| Deemed not eligible for<br>contingency                             |                 |                 | 14-15   |                   |       |                 |



### Table 2: Summary of LRCI Status

|  | Eden<br>Prairie | Minne-<br>tonka | Hopkins | St. Louis<br>Park | Mpls. | Hennepin<br>Co. | Total |
|--|-----------------|-----------------|---------|-------------------|-------|-----------------|-------|
| Deemed eligible for<br>contingency                                 | 3               | 2               | 1       | 4                 |       | 4               | 14    |
| 100% non-FFGA local<br>funding                                     | 1               |                 |         |                   |       | 2               | 3     |
| 100% non-FFGA local funding &<br>constructed outside SWLRT Project |                 |                 |         |                   | 6     |                 | 6     |
| Deemed not eligible for<br>contingency                             | 7               |                 | 2       | 1                 |       |                 | 10    |
| Total  | 11              | 2               | 3       | 5                 | 6     | 6               | 33    |



| Requestor         | ID#        | Description  |   |   |   |                              |
|-------------------|------------|--|---|---|---|------------------------------|
| Locally Requested | Capital Ir | vestments: Eden Prairie and Hennepin County  | Improve<br>benefits<br>to<br>regional<br>system | Improve<br>connectivity to<br>the community<br>by increasing<br>ridership | Increase<br>safety and<br>security for<br>patrons | Reduce<br>operating<br>costs |
| Eden Prairie      | 1          | New north-south road from Town Center Station to Singletree Lane<br>NOTES: Requesting secondary access to the station.                                 |   | x   | x   |                              |
| Eden Prairie      | 2          | New trail from Golden Triangle Station south to connect to existing trail to Valley<br>View Road<br>NOTES: Provides access to approximately 1100 jobs. |   | x   | x   |                              |
| Eden Prairie      | 3          | New trail from Prairie Center Drive and the Highway 212 off-ramp to Southwest<br>Station<br>NOTES: Provides access to approximately 1900 jobs.         |   | x   | x   |                              |
| Eden Prairie      | 4          | Tapered tubular catenary poles throughout Eden Prairie<br>NOTES: Does not meet criteria.   |   |   |   |                              |
| Eden Prairie      | 5          | Decorative street lighting on Technology Drive and at Town Center Station <b>NOTES: Does not meet criteria.</b>  |   |   |   |                              |
| Eden Prairie      | 6          | Decorative fencing and bridge railing (upgrade over base design) throughout Eden<br>Prairie<br>NOTES: Does not meet criteria.                          |   |   |   |                              |
| Eden Prairie      | 7          | Planter boxes along Technology Drive and Eden Road<br>NOTES: Does not meet criteria.   |   |   |   |                              |
| Eden Prairie      | 8          | Enhanced aesthetics of LRT bridges over Prairie Center Drive, Shady Oak Road and Valley View Road<br>NOTES: Does not meet criteria.                    |   |   |   |                              |
| Eden Prairie      | 9          | Embedded LRT track on Eden Road from Glen Lane to the new north-south road <b>NOTES: Does not meet criteria.</b>                                       |   |   |   |                              |
| Eden Prairie      | 10         | Public plazas at Eden Prairie stations<br>NOTES: Does not meet criteria.   |   |   |   |                              |



| Requestor          | ID#        | Description  | Eligibility Criteria                            |   |   |                              |
|--------------------|------------|--|---|---|---|------------------------------|
| Continued from pro | evious pag | e - Locally Requested Capital Investments: Eden Prairie and Hennepin County  | Improve<br>benefits<br>to<br>regional<br>system | Improve<br>connectivity to<br>the community<br>by increasing<br>ridership | Increase<br>safety and<br>security for<br>patrons | Reduce<br>operating<br>costs |
| Eden Prairie       | 11         | Extension of Technology Drive improvements approximately 150 feet beyond road modifications required for Project <b>NOTES: This will be 100% funded by the City.</b>   |   |   |   |                              |
| Hennepin Co.       | 26         | New trail between LRT track and CSAH 61 from Technology Drive to Valley View<br>Road<br>NOTES: Completion of current trail would provide patrons with a safer route as<br>they would not need to cross so many lanes of traffic. |   |   | х   |                              |
| Hennepin Co.       | 27         | Conduit for fiber-optic line installed along the length of the corridor <b>NOTES: This will be 100% funded by the County.</b>  |   |   |   |                              |



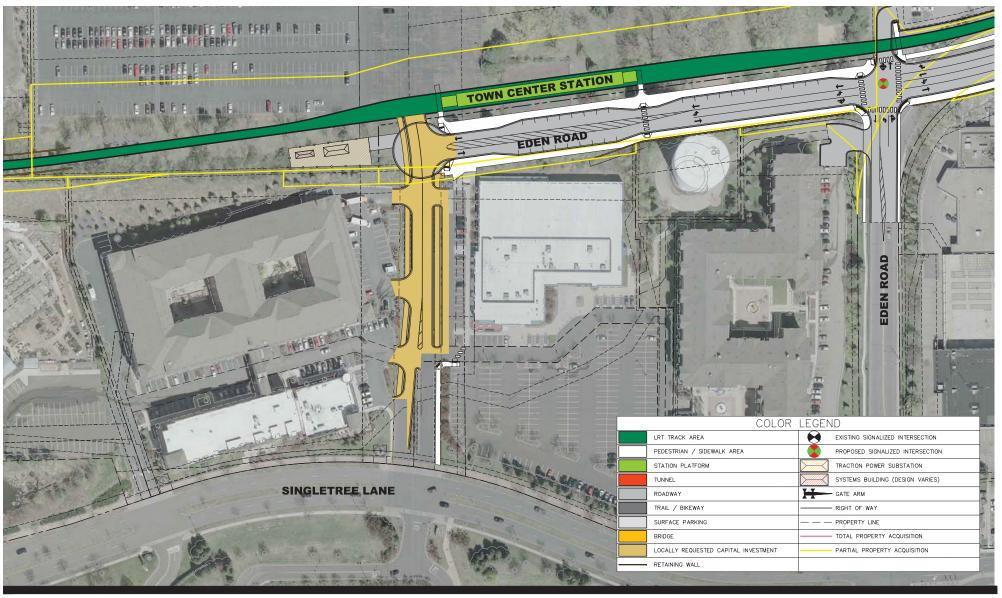
| Locally Requested Capital Investments: Minnetonka, Hopkins and Hennepin County |    |  |  | Improve<br>connectivity to<br>the community<br>by increasing<br>ridership | Increase<br>safety and<br>security for<br>patrons | Reduce<br>operating<br>costs |
|--|----|--|--|---|---|------------------------------|
| Minnetonka   | 12 | Extension of 17 <sup>th</sup> Avenue from Shady Oak Station south to K-Tel Drive (includes necessary utility connections)<br>NOTES: Provides secondary access to station.  |  | х   |   |                              |
| Minnetonka   | 13 | Accommodation of potential future infill station at Smetana Road (includes platform foundation and direct fixation track)<br>NOTES: Increase of average weekday ridership of approximately 100. (Correction from number provided during the Jan 15 meeting.) |  | х   |   |                              |
| Hopkins  | 14 | New water and sanitary sewer under portion of 17 <sup>th</sup> Avenue included in the Project base <b>NOTES: Does not meet criteria.</b>   |  |   |   |                              |
| Hopkins  | 15 | Bury power lines along the trail between 8 <sup>th</sup> and 5 <sup>th</sup> Avenues<br>NOTES: Does not meet criteria.   |  |   |   |                              |
| Hopkins  | 16 | New pedestrian lighting along the trail alignment from Jackson Avenue to Blake<br>Road<br>NOTES: Provides access to approximately 3000 jobs.   |  | x   | х   |                              |
| Hennepin Co.   | 27 | Conduit for fiber-optic line installed along the length of the corridor.<br>NOTES: This will be 100% funded by the County.   |  |   |   |                              |
| Hennepin Co.   | 28 | Grade separated trail crossing at Blake Road<br>NOTES: Provides additional access to the station.  |  |   | x   |                              |



| Locally Requested | Capital In | vestments: St. Louis Park and Hennepin County  | Improve<br>benefits<br>to<br>regional<br>system | Improve<br>connectivity to<br>the community<br>by increasing<br>ridership | Increase<br>safety and<br>security for<br>patrons | Reduce<br>operating<br>costs |
|-------------------|------------|--|---|---|---|------------------------------|
| St. Louis Park    | 17         | Xenwood Avenue underpass near Wooddale Station<br>NOTES: Additional access promotes increased ridership                          |   | х   |   |                              |
| St. Louis Park    | 18         | Beltline Boulevard underpass at rail and trail crossings near Beltline Station NOTES: Provides additional access to the station. |   |   | х   |                              |
| St. Louis Park    | 19         | Circulation and access improvements at Beltline Station<br>NOTES: Provides additional access to the station.                     |   |   | х   |                              |
| St. Louis Park    | 32         | Capacity and access improvements at Beltline Blvd/CSAH 25 intersection NOTES: Does not meet criteria.                            |   |   |   |                              |
| St. Louis Park    | 33         | New trail from Louisiana Station to Brunswick Ave. S<br>NOTES: Provides additional access to the station.                        |   | X   |   |                              |
| Hennepin County   | 27         | Conduit for fiber-optic line installed along the length of the corridor <b>NOTES: This will be 100% funded by the County.</b>    |   |   |   |                              |
| Hennepin County   | 29         | Grade separated trail crossing at Wooddale Avenue<br>NOTES: Provides additional access to the station.                           |   |   | x   |                              |
| Hennepin County   | 30         | Grade separated trail crossing at Beltline Boulevard<br>NOTES: Provides additional access to the station.                        |   |   | х   |                              |



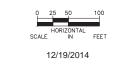
| Locally Requested Capital Investments: Minneapolis and Hennepin County |    |  |  | Improve<br>connectivity to<br>the community<br>by increasing<br>ridership | Increase<br>safety and<br>security for<br>patrons | Reduce<br>operating<br>costs |
|--|----|--|--|---|---|------------------------------|
| Minneapolis  | 20 | Improvements based on outcomes and recommendations from the West Lake<br>Station area-wide multi-modal traffic study<br>NOTES: City will fund and construct this item outside of the SWLRT Project.  |  |   |   |                              |
| Minneapolis  | 21 | Enhanced bike facilities at all stations including additional bike parking, pumping stations, and all-weather storage facilities <b>NOTES: City will fund and construct this item outside of the SWLRT Project.</b>  |  |   |   |                              |
| Minneapolis  | 22 | On-street bike improvements connecting 21st St station to Hennepin Ave via Penn<br>Ave., including lane striping, shared lane or bike boulevard markings, route signage<br>and wayfinding<br>NOTES: City will fund and construct this item outside of the SWLRT Project. |  |   |   |                              |
| Minneapolis  | 23 | Relocate Cedar Lake Trail west of Van White Station to be parallel to and adjacent with minimum clear distance of the LRT alignment <b>NOTES: City will fund and construct this item outside of the SWLRT Project.</b>   |  |   |   |                              |
| Minneapolis  | 24 | Extend off-street bike improvements along Dunwoody Blvd from Linden Ave to<br>Hennepin Ave., including lighting under I-94 Bridge at Hennepin and Lyndale<br>Avenues<br>NOTES: City will fund and construct this item outside of the SWLRT Project.                      |  |   |   |                              |
| Minneapolis  | 25 | Improve Cedar Lake Trail underpass lighting at the I-394, I-94, and Royalston/12th<br>St. bridges<br>NOTES: City will fund and construct this item outside of the SWLRT Project.   |  |   |   |                              |
| Hennepin Co.   | 27 | Conduit for fiber-optic line installed along the length of the corridor <b>NOTES: This will be 100% funded by the County.</b>  |  |   |   |                              |
| Hennepin Co.   | 31 | Steam line to connect Hennepin Energy Recovery Center (HERC) to the Farmers<br>Market area of the North Loop neighborhood<br>NOTES: This will be 100% funded by the County.  |  |   |   |                              |





TS\PLAN SHEET

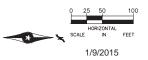
### LOCALLY REQUESTED CAPITAL INVESTMENT LRCI #1 EDEN PRAIRIE - NORTH SOUTH ROAD FROM TOWN CENTER STATION TO SINGLETREE LANE

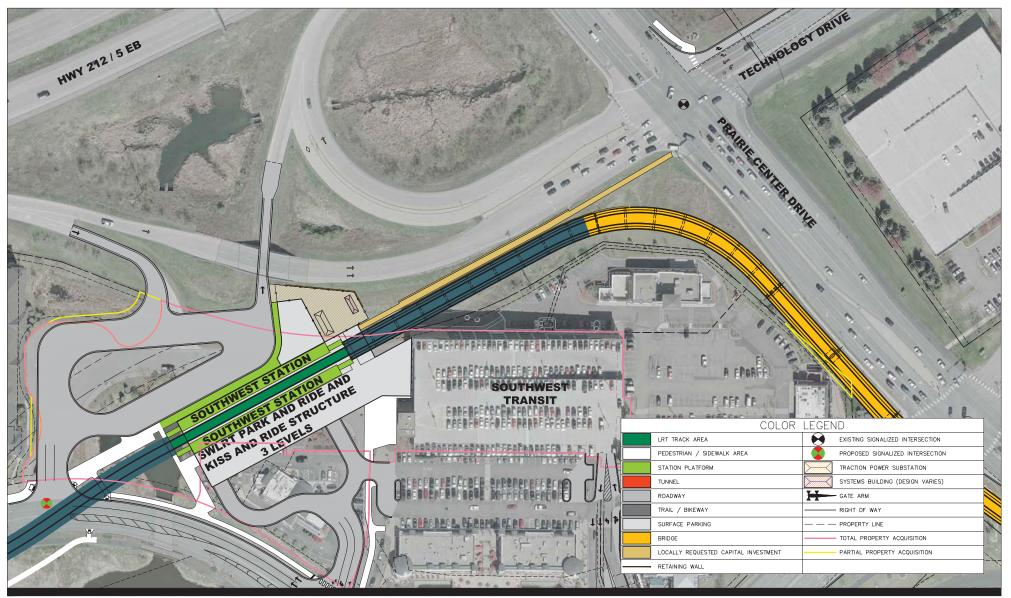






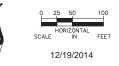
### LOCALLY REQUESTED CAPITAL INVESTMENT LRCI #2 TRAIL FROM GOLDEN TRIANGLE TO EXISTING CITY TRAIL

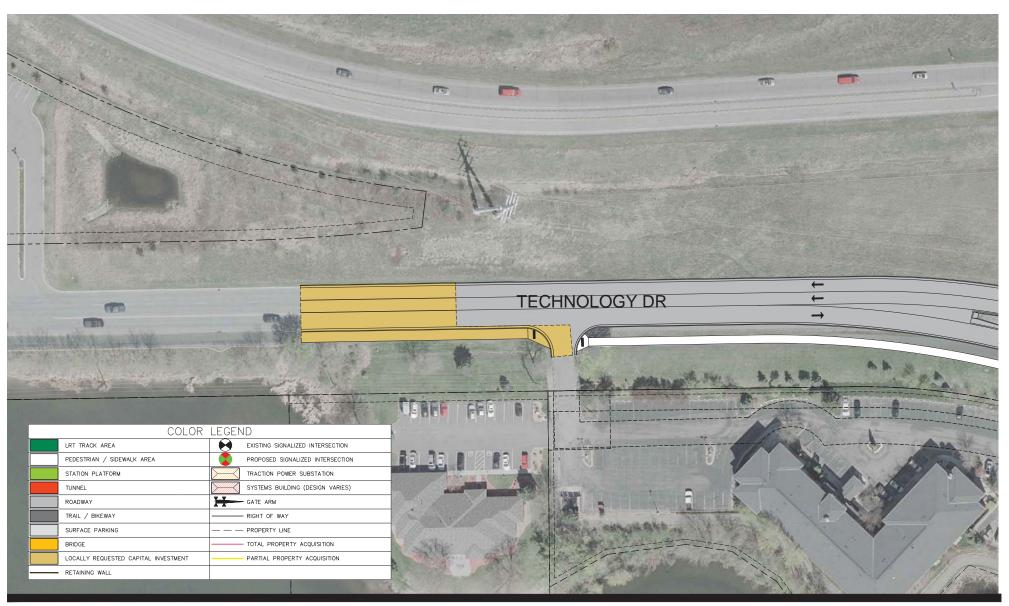






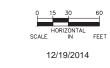
LOCALLY REQUESTED CAPITAL INVESTMENT LRCI #3 EDEN PRAIRIE - TRAIL FROM PRAIRIE CENTER DRIVE AND HIGHWAY 212 OFF RAMP TO THE SOUTHWEST STATION

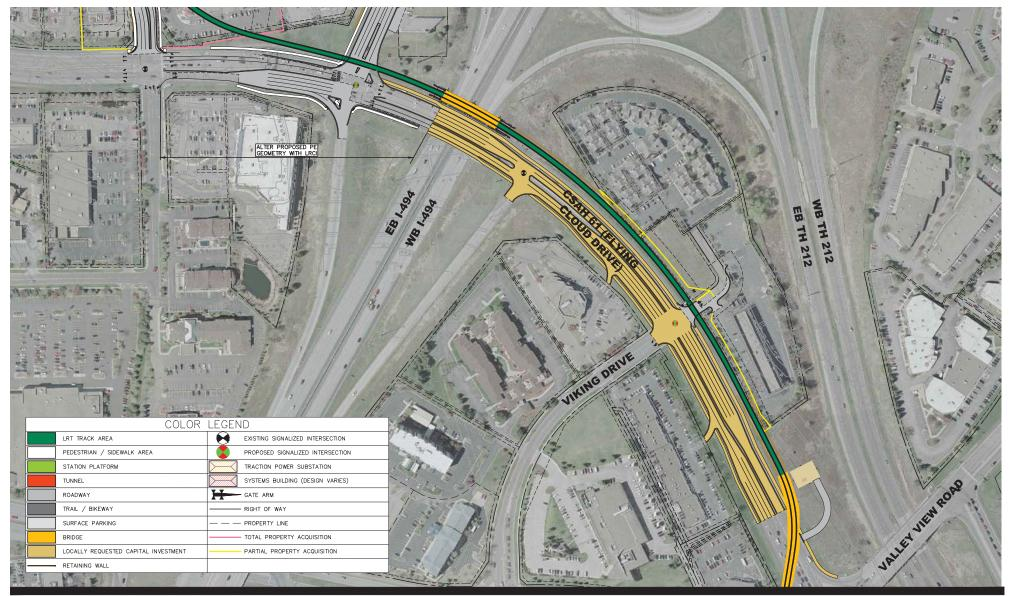






LOCALLY REQUESTED CAPITAL INVESTMENT LRCI #11 EDEN PRAIRIE - TECHNOLOGY DR. EXTENSION (150 FEET)







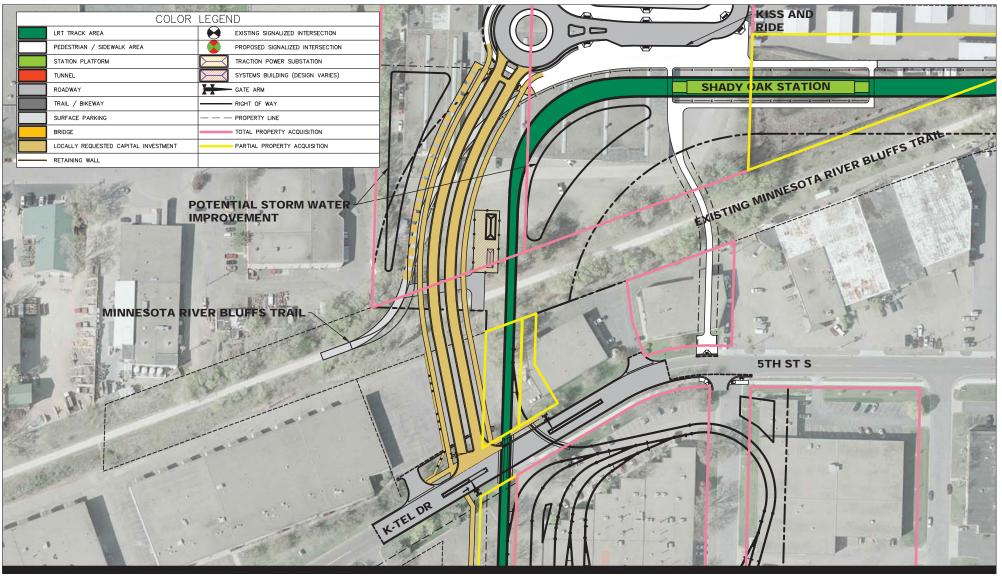
iwg By: TBo

AN

jects \7984 \

### LOCALLY REQUESTED CAPITAL INVESTMENT LRCI #26 NEW TRAIL BETWEEN LRT TRACK AND CSAH 61 FROM TECHNOLOGY DRIVE TO VALLEY VIEW ROAD







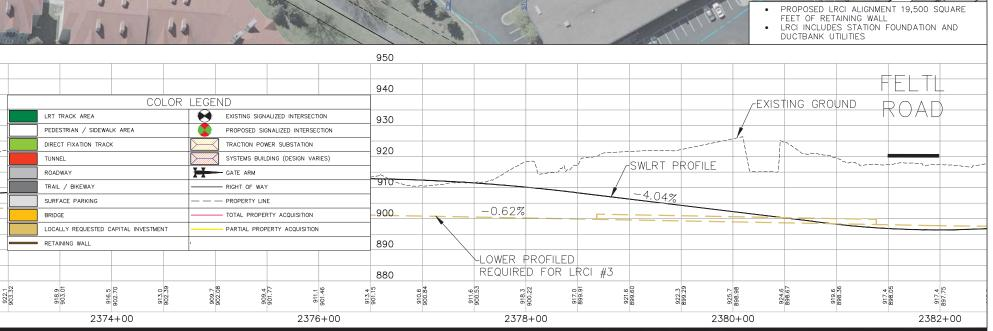
LOCALLY REQUESTED CAPITAL INVESTMENT LRCI #12 MINNETONKA - EXTENSION OF 17TH AVE. FROM SHADY OAK STATION SOUTH TO K-TEL DRIVE

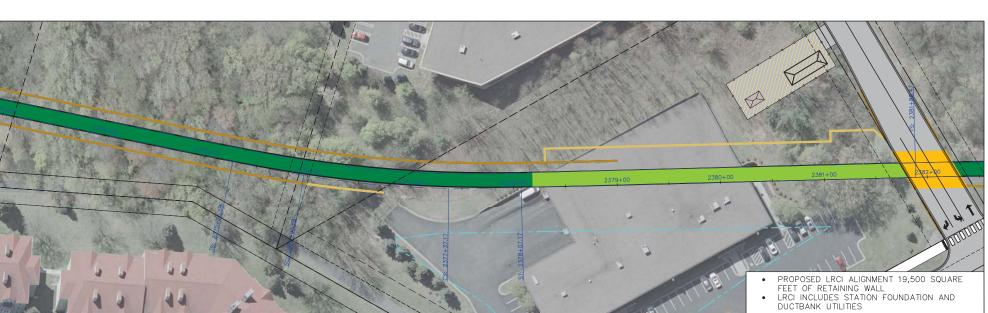


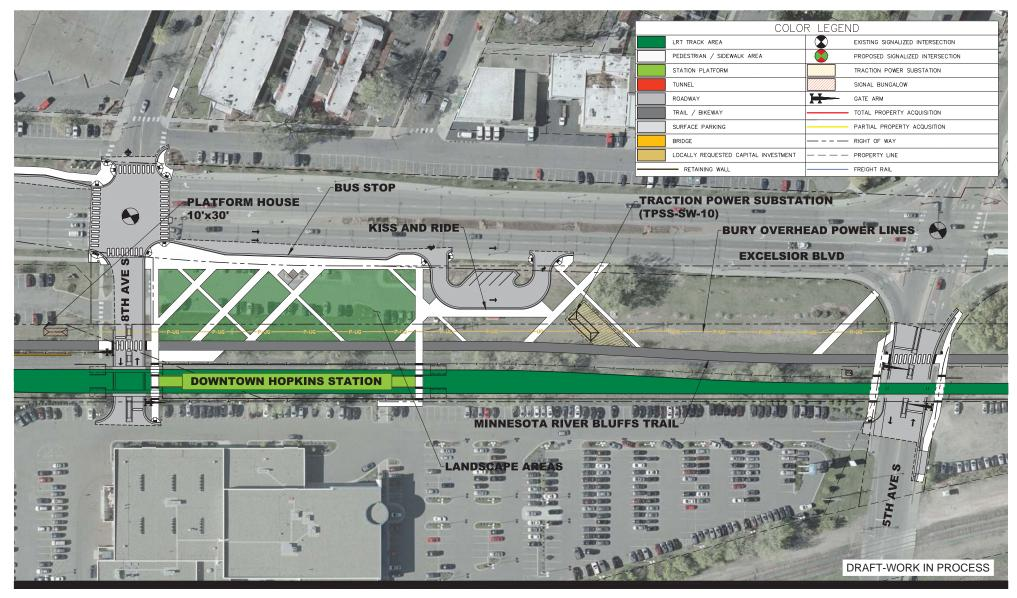


#### LOCALLY REQUESTED CAPITAL INVESTMENT LRIGI##3 MINNETONKA - ACCOMODATION OF POTENTIAL FUTURE INFILL STATION AT SMETANA ROAD





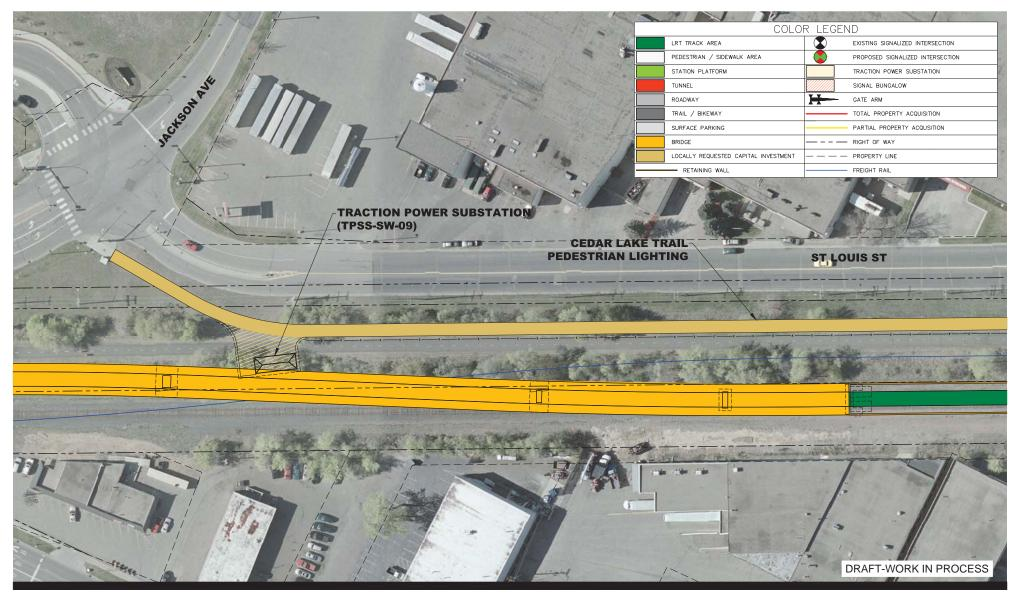






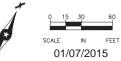
LOCALLY REQUESTED CAPITAL INVESTMENT LRCI #15 HOPKINS - BURY POWER LINES 8TH AVE TO 5TH AVE







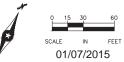
LOCALLY REQUESTED CAPITAL INVESTMENT LRCI #16 HOPKINS - CEDAR LAKE TRAIL PEDESTRIAN LIGHTING

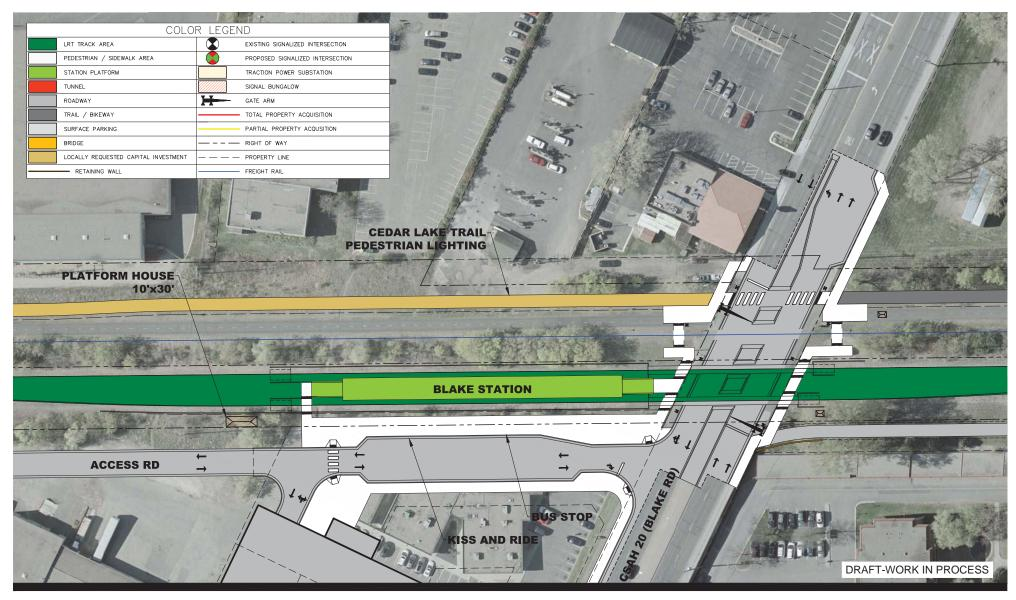






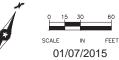
LOCALLY REQUESTED CAPITAL INVESTMENT LRCI #16 HOPKINS - CEDAR LAKE TRAIL PEDESTRIAN LIGHTING

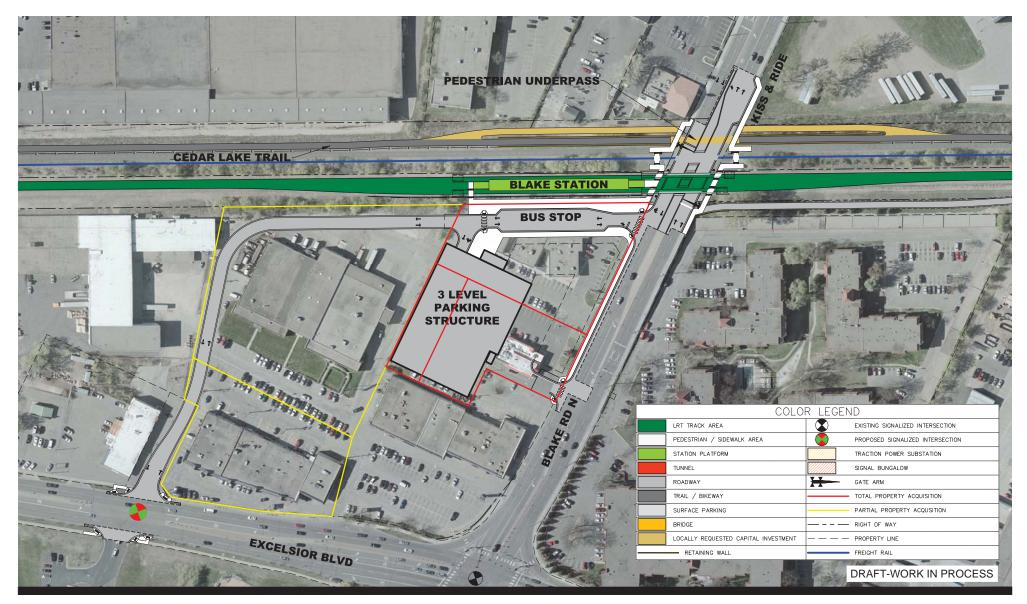






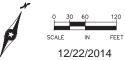
LOCALLY REQUESTED CAPITAL INVESTMENT LRCI #16 HOPKINS - CEDAR LAKE TRAIL PEDESTRIAN LIGHTING







LOCALLY REQUESTED CAPITAL INVESTMENT LRCI #28 - GRADE SEPARATED TRAIL CROSSING AT BLAKE ROAD

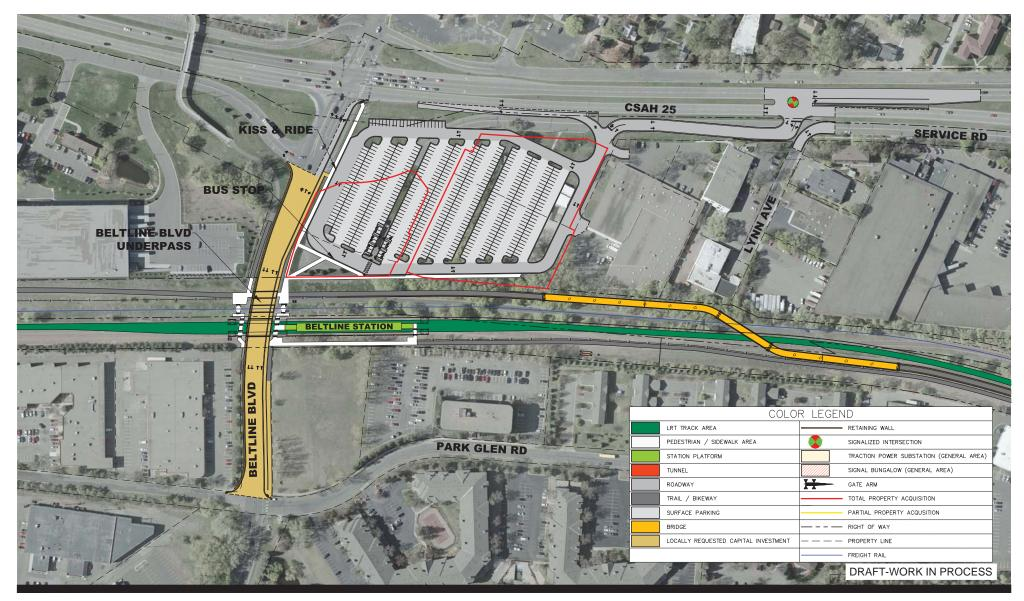






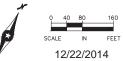
LOCALLY REQUESTED CAPITAL INVESTMENT LRCI #17 ST. LOUIS PARK - XENWOOD AVENUE UNDERPASS

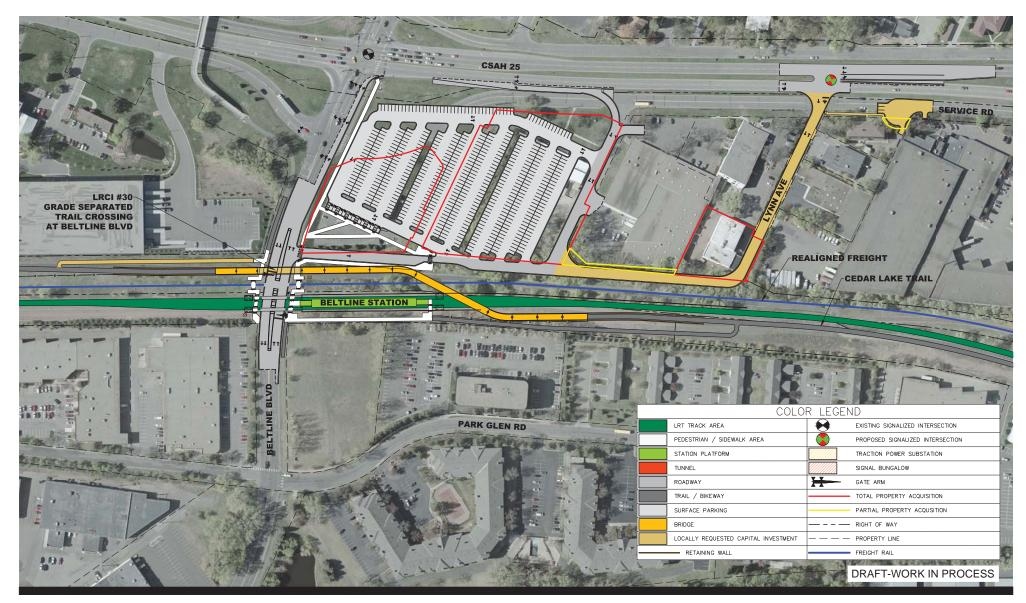






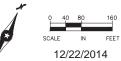
LOCALLY REQUESTED CAPITAL INVESTMENT LRCI #18 ST. LOUIS PARK - BELTLINE BLVD UNDERPASS

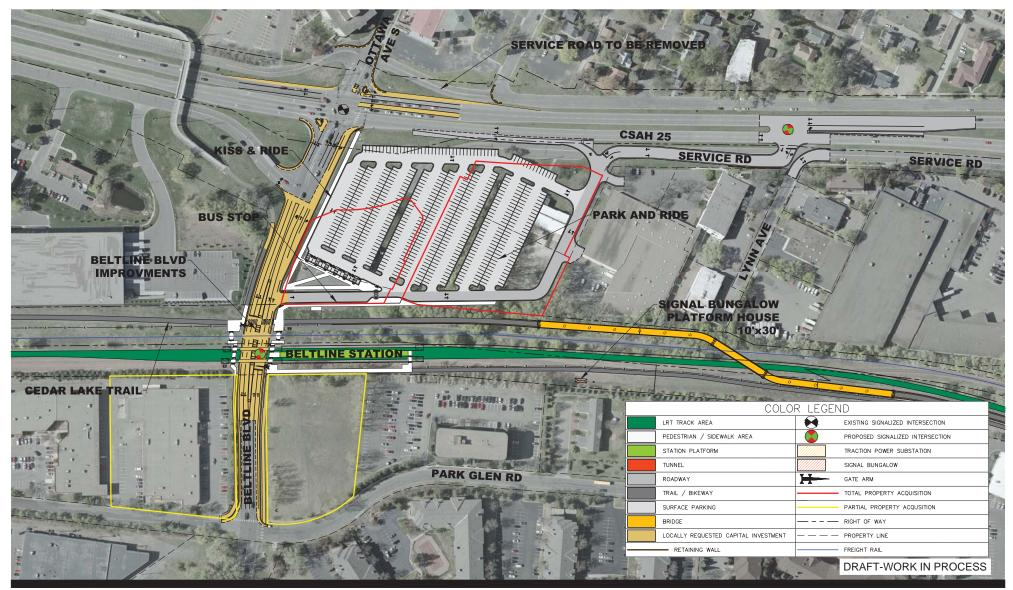






LOCALLY REQUESTED CAPITAL INVESTMENT LRCI #19 ST. LOUIS PARK - LYNN AVENUE EXTENSION

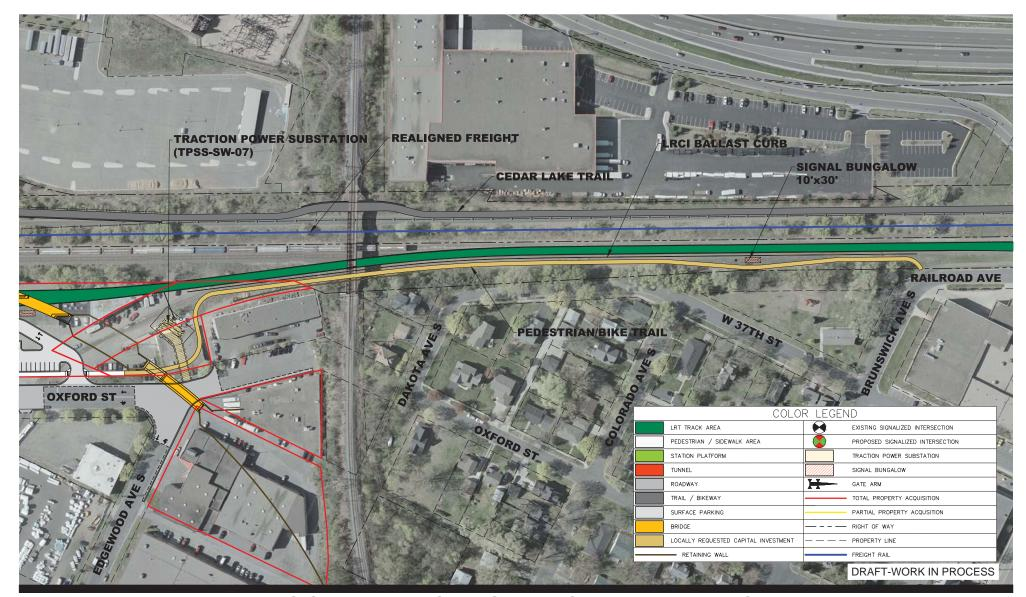






LOCALLY REQUESTED CAPITAL INVESTMENT LRCI #32 ST. LOUIS PARK - BELTLINE BLVD/CSAH 25 INTERSECTION CAPACITY AND ACCESS IMPROVEMENTS

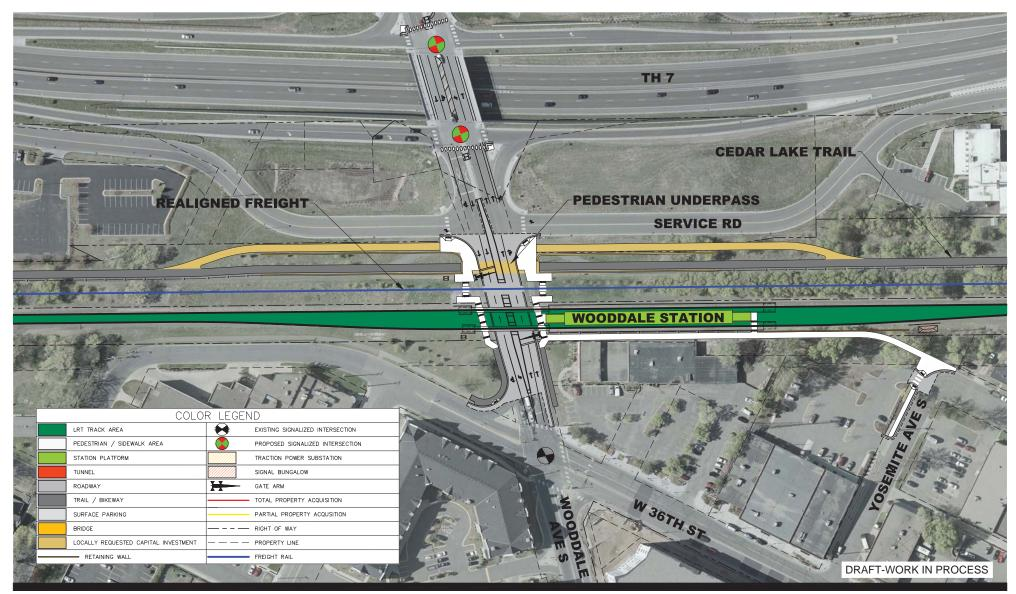






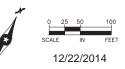
LOCALLY REQUESTED CAPITAL INVESTMENT LRCI #33 - ST. LOUIS PARK - NEW TRAIL CONNECTION LOUISIANA STATION TO BRUNSWICK AVE

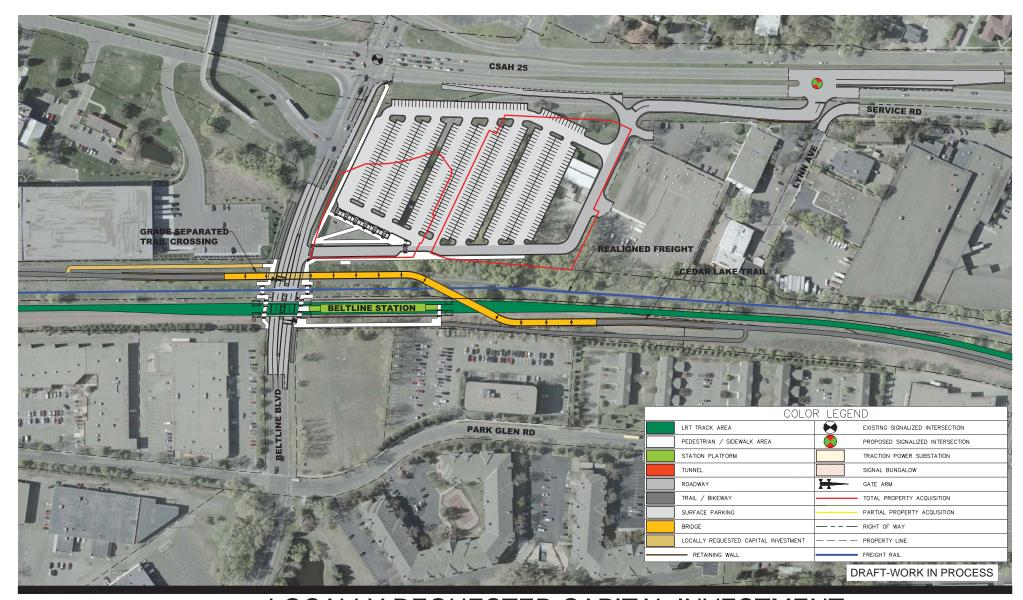






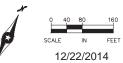
LOCALLY REQUESTED CAPITAL INVESTMENT LRCI #29 - GRADE SEPARATED TRAIL CROSSING AT WOODDALE AVENUE

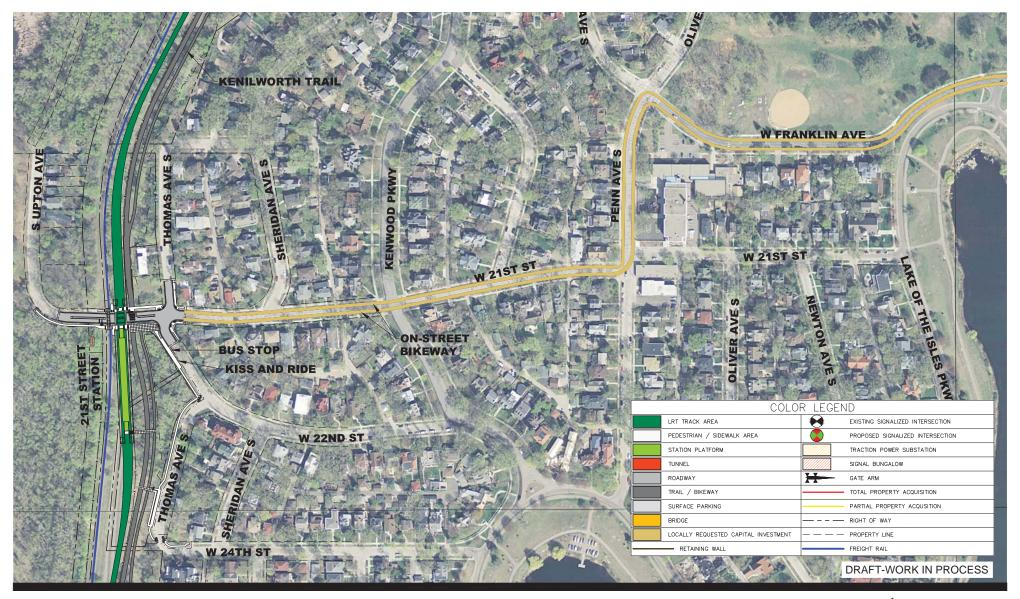






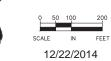
LOCALLY REQUESTED CAPITAL INVESTMENT LRCI #30 - GRADE SEPARATED TRAIL CROSSING AT BELTLINE BLVD

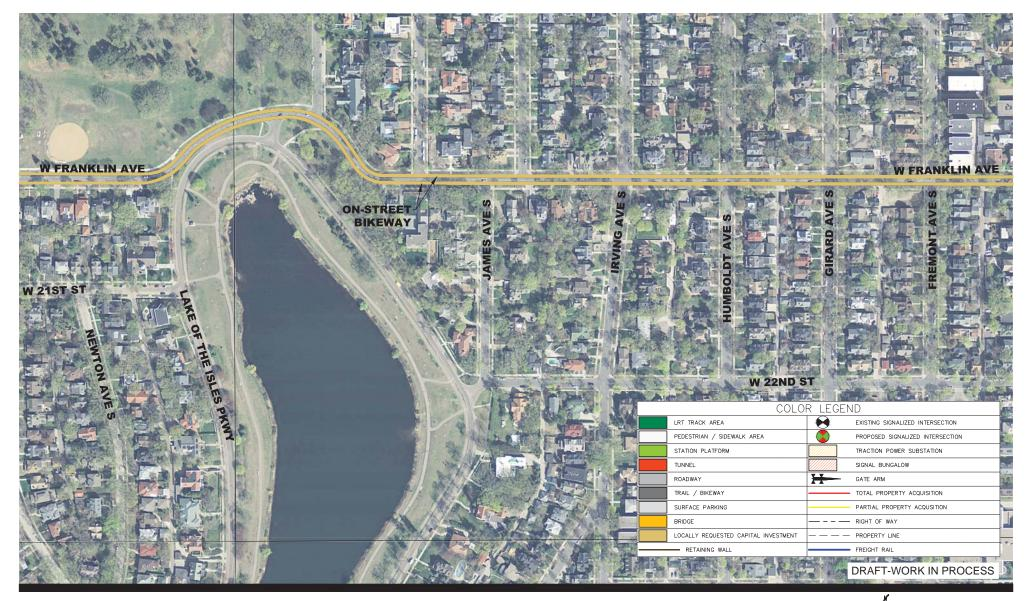






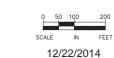
LOCALLY REQUESTED CAPITAL INVESTMENT LRCI #22 MINNEAPOLIS - BIKE FACILITIES CONNECTION







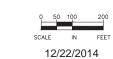
LOCALLY REQUESTED CAPITAL INVESTMENT LRCI #22 MINNEAPOLIS - BIKE FACILITIES CONNECTION

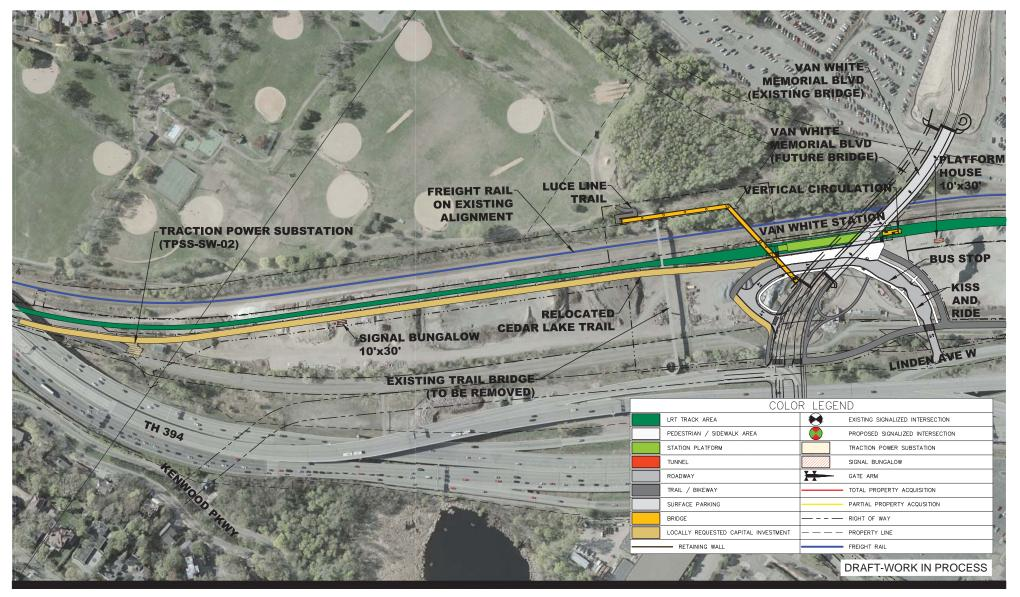






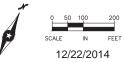
LOCALLY REQUESTED CAPITAL INVESTMENT LRCI #22 MINNEAPOLIS - BIKE FACILITIES CONNECTION








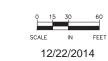
LOCALLY REQUESTED CAPITAL INVESTMENT LRCI #23 MINNEAPOLIS - CEDAR LAKE TRAIL RE-ROUTE

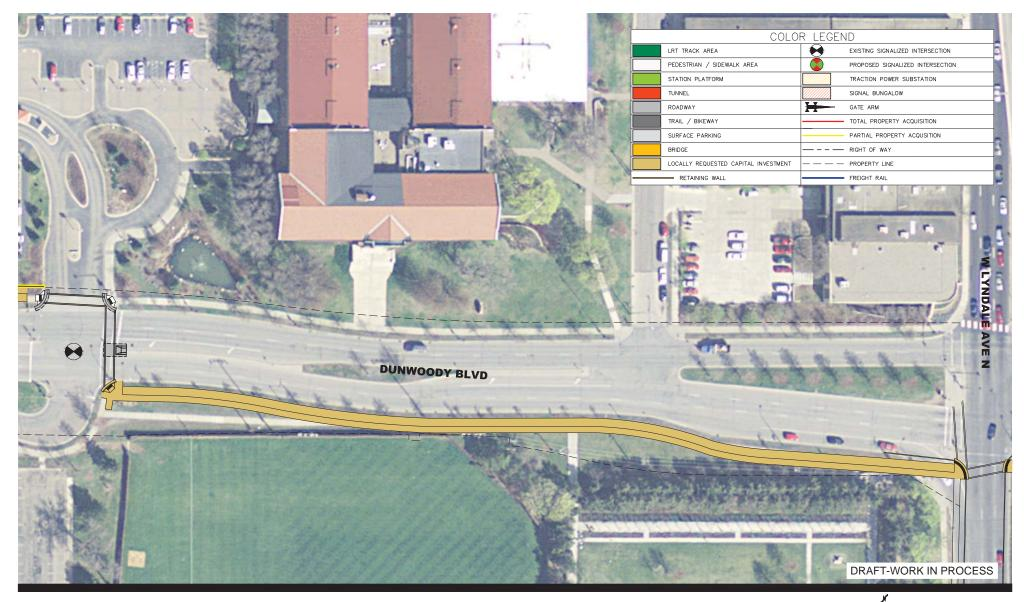






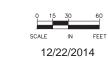
LOCALLY REQUESTED CAPITAL INVESTMENT LRCI #24 MINNEAPOLIS - DUNWOODY TRAIL EXTENSION AND LIGHTING

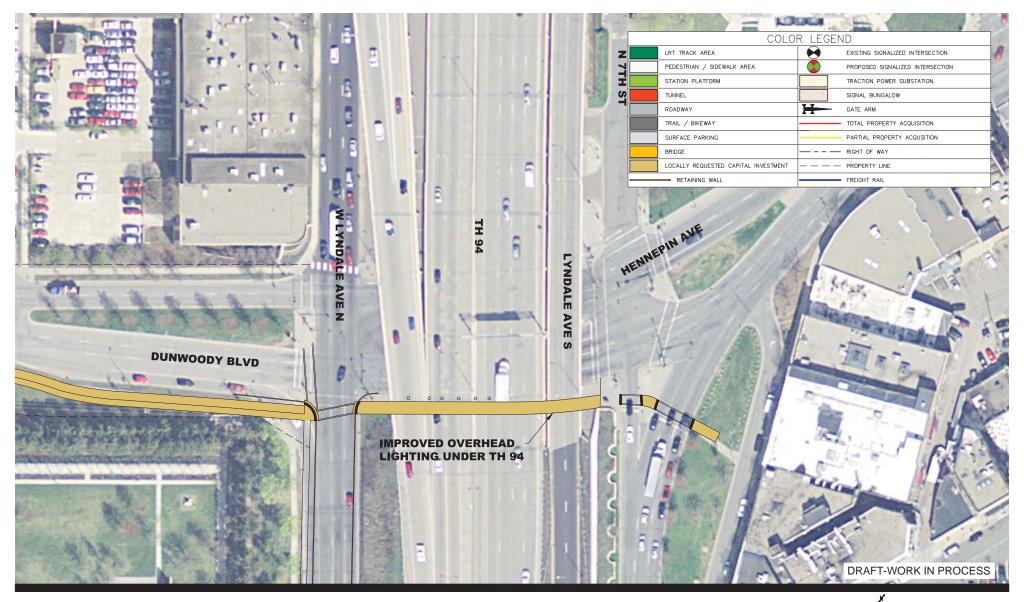






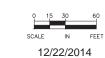
LOCALLY REQUESTED CAPITAL INVESTMENT LRCI #24 MINNEAPOLIS - DUNWOODY TRAIL EXTENSION AND LIGHTING

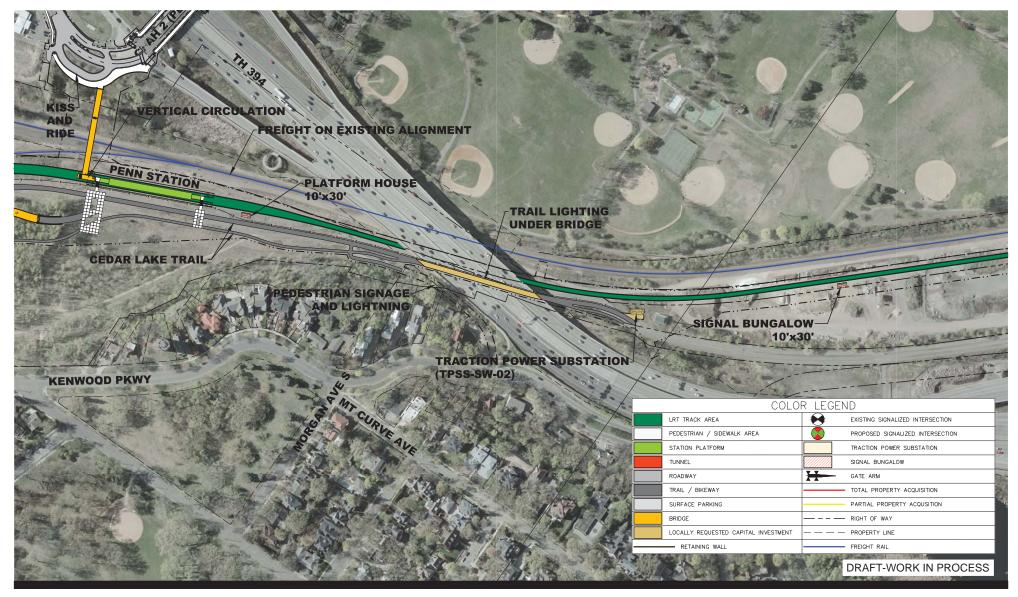






LOCALLY REQUESTED CAPITAL INVESTMENT LRCI #24 MINNEAPOLIS - DUNWOODY TRAIL EXTENSION AND LIGHTING

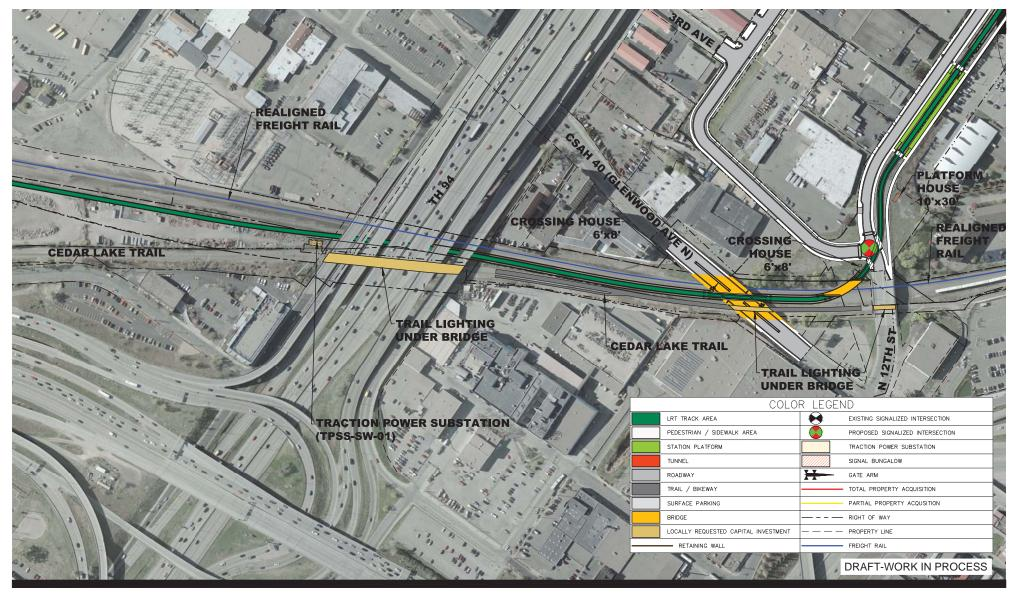






LOCALLY REQUESTED CAPITAL INVESTMENT LRCI #25 MINNEAPOLIS - CEDAR LAKE TRAIL UNDERPASS LIGHTING

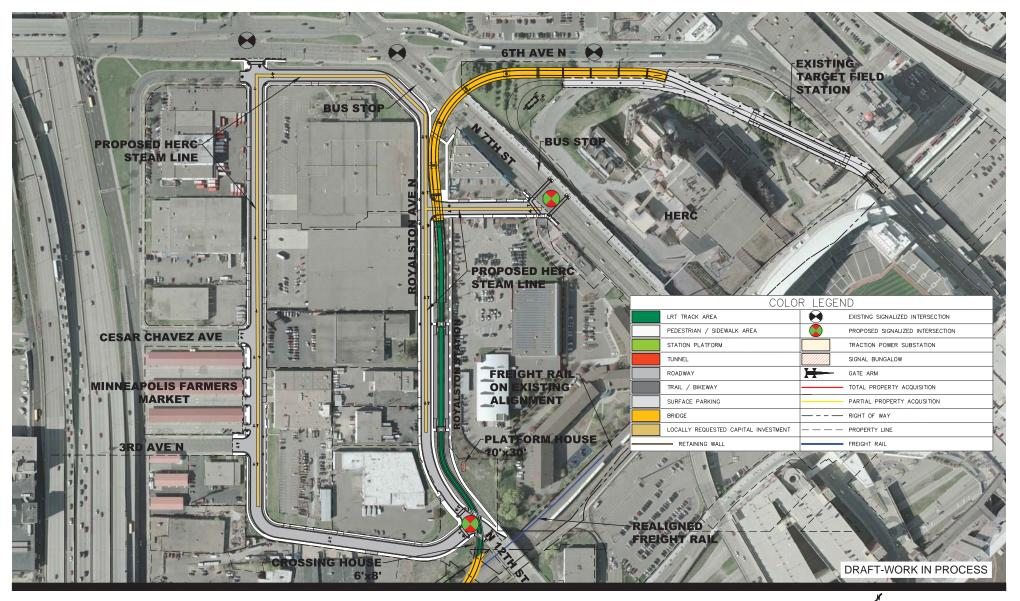






LOCALLY REQUESTED CAPITAL INVESTMENT LRCI #25 MINNEAPOLIS - CEDAR LAKE TRAIL UNDERPASS LIGHTING







LOCALLY REQUESTED CAPITAL INVESTMENT LRCI #31 MINNEAPOLIS - HERC STEAM LINE

