



Program Update to Community Development Committee

Presented by Angela Torres January 16, 2017



Implementation in 2016

Webinars

Workshops

Tutorials

Expert Articles


Conference







Webinars









Workshops









Online **Tutorials**



Planit: Travel Demand Forecasting Tutorial 23 views . 2 weeks ago



Plantt: Reporting Water Use by Major Categories Tutorial

25 views • 1 month ago



Planit: Submitting Your Updates and Amendment Online Tutorial 17 views • 1 month ago



Planit: Working with the Local Water Supply Plan Template 22 views · 2 weeks ago



Planit: Housing Needs, Goals, and Scores Tutorial

29 views • 1 month ago



△ 5:41

Planit: Introduction to the Local Planning Handbook Tutorial



Planit: TAZ Allocation Tutorial 14 views + 2 weeks ago



Planit: Visualizing Density Tutorial

39 views . 1 month ago



Planit: Navigating Your Community Page Tutorial

37 views * 2 months ago



Planit: Mapping Resources and **Data Finding Tutorial**

37 views • 1 month ago



Planit: Your New Mapping Resource Tutorial

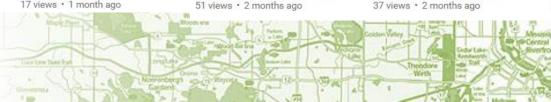
34 views • 1 month ago



Planit: Local Planning Highlights Tutorial

48 views * 2 months ago







Expert Articles









Conference









Conference at a Glance

Welcome by Chair Adam Duininck								
Integration as Planning Practice (Plenary 1)								
Holistic Planning Approaches - Table Discussions (Plenary 2)								
Collaborative Planning through Multi-Jurisdictional Partnerships	Walkability/Active Living: MN Walks	Sustainable Water Supply Management						
Keynote Speaker, Julie Campoli: It Is Solved by Walking								
Integrating Sustainability and Resilience Planning in the City Comp Plan	Partnerships in Planning for Parks and Trails	Value-Added Enhancements to Protect and Restore Water Resources						
Make Brownfields Green Again: Promoting Brownfield Redevelopment in Comp Plans	A Planner's Perspective on Transit	Comp Plans and the Food System: An Equity and Resilience Lens						
Strategic Housing Plan	Adapting the Urban Forest to Climate Change	Travel Demand Management (TDM)						







Attendance

City/Township: 97

• County: 24

• Private: 29

State/Regional: 17

• Non-profit: 13

• Total: 230*

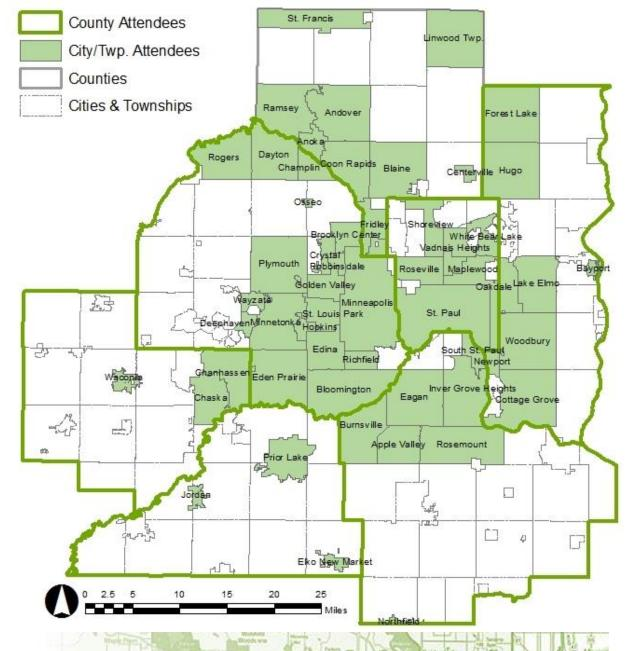


*Including Metropolitan Council staff













Evaluations

Services	Very Satisfied	Somewhat Satisfied	Neutral	Somewhat Dissatisfied	Very Dissatisfied
Registration Process	92%	8%			
Venue and Accessibility	53%	32%	8%	8%	
Food and Beverage	78%	19%			

Sessions	Strongly Agree	Agree	No Opinion	Disagree	Strongly Disagree
I can put what I learned to immediate use.	41%	49%	11%		
Overall, session content met my expectations.	37%	47%	13%	3%	
Overall, the session formats met my expectations.	38%	51%	11%		
The keynote session was relevant and useful.	67%	28%	3%	3%	
Overall, the speakers were knowledgeable.	62%	38%			
Overall, the conference met my expectations.	51%	43%		3%	





Evaluations

What was the most valuable aspect of the conference?

Networking + Learning about community engagement & equity.

Direct connections to resources, links, guides, etc. that I can review and reference in my work.

Support and collaboration from the Met Council and other government entities with similar issues and challenges.

Hearing from other municipalities, hearing about how to infuse plans with some of the broader concepts around sustainability and health and equity.

What could have been improved?

Add some case studies of problem/challenge + how they were solved, in 2nd ring suburbs.

Application- take away from sessions could have been stronger. It is hard, but important.

Short, more concise presentations that provide actionable and tangible resources rather than just education.







CM Credits



The American Planning Association's Professional Institute

American Institute of Certified Planners

Making Great Communities Happen

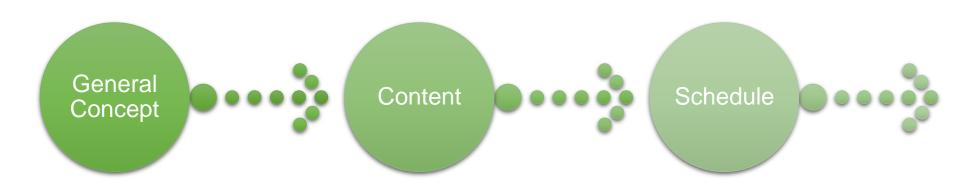








2017 Program Planning









Events

Workshops

- Community Engagement
- GARE Speaker Series
- TOD
- Housing
- Redevelopment
- Climate Vulnerability Assessment
- Neighborhood Transition Analysis
- Water Management
- Resilience Planning
- Planning for Solar

Webinars

- Regional Industrial Lands Inventory
- School Districts
- Population Estimates
- Economic
 Development
 Strategic Planning
- Fair Housing RFP
- Implementation

Podcasts

- Bike/Ped Counts
- Small Area Plans
- Arts in Planning
- Engaging Youth
- MIDS
- Site Cleanup
- Planning for a Diversifying Population
- Equity Advisory Committee
- Diversifying your Community's Housing Stock
- Historic Preservation







Online Resources

Tutorials

- Mapping RBTN data
- WW Flow Projections
- Cluster Profiles
- Mixed Use Categories
- Housing Density
- Principal Arterials
- Job Site Identification
- Natural Resources
- Adjacent Plan Review
- Council Plan Review

Expert Articles

- Creative Placemaking
- Making Ethical Policy Decisions
- Implementation
- Pollinators
- Urban Tree Canopy
- Precautionary Principle
- Historic Preservation
- Creating Desirable Spaces
- Energy Planning at the Community Scale
- Planning for the Aging Population

Resource Library

- Solar Energy Guidelines
- Flexible Development for Rural Communities
- WW Resources
- Regional Truck Hwy Corridors
- Critical Area
- Regional Bike Barriers
- Equity Lens Tools
- CIPs







Equity











Upcoming Events

Workshop: Transit Oriented Development in your Comprehensive Plan

Thursday, January 26, 2017

8:30 - 10:30 AM

Rehearsal Hall, Bloomington Civic Plaza, Bloomington

Workshop: Interactive Community Engagement with James Rojas

Thursday, February 16, 2017

9:30 - 11:30 AM

Great Room, Silverwood Regional Park, New Brighton

Webinar: Regional Industrial Lands Inventory

Thursday, February 23, 2017

12:00 - 1:00 PM





Questions?

Angela R. Torres, AICP (651) 602-1566 angela.torres@metc.state.mn.us

Raya Esmaeili (651) 602-1616 raya.esmaeili@metc.state.mn.us

