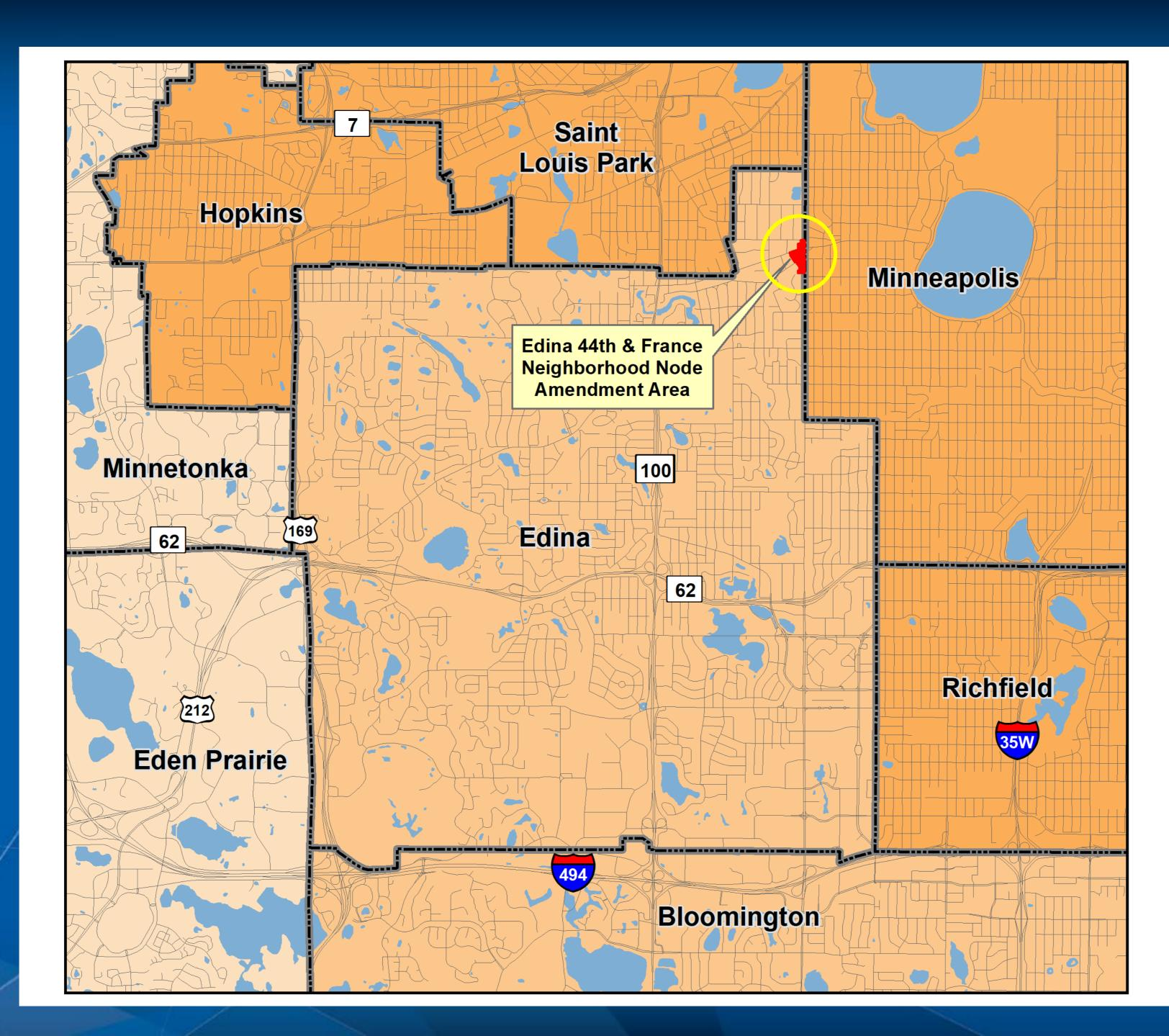
City of Edina – District 5 44th & France Neighborhood Node Small Area Plan **Comprehensive Plan Amendment**

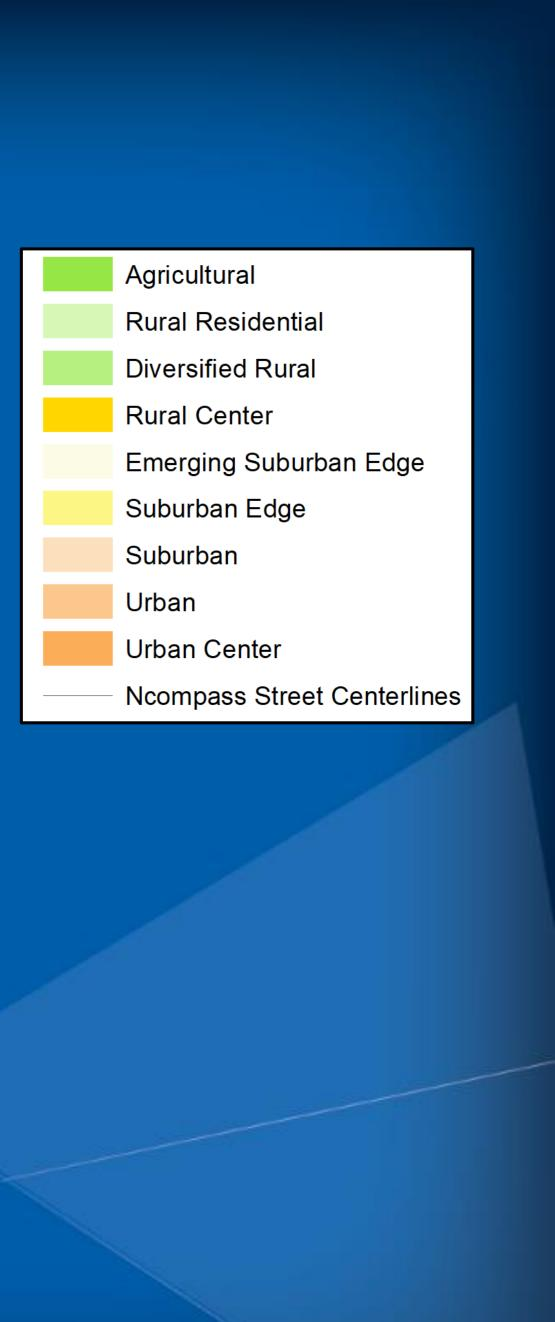
December 3, 2018

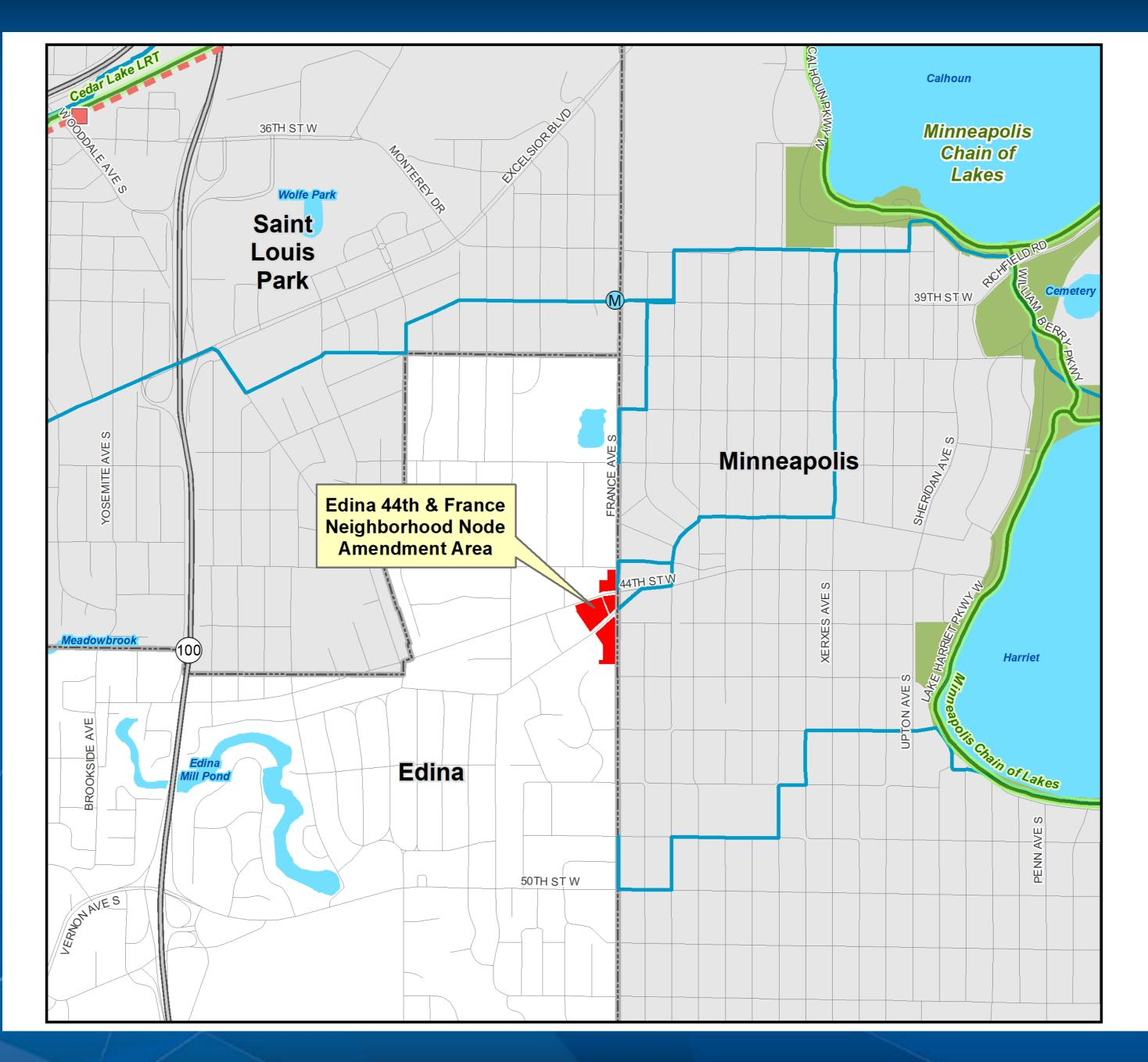
Community Development Committee









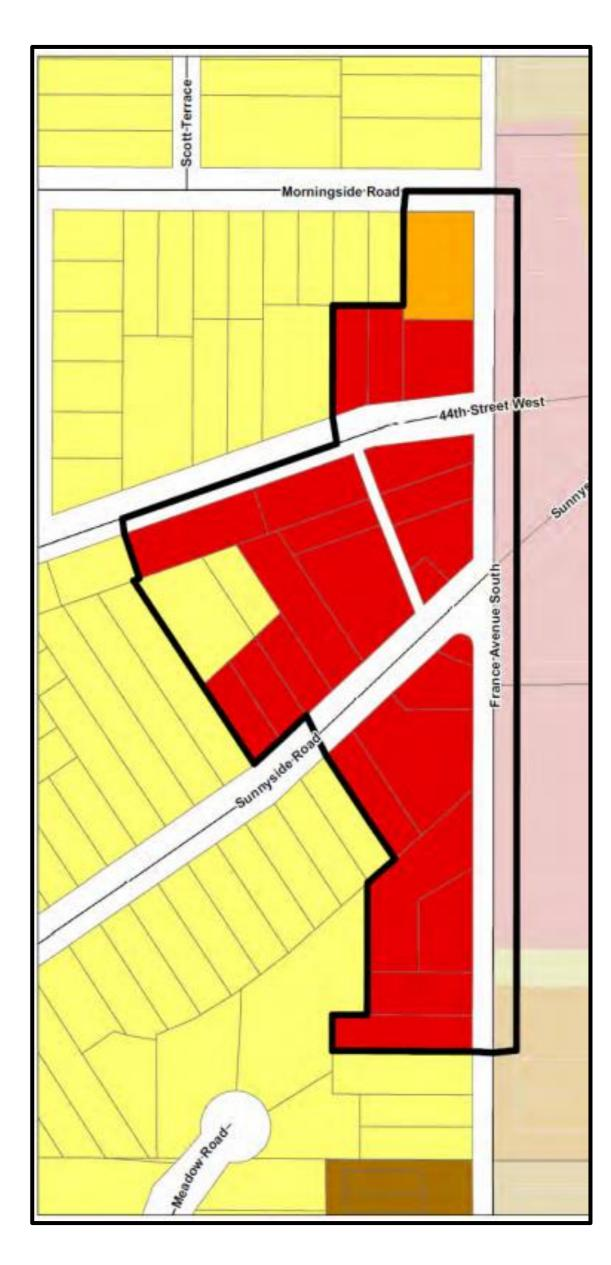


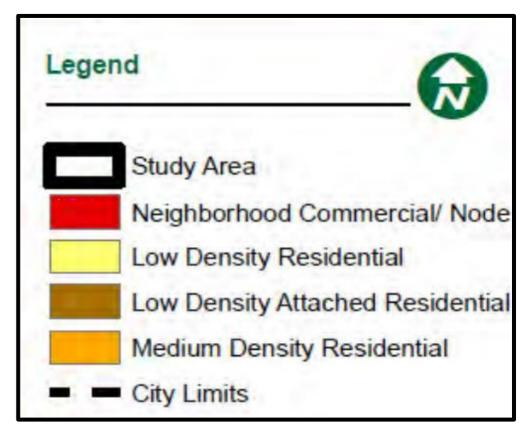
	Regional Systems
	Planned Fixed Guideway Stations
	Existing Fixed Guideway Stations
	Regional Transitways
	Existing, Fixed Guideway
	Image: Proposed, Fixed Guideway
	Existing, Bus Rapid Transit
	Proposed, Bus Rapid Transit
	Shakopee_Entertainment_Parcels
	Wastewater Treatment
	Meters
	L LiftStations
	— MCES Interceptors
	WTP MCES Treatment Plants
	Regional Highway System
	Interstates
	US Highways
	——— State Highways
	—— County Roads
	—— Ncompass Street Centerlines
<	Regional Parks
	STATUS
	Existing (Open to Public)
	In Master Plan (Not Open to Publ
	Planned Units
	Existing Regional Trails
	Planned Regional Trails



Amendment Details

- Small Area Plan adoption
- Reguiding of 5.9 acres
- Old guiding land use:
 - Neighborhood Commercial
 - 5 to 12 units/acre
- New guiding land use:
 - Neighborhood Node
 - 12 to 60 units/acre







Findings

That the proposed amendment:

- Conforms to regional system plans
- Is consistent with Council policies

Is compatible with the plans of adjacent and affected jurisdictions





Proposed Action

That the Metropolitan Council:

- Amendment into effect.
- for Housing.

1. Adopt the attached Review Record and allow the City of Edina to place the 44th & France Neighborhood Node Small Area Plan Comprehensive Plan

2. Advise the City to implement the advisory comments in the Review Record



