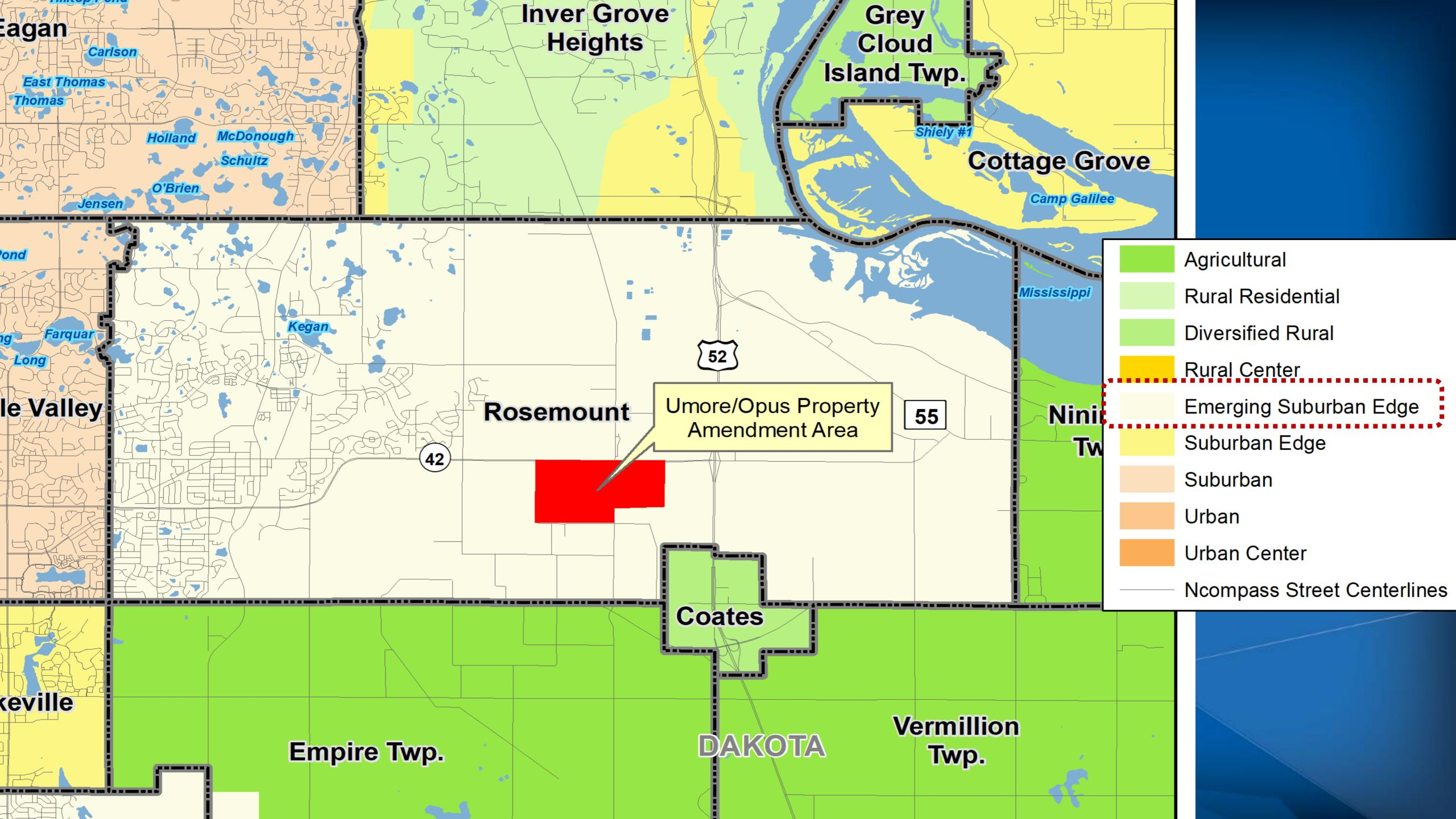
City of Rosemount – District 15

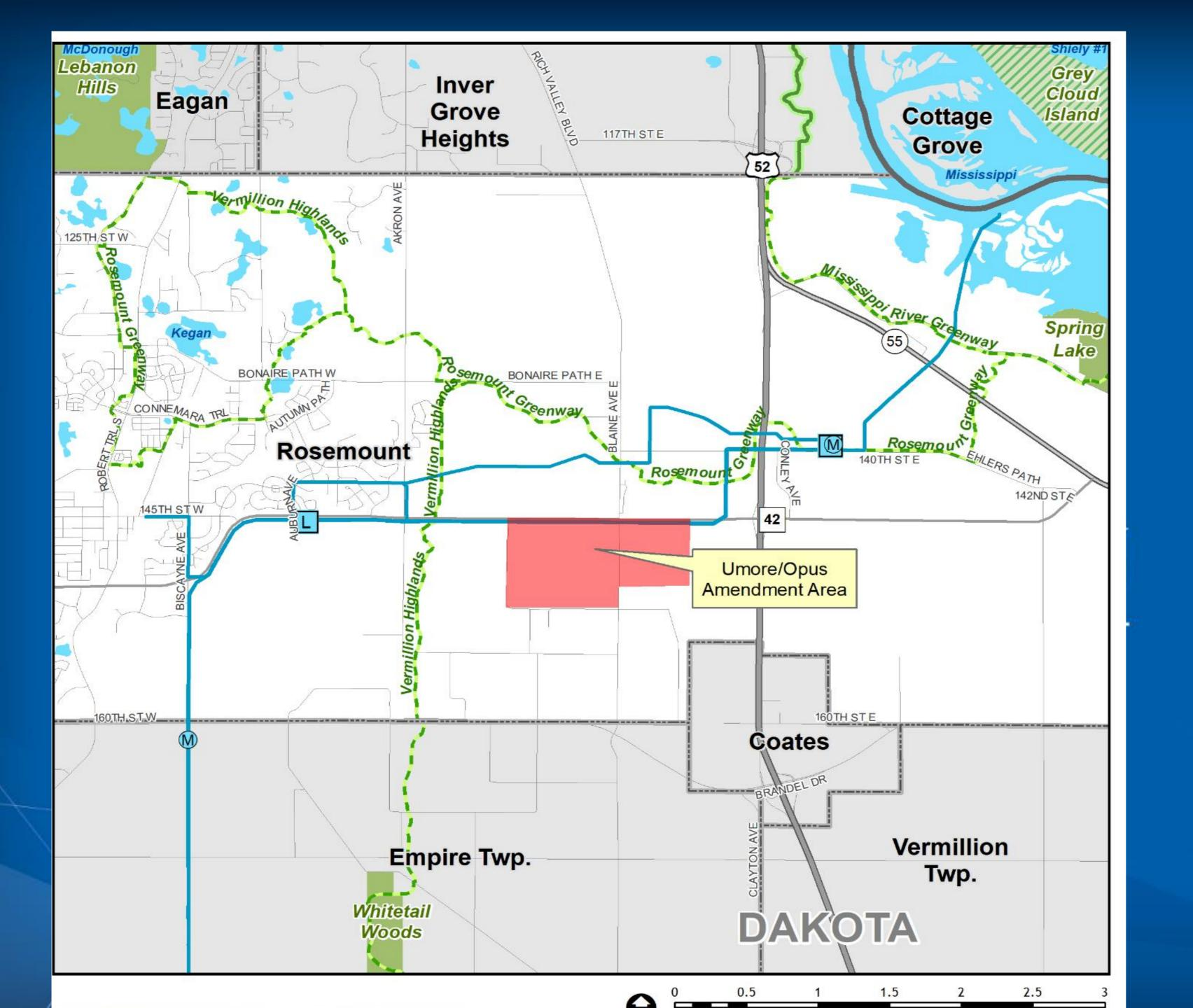
UMore/Opus Property Comprehensive Plan Amendment Review File No. 20361-20

September 17, 2018

Community Development Committee







Regional Systems

- Planned Fixed Guideway Stations
- Existing Fixed Guideway Stations

Regional Transitways

- Existing, Fixed Guideway
- **■** Proposed, Fixed Guideway
- Existing, Bus Rapid Transit
- - Proposed, Bus Rapid Transit
- Shakopee_Entertainment_Parcels

Wastewater Treatment

- Meters
- L LiftStations
- MCES Interceptors
- WTP MCES Treatment Plants

Regional Highway System

- Interstates
- US Highways
- State Highways
- ---- County Roads
- Ncompass Street Centerlines

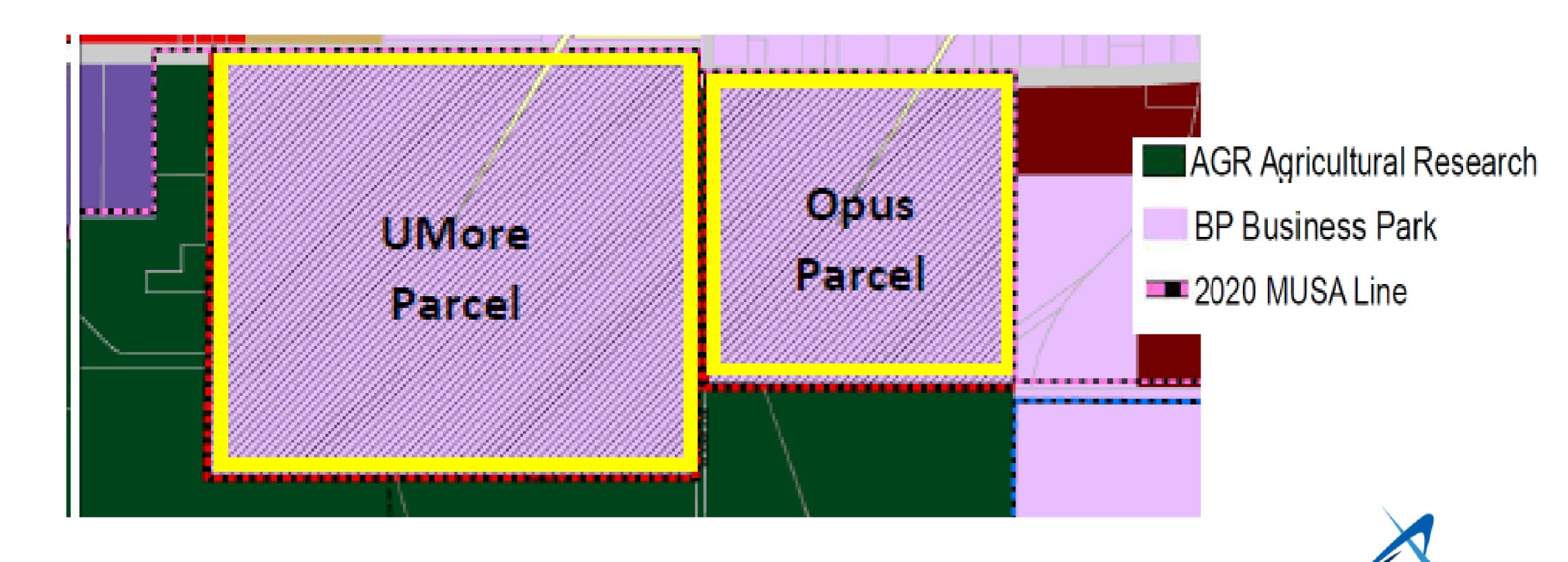
Regional Parks

STATUS

- Existing (Open to Public)
- In Master Plan (Not Open to Public)
- Planned Units
- Existing Regional Trails
- --- Planned Regional Trails

Existing & Planned Land Use

UMore and Opus Parcels: change from AGR to BP



Findings

That the proposed amendment:

- Conforms to regional system plans
- Is consistent with Council policies
- Is compatible with the plans of adjacent and affected jurisdictions



Proposed Action

That the Metropolitan Council:

- Adopt the attached review record and allow the City of Rosemount to place the UMore/Opus Property Comprehensive Plan Amendment (CPA) into effect.
- 2. Find that the amendment does not change the City's forecasts.
- 3. Advise the City to implement the advisory comments in the review record for consistency with the Alternative Urban Areawide Review (AUAR) for environmental concerns.

