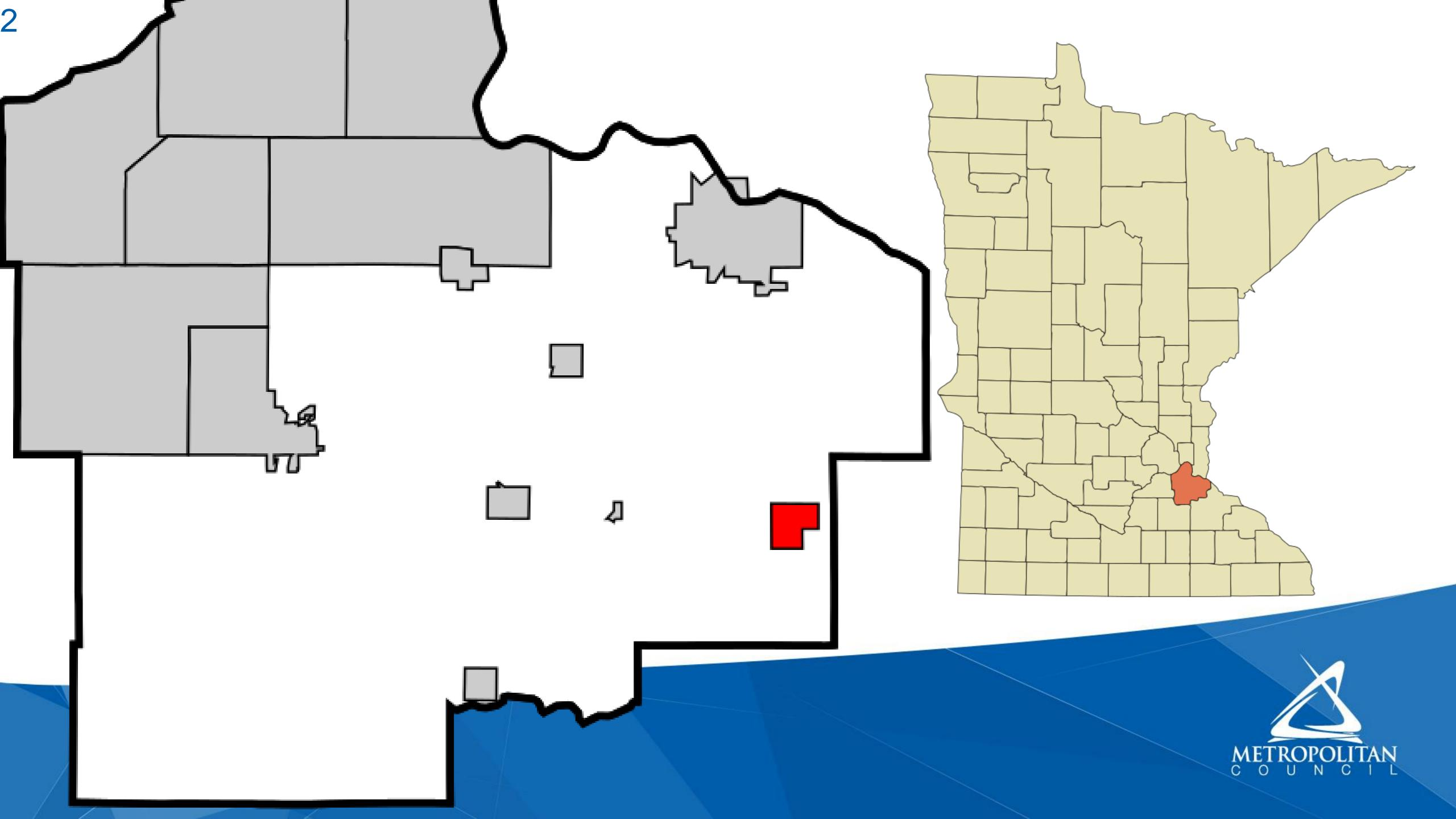
City of Miesville 2040 Comprehensive Plan



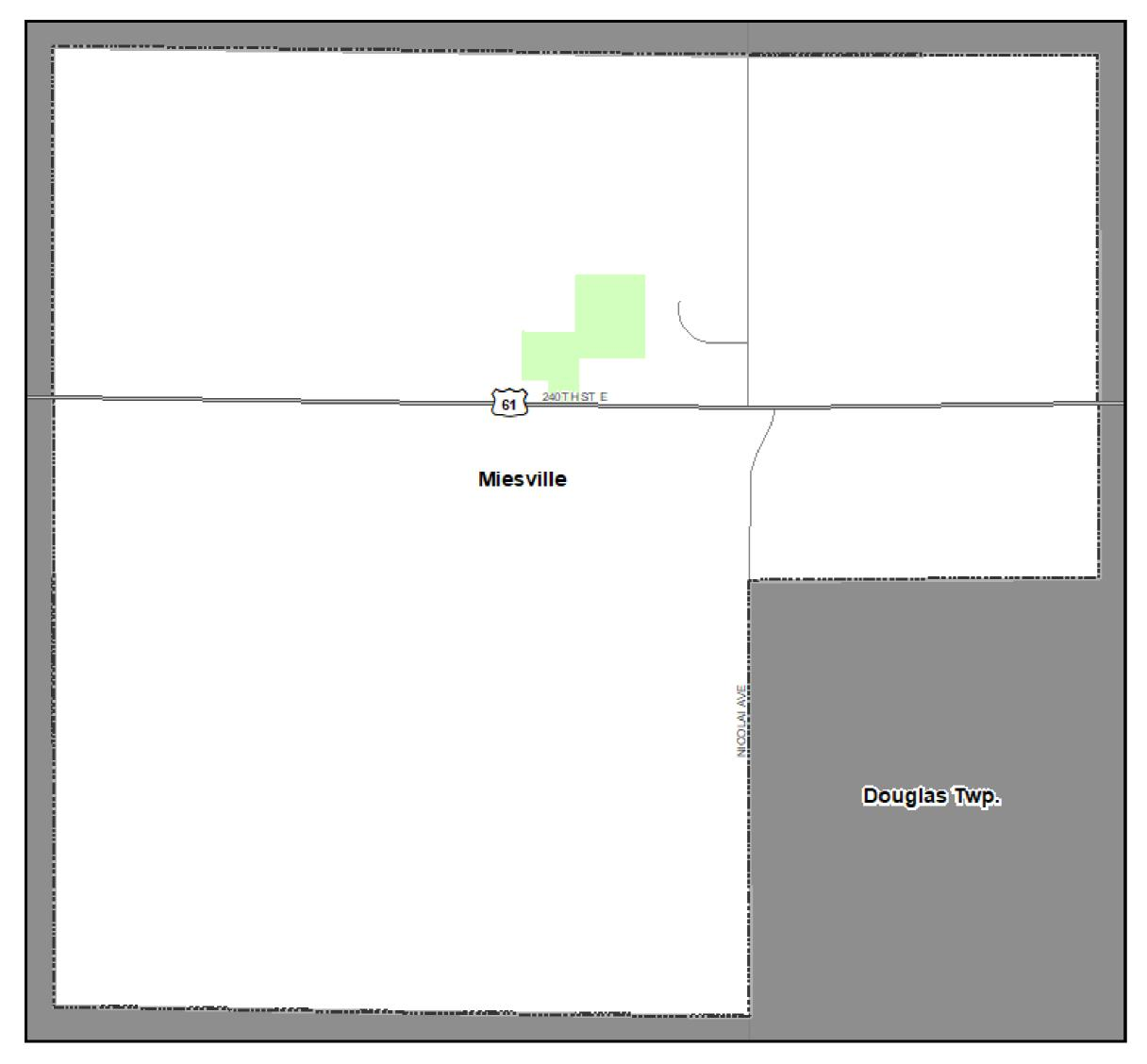








Regional Systems



Regional Systems

Transportation

Transitways

2040 Transportation System Policy - adopted January 2015

Existing

Planned Current Revenue Scenario

Planned Current Revenue Scenario -CTIB* Phase 1 Projects

Potential Increased Revenue Scenario

Regional Highway System

Existing Principal Arterials

==== Planned Principal Arterials

Existing Minor Arterials

"==== Planned Minor Arterials

— Existing Other Arterials

---- Planned Other Arterials

Regional Park Search Areas and Regional Trail Search Corridors

Воц

Boundary Adjustment

Search Area

Regional Trail Search Corridors

— Local Streets

Existing State Trails

Other Parks, Preserves, Refuges and Natural Areas

* Counties Transit Improvement Board (CTIB)

Recreation Open Space

Regional Parks

Existing (Open to Public)

In Master Plan (Not Open to Public)

//// Planned Units

Regional Trails

Existing (Open to Public)

Existing (Not Open to Public)

Planned

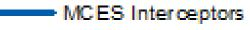
Was tewater



Meters



Lift Stations



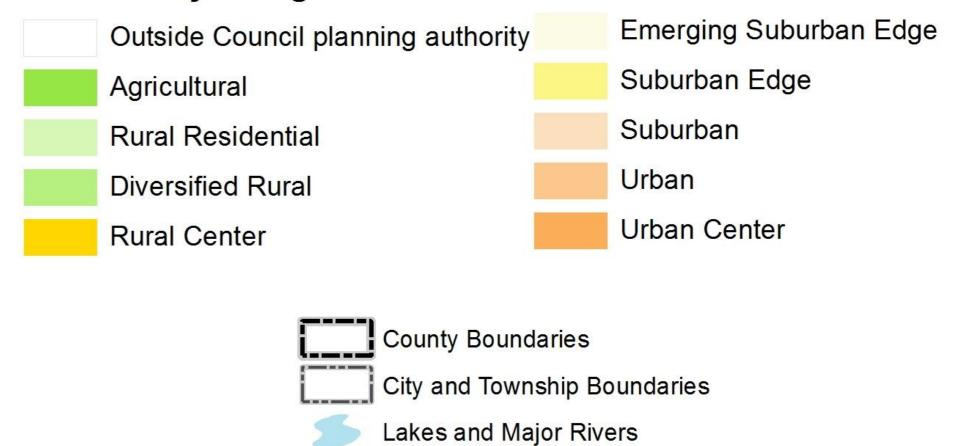
MCES Treatment Plants

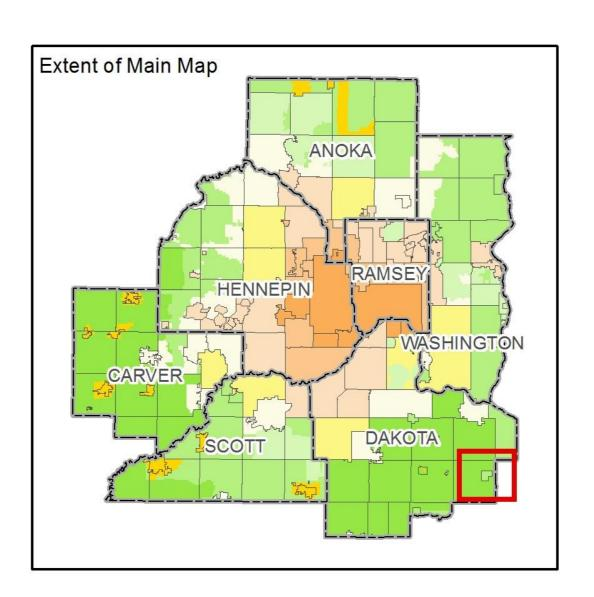


Community Designation



Community Designations







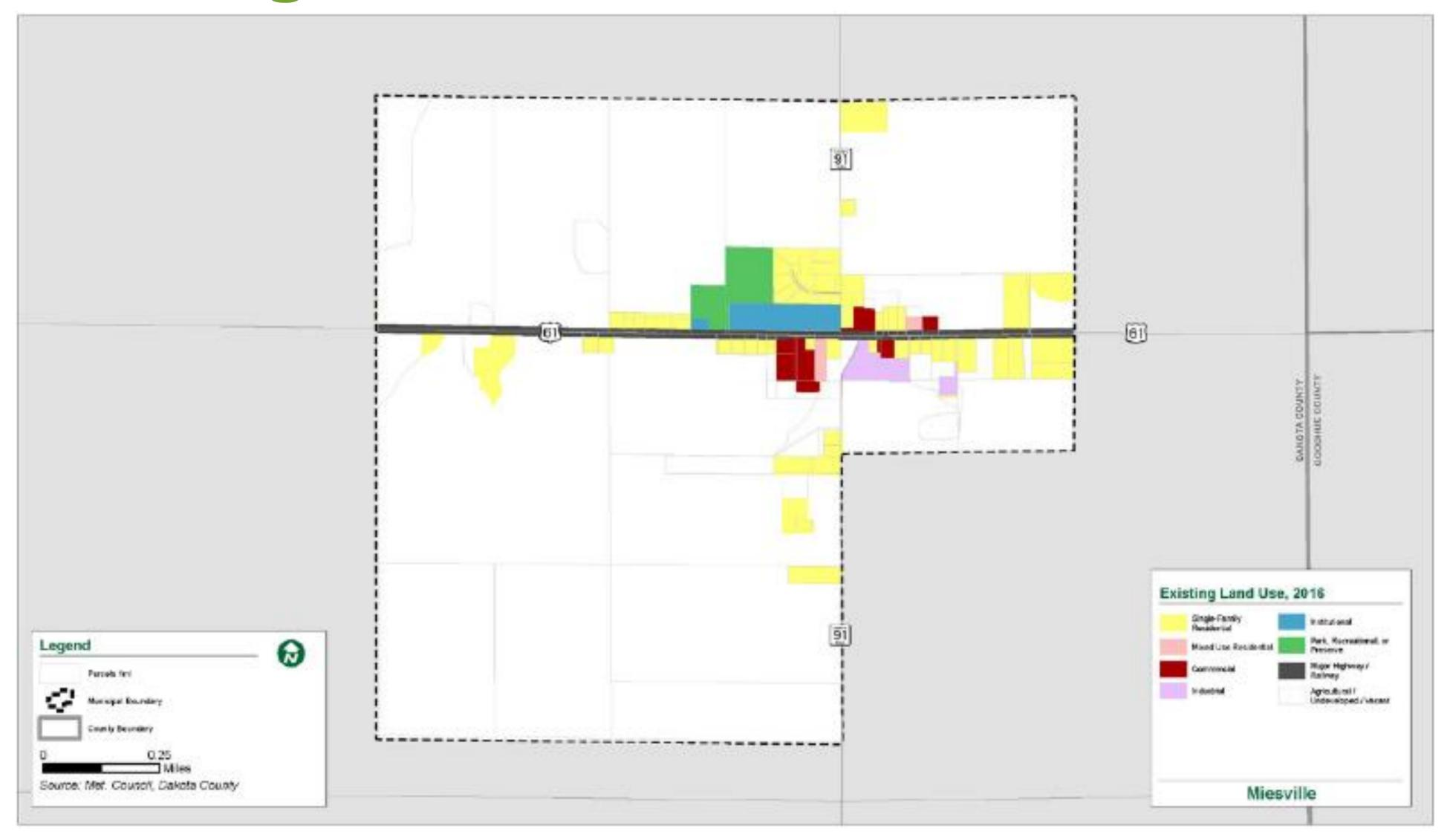
Forecasted Growth

Table 1. City of Miesville Forecasts

	Census	Estimated	Council Forecasts		
	2010	2017	2020	2030	2040
Population	125	134	140	140	140
Households	52	56	60	60	60
Employment	116	128	120	130	130

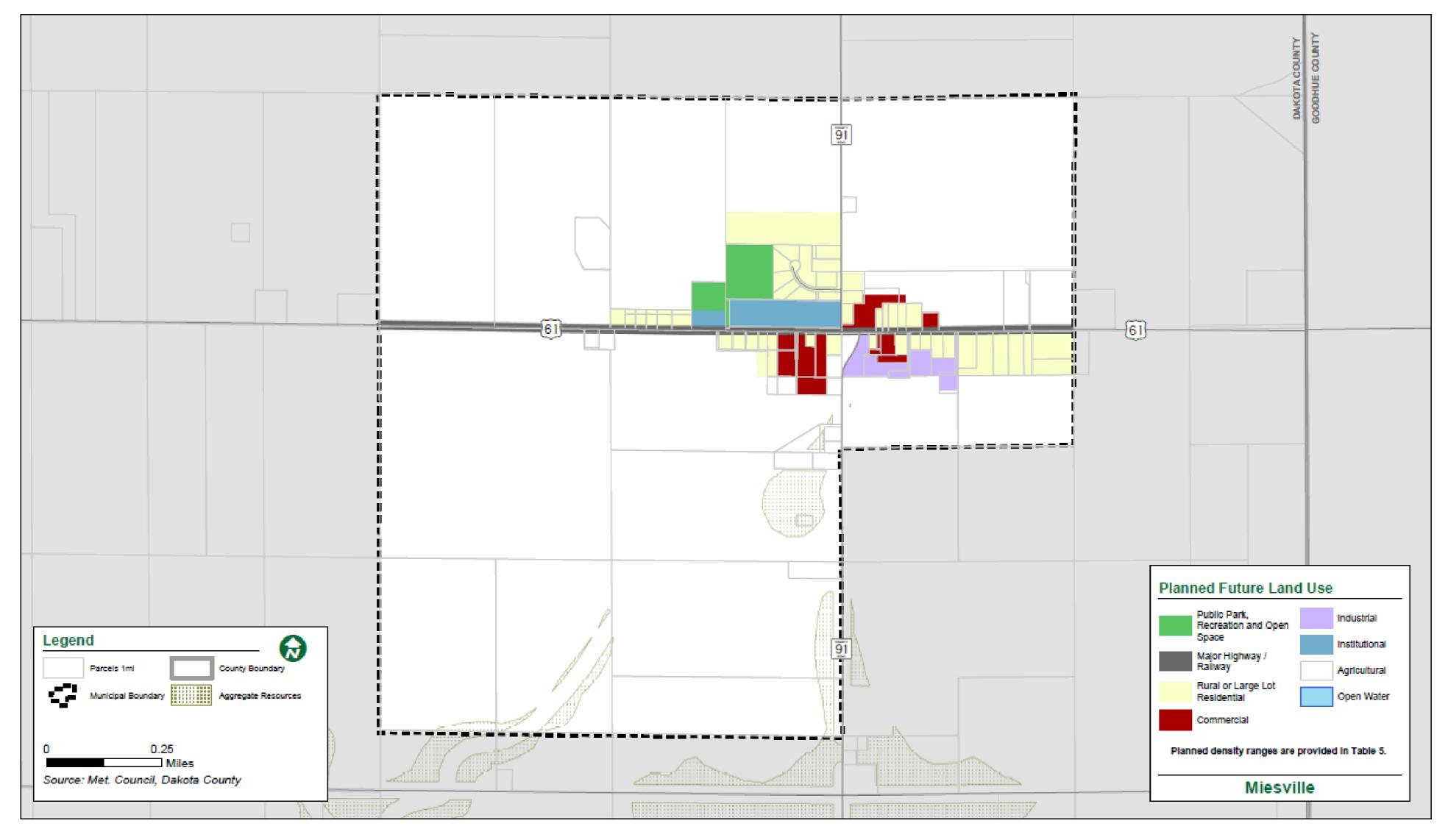


Existing Land Use





2040 Planned Future Land Use





Proposed Findings

That the Plan:

- Conforms to Metropolitan system plans
- Consistent with Council policies
- Compatible with the plans of adjacent local governmental units and affected jurisdictions



Meeting Schedule

Metropolitan Council on Wednesday, August 14



Proposed Action

- Authorize the City of Miesville to place its 2040 Comprehensive Plan into effect.
- Advise the City to:
 - Implement the advisory comments in the Review Record for Transportation and Water Supply.



Questions

