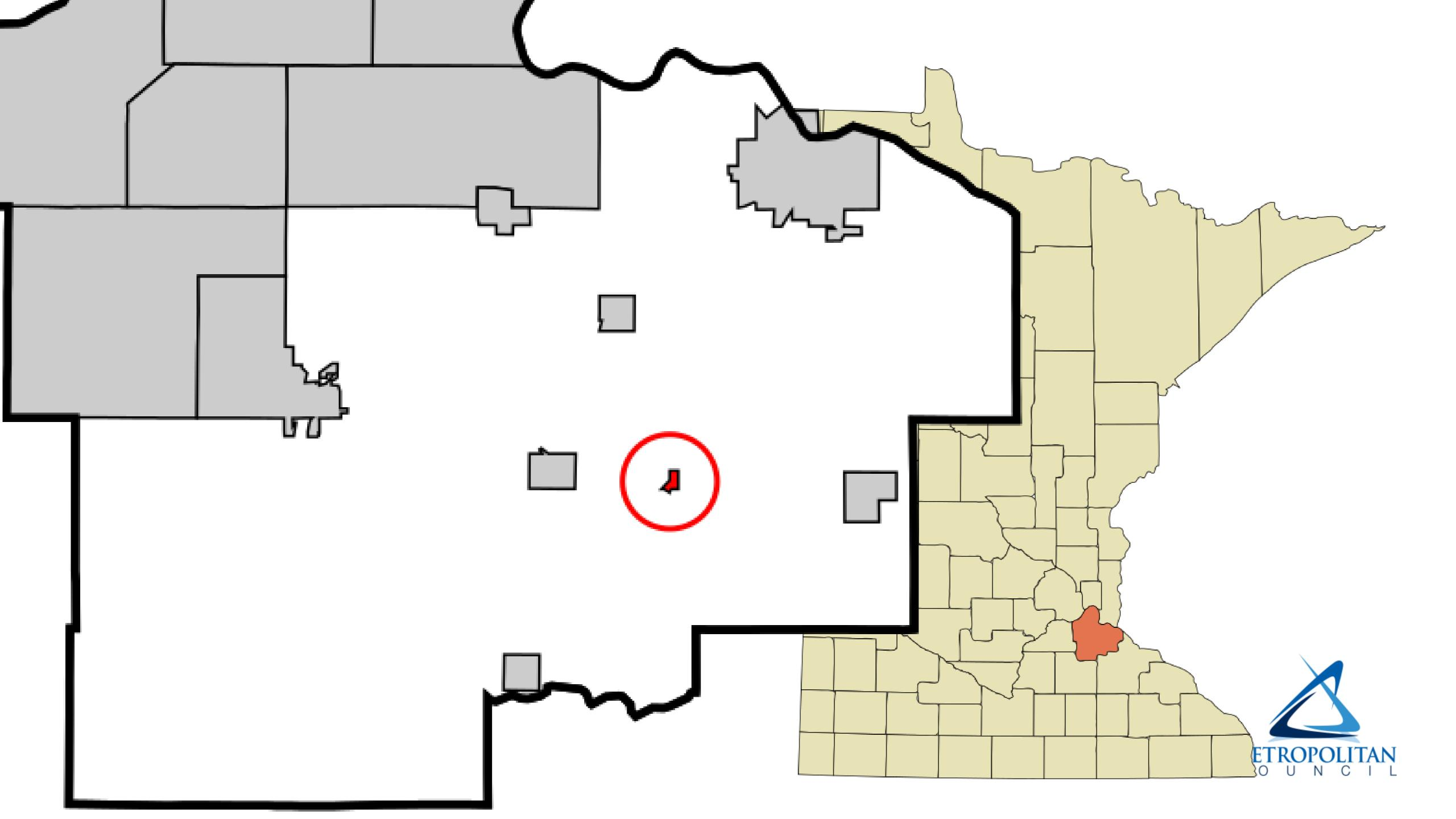
City of New Trier **2040 Comprehensive Plan**

August 5, 2019 Community Development Committee

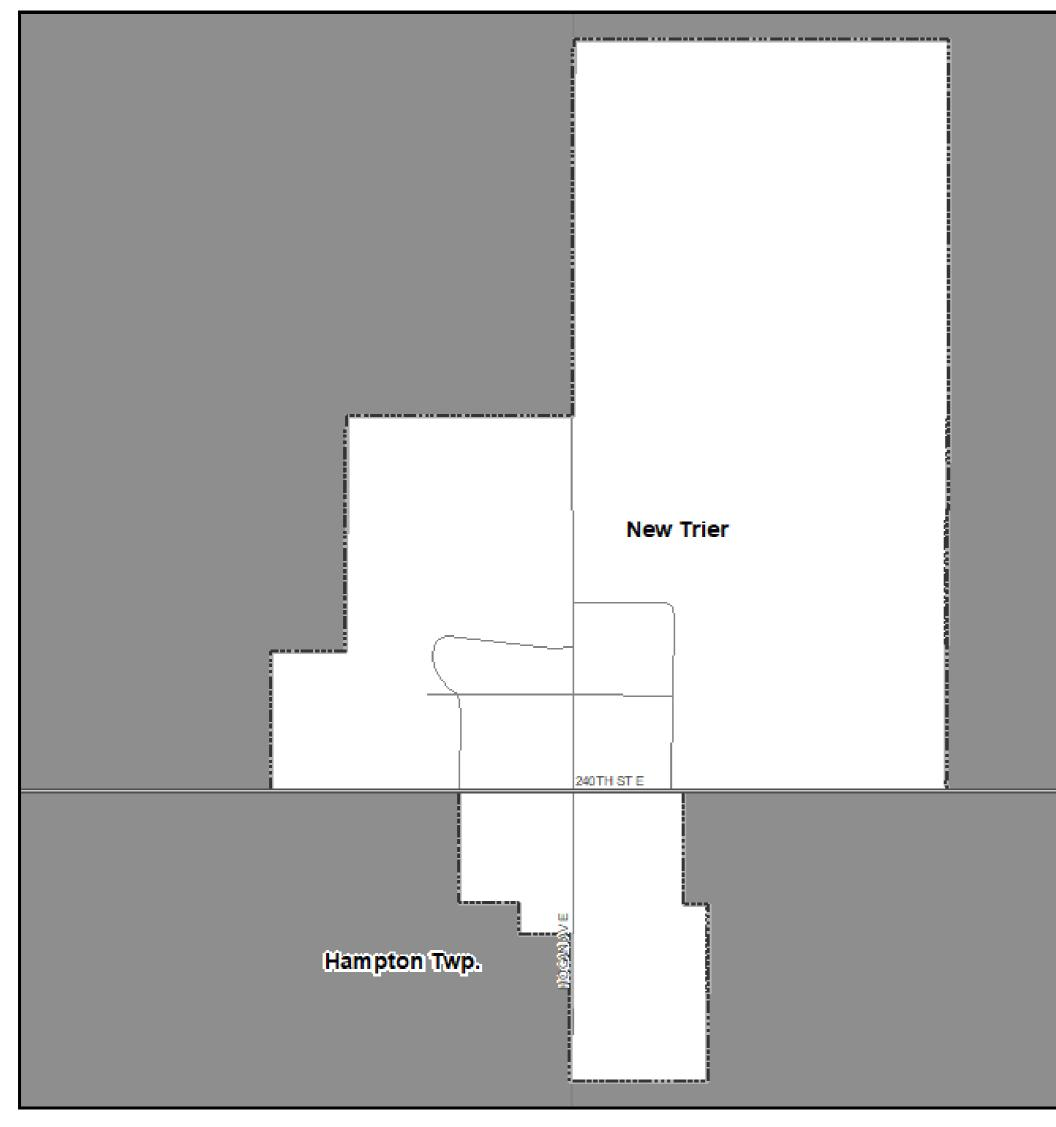








Regional Systems



Regional Systems

Transportation

Transitways

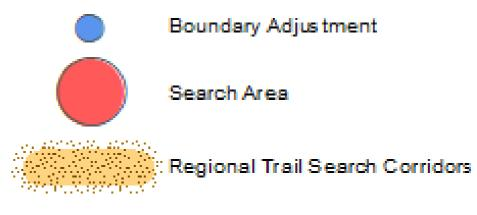
2040 Transportation System Policy - adopted January 2015 Existing

- Planned Current Revenue Scenario
- Planned Current Revenue Scenario -CTIB* Phase 1 Projects
 - Potential Increased Revenue Scenario

Regional Highway System

- Existing Principal Arterials
- ==== Planned Principal Arterials
- ------ Existing Minor Arterials
- ===== Planned Minor Arterials
- Existing Other Arterials
- ---- Planned Other Arterials

Regional Park Search Areas and Regional Trail Search Corridors



Local Streets

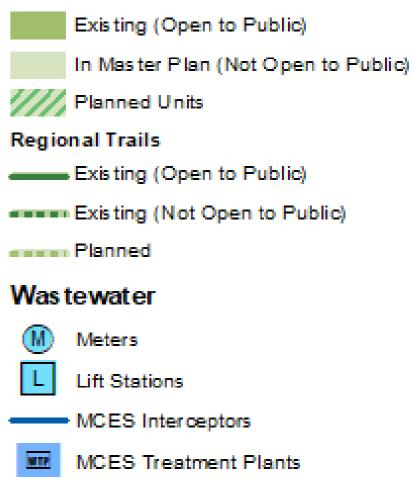
Existing State Trails

Other Parks, Preserves, Refuges and Natural Areas

* Counties Transit Improvement Board (CTIB)

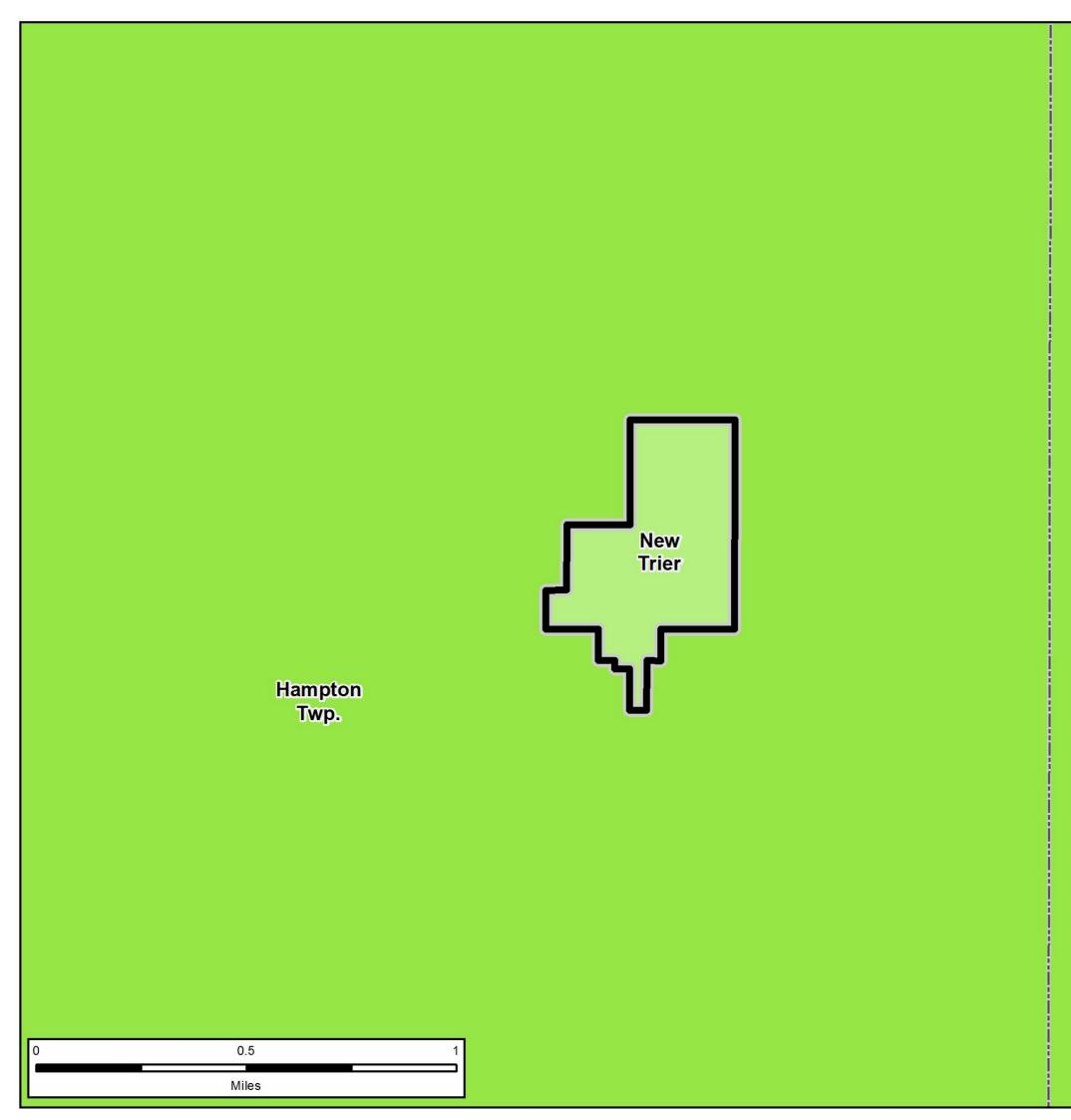
Recreation Open Space

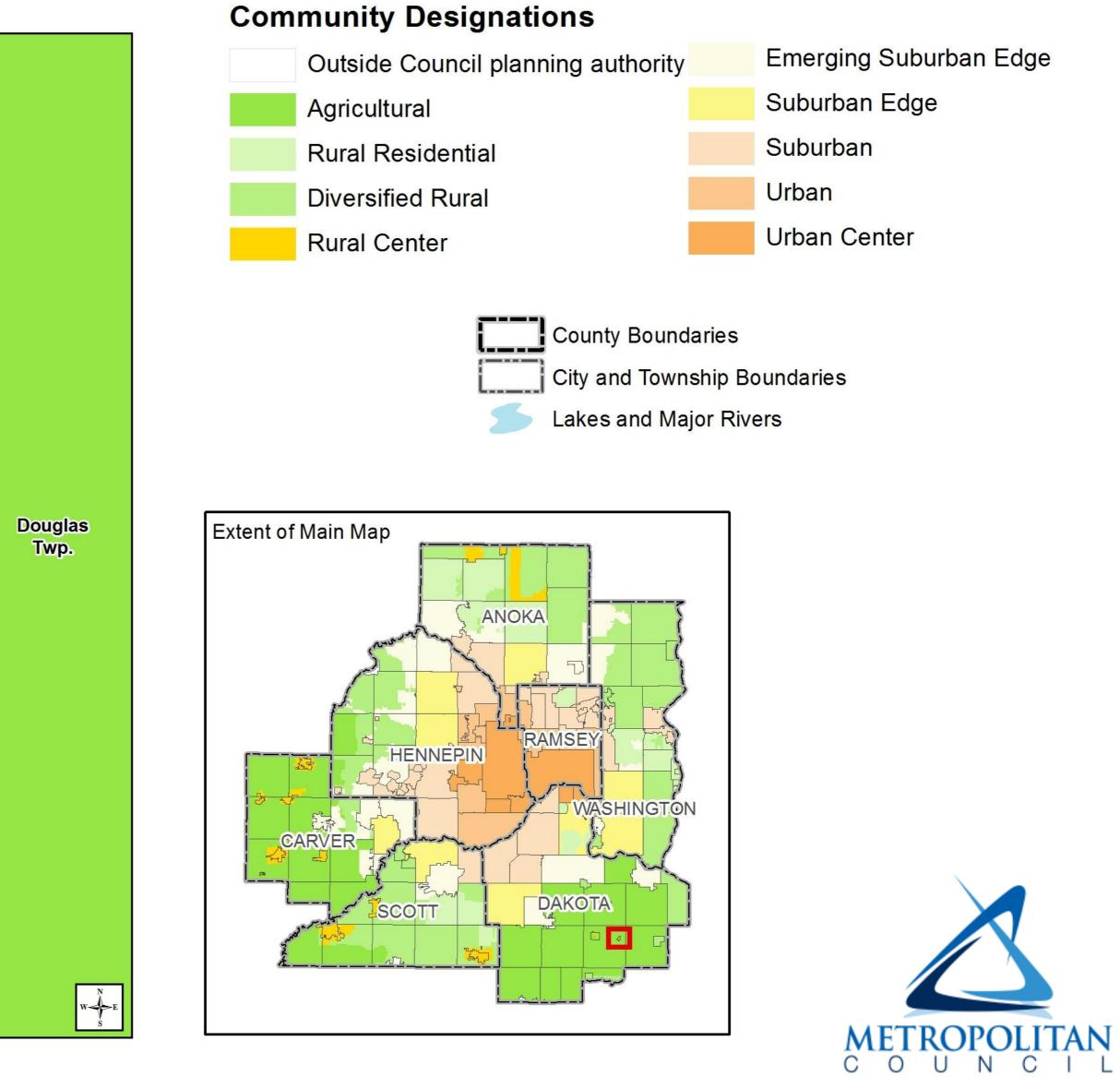
Regional Parks





Community Designation







Forecasted Growth

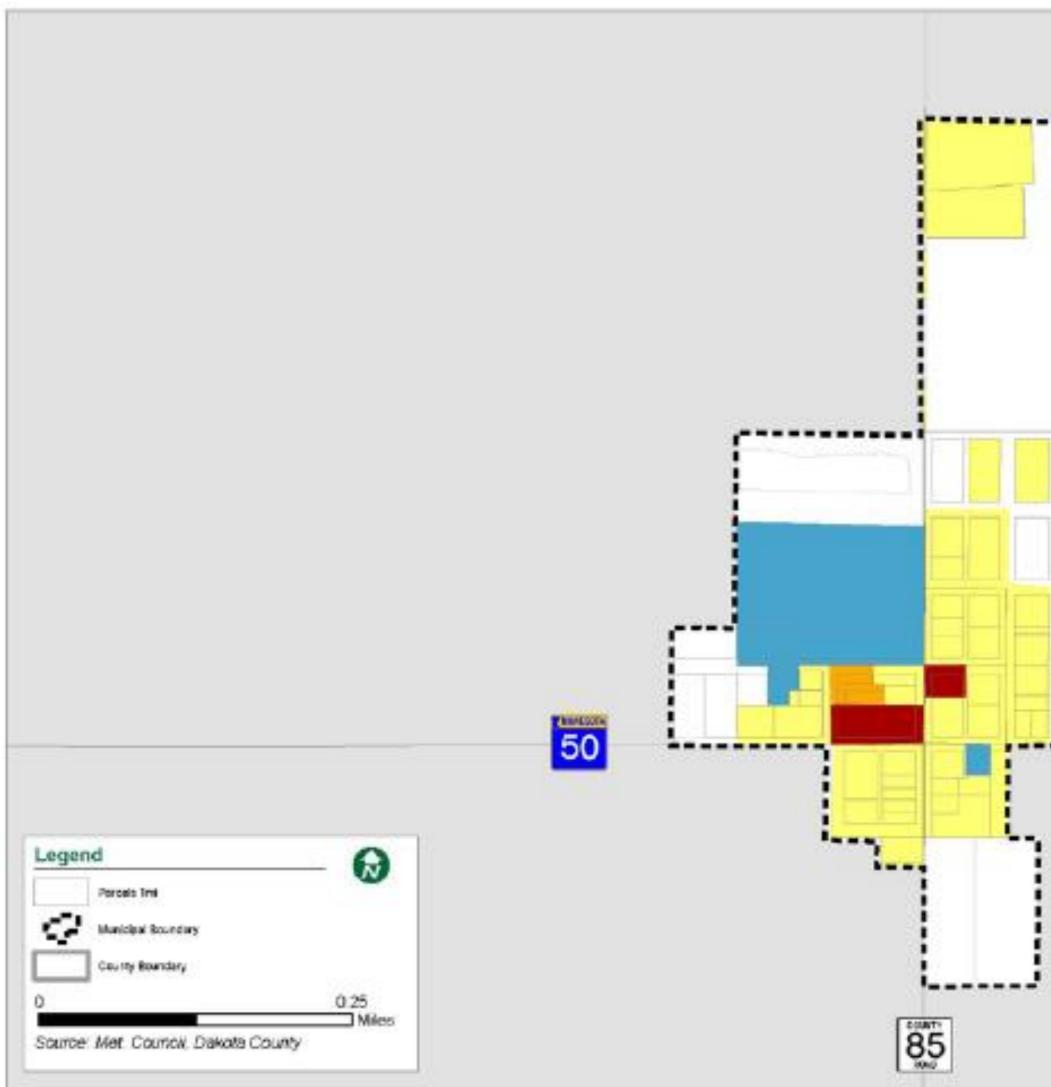
Table 1. City of New Trier Forecasts

	Census 2010	Estimated 2017	Council Forecasts		
			2020	2030	2040
Population	112	113	130	120	120
Households	41	41	50	50	50
Employment	35	87	50	60	60






Existing Land Use



5	Existing Land Use, 2016
5	0



Existing Land Use



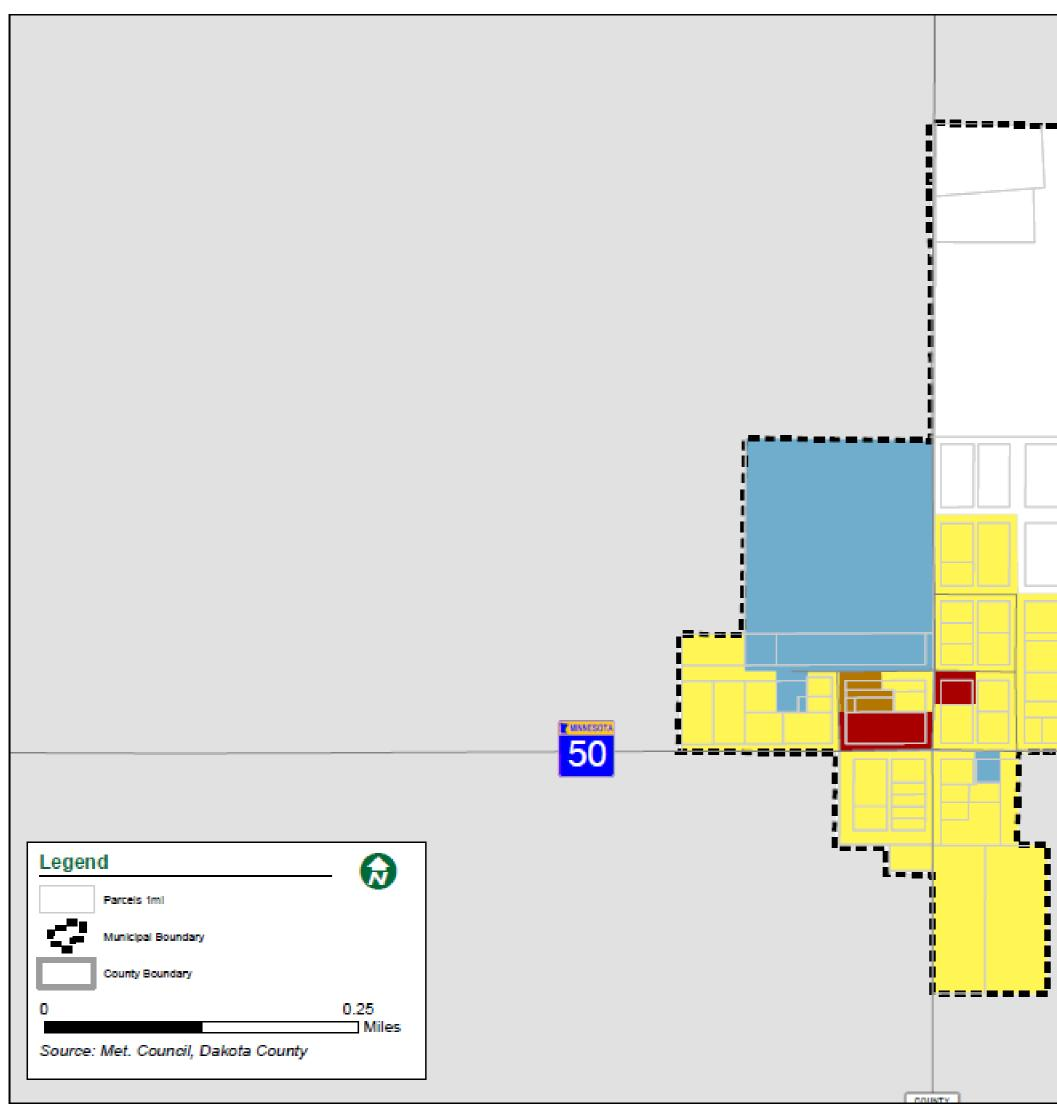
5	Existing Land Use, 2016
5	0







2040 Future Land Use





50	Planned Future Land Use Single Family Residential Commercial High Density Residential Institutional Agricultural Agricultural
	New Trier



Proposed Findings

That the Plan:

- Conforms to Metropolitan system plans
- Consistent with Council policies
- jurisdictions



Compatible with the plans of adjacent local governmental units and affected



Meeting Schedule

• Metropolitan Council on Wednesday, August 14





Proposed Action

- effect.
- Advise the City to:
 - Plan.



Authorize the City of New Trier to place its 2040 Comprehensive Plan into

Implement the advisory comments in the Review Record for Local Water Management



Questions



