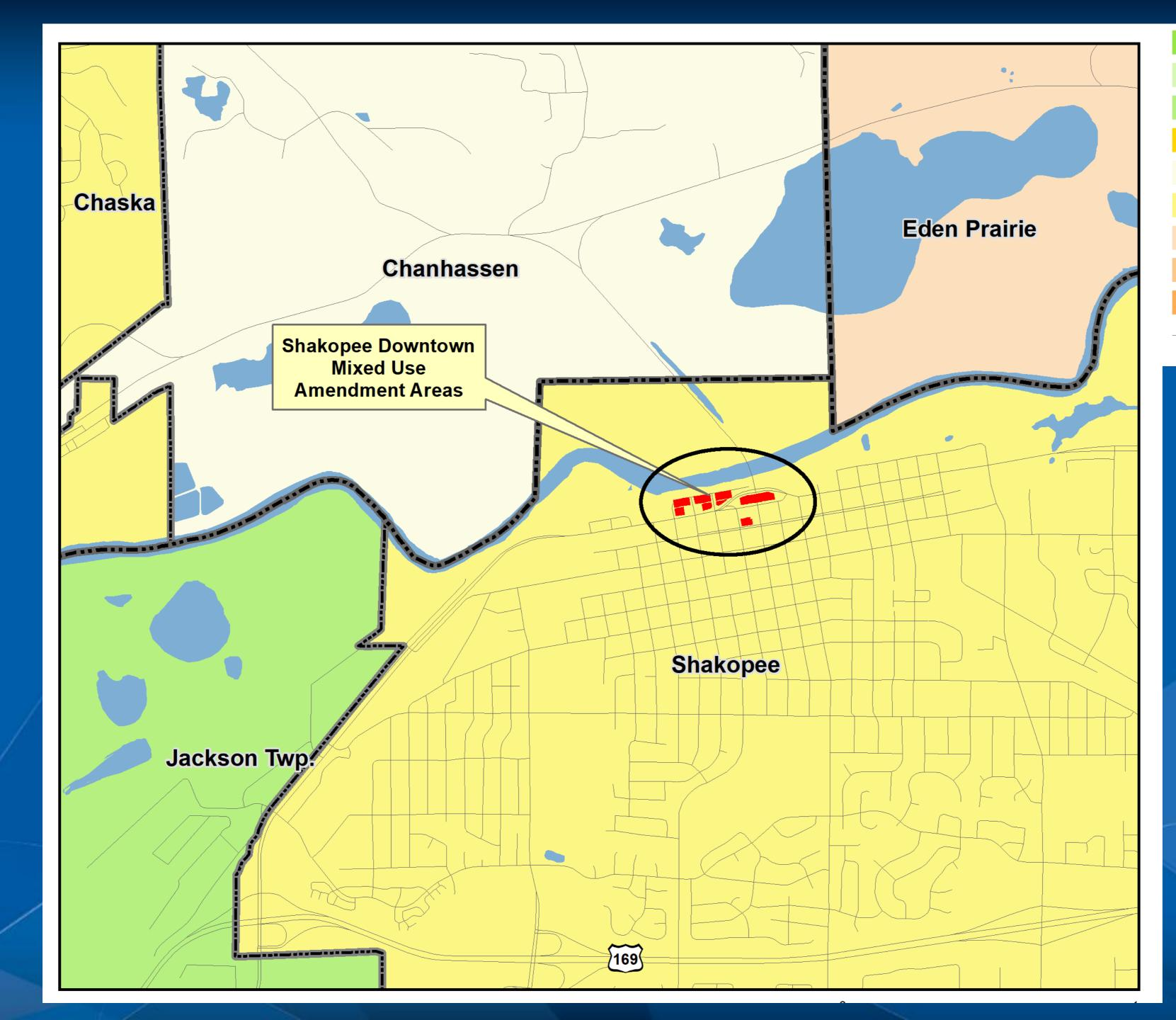
City of Shakopee – District 4 **Downtown Mixed Use Comprehensive Plan Amendment**


January 22, 2019

Community Development Committee

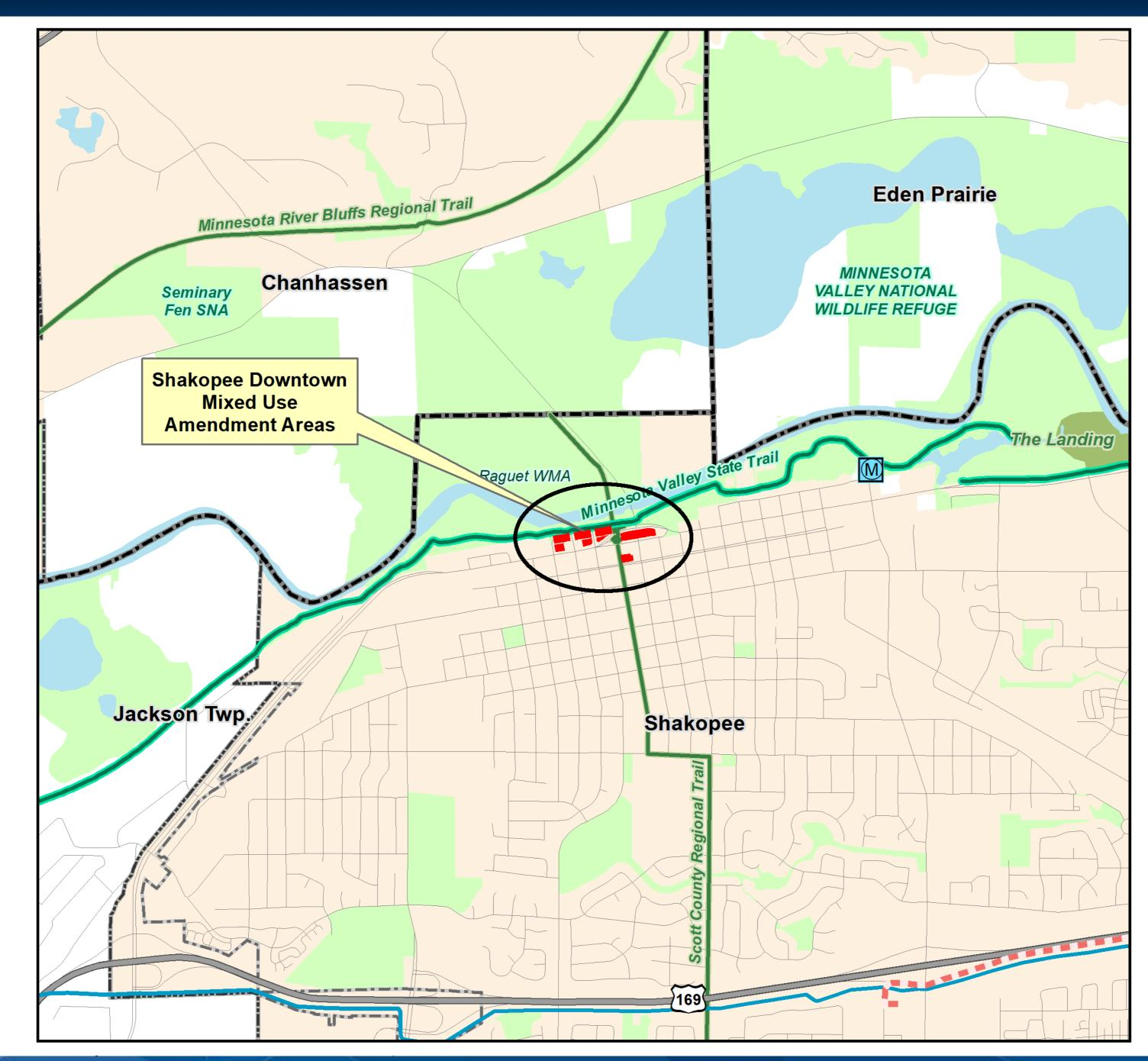












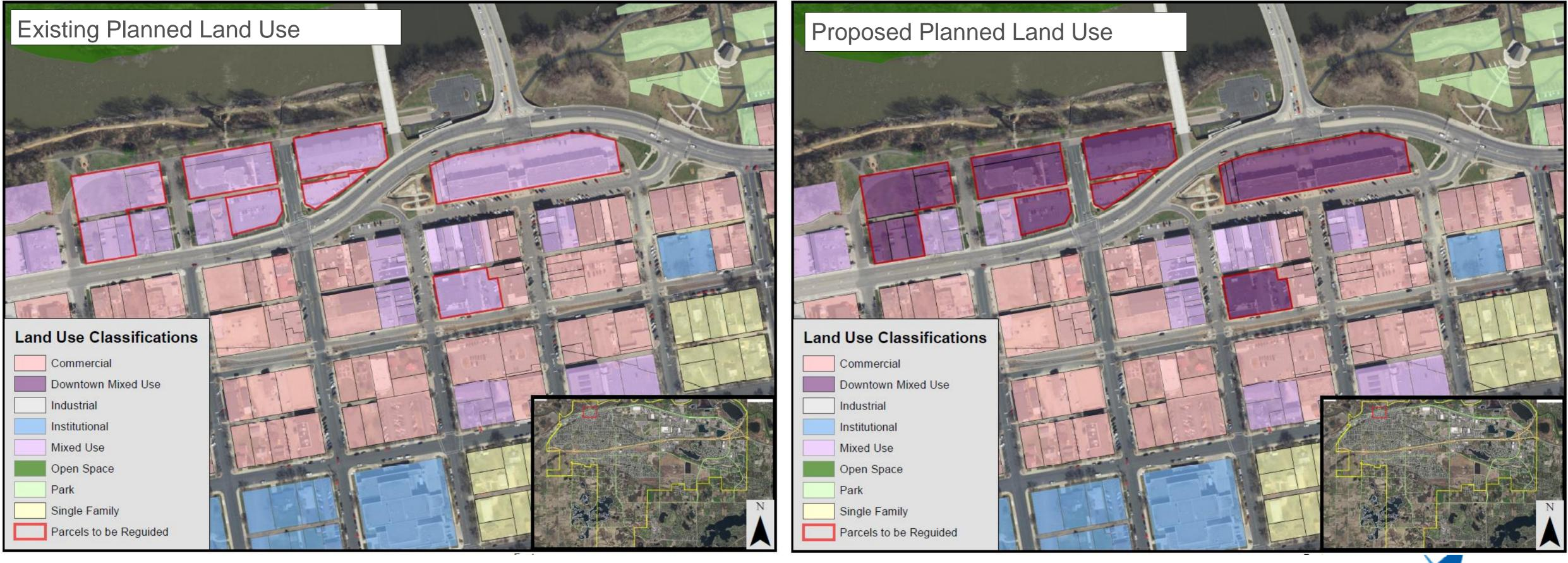
Transportation
Transitways
Existing Fixed Guideway Alignments
Existing Bus Rapid Transitways
Planned Fixed Guideway Transitways
Planned Bus Rapid Transitways
Existing Fixed Guideway Stations
Planned Fixed Guideway Stations
Regional Highway System
Interstates
US Highways
= State Highways
County Roads
Recreation Open Space
Regional Parks
Existing (Open to Public)
In Master Plan (Not Open to Public)
Planned Units
Regional Trails
Existing (Open to Public)
Existing (Not Open to Public)
Planned
Other Parks, Preserves, Refuges and Natrural Areas
Existing State Trails
5
Wastewater
Meters
L LiftStations
MCES Interceptors
MCES Treatment Plants
Airports

Ncompass Street Centerlines

2040 Metropolitan Urban Service Area



Existing and Proposed Planned Land Use





Findings

That the proposed amendment:

- Conforms to regional system plans
- Is consistent with Council policies
- Is compatible with the plans of adjacent and affected jurisdictions





Proposed Action

That the Metropolitan Council:

- Adopt the attached Review Record and allow the City of Shakopee to place the 1. Downtown Mixed Use Comprehensive Plan Amendment into effect.
- 2. Find that the amendment does not change the City's forecasts.
- 3. Advise the City to implement the advisory comments in the Review Record for Housing.



