Business Item 2019-226

Master Plan **Minneapolis Park and Recreation Board**

September 16, 2019

Community Development Committee

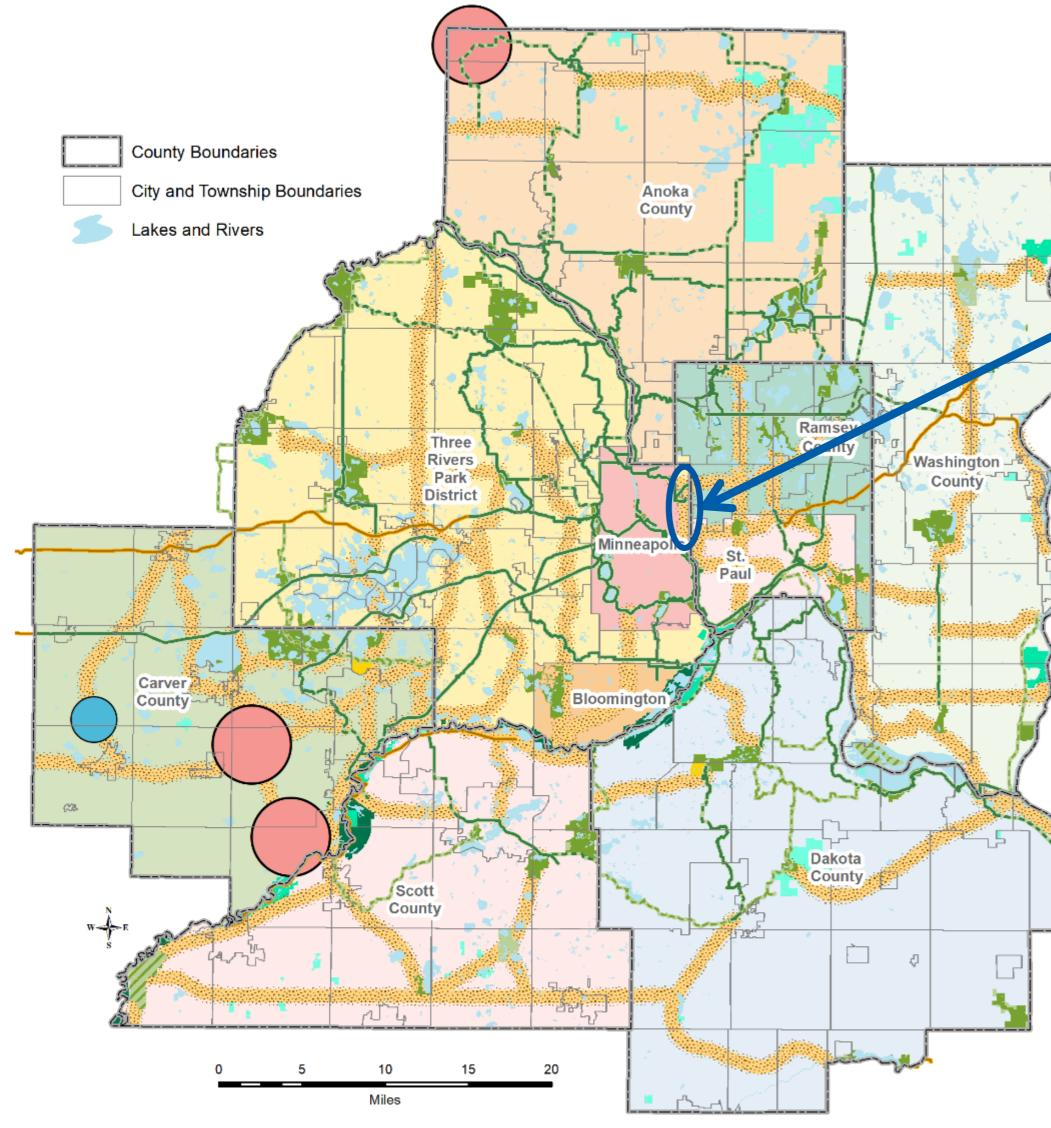
Grand Rounds Missing Link Regional Trail



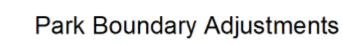




Regional Parks System Plan Map



Regional Park Search Areas and Regional Trail Search Corridors





Park Search Areas

- Regional Trail Search Corridors
- Existing State Trails
 - Regional Parks (Not Open to the Public)
 - Planned Parks (Not Open to the Public)
 - Regional Trails (Open to the Public)
- Regional Trails (Not Open to the Public) ----
- Planned Regional Trails (Not Open to the Public)
- State Wildlife Management Areas
- State Parks
- MN Valley National Wildlife Refuge
- Minnesota Valley State Trail and Recreation Area
- Special State Recreation Features

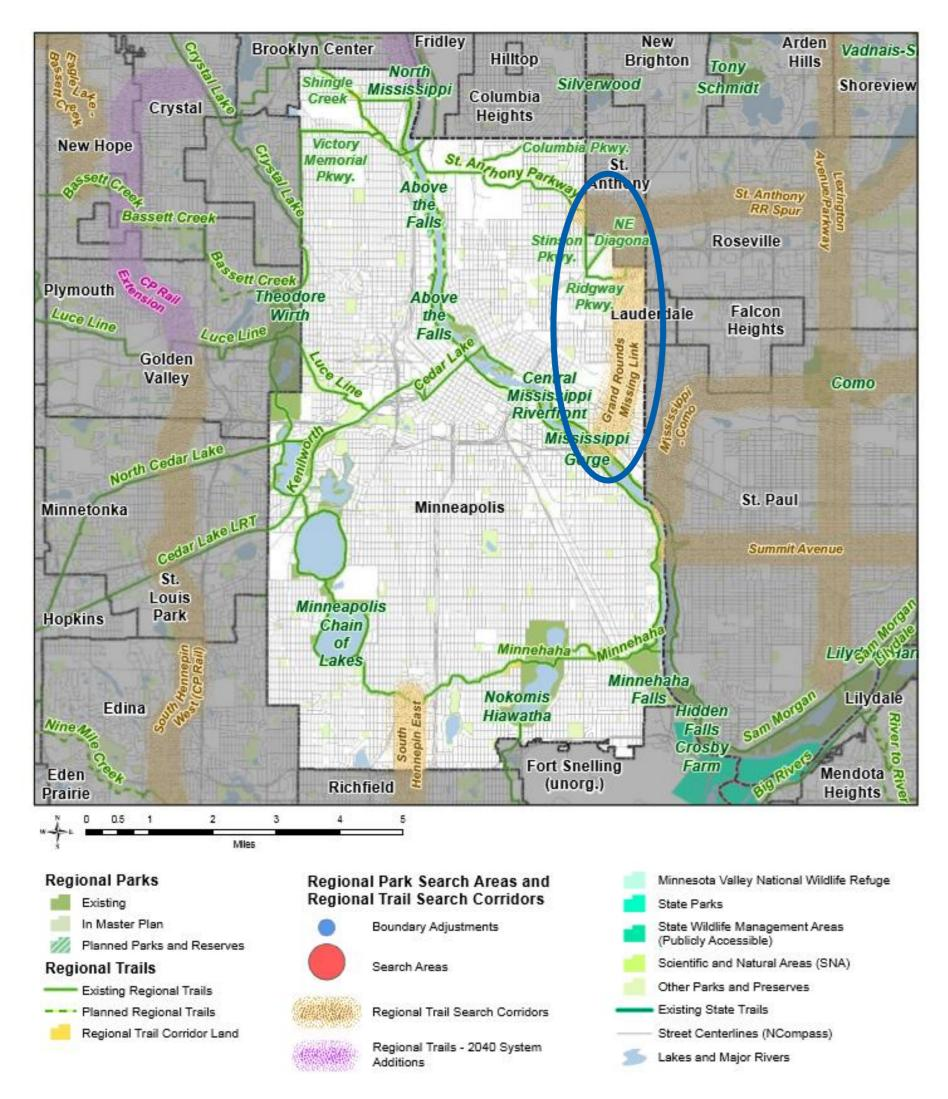


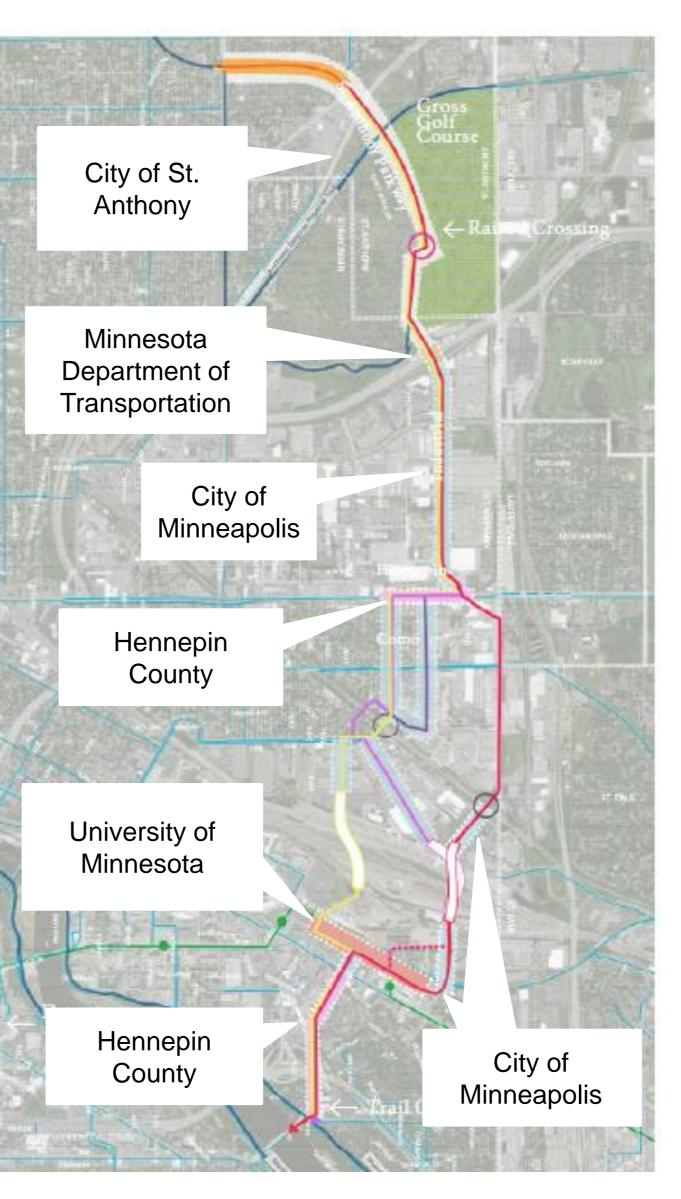
Grand Rounds Missing Link **Regional Trail**

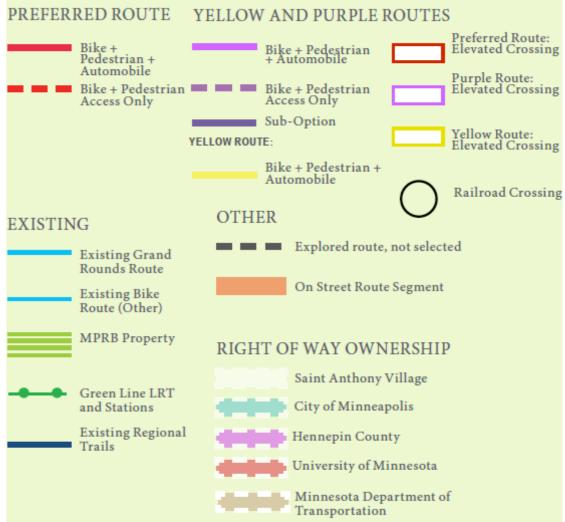




Grand Rounds Missing Link Regional Trail









Community Engagement, Public Awareness

- East of the River Park Master Planning effort
- Grand Rounds Missing Link Trail
 Work Group
- Community Engagement Policy

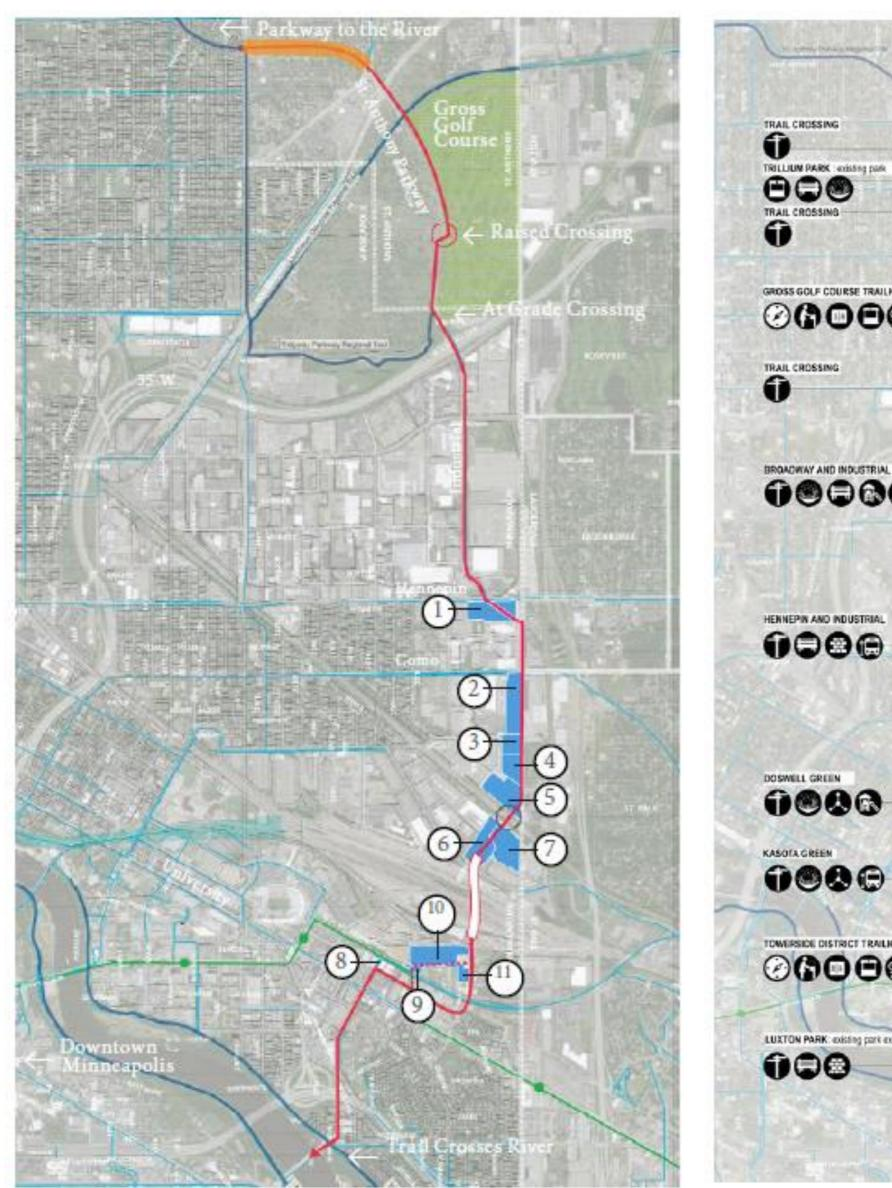


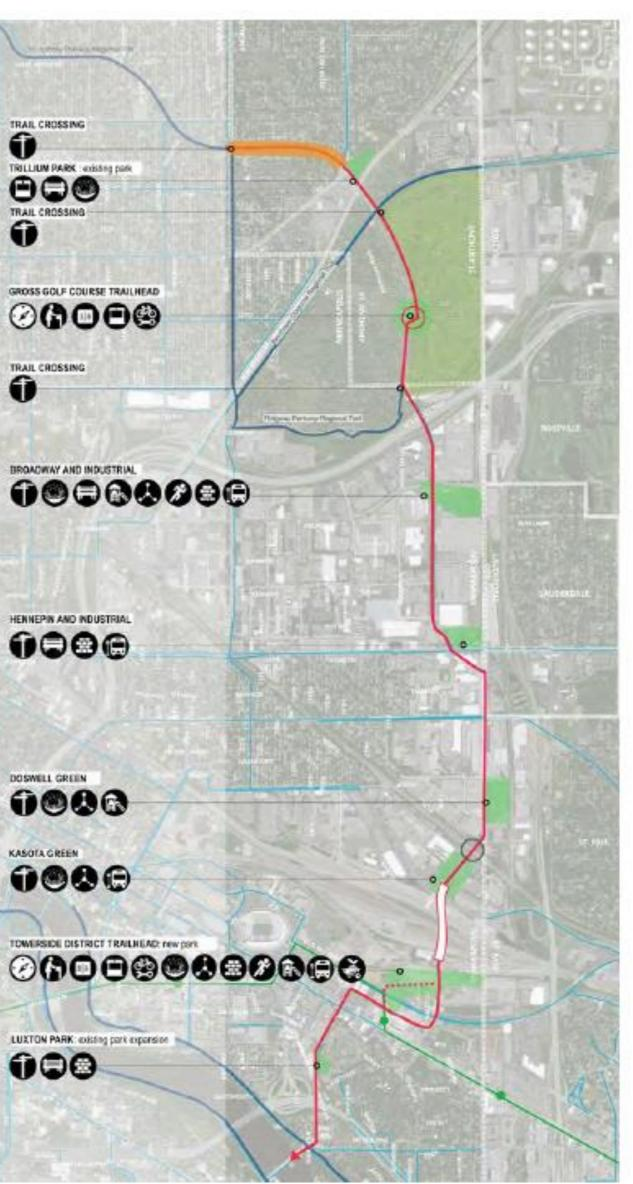


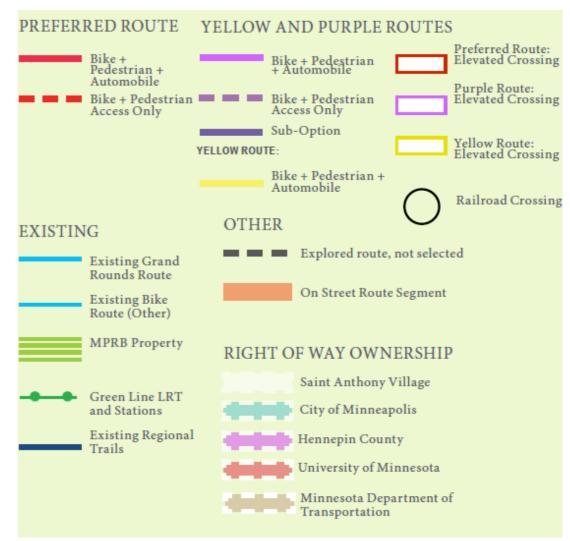


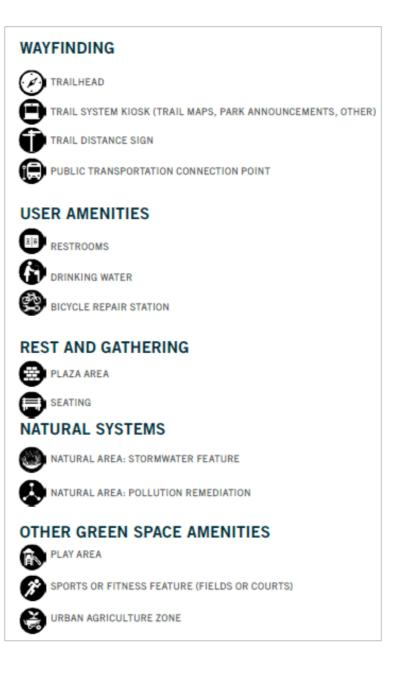


Acquisition, Development, Accessibility







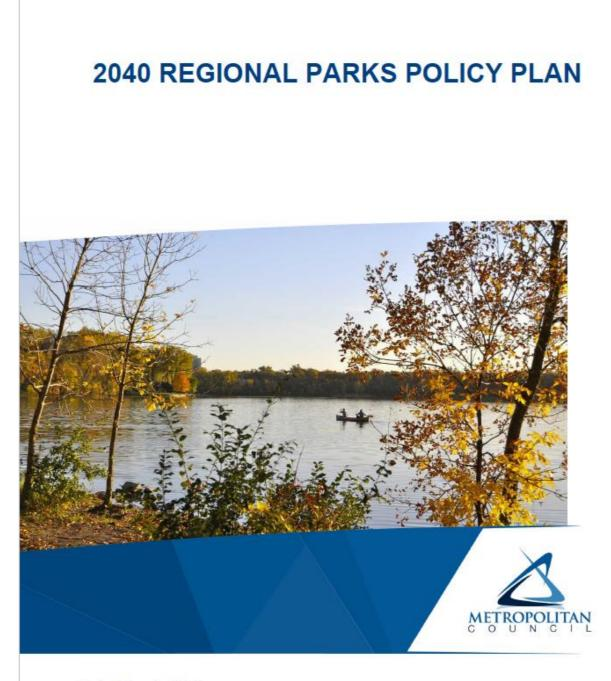




Rationale for Proposed Action


- The Missing Link Regional Trail Master Plan is consistent with the requirements of the:

 - Other Council policies



Adopted November 2018

- 2040 Regional Parks Policy Plan, including Planning Policy Strategy 1







Proposed Action

That the Metropolitan Council:

- 1. Approve the Grand Rounds Missing Link **Regional Trail Master Plan.**
- 2. Require that the Minneapolis Park and Recreation Board, prior to initiating development of the regional trail, send preliminary plans to the Engineering Services Assistant Manager at the Metropolitan Council's Environmental Services Division, for review in order to assess the potential impacts to the regional interceptor system.

