City of Greenwood – District 3

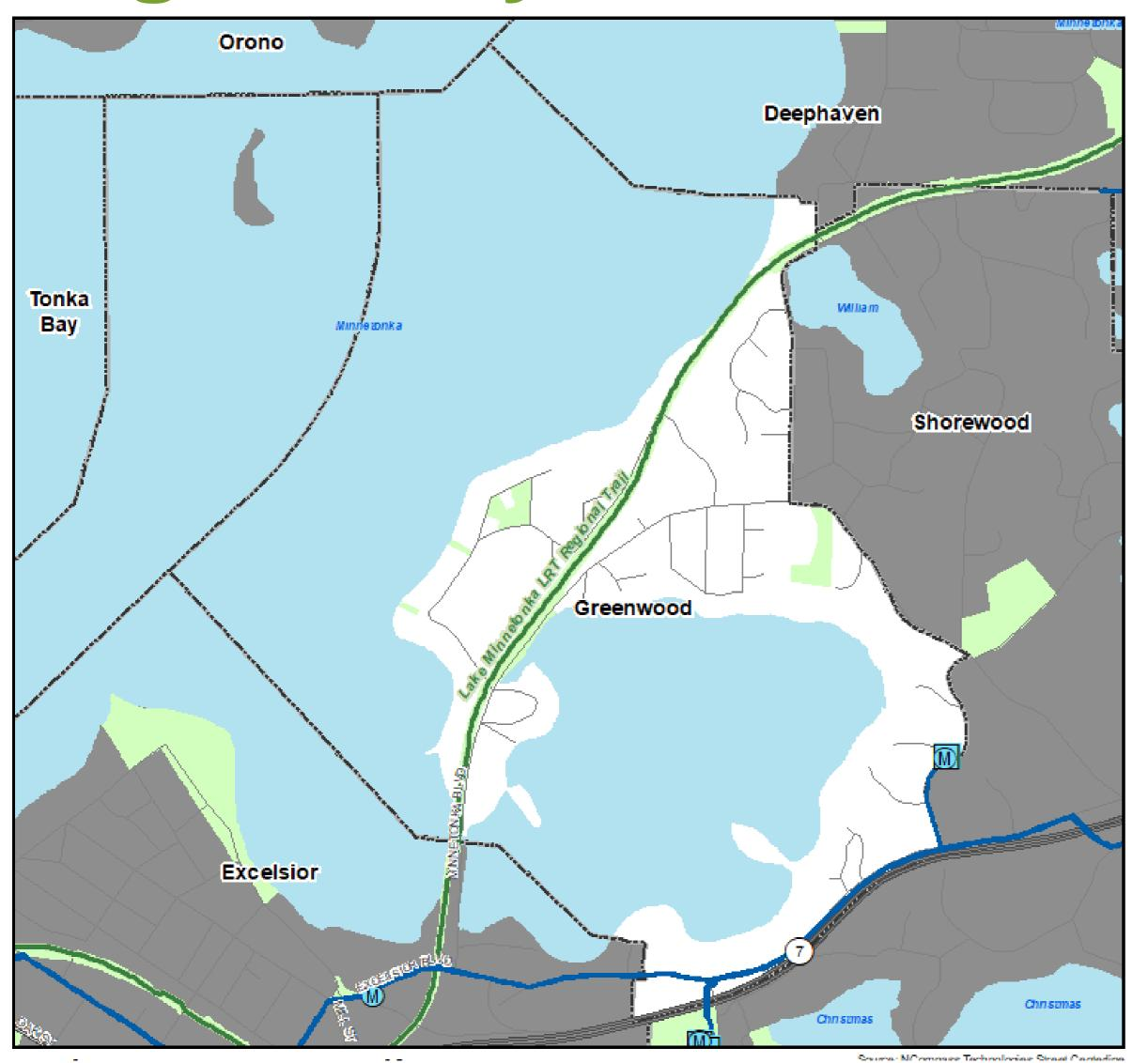
2040 Comprehensive Plan

September 3, 2019

Community Development Committee



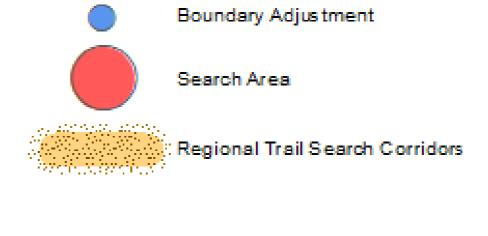
Regional Systems



Regional Systems



Regional Park Search Areas and Regional Trail Search Corridors

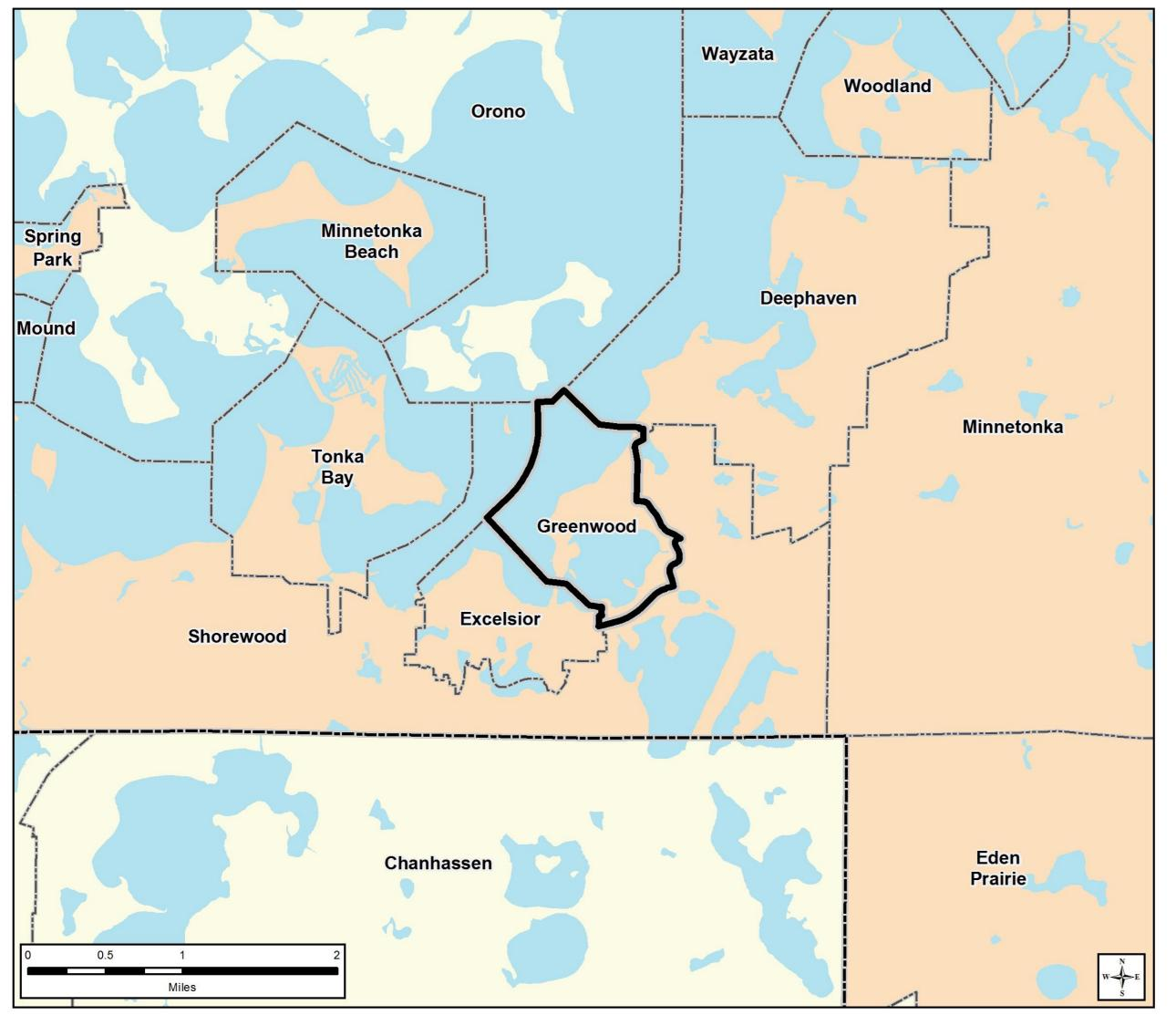



Local Streets
 Existing State Trails
 Other Parks, Preserves, Refuges and Natural Areas



^{*} Counties Transit Improvement Board (CTIB)

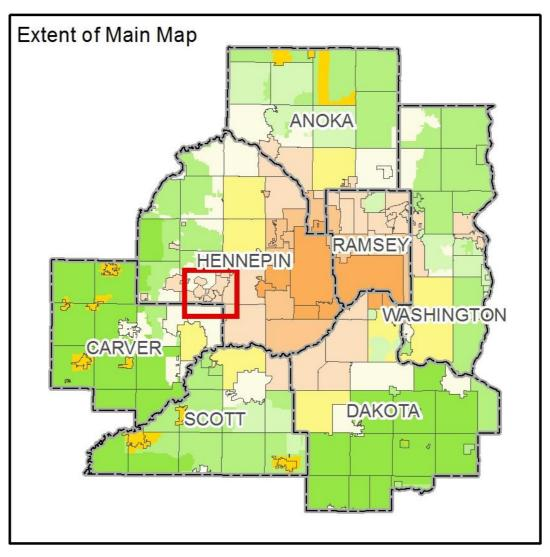
Community Designation





City and Township Boundaries

Lakes and Major Rivers





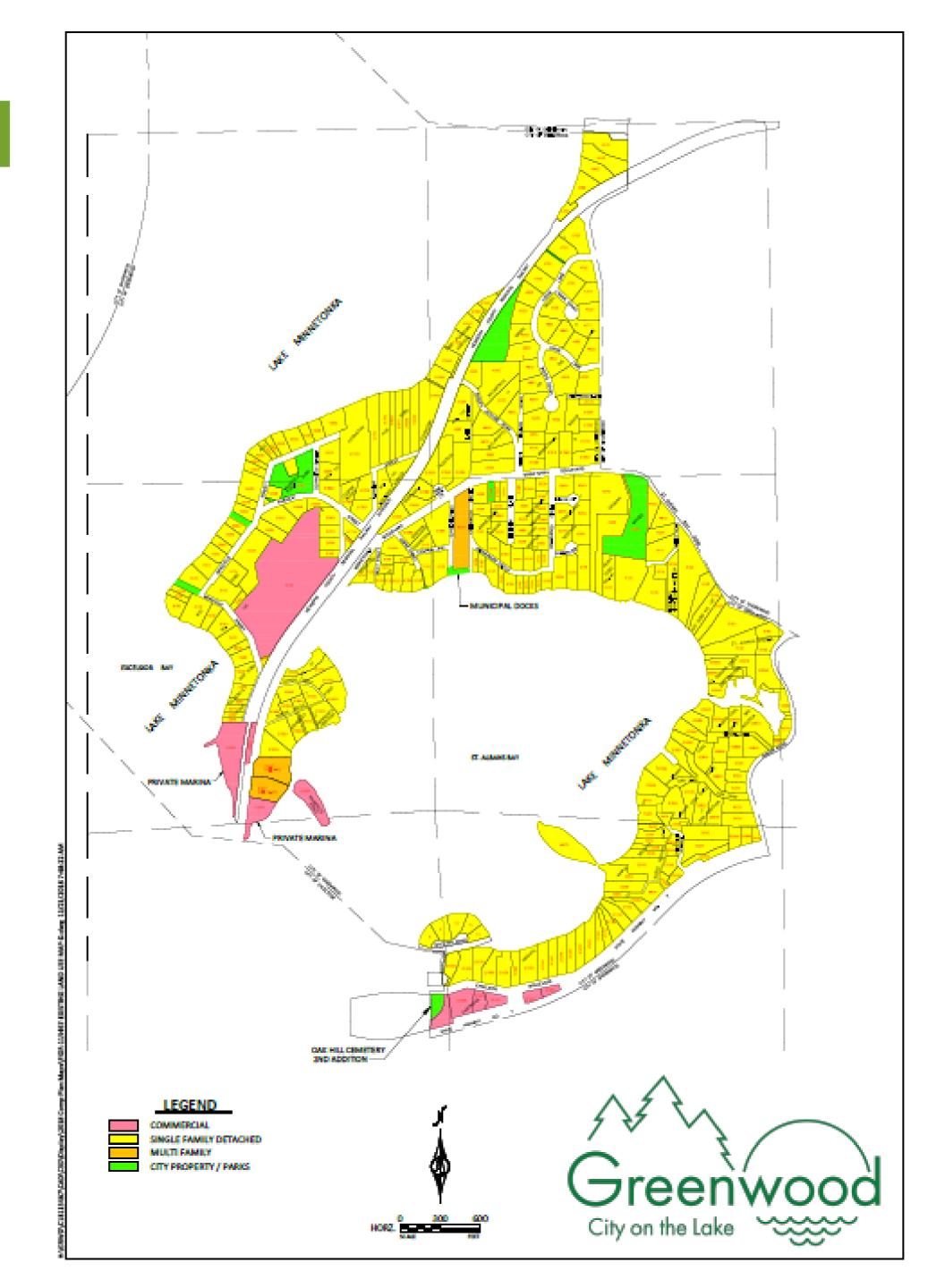
Forecasted Growth

Table 1. City of Greenwood Forecasts

	Census	Estimated 2017	Council Forecasts		
	2010		2020	2030	2040
Population	688	724	680	670	650
Households	290	306	300	300	300
Employment	82	155	110	120	130



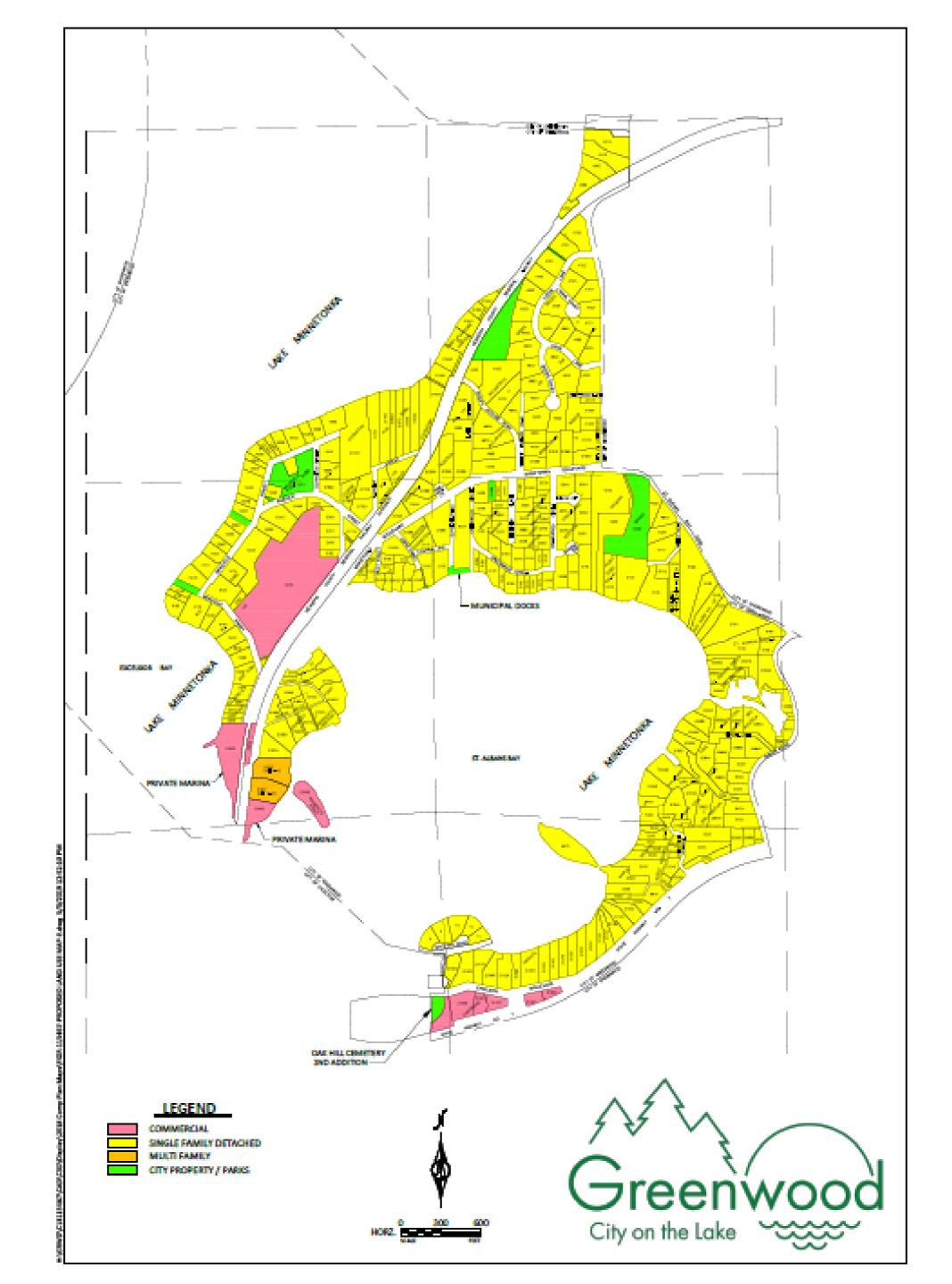
Existing Land Use





Planned Residential Density and

2040 Planned Land Use





Proposed Findings

That the Plan:

- Conforms to Metropolitan system plans
- Is consistent with Council policies for Forecasts, Housing, Water Supply, and Community and Subsurface Sewage Treatment Systems (SSTS)
- Is inconsistent with Council policies for Water Resources, Thrive MSP 2040 and Land Use
- Is compatible with the plans of adjacent local governmental units and affected jurisdictions



Meeting Schedule

- Environment Committee on Tuesday, September 10
- Metropolitan Council on Wednesday, September 25



Proposed Action

- Authorize the City of Greenwood to place its 2040 Comprehensive Plan into effect.
- Advise the City to:
 - Implement the advisory comments in the Review Record for Forecasts, Land Use and Water Supply.



Questions

