City of East Bethel – District 9

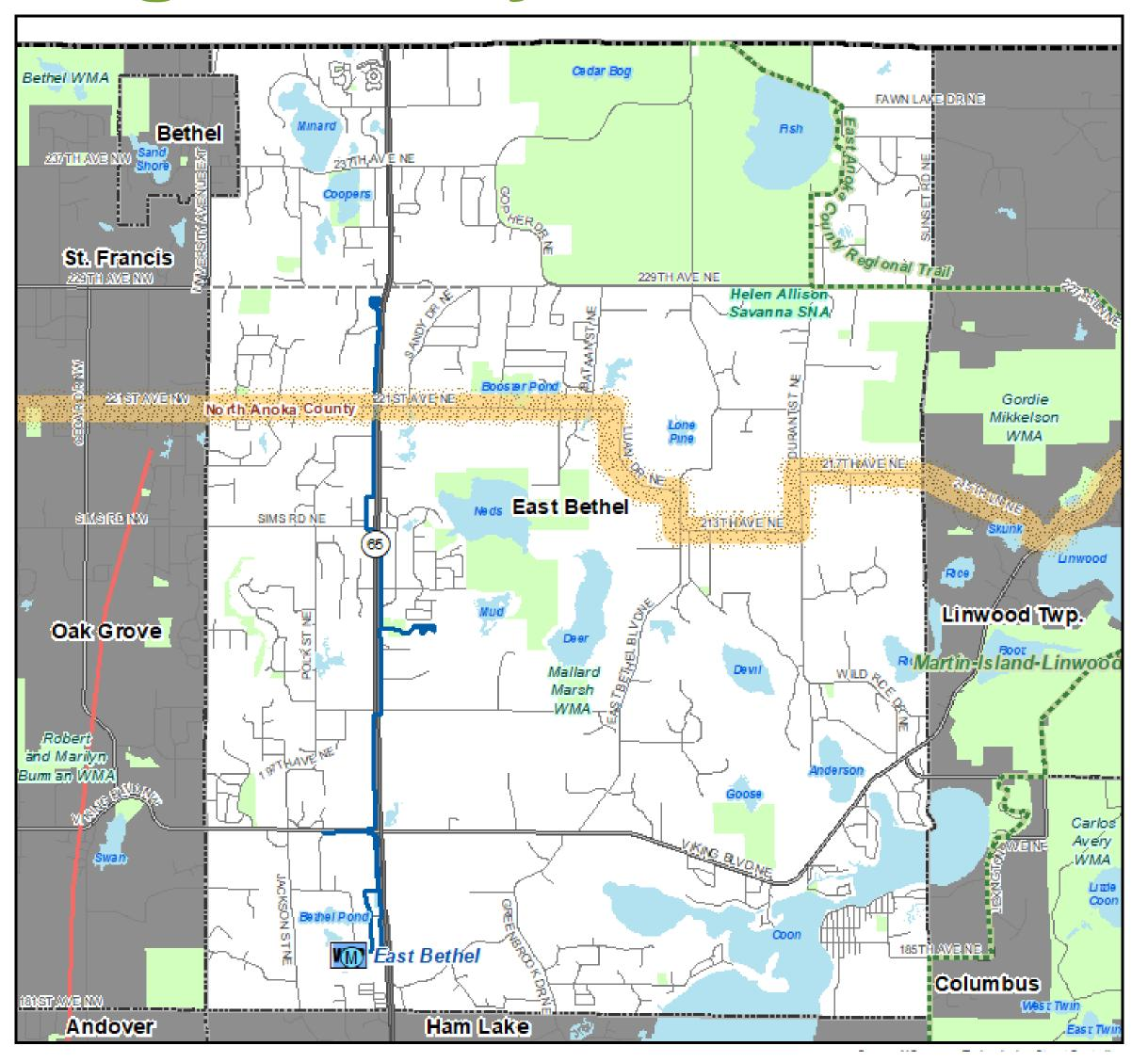
2040 Comprehensive Plan

November 2, 2020

Community Development Committee



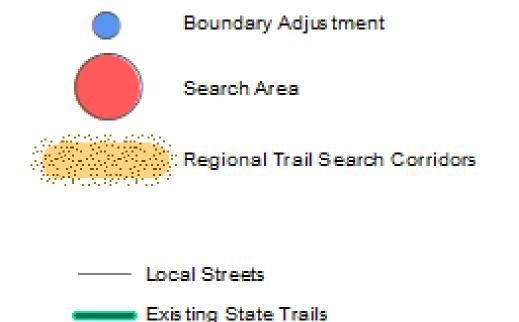
Regional Systems



Regional Systems

Recreation Open Space Transportation Transitways Regional Parks 2040 Transportation System Policy - adopted January 2015 Existing (Open to Public) Existing. In Master Plan (Not Open to Public) Planned Current Revenue Scenario //// Planned Units Planned Current Revenue Scenario -Regional Trails CTIB* Phase 1 Projects Potential Increased Revenue Scenario Existing (Open to Public) Existing (Not Open to Public) Regional Highway System ----- Planned Existing Principal Arterials Planned Principal Arterials Was tewater Existing Minor Arterials Meters ===== Planned Minor Arterials Lift Stations Existing Other Arterials MCES Interceptors ——— Planned Other Arterials MCES Treatment Plants

Regional Park Search Areas and Regional Trail Search Corridors



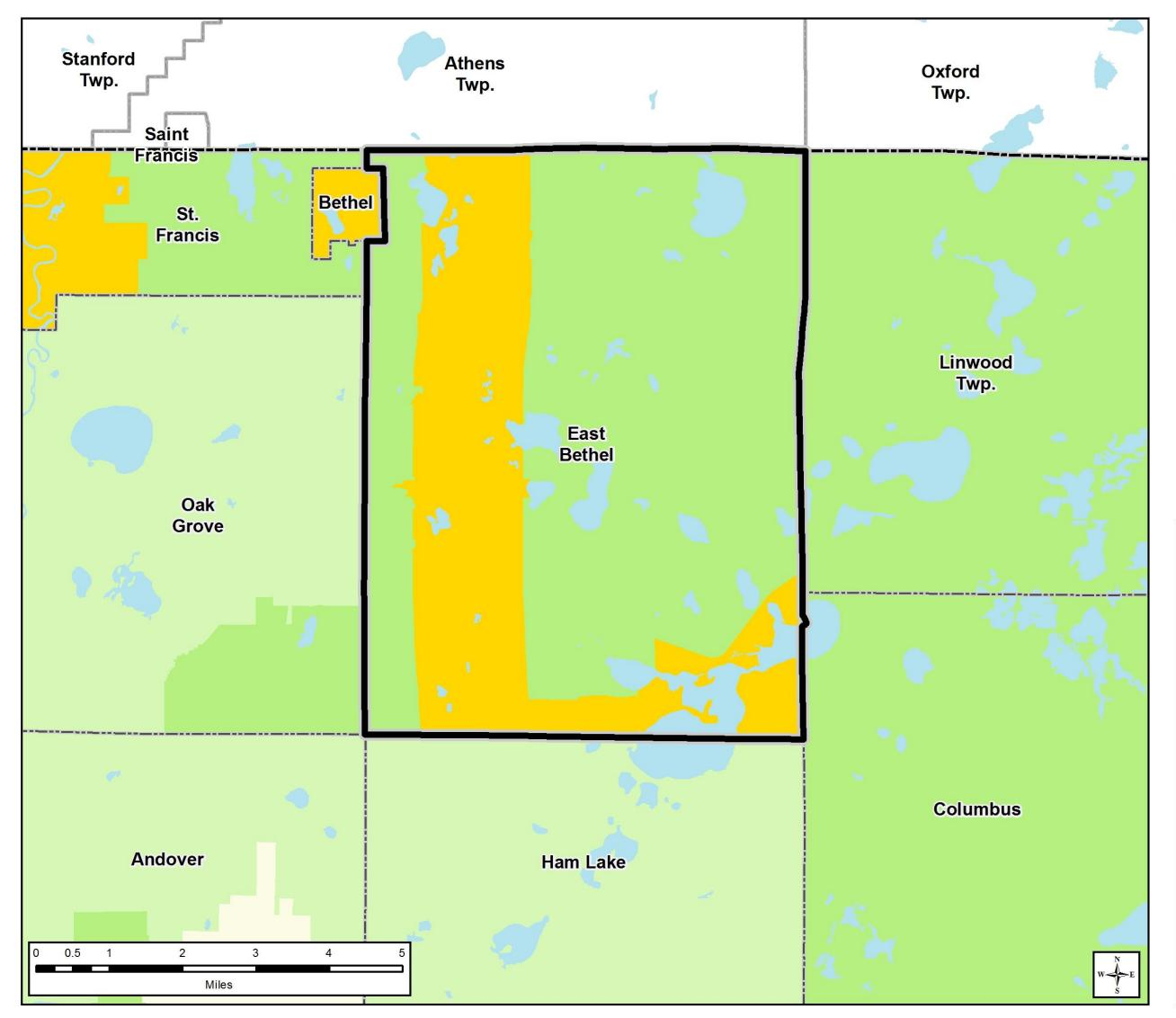
and Natural Areas

Other Parks, Preserves, Refuges

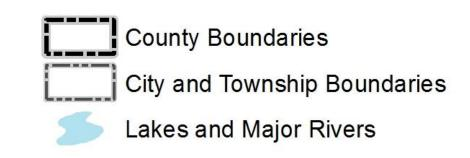


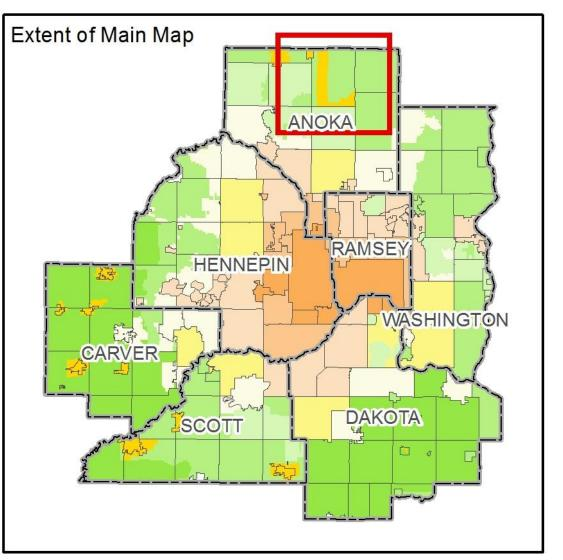
^{*} Counties Transit Improvement Board (CTIB)

Thrive MSP 2040 Community Designation



Community Designations Emerging Suburban Edge Outside Council planning authority Suburban Edge Agricultural Suburban Rural Residential Urban **Diversified Rural Urban Center**

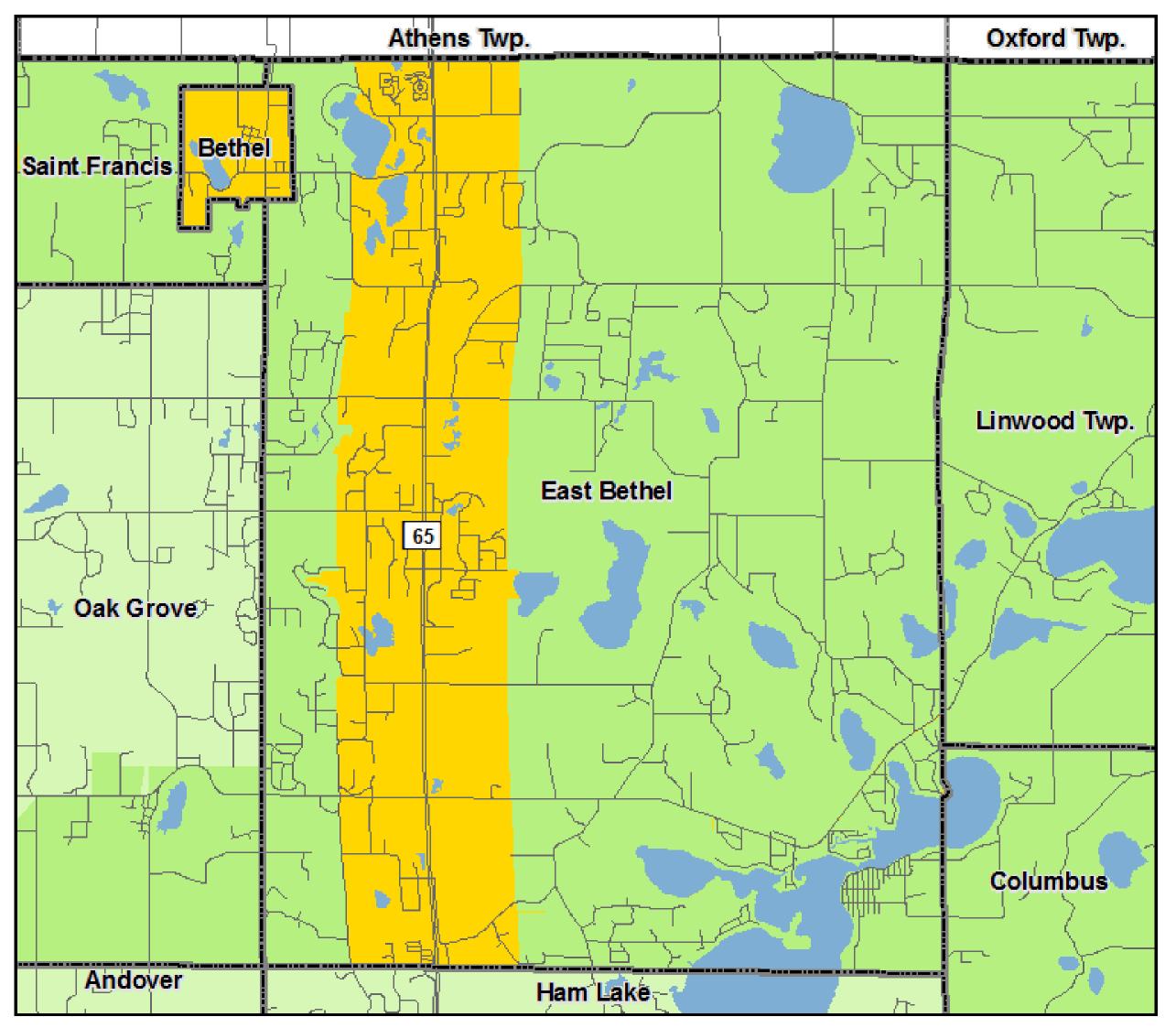




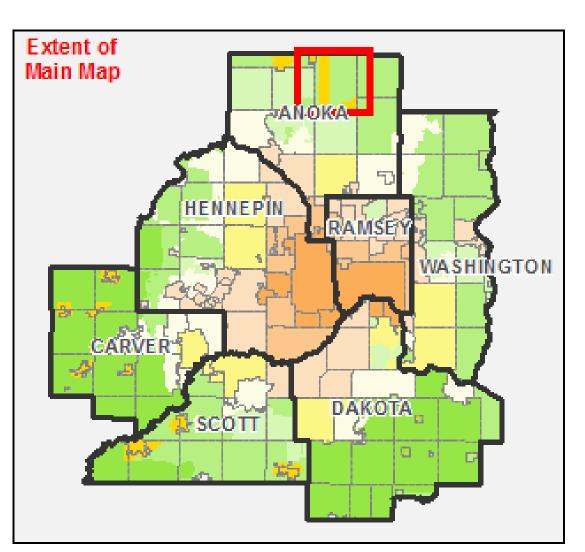
Rural Center



Revised Community Designation



ThriveMSP 2040 Community Designations Agricultural Rural Residential Diversified Rural Rural Center Emerging Suburban Edge Suburban Edge Suburban Urban Urban Urban Center



Ncompass Street Centerlines



Forecasted Growth

Table 1. City of East Bethel Forecasts

	Census	Estimated	Council Forecasts			
	2010	2018	2020	2030	2040	
Population	11,626	12,029	12,400	15,400	18,400	
Households	4,060	4,230	4,700	6,000	7,400	
Employment	1,123	1,342	1,700	1,950	2,200	



Planned Residential Density

Table 2. Planned Residential Density, City of East Bethel

2018-2040 Change

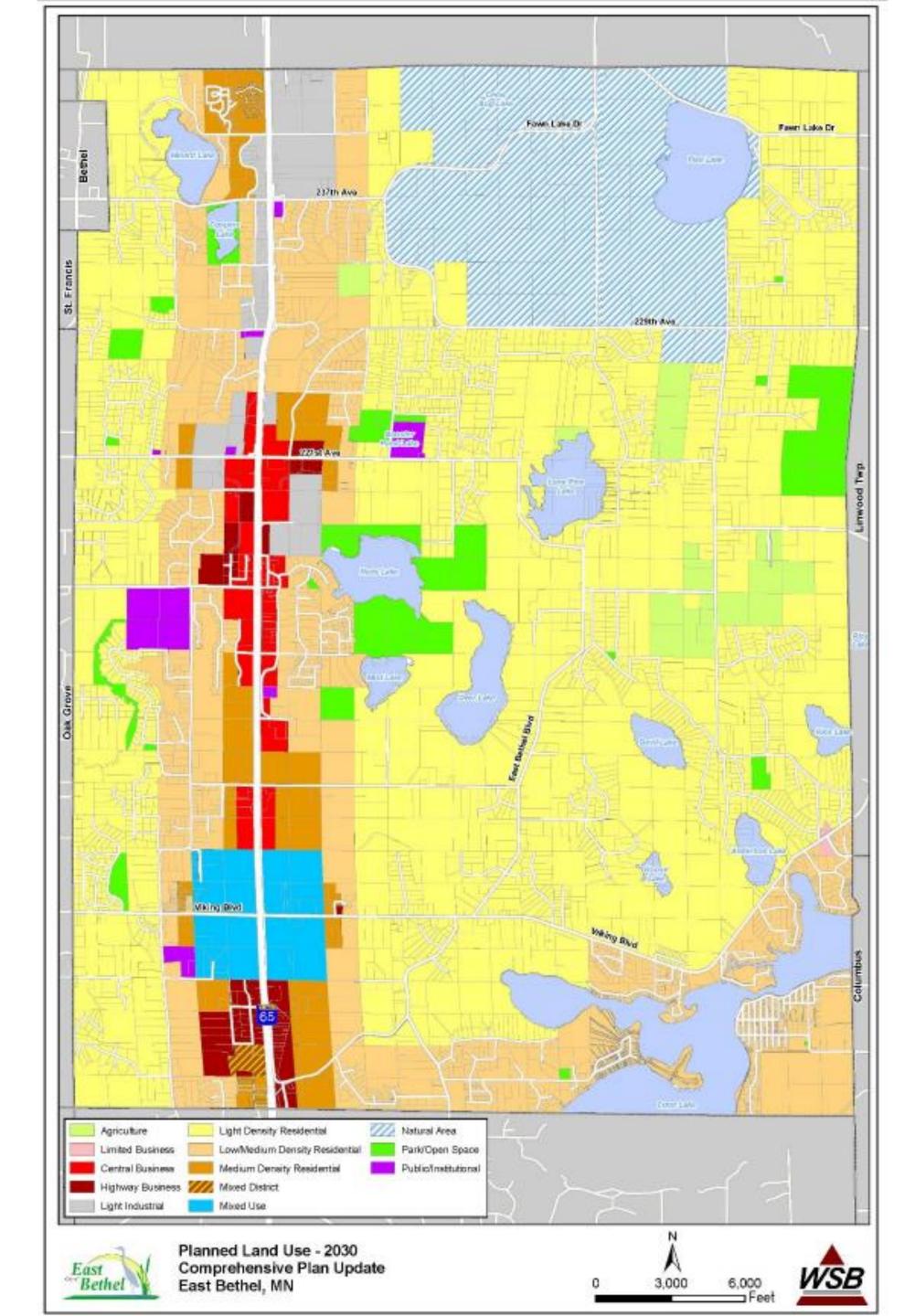
	Density				
Category	Min	Max	Net Acres	Min Units	Max Units
Low Density Residential	2.25	4	152.2	343	609
Medium Density Residential	4	12	212.4	850	2549
Mixed Use – Low Density Residential*	2.25	4	614.7	1383	2459
Mixed Use – High Density Residential**	12	30	63.6	763	1908
		TOTALS	1,042.9	3,338	7,525
		Overall Density		3.2	7.2

^{* 72.5%} Low Density Residential



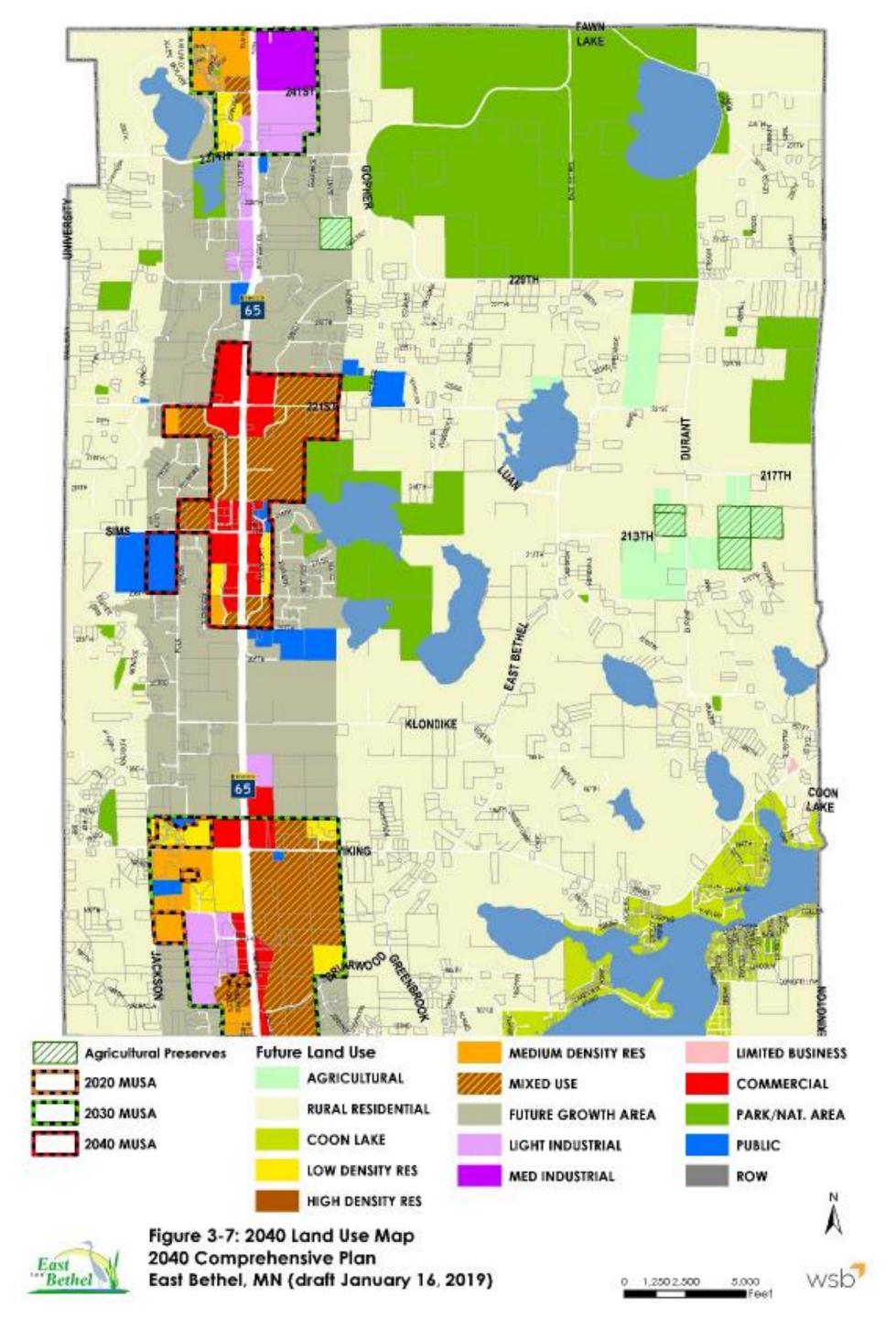
^{** 7.5%} High Density Residential

Existing 2030 Planned Land Use





2040 Planned Land Use





Proposed Findings

That the Plan:

- Conforms to Metropolitan system plans
- Consistent with Council policies, with the proposed change to community designation
- Compatible with the plans of adjacent local governmental units and affected jurisdictions



Meeting Schedule

- Environment Committee on Tuesday, November 10
- Metropolitan Council on Wednesday, November 18



Proposed Action

- Authorize the City of East Bethel to place its 2040 Comprehensive Plan into effect.
- Revise the Community Designation for the Southeastern portion of the City to Diversified Rural from Rural Center as shown in Figure 3 of the Review Record.
- Advise the City to:
 - When available, provide to the Council the dates the Watershed Management Organizations approved the final Local Water Management Plan and the date the City adopted the final Local Water Management Plan, and a copy of the final Local Water Management Plan if it differs from the draft version contained in the City's August 26, 2019 formal Plan submission.
 - Implement the advisory comments in the Review Record for Transportation, Wastewater,
 Water Resources, Land Use, and Water Supply.



Questions

