

# Metropolitan Council Update

June 26, 2019



# **Today's Topics**

- Construction Update
- Communications & Outreach





# **Construction Update**



# **Construction Meetings: Project Partners**

- Project partners (city/county/agencies) attend:
  - Pre-construction meetings
  - Weekly Progress meetings
  - Weekly Management of Traffic meetings
  - Weekly Utility Coordination meetings




# **Construction Activities: LMJV Activities**

- Preparing and submitting required submittals
- Field work
  - 30-day background vibration monitoring at CICA
  - Freight rail delivery
  - Clearing & grubbing at many locations
  - Trail closures:
    - Kenilworth Trail 3 years
    - Cedar Lake Trail 2 years



### **Installing Sheet Piles at Southwest Station Area**





EDEN PRAIRIE | MINNETONKA | EDINA | HOPKINS | ST. LOUIS PARK | MINNEAPOLIS

### **Demo at Southwest Station**





### **Clearing Near Eden Prairie Town Center**





### **Clearing and Site Prep at Golden Triangle Station**





EDEN PRAIRIE | MINNETONKA | EDINA | HOPKINS | ST. LOUIS PARK | MINNEAPOLIS

### **Installing Piles at Golden Triangle Station**






EDEN PRAIRIE | MINNETONKA | EDINA | HOPKINS | ST. LOUIS PARK | MINNEAPOLIS

### **Clearing and Grubbing at Feltl Road**





### **Temporary Parking at Hopkins Depot**





### **First Rails Delivered**





EDEN PRAIRIE | MINNETONKA | EDINA | HOPKINS | ST. LOUIS PARK | MINNEAPOLIS

# Established Detours: Cedar Lake Trail (Hopkins, St. Louis Park) and Kenilworth Trail (Minneapolis)





EDEN PRAIRIE | MINNETONKA | EDINA | HOPKINS | ST. LOUIS PARK | MINNEAPOLIS

### Vibration Monitoring at Calhoun Isles Condominium Association (CICA)







### **Tree Removal in Kenilworth Corridor**





EDEN PRAIRIE | MINNETONKA | EDINA | HOPKINS | ST. LOUIS PARK | MINNEAPOLIS

# Pier Protection Work at 394 and Cedar Lake

### Trail





EDEN PRAIRIE | MINNETONKA | EDINA | HOPKINS | ST. LOUIS PARK | MINNEAPOLIS

### **Temporary Concrete Batch Plant Linden Yards**





EDEN PRAIRIE | MINNETONKA | EDINA | HOPKINS | ST. LOUIS PARK | MINNEAPOLIS

# 2019 Look Ahead

- Heavy construction throughout the alignment focused on:
  - Utility relocations
  - Retaining walls
  - Bridges
  - Tunnels



# **Communications & Outreach Update**



EDEN PRAIRIE | MINNETONKA | EDINA | HOPKINS | ST. LOUIS PARK | MINNEAPOLIS

# **Construction Communications**

- Sign-up for weekly project construction updates at swlrt.org; sent out every Friday to your email and/or phone
- Follow us on
  - Twitter: @SouthwestLRT
  - Facebook: @MetropolitanCouncil
  - Instagram: @southwest\_Irt





- Learn more about the project: swlrt.org
  - Videos
  - Station renderings
  - Committee information



### **Digital Metrics: GovDelivery Monthly Highlight**

- April 26:
  - Sent: 8,256
  - Open: 2,931 (35%)
- May 31:
  - Sent: 15,402
  - Open: 6,328 (41%)
- June 21:
  - Sent: 15,502
  - Open 6,034 (39%)



#### Southwest LRT Construction Update May 31, 2019

Construction Update: May 31, 2019

Web: swirt.org

Twitter: @SouthwestLRT

Construction Hotline

For urgent Southwest LRT construction issues, please call the 24-hour hotline at 612-373-3933 for assistance. Call the hotline for problems such as blocked access to business or residential areas, improper traffic sign placement or parking issues. For general questions or comments about Southwest LRT, please contact your Community Outreach Coordinator. For emergencies, always call 911.

Corridor-wide Activities: Eden Prairie, Minnetonka, Hopkins, St. Louis Park, Minneapolis

Expect to see the following activities throughout the alignment as crews prepare for construction:

- Surveying and staking
- Erosion control
- Utility locates and potholing to pinpoint the exact location of underground utilities



# **Digital Metrics: SWLRT.ORG**

- January: 14,432
- February: 27,013
- March: 35,310
- April: 37,933
- May: 60,445

un de Challabara com N	cilorg/Transportation/Projects/Current-Pro		🎽 Southwest URT (@S 🚱 Methiet Portal 🔡 Apos 😚 Faithful Shepherd C 👩 Greater Goo	Q \$
	-			u me.
	About Us   News & Events	i   Data & Maps   Publications & Documents   Do	ing Business   Council Meetings   Contact Us   Employment	
	METROPOLITAN	communities 🔈 Parks 👻 transpor	TATION 🚓 WASTEWATER & WATER 🚓 HOUSING 🚓 PLANNING	
	SOUTHWEST LRT		IGHT RAIL TRANSIT	
	Project Facts	The Southwest Light Rail Transit (LRT) pr	oject (METRO Green Line Extension) will operate on a route from downtown	
	Community Outreach Coordinators	to Edina. The line will include 16 new stat	St. Louis Park, Hopkins, Minnetonka, and Eden Praine, passing in close proximity ons and will be part of an integrated system of transitways, including connections	
	Project Videos	estimated project cost of \$2.003 billion v	uter Rail line, many bus routes, and proposed future transitways. The total ill be funded by a mix of federal, county, state and local sources, with federal	
	Route and Stations	will continue along the METRO Green Line,	nt of the total. At Target Field Station in Minneapole, Green Line Extension trains providing one-seat rides to the University of Minnesota, State Capitol area and	
	Construction	downtown St. Paul. ENEWSLETTER / TEXT		
	Public Involvement	Subscribe to our newsletters, or text & em	al alens.	
	Jobs and Training	Email		
		Enter Email or Phone #	SIGN UP	
	Environmental	Critical Circles on Francisco		



# **Digital Metrics: Twitter**

Month	# of Tweets	Followers	Retweets	Likes	Mentions
January	1	842	0	0	0
Feburary	0	846	0	0	1
March	2	859	3	20	5
April	18	925	22	98	19
May	26	1,100	88	196	29



## **Construction 24-Hour Hotline**

- May 15: Established Construction hotline
- Signs placed at over 100 locations along the project corridor

Southwest Light Rail Transit Construction Hotline 612-373-3933 swlrt.org

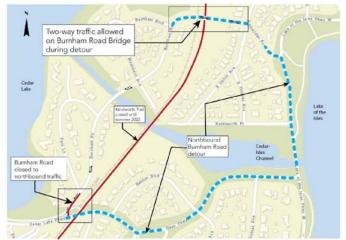


# **Community Outreach**

- Reaching out to property owners/neighborhoods to discuss access during construction
- Distributing information flyers in impacted areas about upcoming construction activity

#### **CONSTRUCTION BULLETIN**

Burnham Road Partial Closure at Cedar Lake Parkway Northbound Traffic Follow Detour



Description: As early as May 28, 2019, about 800 feet of the northbound lane of Burnham Road at Cedar Lake Parkway will be closed for approximately 30 days. The closure is needed to perform sanitary sewer and watermain work as part of the Southwest LRT Project. Southbound traffic on Burnham Road will be able to access Cedar Lake Parkway. Following this phase of work, a full closure of Burnham Road will be necessary to complete this work.

Detour Information: Follow Cedar Lake Parkway east to Dean Parkway, north on Lake of the Isles Parkway, continue to Sheridan Ave South. Traffic controlled two-way access via Burnham Road Bridge to Burnham Road, Park Lane and Washburn Avenue South.

24-Hour Construction Hotline: 612-373-3933 More Information: swlrt.org Twitter: @SouthwestLRT





# **Business Outreach**

- Meeting with business owners to discuss access during construction
- Developing content for customers, employees, suppliers
- Special signage







# **Upcoming Outreach Activities**

- Construction open houses in July
- Pop-up events along corridor
  - Trails
  - SouthWest Transit Station
- Participate in summer community events
- Neighborhood meetings



## **More Information**

Online:

www.SWLRT.org

Email: <u>SWLRT@metrotransit.org</u>

Twitter: @southwestIrt



