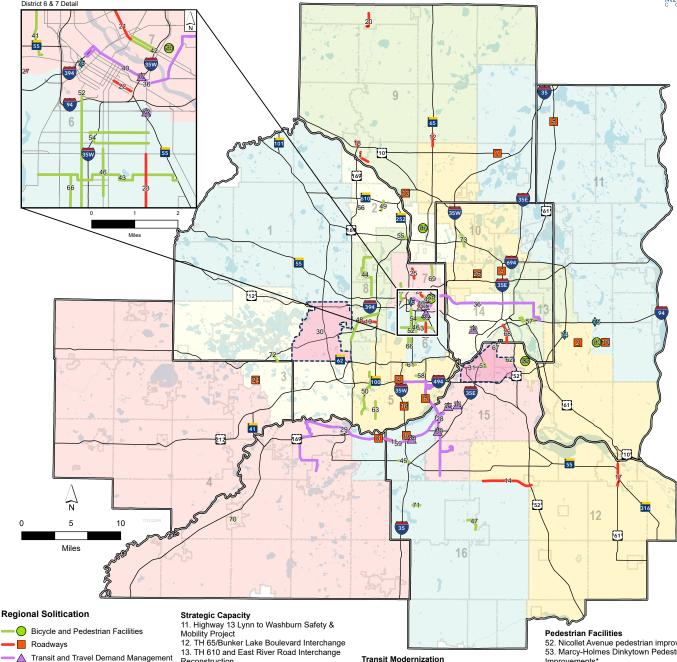
2024 Regional Solicitation Projects





Roadways

Transit and Travel Demand Management

Reference Layer

Minor Arterials Rivers & Lakes

Roadway Projects

Traffic Management Technologies 1. CSAH 1 (East River Road) Traffic

Management Technology Improvement Corridor Washington County Traffic Signal Battery
 Backup Systems

Spot Mobility and Safety

- 3. TH 13 and Quentin Ave Innovative Intersection
- 4. Little Canada Road and Country Drive Intersection
- 5. Highway 61 and County Road 50 Intersection 6. CSAH 1 and Old Cedar Avenue Intersection Safety Improvements
- 7. CSAH 14 and CSAH 23 Intersection Project 8. Roundabout at CSAH 32 (Cliff Road) and
- I-35W East Frontage Road 9. Richfield 76th Street and Knox Avenue Intersection Improvements
- 10. CSAH 16 and Settlers Ridge Parkway Intersection in the City of Woodbury

- 13. TH 610 and East River Road Interchange Reconstruction
- 14. CSAH 46 Expansion Safety and Mobility Project

Roadway Reconstruction and Modernization

- 15. Robert Street Reconstruction 16. Bloomington W 98th Street at I-35W Modernization Project
- 17. Hastings Highway 61 Modernization 18. TH 47 at BNSF Railroad Crossing
- 19. CSAH 5 (Minnetonka Blvd) Phase 2 Reconstruction Project
- 20. TH 47/St. Francis Blvd Modernization
- 21. University Avenue NE (TH 47) Complete Streets Project (Central Avenue NE to 9th Avenue
- 22. 7th St S Reconstruction and Modernization 23. CSAH 152 (Cedar Ave) Phase 2 Reconstruction Project
 24. TH 5 and TH 41 Intersection Modernization
- 25. CSAH 23 (Marshall St NE) Phase 2 Reconstruction Project

Bridges

26. Replacement of Bridge 62519, CR C (CSAH 23) over the Burlington Northern Sante Fe

27. Cedar Lake Road Bridge Replacement Over BNSF Railway

🔼 🛆 Transit Projects

Transit Expansion

- 28. MOA to MN Zoo Service
- 29. 4FUN Service Expansion
- 30. Metro Transit micro Minnetonka Expansion
- 31. Metro transit micro G Line Expansion
- *Funded by Active Transportation Sales Tax

Transit Modernization

- 32. Blue Line Franklin Ave Station Renovation
- 33. Burnsville Transit Station Mobility Hub
- 34. Eagan Transit Station Modernization
- 35. Eagan Bus Garage Modernization

Arterial Bus Rapid Transit 36. H Line

Transit Demand Management

- 37. Expanding Access to the Benefits of Electrified Transportation
- 38. Travel Training Program
- 39. Embracing East Metro Transit Expansions Through Events

Bike and Pedestrian Projects

Multiuse Trails and Bicycle Facilities 40. CSAH 152 (Washington Ave) Bikeway

- Project
 41. Northside Greenway Phase 2
- 42. University Avenue and 4th Street Separated Bicycle Facilities
- E/W 34th St Neighborhood Greenway 44. CP Rail Regional Trail: North Segment (New Construction)
- CSAH 42 Trail Gap Project*
- 46. CSAHs 33 and 35 (Park Ave and Portland Ave) Bikeway Project
- 47. North Creek Greenway Farmington*
 48. North Cedar Lake Regional Trail -
- Reconstruction 49. Shingle Creek Regional Trail -
- Reconstruction*

TH 149 Underpass

50. CP Rail Regional Trail - South Segment (New Construction/Reconstruction) 51. River to River Greenway Valley Park Trail &

- 52. Nicollet Avenue pedestrian improvements 53. Marcy-Holmes Dinkytown Pedestrian Improvements'
- 54. 26th St, 27th St, and 28th St pedestrian improvements'
- 55. Brooklyn Center High School Pedestrian Improvements*
- Blue Line Extension LRT Sidewalk Connections
- Saint Paul Gold Line Pedestrian Enhancement Richfield 73rd Street Sidewalk*
- Greenwood Drive Sidewalk
- Valley Creek Road Trail Gap* Richfield 64th Street Sidewalk*
- Lothenbach Avenue Sidewalk 63. Normandale Boulevard Pedestrian Improvements
- Safe Routes to School
- Fridley Safe Routes to School Improvements* Marie Avenue Safe Routes to School
- 66. Pleasant Ave Safe Routes to School Improvements
- 67. Butler Avenue (CR 4) School Safety
- Improvements
 68. West Side Safe Routes to School Pedestrian
- Improvements* 69. Hayes St & Ulysses St Safe Routes to School
- Sunset Drive Improvements*
- 185th Street Trail Project (Safe Routes to School)*
 CSAH 82 (Mill St) Safe Routes to School Project*
- 73. Old Highway 10 Trail Safe Routes to School

Improvements* Unique Projects

- 74. St Paul EV Carshare Vehicles for Evie and EV Spot Network
- 75. WashCo EV Carshare Gold Line BRT
- 76. Minneapolis Ramp A Mobility Hub

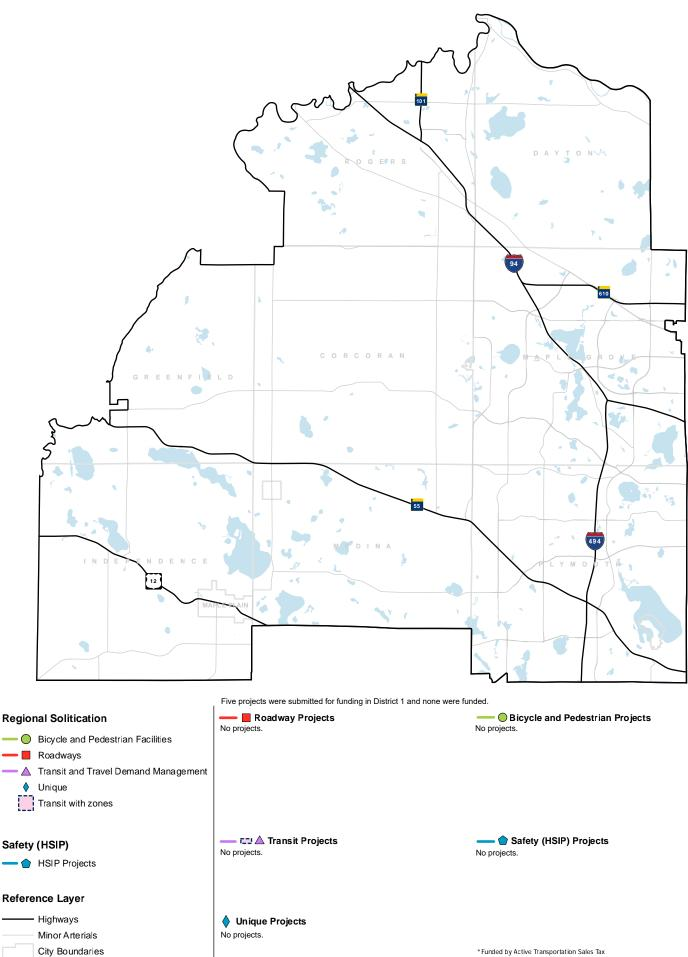
Council District 1 - Council Member Judy Johnson

Rivers and Major Lakes



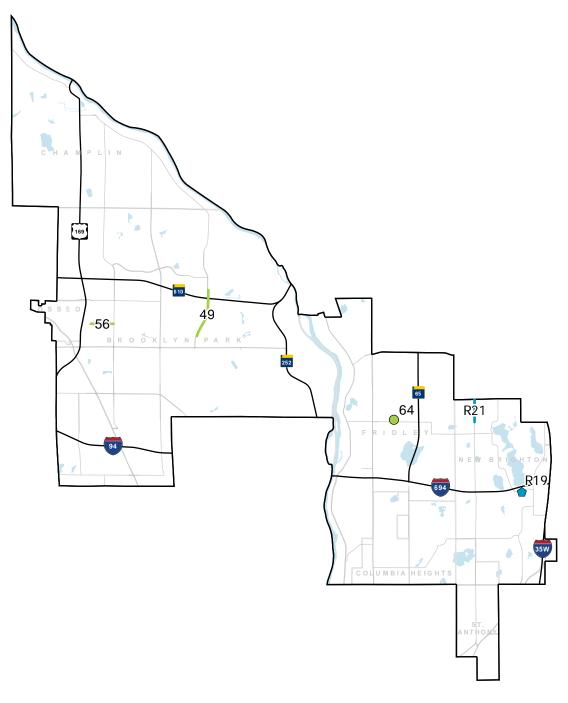
6

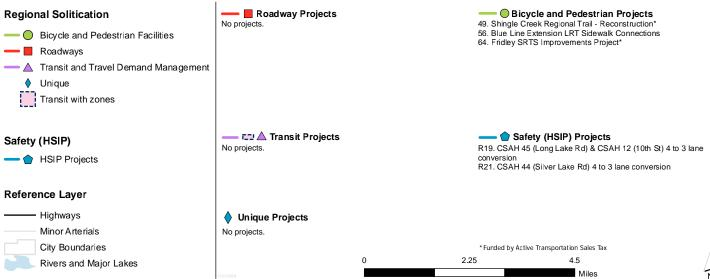
Miles



Council District 2 - Council Member Reva Chamblis

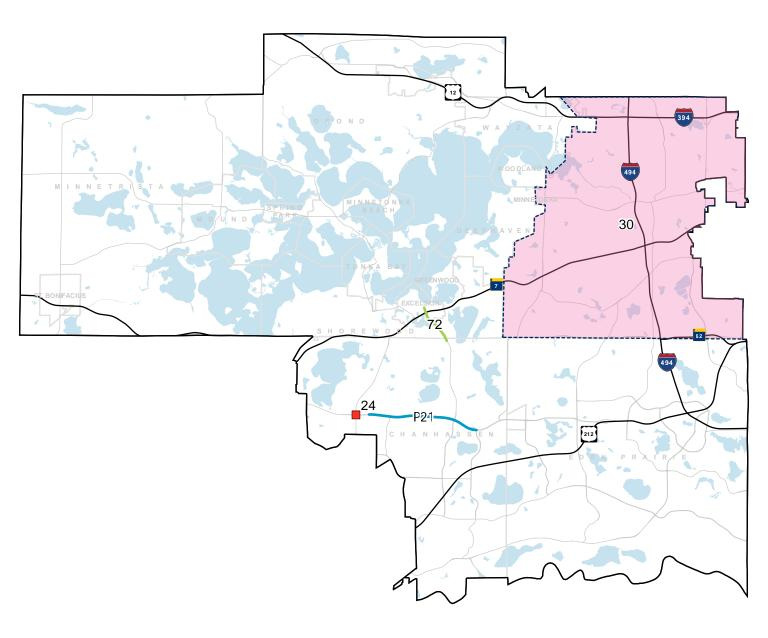







Council District 3 - Council Member Tyronne Carter

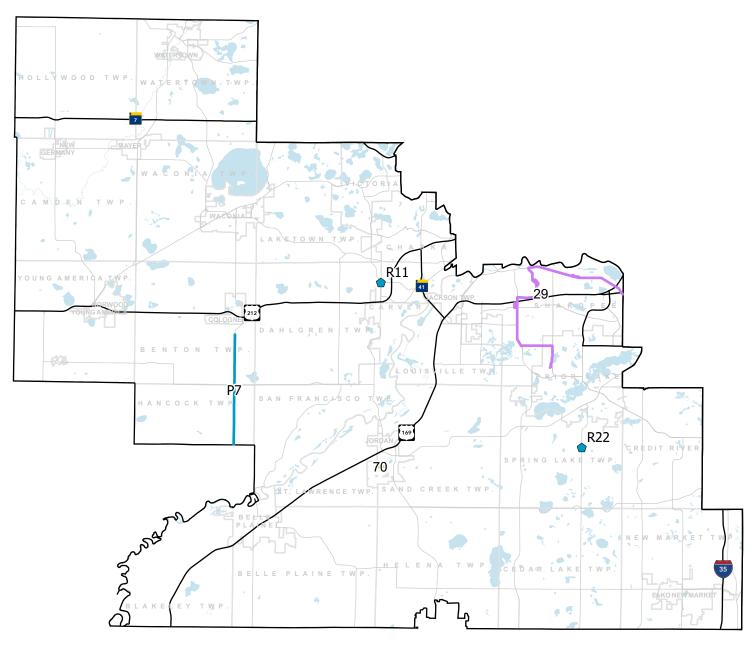


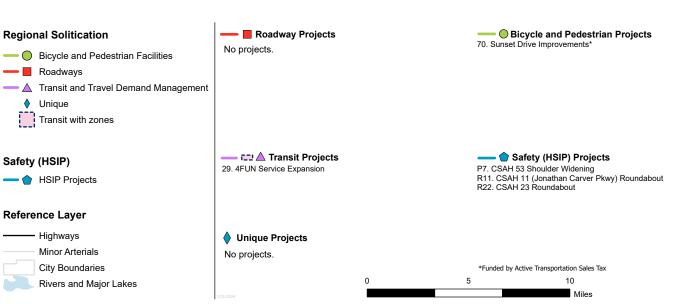




Council District 4 - Council Member Deb Barber



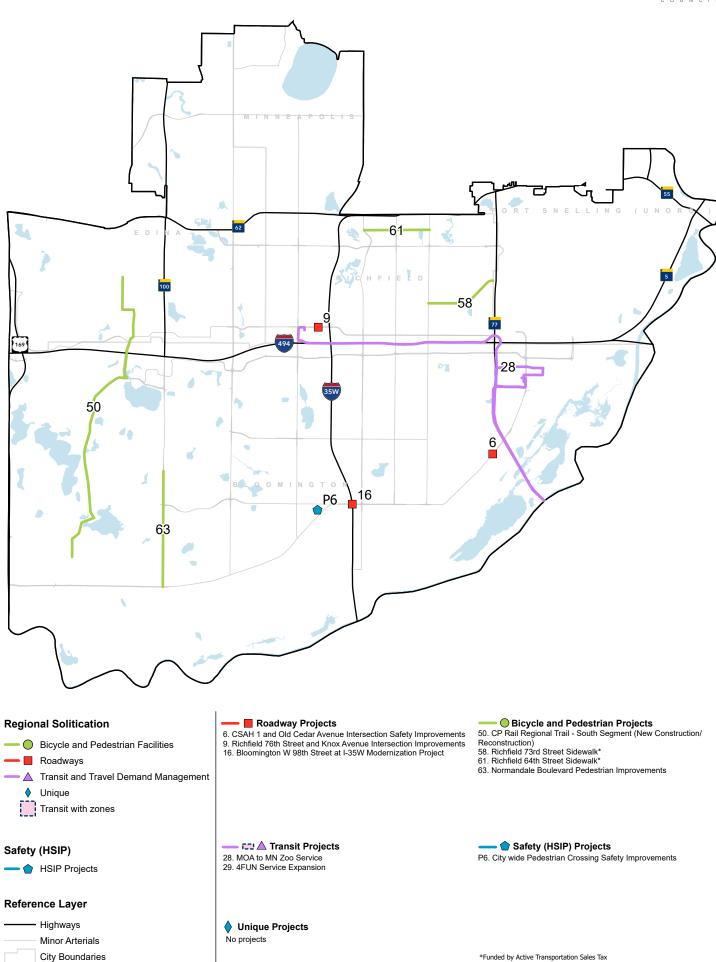




Council District 5 - Council Member John Pacheco Jr.

Rivers and Major Lakes





1.75

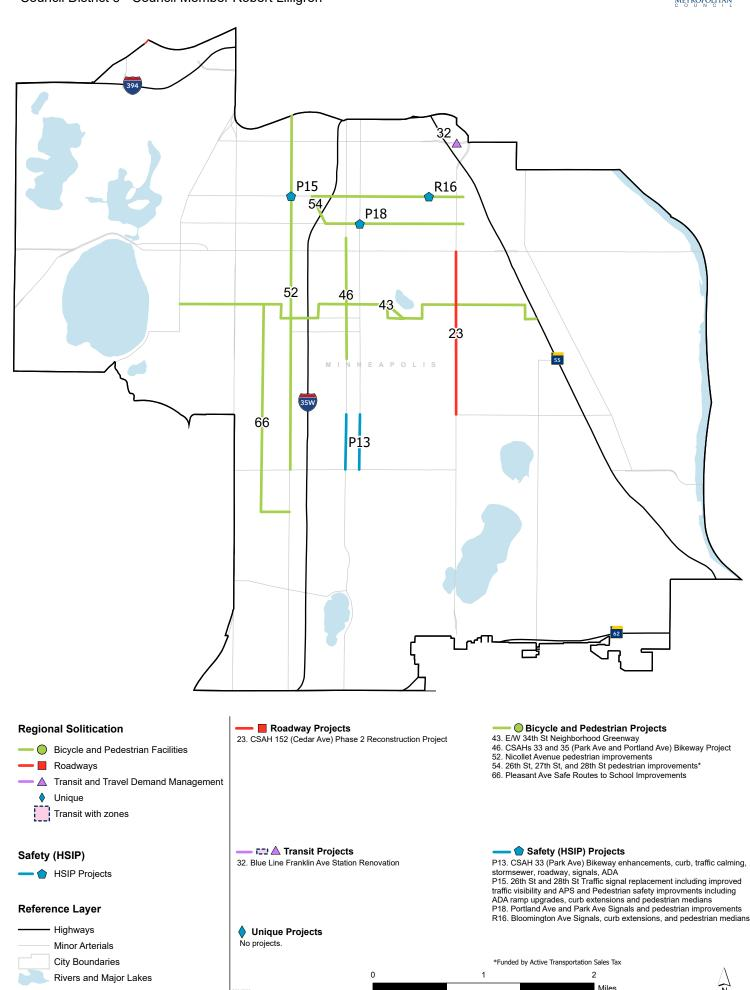
3.5

Miles

 $\frac{1}{N}$

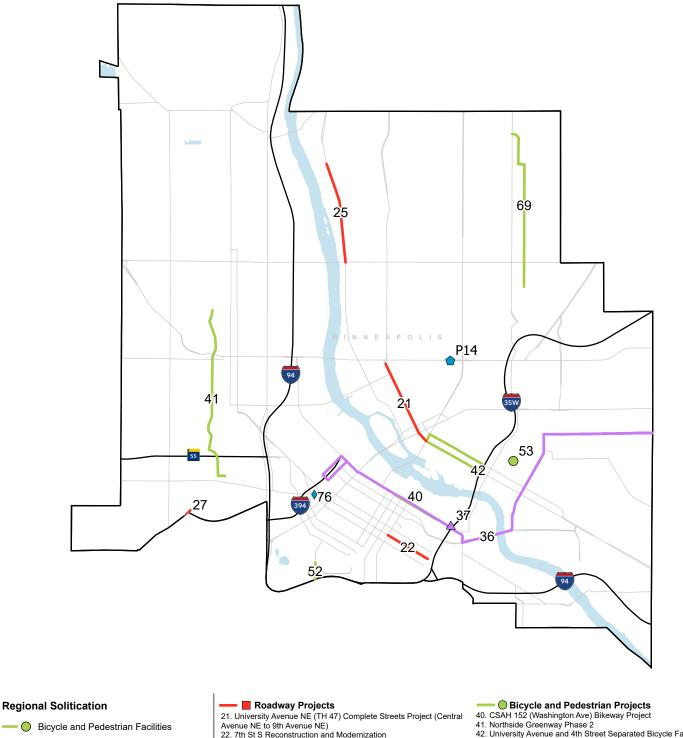
Council District 6 - Council Member Robert Lilligren





Council District 7 - Council Member Yassin Osman



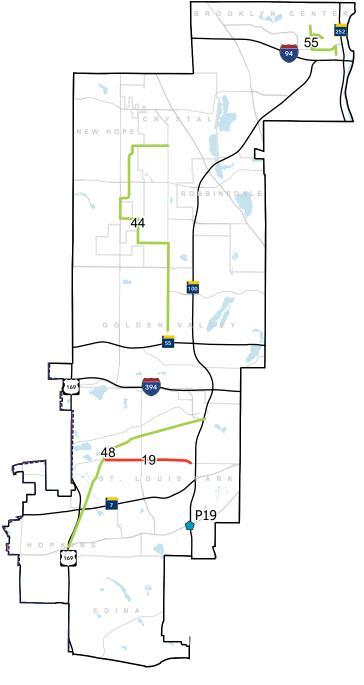


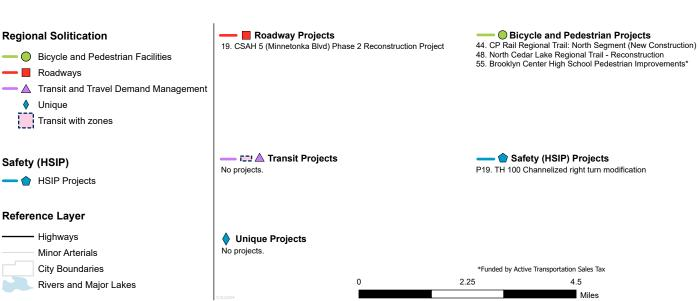
Bicycle and Pedestrian Facilities Avenue NE to 9th Avenue NE) 22. 7th St S Reconstruction and Modernization University Avenue and 4th Street Separated Bicycle Facilities Nicollet Avenue pedestrian improvements Marcy-Holmes Dinkytown Pedestrian Improvements* Roadways 25. CSAH 23 (Marshall St NE) Phase 2 Reconstruction Project 27. Cedar Lake Road Bridge Replacement Over BNSF Railway △ Transit and Travel Demand Management 69. Hayes St & Ulysses St Safe Routes to School Unique Transit with zones Safety (HSIP) Projects Transit Projects Safety (HSIP) P14. CSAH 66 (Broadway St NE) Traffic signal, ADA, 37. Expanding Access to the Benefits of Electrified Transportation HSIP Projects medians, and restriping Reference Layer - Highways Unique Projects 76. Minneapolis Ramp A Mobility Hub Minor Arterials City Boundaries *Funded by Active Transportation Sales Tax Rivers and Major Lakes

Miles

Council District 8 - Council Member Anjuli Cameron



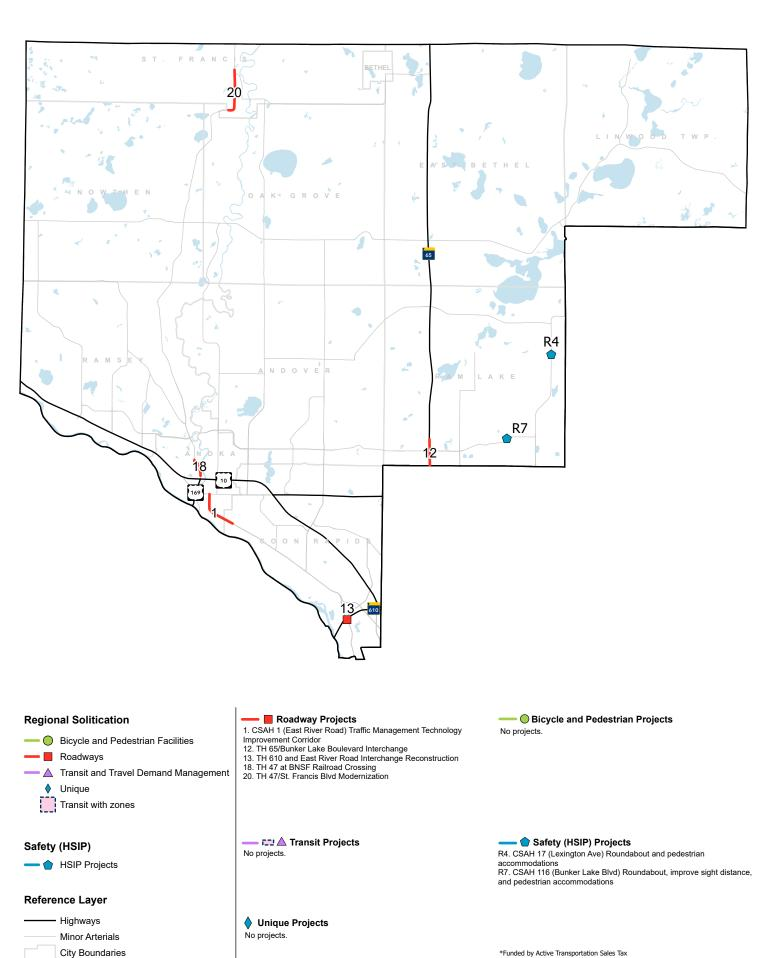




Council District 9 - Council Member Diego Morales

Rivers and Major Lakes



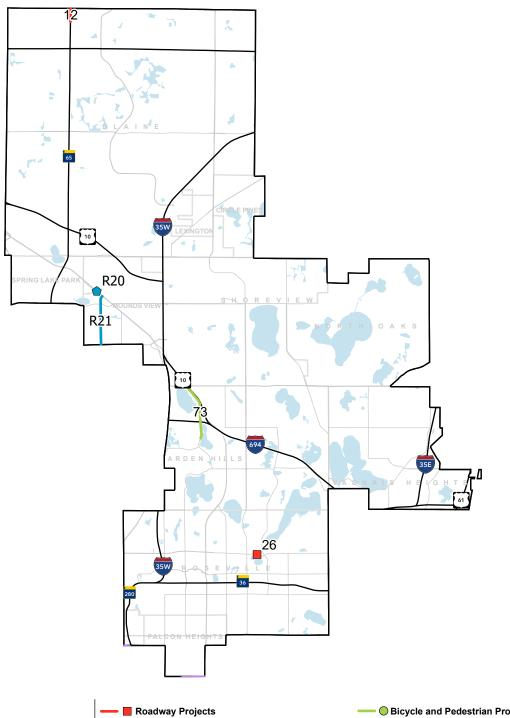



3.75

7.5

Council District 10 - Council Member Peter Lindstrom

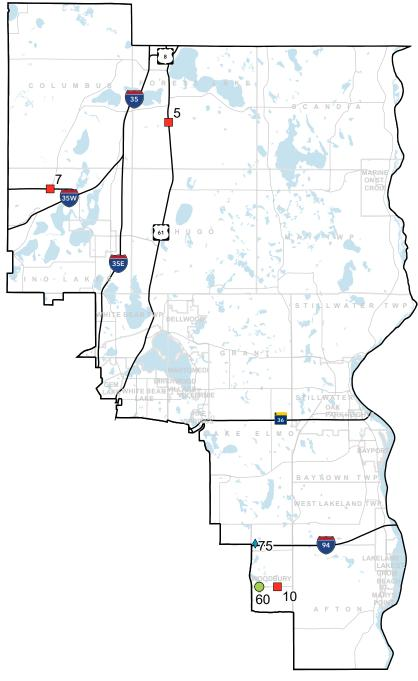







Council District 11 - Council Member Gail Cederberg







Transit with zones Safety (HSIP) HSIP Projects Reference Layer - Highways Minor Arterials City Boundaries Rivers and Major Lakes

Regional Solitication

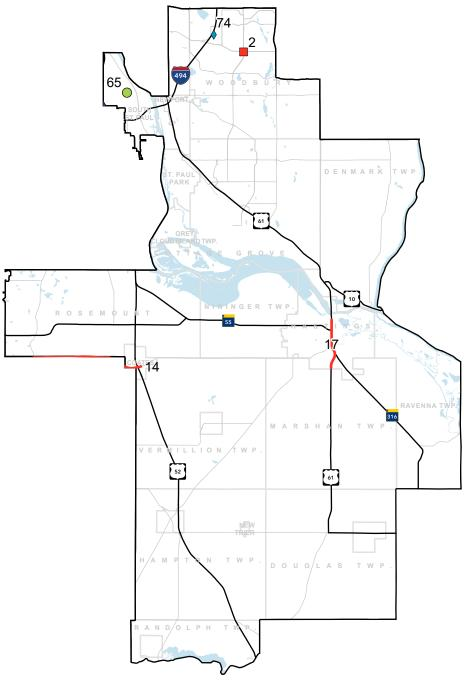
Roadways

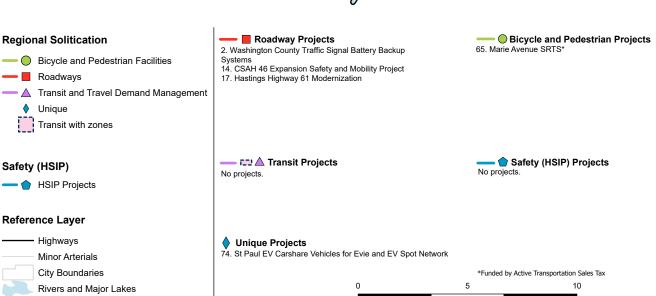
Unique

Bicycle and Pedestrian Facilities

Council District 12 - Council Member Susan Vento



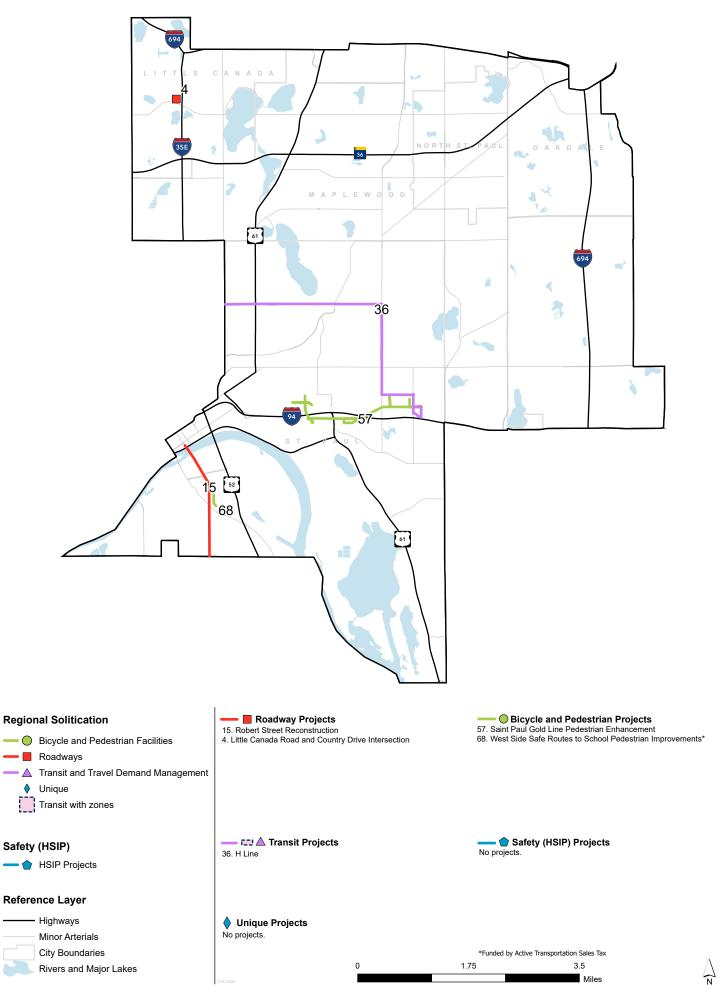




Miles

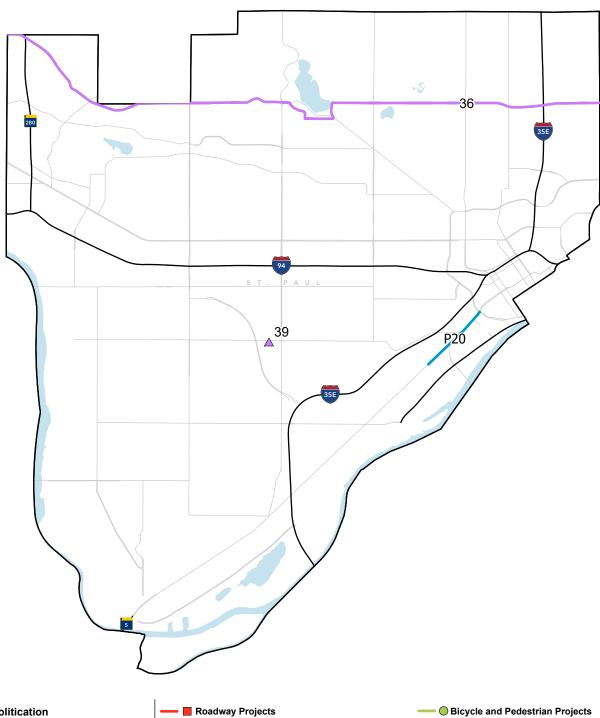
Council District 13 - Council Member Chai Lee






Council District 14 - Council Member Toni Carter



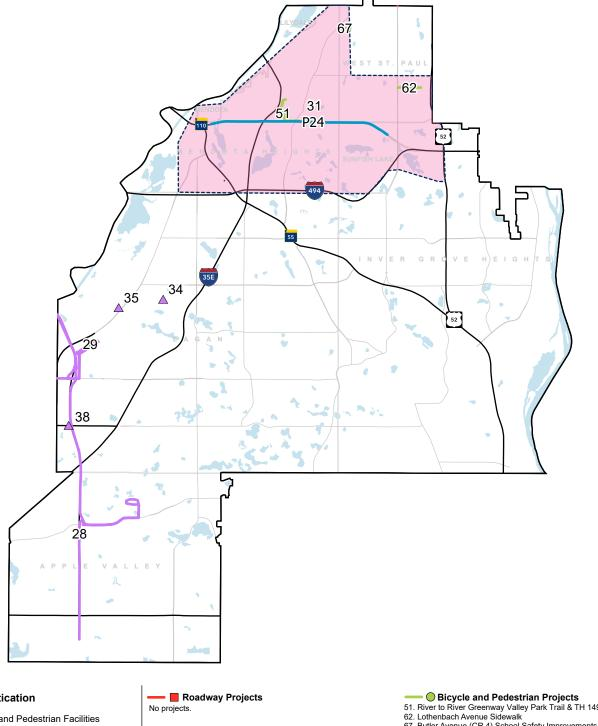


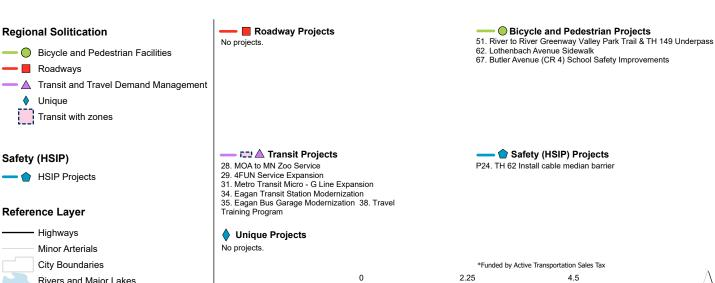


Council District 15 - Council Member Tenzin Dolkar

Rivers and Major Lakes







Council District 16 - Council Member Wendy Wulff

Regional Solitication

Roadways

Unique

HSIP Projects

Minor Arterials City Boundaries

Safety (HSIP)

Reference Layer - Highways



