Park Acquisition Opportunity Fund, Rush Creek Regional Trail (McCartney), Three Rivers Park District

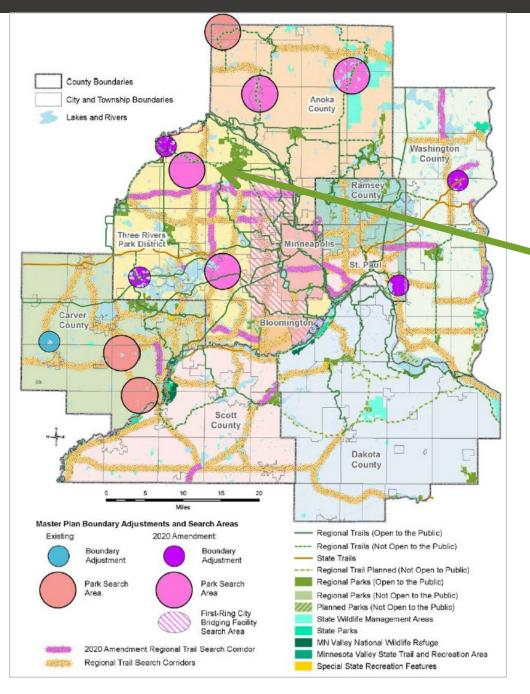
Business Item 2024-52
Metropolitan Parks and Open Space Commission

Jessica Lee



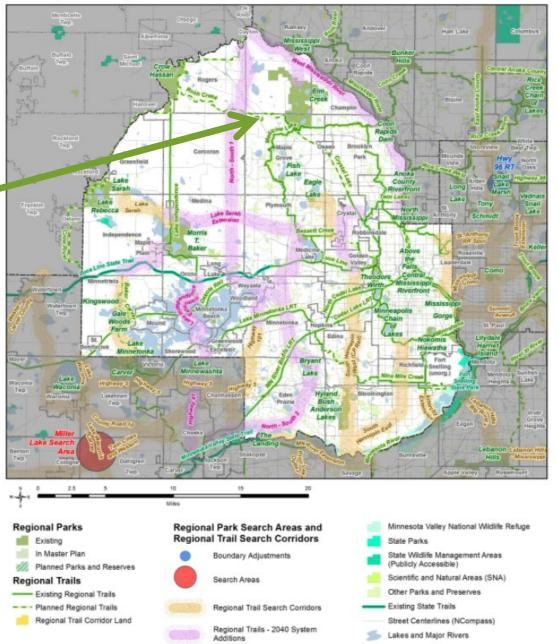


Regional Parks System Plan Map



Rush Creek Regional Trail

Regional Parks System Hennepin County



Rush Creek Regional Trail



ThreeRivers PARK DISTRICT McCartney Pro Rush Creek

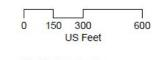
McCartney Property Acquisition

Rush Creek Regional Trail





ThreeRivers



Planning Department Revised Date: 2/27/2024

his map is for general reference only. his is not a legal document and it is provided without warranty. Jeta represented in this map is from a venety of sources, and is dynathe user acknowledges and accepts these terms.

Rush Creek Regional Trail Greenway Corridor





Metropolitan Council

Project Cost

• Appraised value: \$842,500

Purchase price: \$842,500

Total acquisition cost: \$961,105

Total grant amount: \$720,829

Three Rivers Park District match: \$240,276








Rationale for recommendation

Consistent with:

- The 2040 Regional Parks Policy Plan;
- The Parks and Trails Legacy Fund
- The Environment and Natural Resources Trust Fund
- The Rush Creek Regional Trail long-range plan; and
- Three Rivers Park District is within it's \$1.7 million per fiscal year limit for the PTLF and ENRTF Park Acquisition Opportunity Funds.





Recommendations

That the Metropolitan Council:

- 1. Approve a grant of up to \$720,829 from the Park Acquisition Opportunity Fund to Three Rivers Park District to acquire an 8.7-acre parcel located at 10775 Fernbrook Lane North in Maple Grove, MN, for the Rush Creek Regional Trail.
- 2. Authorize the Executive Director of Community Development to execute the grant agreement and restrictive covenant on behalf of the Council.