

CHAPTER 9 AVIATION INVESTMENT DIRECTION AND PLAN

This Update does not take into consideration the COVID-19 (coronavirus) outbreak and its impacts on the aviation system. Understanding the short- and long-term impacts is very important and requires a future analysis on the system, finances and operations of regional airports when more information is known and the trends better understood

It is already clear that many of the most important revenue sources for airports and airlines will see, at a minimum, severe near-term shortfalls, and in the longer-term growth rates may be different than what has been anticipated. Decreases in business and recreation air travel are affecting important airline and airport revenue sources.

The federal government has passed legislation to help the airline industry, but the potential impacts of the legislation will not be known for some time. The analysis of the financial impact of COVID-19 on the regional aviation system is a major, future planning activity for the region and is included in the Chapter 13 work program. The results of this analysis will be incorporated as an amendment to this plan or potentially, as part of the next regular plan adoption.

Introduction

Aviation connects the Twin Cities region to the rest of the nation and the world beyond. Although federal law does not require that a region's long-range transportation plan include an aviation element, state law defines aviation as a metropolitan system and requires the Metropolitan Council to prepare an aviation system plan.

Minnesota state law (473.145) directs the Metropolitan Council to prepare a metropolitan development guide that addresses "... the necessity for and location of airports..." More specifically, Minnesota Statutes 473.146, subd. 3.8 requires the Metropolitan Council to adopt a long-range comprehensive transportation policy Plan that includes "a long-range assessment of air transportation trends and factors that may affect airport development in the metropolitan area and policies and strategies that will ensure a comprehensive, coordinated, and timely investigation and evaluation of alternatives for airport development."

The Twin Cities Regional Aviation System is a well developed aviation system that requires continued protection, maintenance, and enhancements to support the Twin Cities economy and transportation infrastructure. The Twin Cities region is served by one major airport with commercial air service – Minneapolis-St. Paul International Airport – and eight reliever airports for general aviation, business and recreational users. Two seaplane bases are also parts of the system. The airports are classified according to their role within the regional aviation system as a major, intermediate, minor or special purpose facility. Most of the system airports are part of the National Plan of Integrated Airports (NPIAS), which makes them eligible for federal and state funding. However, state funding is not contingent on being in the NPIAS.

MSP International Airport, as a hub serving the Upper Midwest, handled over 37 million passengers, nearly 413,000 aircraft operations and approximately 207,000 metric tons of cargo in 2016. The relievers handled approximately 375,000 aircraft operations in 2016. The regional system of airports serves the metropolitan area well; long-term comprehensive plans for all of the individual airports are updated periodically to detail specific needs for preservation and expansion. These plans need to be consistent with system policies and plans, but they also inform future system planning.

The Existing Aviation System

Air transportation provides a national and global reach for the fast movement of people and timesensitive freight, offering significant advantages for long-distance travel and transport. It differs from other metro systems since its users are primarily going to, or coming from, destinations outside the metropolitan area, rather than traveling within the region.

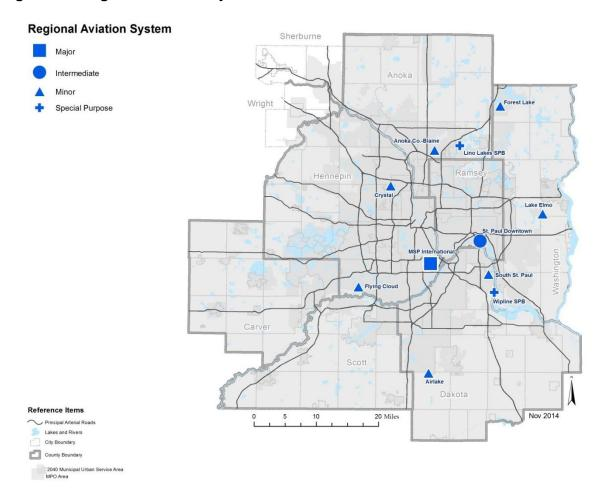


Figure 9-1: Regional Aviation System

Because of airports' unique role in interstate commerce, the federal government has significant influence on aviation. Airports are locally owned and sponsored but must meet federal development and operational certification. Air traffic control is a federally operated service provided in federally controlled airspace.

The federal budget impacts the local air-traffic-control tower system. The regional aviation system has both FAA-operated and contracted towers. The federal Air Traffic Control Towers (ATCT) are operated by the FAA and staffed with federal employees, and there are non-federal towers staffed by contract employees working for a management company approved by the FAA. STP, FCM, MIC and MSP are federal towers. Only ANE has a contract tower. In the upcoming years, there will more than likely be continued budget debates about the FAA reauthorization cycle, but bilateral support for the contract tower program was strong and it is anticipated that the program will again be fully funded.

Ground Access to the Aviation System

Accessibility, both by air and ground, is important for air transportation efficiency. Ground access to MSP is provided from State Highways 5 and 77, and I-494, and via two stations on the Blue Line LRT.

The interchange at I-494 and 34th Avenue was rebuilt in 2013 to improve roadway access to Terminal 2. Pedestrian and bicycle access is provided via 34th Avenue to Terminal 2, where bikers and pedestrians can also board free LRT service to access Terminal 1. Overall growth, at both the national and regional level, is expected to continue fueling future travel demand and increase current levels of both commercial airport and urban roadway congestion.

The regional system of reliever airports is geographically spaced throughout the area to conveniently serve urban development, population, and employment patterns and maximize economic benefits. Ground access to the reliever airports in the system is adequate at this time.

Roles and Responsibilities

Aviation roles and responsibilities vary between various levels of government. Federal, state, regional and local units include the Federal Aviation Administration (FAA) of the U.S. Department of Transportation (US DOT), MnDOT's Office of Aeronautics, the Metropolitan Council, Metropolitan Airports Commission (which owns most of the system airports) and other airport owners/operators, such as the Cities of South St. Paul and Forest Lake. The role of the federal government in aviation is especially worth noting, as it is significantly different from the federal role in other transportation modes like transit and highways, where it is primarily the funder of facilities owned and operated by others.

Federal Aviation Administration - a division of US DOT

- Provides design standards for all public airports developed with federal funds
- Prioritizes planning and investments funded under the Airport Improvement Program
- Regulates civil aviation activities within national airspace, including navigation and air traffic control
- Prepares national airports and airspace plans
- Licenses pilots
- · Certifies aircraft
- Approves airport plans and environmental mitigation programs.
- Designs and administers regulations on aviation industries including unmanned aircraft systems (UASs).

MnDOT - Office of Aeronautics

- Plans and supports a statewide system of airports and navigational aids
- Registers aircraft and licenses airports and aviation businesses
- Constructs and operates airport system and infrastructure improvements including maintenance of ground-based navigation aids and weather observations systems
- Manages state and federal grants for construction, improvement, maintenance and operations of public airports
- Trains and educates pilots, airport personnel, aviation professionals and the public

 Provides financial resources and technical assistance to local units of government for compliance with state and federal laws/rules and coordination with the Federal Aviation Administration.

Metropolitan Council

- Prepares a guide for the orderly and economic development, private and public, of the Twin Cities area
- Prepares and maintains a regional aviation system plan
- Reviews MAC's airport, environmental and capital plans/programs
- Reviews community plans and public/private projects for compatibility with regional airports and aviation policies
- Provides coordination, funding and technical assistance for planning activities.

Metropolitan Airports Commission

- Promotes aviation
- Owns the major and most reliever airports in metro area
- Operates those airports on a day-to-day basis
- Prepares plans and implements projects for individual airports under its jurisdiction

The Metropolitan Airports Commission was established by the state to operate the region's airports in the 1940s, long before the establishment of the Metropolitan Council in 1967. Minn. Stat. Chapter 473 (https://www.revisor.mn.gov/statutes/?id=473) contain further detail on roles for both Metropolitan Council and Metropolitan Airports Commission.

Other airport owners/operators – South St. Paul owns and operates another reliever airport in the region. South St. Paul is a long-established municipal airport. Forest Lake Airport is not considered an FAA reliever airport, the facility was started as a private airport with turf runway, which has been paved since the last policy plan and is has been a public airport since 1998. Two private special-purpose airports (private seaplane bases) remain in the region.

Airport Classifications, System Role, and Function

All airports are subject to the rules of airspace sovereignty and federal government controls. airports in the metropolitan and state system are part of the National Plan of Integrated Airport Systems, and are classified according to their role and function in the particular system. The only public airport in the region that is not apart of NPAIS is Forest Lake airport. Forest Lake is working on being included in the NPAIS for the next transportation plan update. The role and function of an airport within the overall system is an important policy and technical step in the aviation planning process.

While a region typically has only one or two commercial service airports, a series of reliever airports geographically distributed around the region is needed to provide facilities that relieve demand for smaller planes to use the larger commercial airports. General aviation users are encouraged to use the

reliever airports, and facilities at those airports are intended to attract these users away from Minneapolis-Saint Paul International Airport.

Airports in the Twin Cities Regional Airport System are classified by a number of different methods. Table 9-1 summarizes the roles of the various airports in the region under each system.

- At a national level, many of these airports are classified in the FAA's National Plan of Integrated Airport Systems (NPIAS).
- Minnesota has a state level classification method, applied to all system airports in the state, as
 defined in Commissioner's Order Number 605, Order Amending the Airport System of the State
 of Minnesota, December 5, 2012. State plans usually include more airports than the national
 plan.
- The Metropolitan Council uses a separate system in this Regional Aviation System Plan to reflect metropolitan region airport considerations, and certain state laws reflect this regional classification terminology.

Table 9-1: Airport Classifications

Airport	Federal NPIAS	State	Regional
MSP International	Commercial Service - Primary	Key	Major
Saint Paul Downtown	National - Reliever	Key	Intermediate
Flying Cloud	National - Reliever	Key	Minor
Anoka County-Blaine	Regional - Reliever	Key	Minor
Crystal	Regional - Reliever	Intermediate	Minor
Lake Elmo	Regional - Reliever	Intermediate	Minor
Airlake	Regional - Reliever	Intermediate	Minor
South St. Paul	Regional - Reliever	Intermediate	Minor
Forest Lake	N/A	Intermediate	Minor

Source: Federal Aviation Administration, 2017, Met Council, 2016

Periodic re-evaluation is necessary to see if the system has the right type of airports, in locations providing the right type and level of services in a cost-effective and compatible manner.

The main driver of growth in general aviation, consists of the an expanding very light business jet sector, existing larger-scale corporate business aircraft fleet and increasing fractional ownership. Thus, plans and investments have gone forward at Saint Paul Downtown, Anoka County-Blaine, and Flying Cloud airports that upgrade capabilities for the business users. Continued emphasis on business jet aircraft at these minor/intermediate airports is recognized in the airport's designated role and investment needs.

In 2009 a regional aviation system technical report was completed that included aviation forecasts and a review of all categories, including a peer review of the role and number of reliever airports in this region against similar metropolitan areas. The analysis concluded that no changes are necessary to regional airport classifications or system roles. Table 9-2 summarizes the characteristics of the various airports in the regional system.

Table 9-2: Existing Functional and Operational Characteristics/Classification of Metro Region Airport System Facilities

Functional Characteristics

Operational Characteristics

Compatibility Area

Facility Classification	System Role	Users Accommodated	Air - Service Access Provided	Primary Runway Length	Instrumentation Capability	Compatibility Considerations
Major Airport						
MSP International	Commercial Air	Scheduled Passenger &	International,	8,001 - 12,000 ft,	Precision	Airport Compatibility
	Service Hub	Cargo, Charter, Air Taxi,	National, Multi-State,	Paved		Area requirements for
		Corporate, G.A., Military	Regional			airport system
						functioning:
Intermediate Airport						Regional Airspace
						Protection
Saint Paul Downtown	Business Jet Reliever	Air Charter, Air Taxi,	Intl., National, Multi-	5,001 - 8,000 ft,	Precision	Airport Airspace land
		Business Jet , Military, G.A.	State, Regional	Paved		use safety zoning
Minor Airport				Land Use Guidelines		
						for Aircraft Noise
Anoka CoBlaine	Business Jet Reliever	Air Taxi, Business Jet	Nat'l./Multi-State	5,000 ft, Paved	Precision	Local Infrastructure
						and Services
Flying Cloud	Business Jet Reliever	Air Taxi, Business Jet	Nat'l./Multi-State	5,000 ft, Paved	Precision	Sewer Service
Airlake	G.A. Reliever	Rec./Training/Business	Multi-State/State	4,098 ft, Paved	Precision	 Water Service
South Saint Paul	G.A. Reliever	Rec./Training/Business	Multi-State/State	4,002 ft, Paved	Non-Precision	 Storm Water
Crystal	G.A. Reliever	Rec./Training/Business	Multi-State/State	3,263 ft, Paved	Non-Precision	 Road Access
Lake Elmo	G.A. Reliever	Rec./Training/Business	Multi-State/State	2,850 ft, Paved	Non-Precision	Police-Fire
Forest Lake	Recreational/Business	Recreational/Training	State, Regional	2, 700 ft. Paved	Visual	 Non-Aviation Uses
Special Purpose						
Surfside Seaplane	Recreational/	Rec./Training/Per. Bus.	Multi-State/State	6,500 ft Water	Visual	
Base	Business					
Wipline Seaplane	Recreational/	Training/Business	Nat'l/Multi-State	8,000 ft Water	Visual	Variable by Facility
Base	Business					
Hospital Heliports	Emergency Services	Business	State, Regional	Variable	Variable	

^{*}Airport Compatibility Area is defined as a radius area 3 nautical miles and 6 nautical miles off the existing and planned runways of the nearest system airport; within 3 nautical miles it addresses general land use compatibility issues, and out to 6nm it also addresses sanitary landfills, and wind-generation facilities

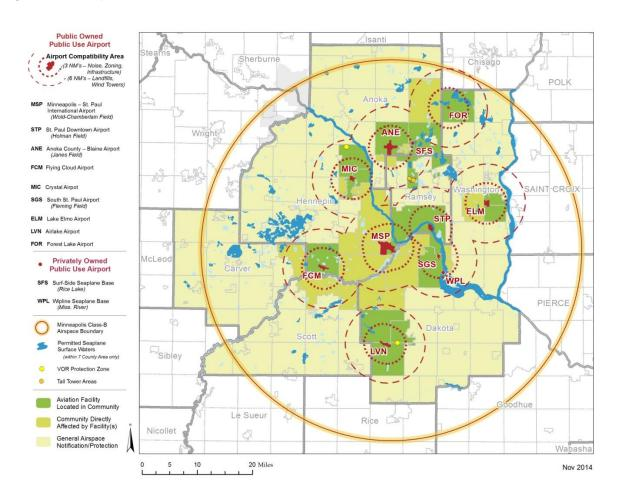
Source: Met Council, 2017.

Airport Service Areas

Accessibility, both by air and ground access to the airport, is important to efficient use of air transportation. While the region has only one major commercial airport, the regional system of minor airports reflects the region's geographic distribution of urban development, population and employment patterns to maximize economic benefits.

Thrive MSP 2040 provides forecasts for when and where growth is likely to occur, including type and density of development. The region is well served by a geographically dispersed pattern of long-established minor airports. Airport service areas have been identified for the major, intermediate and minor system airports, shown in Figure 9-2. These service areas are based upon a 3 nautical mile radius from the airport for noise, zoning and infrastructure land use compatibility. The 6 nautical mile radius is to prohibit new landfills, and wind tower. Based on Thrive forecasts, no new general aviation airports are proposed. Public airports in the collar counties would provide future capacity for growing areas on the edge of the seven-county region.

Figure 9-2: Airport Service Areas



Airport Capacity

Capacity of the regional aviation system is usually determined by several interrelated components: the airspace structure and facilities, airport airside facilities, airport landside facilities and aircraft mix.

Airside Capacity

Airside facilities include runways, taxiways, and aprons for the movement and parking of aircraft. The capacity of an airport's airside facilities usually refers to the number of gates and parking aprons at the major and intermediate airports, and the number of hangar spaces and transient apron/tie-down spaces at the other minor airports. Airside capacity is determined by various factors including prevailing wind, orientation of runways to the winds and to each other if multiple runways, number and type of taxiways, mix of aircraft using the airport, operational characteristics of the based aircraft, and weather conditions. The FAA has established a definition of general airport capacity called the annual service volume (ASV) that takes these variables into account for each particular airport. The ASV for a given airport is the annual level of aircraft operations that can be accommodated with minimal delay. For airports with operations below the ASV, delay is minimal, usually less than four minutes per operation. Delay levels above four minutes can result in rapidly increased congestion, operating costs and increased operational complexities.

In addition, Airport Cooperative Research Program (ACRP) Report 104: Defining and Measuring Aircraft Delay and Airport Capacity Thresholds provides guidance for understanding, selecting, calculating, and reporting measures of delay and capacity. The topics discussed include capacity thresholds. According to this report, the current standard metric for measuring delay at an airport is average delay per operation. Whereas average delay does not tell the whole story, there is general agreement that:

- Average delays below 5 minutes per operation are tolerable
- Average delays greater than 10 minutes are generally not acceptable
- Average delays over 20 minutes indicate the airport is experiencing very significant congestion issues to the point of not being able to operate due to gridlock

As a general rule of thumb, FAA recommends that planning for improvements begin when an airport is projected to reach 60% of ASV; when an airport's operations reach about 80% of ASV project programming and implementation should be initiated. Airside development capacity additions are likely to come from a combination of runway improvements, air-traffic management procedures/equipment and aircraft on-board technology improvements under the FAA NextGen airport capacity program.

Current long-term comprehensive plans for the reliever airports indicate airside capacity in those airports is adequate.

Landside Capacity

While the annual airside capacity at the region's airports is generally adequate, landside issues involve the needs for more hangar building areas and services. .

Landside capacity at most of the system's general aviation airports is defined by the availability of aircraft storage hangars. Hangar storage is necessary because of security concerns, aircraft ownership/operational requirements, and effects of the Minnesota seasons. The most current estimates of existing hangar spaces and percent of capacity utilized are presented in Table 9-3. Existing hangar spaces are generally adequate and with current economic conditions, additional space is available, especially in T-hangars. Future hangar capacity conditions have been improved with development of new building areas at Anoka County-Blaine, Flying Cloud, and South Saint Paul Airports. Provision for additional building area development has been included in the long-term comprehensive plan for Airlake airport, with some possibility of building area redevelopment at Crystal airport. Hangars are usually privately owned and maintained on land leased from the airport operators, so provision of adequate space for hangars is an airport responsibility, while maintenance of the hangars themselves is not an airport responsibility.

Table 9-3: Estimated Utilization of General Aviation Landside Capacity

Airport	Hangar Spaces	Based Aircraft*	Percent of Capacity
MSP International	29	29	66%
Anoka Co Blaine	510	389	76%
Crystal	356	164	46%
Flying Cloud	508	361	71%
South Saint Paul	261	261	100%
Forest Lake	22	26	100+%
Saint Paul Downtown	159	82	52%
Airlake	160	139	100+%
Lake Elmo	257	194	69%

Sources: MAC Long Term Comprehensive Plans

Hangar Spaces - Current LTCPs

Based Aircraft - 2016 Based Aircraft (MnDOT registration records)

Note: Based aircraft data excludes military at MSP and Downtown Saint Paul Airport

Maintaining the airport system infrastructure will be a continuing challenge for the region. Impacts and opportunities at individual airports have been assessed in updates of each airport's long-term comprehensive plan through 2050. Growth in flight activity for general aviation is essentially flat as depicted in Table 9-4, but growth is projected to continue for commercial activity through 2040.

Table 9-4: Summary of Regional System Based Aircraft and Forecasted 2040 Activity

Activity	2016	2020	2030	2040	Average Annual Growth
Total G.A. Based Aircraft	1,348	1,412	1,411	1,478	0.4%
Total G.A. Operations	344,745	355,047	367,975	411,670	-0.40%
MSP Enplaned Passengers	18,160,752	19,300,000	23,794,889	30,407,834	2.2%
MSP Aircraft Operations	412,898	427,270	477,762	547,224	1.2%

Sources: MAC, 2016

Total GA Based Aircraft –MnDOT and MAC Records for 2016; HNTB 2015 Reliever Airports Activity Forecasts - Technical Report for forecast years

Total GA Operations - FAA and MAC records for 2016; HNTB 2015 Reliever Airports Activity Forecasts - Technical Report for MIC,

LVN, 21D, FCM, ANE forecast years; FAA 2016 TAF for forecast years; MAC forecasts for MSP

MSP Enplaned Passengers - MAC records for 2016; MAC forecasts

MSP Aircraft Operations - FAA records for 2016; MAC forecasts

Long Term Comprehensive Plans

Airport sponsors are required to prepare a 20-year long-term comprehensive plan (LTCP) for each airport in the system. The LTCP is intended to integrate all information pertinent to planning, developing and operating an airport in a manner that reflects its system role and compatibility with its environs. The details on scope and emphasis of a long-term comprehensive airport plan should reflect the airport's system role and the objectives for each plan content category. Full requirements for an LTCP are described in Appendix K.

Plans should be reassessed every five years and updated according to Table 9-5. The reassessment involves reviewing the new forecasts against prior forecasts and actual airport activity, checking the progress of implementation efforts (for example, individual project planning, environmental evaluations, and capital program), and identifying any other issues or changes that may warrant continued monitoring, interim action or establish a need for a plan update. The LTCP does not replace any other planning or reporting requirements of another governmental unit.

If a change to the plan cannot be accommodated during its scheduled update, the LTCP, or parts of it, should be amended. Airlake, Crystal and Lake Elmo Airports long term comprehensive plans have been completed, recently. The other airports are on schedule to be completed with an updated LTCP by 2020. An amendment should be prepared and reviewed by the Metropolitan Council prior to project inclusion in the corresponding year's capital improvement program.

Table 9-5: Update Schedule for Long-Term Comprehensive Plans

Metro Area Public Use Airports	Plan Status	Next Update
Minneapolis-Saint Paul Int'l.	2030 LTCP Approved June 2010	2020
Saint Paul Downtown	2030 LTCP Approved April 2010	2021
Anoka County-Blaine	2030 LTCP Approved April 2010	2021
Flying Cloud	2030 LTCP Approved April 2010	2021
Airlake	2035 LTCP Currently in the review process	2023
Crystal	2035 LTCP Approved September 2017	2022
Lake Elmo	2035 LTCP Approved August 2016	2023
South Saint Paul Municipal	Community CPU Approved 2009	2019
Forest Lake Municipal	Community CPU Approved 2009	2018
Lino Lakes Seaplane Base	Community CPU Approved 2009	2019
Wipline Seaplane Base	Community CPU Approved 2009	2019

Environmental Compatibility

The planning, development and operation of the region's aviation facilities should be conducted to minimize impacts upon the cultural and natural environment, regional systems and airport communities. Airport sponsors should have a surface water management plan, which is consistent with plans of the applicable watershed management organizations and the state wetland regulations. Airport sponsors should also protect groundwater quality, and should identify the location, design and age of individual/group/central sewer systems on-site and all well location sites. The airport sponsors should also provide sanitary sewer to system airports when such service is available. All airports in the system, except Airlake and Lake Elmo, are within the MUSA and currently have sewer service.

In areas around an airport, or other system facilities, land uses should be compatible with the role and function of the facility.

One preventative measure that communities should use in promoting compatible land use is to create an airport zoning ordinance. An airport zoning ordinance protects a community's investment in the airport by limiting structural hazards that could be a hazard to air navigation. An airport zoning ordinance also protects people and property in the vicinity of the airport by acting as a buffer between the airports and other lands uses. MnDOT's Office of Aeronautics is currently reviewing the statutes and rules relating to airport zoning ordinances from a state system perspective to ensure an appropriate balance of public safety and airport compatible development opportunities near and around airports.

As noted in state statutes and in the Appendices, the ability to enact an airport zoning ordinance, an airport sponsor typically invites nearby communities to participate in a Joint Airport Zoning Board (JAZB). These boards work in a collaborative fashion to accommodate both community and airport needs in the zoning process. Further information on JAZB's and the zoning process can be found in Appendix L.

Airport noise programs, and the application of land use compatibility guidelines for aircraft noise, are developed within the context of both local community comprehensive plans and individual airport long-term comprehensive plans (LTCPs). Both the airport and community plans should be structured around an overall scheme of preventive and corrective measures. Appendix L discusses, in greater detail, the current land use measures and status of the noise compatibility program. For additional noise related information, refer to the individual airport LTCP for noise modeling and operational documentation, the Metropolitan Council's Local Planning Handbook for communities and the Builder's Guide for acoustic requirements concerning construction of new single-family detached housing in noise policy areas.

Aviation Investment Plan

For airports in the regional aviation system to meet their facility and service objectives, performance and function, continued investment in system airports will be needed over the 20-year planning period. This section gives an overview of the airport facility, airport issues and planned investments for each regional system airport as found in the long-term comprehensive plans. In addition, it is important to understand the funding process and sources available to airports to implement recommendations and airport capital improvement programs, even though the aviation investments reflected in this plan are not required by federal law to be fiscally constrained.

On an annual basis, the Metropolitan Council reviews the MAC capital improvement plan (CIP) for consistency with regional systems and policy. This review also provides oversight of the improvement program, and the Metropolitan Council approves specific projects that meet dollar thresholds. The review process for the capital improvement plan is defined in Appendix J.

Aviation Funding Sources

Historically, federal, state, and local funding sources all contribute to the support of airports in the Twin Cities Regional Aviation System. Because of changes in both the general aviation and the commercial aviation industries, levels of federal and state funding that historically have been available for airport development are shrinking. Maintaining historic levels of funding is vital to the airports that support the economy of the metropolitan region.

Federal

The FAA operates the Airport Improvement Program, which provides grants to public agencies, and in some cases to private owners and entities, for the planning and development of public-use airports that are included in the National Plan of Integrated Airport System (NPIAS). For MSP International Airport, the grant covers 75% of eligible costs (or 80% for noise program implementation). For all other airports

in the regional system, the grant covers a range of 90% to 95% of eligible costs, based on statutory requirements.

The Airport Improvement Program was established by the Airport and Airway Improvement Act of 1982. Funding for this program is generated from a tax on airline tickets, freight way bills, international departure fees, general aviation fuel, and aviation jet fuel. The FAA uses these funds to provide 95% funding at eligible airports for eligible items under the grant program.

Under the program, funds must be spent on FAA-eligible projects as defined in FAA Order 5100.38, "Airport Improvement Program (AIP) Handbook." In general, the handbook states that:

- An airport must be in the currently approved National Plan of Integrated Airport Systems (NPIAS).
- With the exception of the two Special Purpose Airports and Forest Lake Airport, all of the Twin Cities metro system airports qualify as NPIAS airports and are eligible for AIP funding
- Most public-use airport improvements such as General Aviation terminal buildings, Thangars, and corporate hangars and other private-use facilities are eligible for 90% federal funding, in certain circumstances

In addition, revenue-producing items typically are not generally eligible for federal funding, and all eligible projects must be depicted on a FAA-approved Airport Layout Plan. Other sources of FAA funding include Facilities and Equipment (F&E) funding for facilities such as air traffic control towers and some runway instrumentation. This funding is separate from the Airport Improvement Program and typically requires no local match. Federal noise funds (Part 150 funds) may also be available for noise mitigation with an 80% federal and a 20% state and/or local share.

In 2001, a non-primary entitlement program was authorized. This program provided up to \$150,000 in FAA grant funds each year to general aviation airports that were listed in the NPIAS and were not a primary airport providing airline service for passengers. Under this program, the FAA pays 90-95% of all engineering, inspection, testing, land acquisition, administrative, and construction costs for projects that are eligible. The sponsor or state pays a local 5% match, the state may pay half of the local match, but will neve pay the entire amount. When this program was last renewed, certain revenue-producing items of work, like T-hangars and fuel facilities, could be funded by this program once all safety-related improvements had been completed. This program is not just for safety projects. According to the law, the FAA must determine if the sponsor has made adequate provision for funding the airport's airside needs before a grant can be issued for the construction of an allowable revenue-producing facility.

State

Minnesota's state-funded aeronautics system consists of 135 airports throughout the state. By law, revenues from aviation fuel, aircraft registration, and airline flight property are dedicated to the state airports fund, which is the primary state funding source for aeronautics. Money in the fund is appropriated biennially to MnDOT as part of the transportation budget.

Although the airport sponsor is responsible for project design and construction management, many project-related costs, including consultant services, are eligible for state and/or federal aid as described below.

- Airport Construction Grant Program: The State Construction Grant Program funds most capital improvements at state system airports based on a determination that the improvement is a justifiable benefit to the air-traveling public. Airports that are in the NPIAS are eligible for federal funding. Traditionally, state funding participation at NPIAS airports is 80% of eligible costs. State funding at non-NPIAS airports is 90% of eligible costs. Projects that have revenue-generating potential are funded at 80% and 90% at NPIAS and non-NPIAS, respectively. However, these rates do change from year to year, the latest rate changes can be found here: http://www.dot.state.mn.us/aero/airportdevelopment/fundingandgrants.html. This program also funds airport maintenance equipment at a two-third state/ one-third local participation rate.
- Airport Maintenance and Operation Program: The State Airport Maintenance and Operation Grant Program provides two-third state reimbursement to the state system airports for their documented, routine maintenance expenses up to a certain ceiling amount that is categorized by airport infrastructure.
- Hangar Loan Revolving Account Program: The State Hangar Loan Revolving Account
 Program provides an 80% interest-free loan to state system airports for building new hangars.
 The loans are paid back in equal monthly installments over 20 years. Payment receipts, as
 they become available, are then loaned out again to other airports needing hangars.

Local and Sponsor Funding

Local and sponsor funding is used to make up the balance of the grant-eligible project costs after FAA and MnDOT participation. Sponsor funds are generated by the airport from fuel sales, lease fees, and similar incomes, or from the local governing body. Sources of sponsor funding largely depend upon which of three types an airport is.

- Municipal Airports These airports are owned by counties, cities, or other local
 municipalities. Sponsor funding includes the sources of revenue from the airport (fuel sales,
 rents, etc.) as well as any funding external to the airport that the municipality chooses to
 provide, such as municipal bond revenues and municipal taxes. Municipal airports in the Twin
 Cities airport system are Forest Lake and South Saint Paul.
- **Private Airports** These airports can fund projects from their revenue streams (for example, fuel sales, rents). The owners may also be a source of funding, although this typically is more limited. Surfside and Wipline Seaplane Bases are examples of private airports.
- Metropolitan Airports Commission (MAC) Airports owned by the MAC can be funded by revenues generated at any of the MAC-owned airports. This cross-funding helps airports adequately support the system by funding the facilities they need to perform their mission. However, in recent years, MAC philosophy has shifted toward a more self-sufficient system

for the reliever airports. The MAC also has the authority to issue bonds to support the funding of airport projects.

Other Funding

A potential source of funds for airport improvements is from private investors. Private investors may construct needed facilities as part of a lease agreement with the airport that will allow time to amortize their investments. This type of funding is particularly suitable for corporate hangar development and other privately owned projects. These types of projects are not eligible for FAA or state funding. However, this funding source does allow non-municipal sponsors/investors to leverage funding capabilities not available to the airport. This source of funding was recently used for an Fixed Base Operator building at Anoka County Blaine airport.

The combination of these funding sources allow the airports in this mature regional airport system to maintain and, when justified, enhance their facilities to serve their customer's needs and allow them to be as financially self sufficient as possible.

Planned Investments

Minneapolis-St. Paul International Airport

Based on existing conditions and the capacity demands placed on the facility as passenger numbers grow, development activities are needed that focus enhancing the arrival curb, passenger processing facilities, parking and international arrival facilities at Terminal 1, and gate capacity at Terminal 2 to accommodate existing seasonal demand and new carrier entrants at MSP International Airport. In general, the terminal environment at MSP International Airport will also need enhancement in the form of gates, ticket counters, passenger check-in areas, security screening checkpoints, and baggage claim areas.

Environmental analyses associated with the MSP International Airport 2020 improvements were conducted in compliance with both the National Environmental Policy Act (NEPA) and the Minnesota Environmental Policy Act (MEPA). Guidance was provided by the FAA's policies and procedures for considering environmental impacts: FAA Order 5050.4B, "NEPA Implementing Instructions for Airport Actions" and FAA Order 1050.1E, "Environmental Impacts, Policies and Procedures" and MEPA's Minnesota Environmental Review Program.

Preparation of a federal Environmental Assessment and state Environmental Assessment Worksheet began in September 2010 and was concluded in March 2013 with a Finding of No Significant Impact by the FAA and in April 2013 with a Negative Declaration on the need for an EIS by the MAC.

Reliever Airport Investments

In general the development programs at the reliever airports focus on rehabilitation of pavement in aircraft operational areas (runways, taxiways, aprons). Projects vary from year to year, depending on available funding and airport needs. In 2013, pavement rehabilitation was completed at Anoka Blaine

Airport, Airlake Airport and Lake Elmo Airport The following list shows other general projects that are being considered at the reliever airports.

- Obstruction removal
- Land acquisition
- Arrival/departure building
- Perimeter fencing
- Install Automated Weather Observation System
- Runway pavement and taxiway
- Hangar development

Table 9-6 shows the cost of the planned investments at the regional airports. The table is in 2016 dollars and will be updated for current years (2018) costs.

Table 9-6: Planned Investments at Regional Airports Draft UPDATED

Airport	2018-19	2020-2030	2031-2040	2041-2050
MSP International	\$392,625,000	\$608,047,500	~\$50-\$100 M	~\$50-\$100 M
CIP			annually for MSP	annually for MSP

Airport	2018-19	2020 to 2050
Saint Paul Downtown	\$4,750,000	Approx. \$16,650,000
Anoka County- Blaine	\$3,150,000	Approx. \$7,250,000
Flying Cloud	\$3,300,000	Approx. \$ 820,000
Crystal	\$5,050,000	Approx. \$2,350,000
Lake Elmo	\$5,100,000	\$Approx \$12,500,000
Airlake	\$2,550,000	\$Approx. \$7,850,000
South Saint Paul	\$3,813,123	\$ 9,000,000 in 2021 and more through 2030.
Forest Lake	\$5,869,800	Short-term funding needs likely to shift into out years unless federal funding under NPIAS, approx. \$6,300,000

Sources: MAC, 2017

Preliminary 2018-2024 MAC Capital Improvement Program

Individual Airport Investments

Minneapolis-Saint Paul International Airport

Figure 9-2: Minneapolis-Saint Paul International Airport



Airport data

	Existing (2016)	2020	2030	2040
Based Aircraft	19	22	28	32
Operations	412,898	427.270	477,762	547,224
Land Area	3,400 Acres			

Source: MAC, 2016

The aviation industry is volatile and the MAC needs to be flexible to continue to provide state of the art facilities. Recently, airlines have consolidated, shifted strategies with their aircraft fleet, adopted new security protocols and implemented new technologies for more efficient operations. Monitoring and planning for these changes as well as technology upgrades and variations in growth rates for different aviation activities will be needed.

Downtown Saint Paul Airfield

Figure 9-3: Downtown St. Paul Airfield



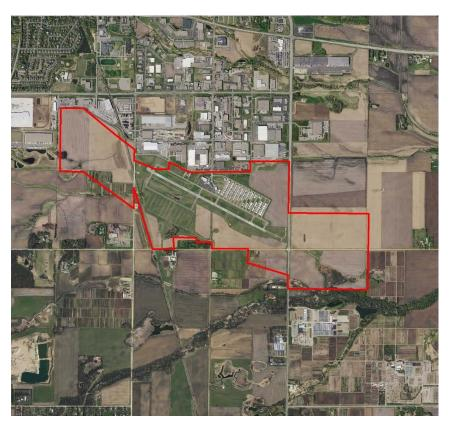
Airport data

	Existing (2016)	2020	2030	2040
Based Aircraft	82	96	108	145
Operations	54,548	52,105	52,554	53,109
Land Area	576 Acres			

Downtown Saint Paul Airfield (Holman Field) is located across the river from downtown Saint Paul. Opportunities at this airport revolve around land use compatibility and obstructions. The airport has sufficient capacity for future demand. The airport is used as an alternate for Minneapolis-Saint Paul International Airport, in case of capacity/emergency scenarios at Minneapolis-Saint Paul International Airport. The air traffic control tower located at the airport is an FAA tower.

Airlake Airport

Figure 9-4: Airlake Airport



Airport data

	Existing (2016)	2020	2030	2040
Based Aircraft	139	135	136	134
Operations	38,618	34,811	37,373	39,476
Land Area	595 Acres			

Source: MAC, 2018

The Metropolitan Council made their system conformance determination for the updated 2035 Airlake Airport LTCP in March of 2018. Airlake Airport is located in Dakota County, approximately 20 miles south of Minneapolis and 16 miles south of Minneapolis-Saint Paul International Airport. The opportunities at this airport include tenant access to municipal systems for sanitary sewer and water. This LTCP focuses on solutions for accommodating business aircraft needs, by maximizing the airfield's operational capabilities, as well as maintaining and improving Runway Protection Zone land use compatibilities. The is no air traffic control tower located at the airport. Airlake airport's primary role is to serve personal, recreational, and some business aviation users in the south part of the metropolitan area.

- A Complimentary Reliever in the Metropolitan Airports Commission (MAC) system;
- An Intermediate Airport per Minnesota Department of Transportation/Office of Aeronautics (MnDOT); and
- A Minor Airport per the Metropolitan Council Regional Aviation System Plan.

The aircraft mainly anticipated to use Airlake Airport – and that which it is designed for – will continue to be a family of small, propeller-driven airplanes with fewer than 10 passenger seats used primarily for pesnoal, recreational, and flight training purposes up to mid-size corporate jets used primarily for business purposes. The proposed plan does not contemplate upgrading the role of Airlake Airport to accommodate a larger aircraft family or scheduled passenger or cargo flights.

Anoka County-Blaine Airport

Figure 9-5: Anoka County - Blaine Airport



Airport data

	Existing (2016)	2020	2030	2040
Based Aircraft	389	403	393	399
Operations	80,845	84,192	84,576	93,615
Land Area	1,860 Acres			

Source: MAC, 2014

Airport discussion:

Anoka County- Blaine Airport is located in the southern part of Anoka County and the city of Blaine, approximately 12 miles from downtown Minneapolis and 12 miles from downtown Saint Paul. The air

traffic control tower located at the airport is a contract tower and future funding for these towers is not guaranteed. Other opportunities at Anoka-Blaine airport include non-aeronautical land uses.

Crystal Airport

Figure 9-6: Crystal Airport



Airport data

	Existing (2016)	2020	2030	2040
Based Aircraft	164	180	171	171
Operations	36,967	39,707	38,845	41,640
Land Area	436 Acres			

Source: MAC, 2014

The Metropolitan Airports Commission finalized the updated Crystal Airport LTCP in 2017. Crystal Airport is located in Hennepin County, approximately seven miles northwest of downtown Minneapolis. The opportunities at this airport include the right sizing of airport facilities and on-going removal of off airport obstructions. The air traffic control tower located at the airport is an FAA tower and currently funding for these towers has been provided. Crystal Airport's primary role is to serve personal, recreational, and some business aviation users in the northwest metropolitan area, including the cities of Crystal, Brooklyn Park, Brooklyn Center, and Minneapolis. The airport's classification will continue to be that of:

- A Complimentary Reliever in the Metropolitan Airports Commission (MAC) system;
- An Intermediate Airport per Minnesota Department of Transportation/Office of Aeronautics (MnDOT); and
- A Minor Airport per the Metropolitan Council Regional Aviation System Plan.

The aircraft mainly anticipated to use Crystal Airport – and that which it is designed for – will continue to be a family of small, propeller-driven airplanes with fewer than 10 passenger seats. The proposed plan does not contemplate upgrading the role of Crystal Airport to accommodate a larger aircraft family or scheduled passenger or cargo flights. Nor does the plan contemplate downgrading the role of Crystal Airport.

Flying Cloud Airport

Figure 9-7: Flying Cloud Airport



Airport data

	Existing (2016)	2020	2030	2040
Based Aircraft	361	360	364	393
Operations	84,038	81,156	86,068	101,042
Land Area	860 Acres			

Source: MAC, 2014

Airport discussion:

Flying Cloud Airport is located approximately 14 miles from downtown Minneapolis. The airport is considered by the MAC to be a primary reliever airport for MSP International Airport and the primary runway extension was constructed in 2008. The air traffic control tower located at the airport is an FAA

tower.. Other opportunities at Flying Cloud Airport include development of non aeronautical land uses to procure additional revenue.

Forest Lake Airport

Figure 9-8: Forest Lake Airport



Airport data

	Existing (2012)*	2020	2025	2030
Based Aircraft	26	26	26	26
Operations	8,000	8,000	8,000	8,000
Land Area	330 Acres	330	330	330

*No Data

Forest Lake Airport is located in northern Washington County. Built as a private airport, it is now owned by the City of Forest Lake. Although this airport was added to the regional system in 2010, it will require significant investment to fully function as a reliever airport. The airport is not currently in the National Plan of Integrated Airport System, but is continuing to work toward inclusion. Recently, the airport landing strip has been paved. Since the airport has a a paved runway, this is the start of the process for the Forest Lake Airport to be included in the NPIASs. This would be a great opportunity for the airport and also serve the flying public in the region as well. The opportunities at Forest Lake airport include obstruction removal, perimeter fencing, and provision of both airside and landside improvements. As adjacent land is developed, compatibility of land uses must be carefully monitored.

Lake Elmo Airport

Figure 9-9: Lake Elmo Airport



Airport data

	Existing (2016)	2020	2030	2040
Based Aircraft	194	218	211	205

	Existing (2016)	2020	2030	2040
Operations	27,275	24,539	25,615	27,664
Land Area	640 Acres	640	640	640

Source: MAC, 2016

Airport discussion

The Metropolitan Airport Commission finalized the Lake Elmo Airport LTCP in 2016. As the city of Lake Elmo continues to grow, there may be land use compatibility issues off the runway end at Lake Elmo Airport. The Long Term Comprehensive Plan update for the Airport, which was completed in 2016, addresses the issue of extending or relocating the primary runway. Lake Elmo Airport's primary role is not expected to change throughout the foreseeable planning period. The classification of the airport will continue to be that of a

- Reliever in the MAC system,
- Intermediate Airport per Minnesota Department of Transportation Aeronautics (MnDOT) criteria.
- Minor Airport in the regional system.

The existing runways at Lake Elmo Airport are short in comparison to the other MAC owned Reliever Airports. Both the primary and crosswind runways at Lake Elmo Airport are the shortest in the system.

Based on the aviation activity forecasts, the future critical design aircraft for Lake Elmo Airport will continue to be represented by the family of propeller-driven aircraft with fewer than 10 passenger seats. The City and MAC have been working together with each other and MnDOT, to coordinate with regards to planning and land use compatibility issues around the airport. The MAC is currently in the environmental review process for the improvements at the airport.

South St. Paul Airport

Figure 9-10: South St. Paul Airport



Airport data

	Existing (2014)	2020	2025	2030
Based Aircraft	274	298	323	351
Operations	64,800	71,520	77,520	84,240
Land Area	270 Acres	270	270	270

Source: South St. Paul Airport LTCP, 2014

South St. Paul Airport is located in South St. Paul/Inver Grove Heights approximately seven miles south of downtown Saint Paul. The airport is owned and operated by the City of South St. Paul. There is no air traffic control tower and the airport is designated a minor airport in the regional aviation system. The opportunities at South St. Paul include obstruction removal, runway length, landside development and land use compatibility. The Long Term Comp Plan was completed in 2014. The LTCP analyzed runway length, airspace obstructions, obstruction removal, and conduct a financial feasibility analysis for capital improvement projects in the future. The LTCP also developed a strategic business plan for growth opportunities in the future. The airside analysis showed that there were physical constraints for extending the runway, however, the use of stopways to provide additional takeoff distance for aircraft was possible. The preferred alternative that was selected in the LTCP, is to construct a 300 foot stopway on one end of the runway, and a 120 foot stopway on the other end of the runway. This alternative satisfied the runway length issues at the airport.

An Emerging Issue: Unmanned Aircraft Systems (UAS)

Unmanned aircraft systems (UASs) are starting to emerge as a new technology for farmers, commercial operators and the general public. An unmanned aircraft system, sometimes called a drone, is an aircraft without a human pilot onboard; instead, the UAS is controlled by an operator on the ground. The FAA has produced rules and regulations for UAS flying in and around airports and disaster areas. The most recent FAA regulations include pilot/aircraft and location requirements. The rules can be found here: https://www.faa.gov/uas/getting_started/

The existing regulations prohibit the general public from operating UASs within 5 miles of an airport without prior notification to the airport and air traffic control Unmanned aerial vehicle regulations and legislation by both the state and federal authorities will be updated in the near future.

Minnesota Department of Aeronautics has further information about how UASs should be registered and operated. MnDOT has more information.

It is important that operators register their aircraft and follow all operational rules. Operators should check their local community for additional guidance and rules. Many communities are adopting rules for UAS operations.

This technology will be moving quickly, and the Metropolitan Council will follow the development of regulations for a better understanding how these regulations will affect citizens, communities and the region.