

#### Draft Environmental Impact Statement

Metropolitan Council
Transportation Committee
April 14, 2014



## Corridor Job and Activity Centers

12 miles, 12 potential stations





## **Key Transitway Features**



All day bi-directional service every 15 minutes or better



Reliable travel time between stations



Connections at Union Depot to Green Line LRT and local and express buses



Comfortable transit stations with weather protection, seating, lights, and ticket vending machines



Stations become focal points for housing, jobs, and commercial activity



#### Transit Options Under Consideration

**Bus Rapid Transit (BRT)** 



**Light Rail Transit (LRT)** 



- BRT designed to 'emulate LRT' operating within its own dedicated road or lane
- Same station stops, alignment, project features



## Regional Context

"Five desired outcomes define our shared regional vision" – Draft Thrive MSP 2040

Stewardship - Prosperity - Equity - Livability - Sustainability



## **Project Goals**

#### **Sustainability**

Stewardship

Improve Mobility

Provide a costeffective, economically viable transit option

Support economic development

Protect the natural environmental features of the corridor Preserve and protect individual and community quality of life



Customers boarded Metro Transit buses and trains nearly 81.4 million times in 2013. 70.4 million rides were on local and express buses, 10.2 million rides were on the Metro Blue Line (Hiawatha Light Rail).



Gateway Corridor service will run every ten minutes during the morning and afternoon rush hour, and every 15 minutes at other times.



The Lyric is a new 170-unit artist loft and apartment building near the Raymond Station on the Metro Green Line in St. Paul.



Tanners Lake, Battle Creek Lake, and the Mississippi River are located in the Gateway Corridor.



Woodbury Lakes attracts shoppers from across the region.

**Equity** 

**Prosperity** 

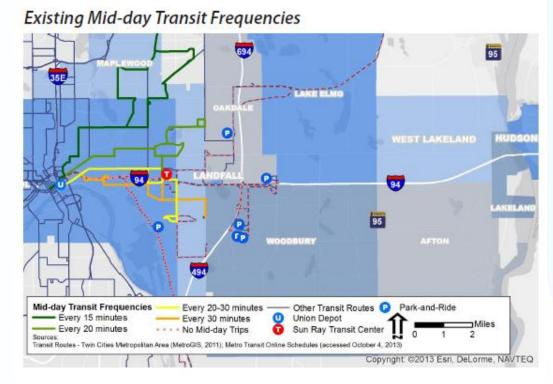
Livability



#### Limited Existing Transit Service

Much of corridor not accessible by transit or only peak period service

- Park-&-ride demand growing
- 80% of available spaces occupied





# Policy Shift Towards Travel Choices and Multimodal Investments

The draft Thrive MSP 2040 calls for the Metropolitan Council and its regional partners to "Enhance transit projects" and "Offer transportation choices that do not involve single-occupant vehicles"

Congestion today and no roadway projects planned to address congestion in future

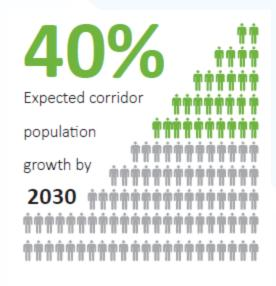


Traffic volumes and congestion are expected to increase



#### Population and Employment Growth

Growth will increase the number of trips made in the corridor and need for multimodal access to and within the corridor

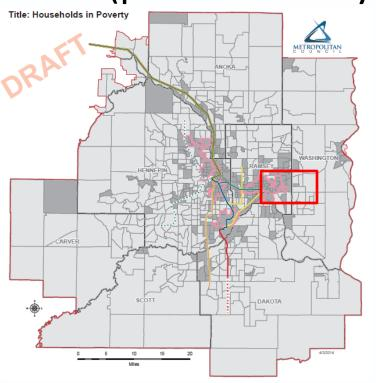


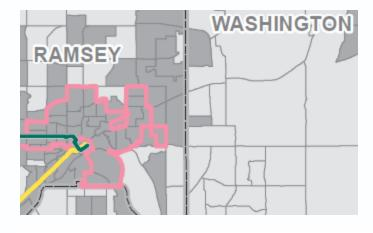




## People who depend on transit

Approximately 32,000 people in the Corridor live in households without cars (predominately low-income and minority)





Racially Concentrated Areas of Poverty

Regional Average - Household in Poverty



Above



Below



# Local and Regional Objectives for Growth and Prosperity

"It is the policy of Landfall Village to offer access to transit for all residents."

- Landfall Village 2008 Policy Plan

"Maplewood supports efforts by other agencies to improve transit service in the City by the addition of transitways on the arterial roadways. When transitways are added to arterials, the City will encourage higher-density economic development and redevelopment near such corridors."

- Maplewood Transportation Plan

"Support land use patterns that efficiently connect housing, jobs, transportation, transit, and retail and commercial centers."

- Washington County 2030 Comprehensive Plan

Without improved transit service, communities are limited in their ability to comply with local and regional policies



# DRAFT ENVIRONMENTAL IMPACT STATEMENT (DEIS) UPDATE



#### **Current Status**

- Alternatives Analysis Completed 2013
- DEIS Underway

**Transitway Development Process** 





#### **Environmental Process**

#### Scoping

- LRT or BRT
- What alignment
- Identify key issues
- Public comment period

#### **Draft EIS**

- Determine mitigation measures
- Further engineering
- Engage public

SCOPING PREFERRED ALTERNATIVE (LPA)

DRAFT
ENVIRONMENTAL
IMPACT
STATEMENT
(DRAFT EIS)

PREFERRED ALTERNATIVE

**FINAL EIS** 

RECORD OF DECISION/ ADEQUACY DETERMINATION




# Scoping Comment Period (March 3 - April 16)

- Scoping is an opportunity for stakeholders, agencies and the public to comment on what will be studied in the DEIS
- Encourage comments on:
  - Purpose and need for project
  - Proposed alignment, transit mode and station locations
  - Project Impacts and benefits that should be evaluated in DEIS



# Summary of Scoping Activities

- Materials
  - User-Friendly Scoping Booklet (online and in print)
  - Informational Video
- Scoping Meetings
  - Open houses held on March 24<sup>th</sup> in Oakdale and March 25<sup>th</sup> in St Paul
  - Comments accepted at April 10<sup>th</sup> PAC Meeting
- Additional Engagement
  - "Pop-up" information sessions
  - Focused Interest Group (FIG's) Presentations







# Summary of Decision Making Process





#### **DEIS** and LPA Timeline

#### March – April, 2014

- Scoping Comment Period
- Official Scoping Hearings

#### April – June, 2014

- Review Scoping Comments
- Scoping Decision Document

#### July – December 2014

- LPA adoption process with RRAs and Cities
- LPA adoption process with Met Council

July 2014-April 2015

• DEIS document preparation



#### Thank you!

Andy Gitzlaff, AICP
Transportation Coordinator
Gateway Corridor Project Manager
Washington County
andy.gitzlaff@co.washington.mn.us
651-430-4338

www.TheGatewayCorridor.com
www.facebook.com/GatewayCorridor
GatewayCorridor@co.washington.mn.us