

# A Line BRT Recommended Plan

Transportation Committee June 9, 2014

Katie Roth, AICP Senior Planner, BRT/Small Starts 612-349-7772

**Charles Carlson Senior Manager, BRT/Small Starts 612-349-7639** 



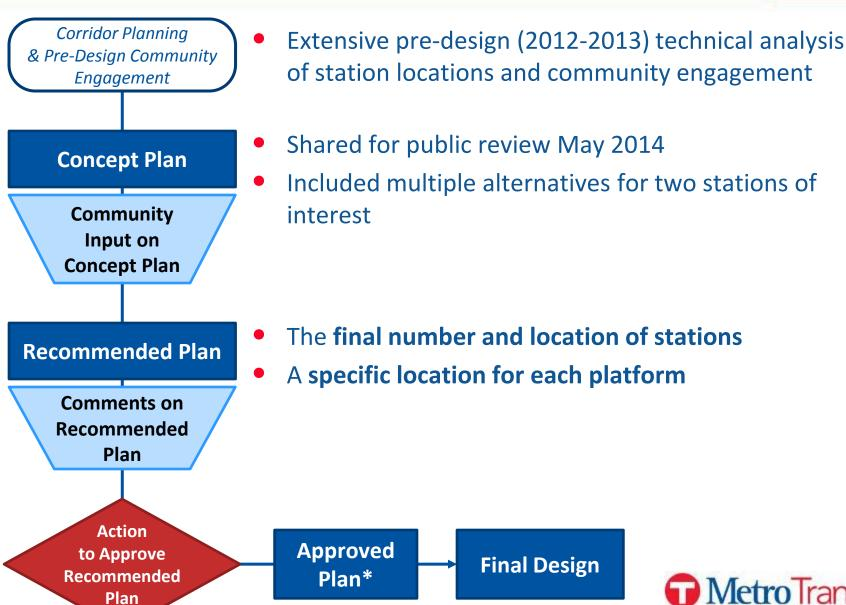
## **Schedule Update**



A Line (Snelling Avenue) BRT Corridor Design & Prototype Station Design													
DRAFT 2014 MILESTONE SCHEDULE													
		2014											
	J	F	M	Α	M	J	J	Α	S	0	N	D	
Design Input					4								
Inventory, Survey, Site Investigation													
PILOT STATION (7th & Olson, Minneapolis)													
50% design													
90% design & final bid documents													
Bidding, award & construction													
PROTOTYPICAL BRT SHELTER/PYLON													
Design input & concepts													
50% design & Bid documents													
Bidding & award to manufacturer													
Shelter fabrication & installation at pilot site						Г	E: 10 D C: :::						
A LINE							Final Scope Definition						
30-50% design													
90% design						À	•						
Final bid documents													
Review & major public outreach period				•							*		

#### **Recommended Plan Process**





\*pending MnDOT layout approval

#### **Number & Location of Stations**



- 20 Stations in Recommended Plan
  - IncludesSnelling & Hoyt-Nebraska
  - Defers Snelling & Roselawn

46th St & Minnehaha

Ford & Woodlawn

Ford & Kenneth

Ford & Finn

**46th Street Station** 



#### **Specific Platform Locations**



- Current conditions
  - Existing bus stop location

46th St & Minnehaha

**46th Street Station** 



### **Specific Platform Locations**



- Recommended Plan
  - Station to be built at existing bus stop location (24)

46th St & Minnehaha

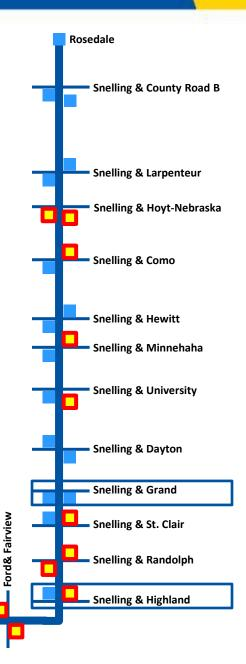
**46th Street Station** 

46th St & 46th Ave

Ford & Woodlawn

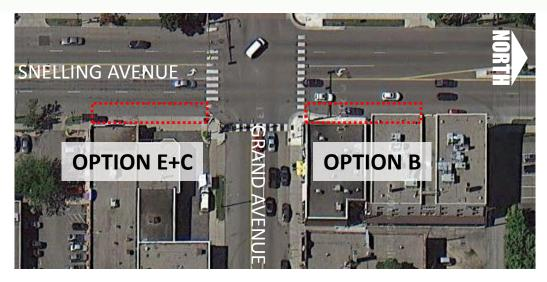
Ford & Kenneth

Station to be built at relocated bus stop (14)



#### **Snelling & Grand (Northbound)**





- Nearside (recommendation)
  - Current (nearside) stop location
  - Limited current (43')
    platform length, requires
    driveway closure to achieve
    60' platform

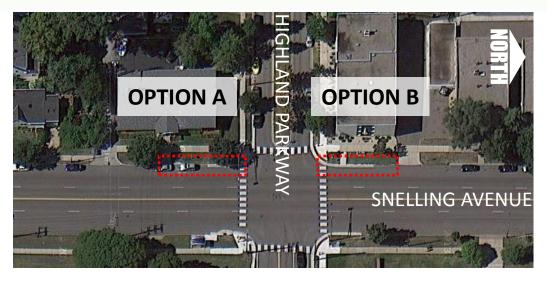
#### Farside

- Farside station, 60' length
- Would eliminate 4 of 6 onstreet parking spaces between Grand & alley
- Substantial opposition heard



## **Snelling & Highland (Southbound)**





- Farside
  - Farside station
  - Full (60') platform length
  - Would eliminate 3 of 4 onstreet parking spaces between Highland & alley
  - Substantial opposition heard

- Nearside (recommendation)
  - Current (nearside) stop location
  - Limited (52') platform length



## **Proposed Schedule**



- June 23: Request Transportation Committee action to approve A Line Recommended Plan
- July 9: Request Metropolitan Council action to approve A Line Recommended Plan





More information: metrotransit.org/snelling-brt

Katie Roth, Senior Planner 612-349-7772 katie.roth@metrotransit.org



Charles Carlson, Senior Manager 612-349-7639 charles.carlson@metrotransit.org

