

WEST BROADWAY AVE

a metrotransit.org

Penn Avenue and Source Streadway Transitway Update

Metropolitan Council O Transportation Committee September 8, 2014

Charles Carlson

Senior Manager, BRT/Small Starts





Transitway Network Equity

2015 -2020

- One Arterial BRT Line/year
 - A Line Snelling Ave BRT
 - B Line West 7th St BRT
 - C Line Penn Ave BRT
- Orange Line BRT
- Green Line Extension (SWLRT)
- Blue Line Extension (Bottineau)

T

North Minneapolis Transit Initiatives

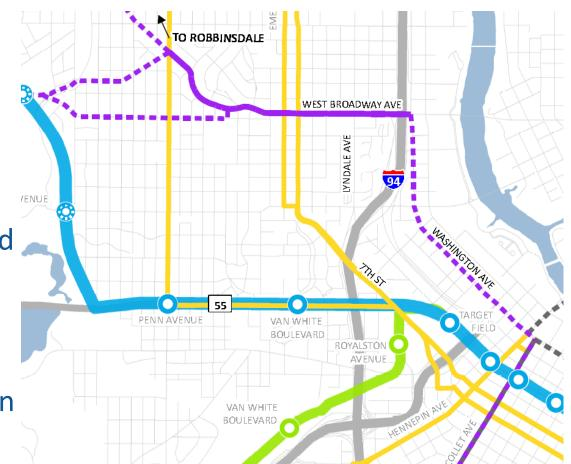
- Several projects and activities underway, including
 - METRO Green Line Extension (SW LRT)
 - METRO Blue Line Extension (Bottineau LRT)
 - LRT Station Area Planning (Bottineau and SWLRT)
 - West Broadway Transit Study
 - Penn Avenue Community Works
 - C Line (Penn Ave) Bus Rapid Transit
 - Metropolitan Council Equity Initiatives
 - North Minneapolis Greenway Study
 - Metro Transit Service Improvement Plan
 - Bicycle planning
 - Creative CityMaking

Today's Presentation



West Broadway Transit Study

- Partnership with Minneapolis and Hennepin County
- Evaluate streetcar and possible bus improvements
- Study emphasis on West Broadway Ave in north Minneapolis

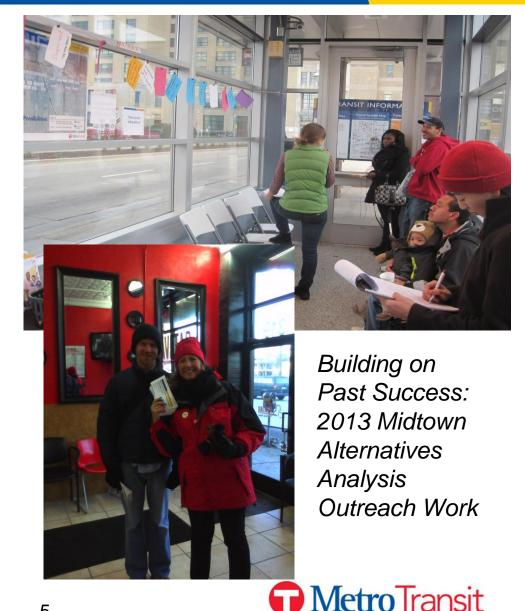


Determine connections to downtown and to regional system




West Broadway

- Additional Study Focus:
 - Community engagement and outreach activities
 - Development impacts of streetcar implementation
- Potential study contract authorization award in September 2014
- Project schedule
 September 2014 through
 October 2015



Penn Avenue Community Works

- Partnership with Hennepin County launched 2013
- Focus on Penn Avenue from I-394 to 47th Ave
- Planning project with multiple phases
 - Phase I (2013-early 2014)- Collaborative Project Definition
 - Phase II (summer 2014)- Inventory and Analysis
 - Phase III- (fall 2014) Priorities and Alternatives
- Penn Avenue BRT (C Line) a key project feature for early implementation
- Study recommendations to extend beyond transit



a service of the Metropolitan Council

GLINE Brooklyn Center Transit Center Xerxes & 56th Osseo & Hwy 100 Osseo & 51st Osseo & 47th Penn & 43rd Penn & Dowling 🔿 Penn & 36th Penn & Lowry Penn & West Broadway Penn & Golden Valley Olson & Humboldt PENN⁸OLSON Olson & Bryant Penn & C Plymouth 7th Street Garage O 7th & 1stillennepin Rth & Hennepin n Street Garage of the R Nicollet ROYALSTON STATION

TO EDEN PRAIRIE

Bth & Nicollet

Bth & 3rd/4th 8th & Park

C Line Bus Rapid Transit

- Penn Arterial Bus Rapid Transit- Adopted 2013
- 8.6 miles connecting downtown Minneapolis to Brooklyn Center via Olson Highway, Penn Ave
- Buses carry 26 percent of people using Penn Ave, make up under 2 percent of vehicles
 - **Corridor challenges:**
 - Limited facilities: narrow corridor sidewalks prevent traditional bus shelter placement, size, amenities
 - Signal and boarding delays result in slow bus speeds
 - 2013 evaluation of BRT promising:
 - \$35 million BRT capital cost
 - 7,000 rides today along Penn Ave Route 19
 - Over 9,000 by 2030 w/BRT

Bus Rapid Transit Stations Feature:

- Curb extensions for wider sidewalks and reduced bus delays
- Neighborhood-scale station design with LRTlevel amenities
 - Robust shelters
 - Shelter heat
 - Dedicated lighting
 - Security features
 - Real time information
 - Transit maps
 - Fare pre-payment
 - Trash receptacles
 - Accessibility features

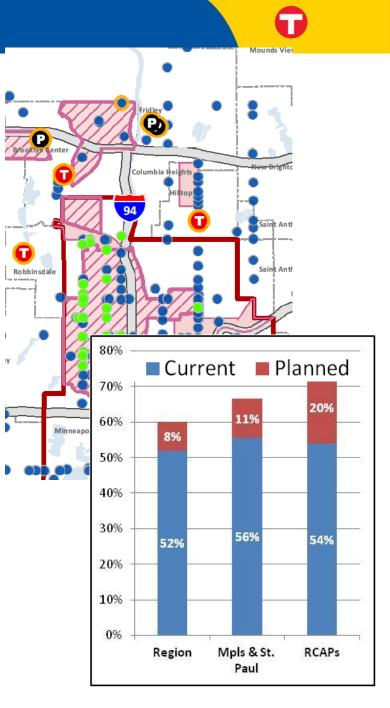


Equity Initiatives

- Improving bus stops
 - North Minneapolis:25 new shelters in 2015
 - Stakeholder interest in: More shelters, heat, light, security cameras, real time schedule info, particularly in Racially Concentrated Areas of Poverty (RCAP) areas
 - With 2015 investment, placement rate higher than 74% for RCAPS
- Seeking additional improvements
 - Arterial BRT: frequent, fast, reliable
 - Bus route and neighborhood connectivity
 - Service Improvement Plan

9

• SWLRT and Bottineau



Penn Ave BRT- Faster Implementation?

Penn Ave named in draft 2040TPP

Brooklyn Center Transit Center

Xerxes & 56th

Osseo & Hwy 100

Osseo & 51st

Osseo & 47th

Penn & 43rd

Penn & 36th

ENN & OLSON

TO EDEN PRAIRIE

Penn & 🕻

Plymouth

🔿 Penn & Dowling

Penn & Lowry

Penn & West Broadway

Penn & Golden Valley

Olson & Humboldt Olson & Bryant

7th Street Garage

Bin & Hennepin O

Bth & Nicollet

8th & 3rdlath 8th & Park

ROVALSTON STATION

1th

0

18 1stillennepin

7th & Nicollet Tth & 3rd/4th

7th & Park

- July 2014- St. Paul and Ramsey County requested to defer B Line (West 7th) implementation
- Could advance C Line to second line in 2016
- Past B Line funds total \$20MM, expire soon
 - Most funds not controlled by Metropolitan Council
 - \$18+MM awards by MnDOT and TAB
 - First \$5.25MM must be obligated by June 2015
 - Penn Ave Community Works project work could accelerate C Line implementation readiness
 - Metro Transit beginning to address B Line funds

Name^{*}

service of the Metropolitan Council

10



Metropolitan Council Transportation Committee

Charles Carlson Senior Manager, BRT/Small Starts (612)349-7639charles.carlson@metrotransit.org

