

C Line: Long-Term Glenwood Avenue Recommendation

Transportation Committee November 14, 2016

Katie Roth Project Manager, Metro Transit 612-349-7772

Scott Janowiak Planner, Metro Transit 612-341-5733



Background and Proposed Action

- Background
 - Community input helped spur study of Glenwood Avenue
 - Study results favoring Glenwood Avenue presented at September 26, 2016 Transportation Committee
 - October engagement process assessed community sentiment of realignment
- Proposed Action 2016-234
 - Approve recommendation to move the C Line alignment from
 Olson Memorial Highway to Glenwood Avenue in the long term





2019: C Line opens

Temporary stations on Olson Memorial Highway

New Brighton

N Coun

Ton

Real

47

County B I

Hills

lub

Minnesota St

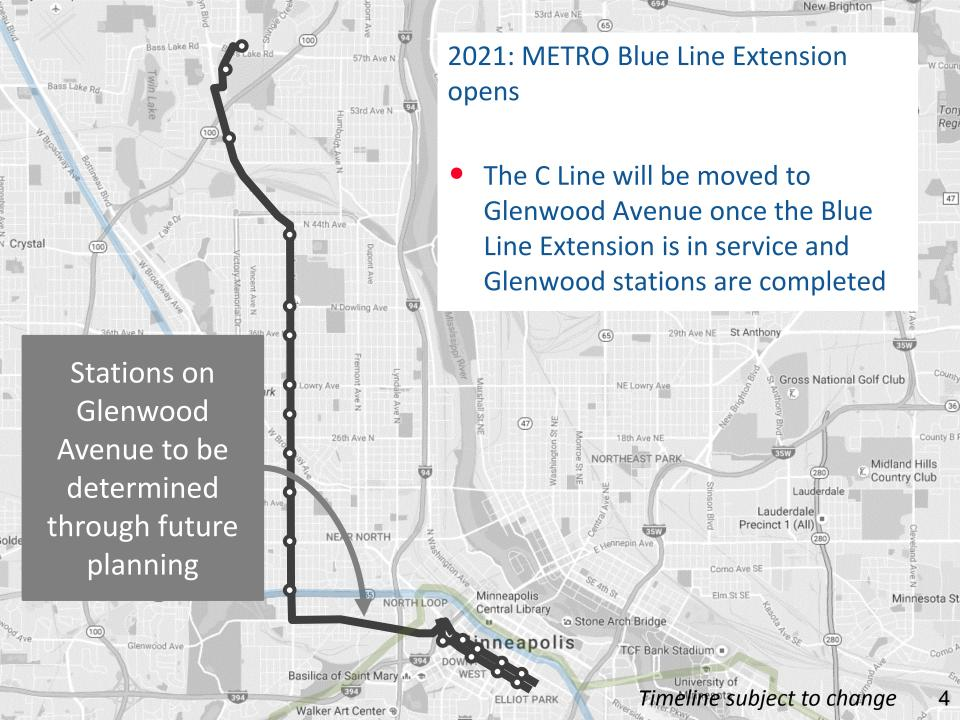
3



The C Line will serve Olson Memorial Highway starting on its opening day.

a Stone Arch Bridge





October Engagement



- 10 hours of mobile open houses



- Over 400 informational handouts

Metro Transit was live. October 18 at 6:30pm · @ Metro Transit C Line Open House



- 1 large format open house with over 1,000 Facebook Live viewers

- 10 neighborhood meetings

 Bacon Michael 13:58 Hi

 Like - Reply - October 22 at 4:52pm

 Auntie Jill 0:11 Fantasticl!!!

 Like - Reply - October 19 at 7:55pm

 La Sims 0:00 This is great!! In another commu ity meeting now, this allows me to catch up with all of you.


 Like - Reply - O 1 - October 18 at 8:20pm

 Pamela Bolling - 14:04 thanks mt

 Like - Reply - October 18 at 6:44pm

 Janelle Larson Nivens - 11:49 Thank you for offering this live feed

 Like - Reply - O 1 - October 18 at 6:42pm



- Hundreds of conversations



- 10 hours of pop-up outreach



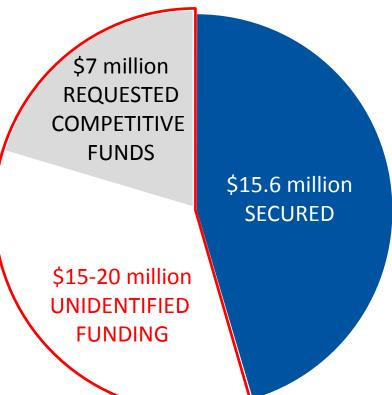
Next steps

- Glenwood recommendation
 - December 2016: Coordinate long-term C Line locations within METRO Blue Line Extension design process
 - 2018: Begin Glenwood project development upon execution of METRO Blue Line Extension FTA Full Funding Grant Agreement
- C Line project development
 - 2016-2017: Design (Temporary stations on Olson)
 - 2018: Construction (pending full funding)
 - 2019: Start of service



C Line Project Cost Estimate

- Preliminary cost estimate:
 \$30-35 MM (subject to change based on further engineering)
 - \$15.6 MM in Federal and Met Council funding secured
 - \$15-20 MM funding gap must be filled by mid-2017
 - \$7 MM in Federal funding requested (Regional Solicitation)



 Non-C Line Penn intersection
 Improvements are fully funded outside C Line (\$4-5 million; 80% County / 20% City)

The Metro Transit

7

Proposed action 2016-234:

- Approve recommendation to move the C Line alignment from Olson Memorial Highway to Glenwood Avenue in the long term. The recommendation includes the following points:
 - The C Line will serve Olson Memorial Highway from its opening day until the METRO Blue Line Extension is in service and Glenwood stations are completed;
 - The C Line will be realigned to Glenwood Avenue once the METRO Blue Line Extension is in service and Glenwood stations are completed; and
 - Project development for the Glenwood alignment will begin following execution of a Full Funding Grant Agreement for the METRO Blue Line Extension

Katie Roth Project Manager, Metro Transit katie.roth@metrotransit.org 612-349-7772 Scott Janowiak Planner, Metro Transit scott.janowiak@metrotransit.org 612-341-5733

