



Draft D Line Station Plan

Transportation Committee
January 22, 2018

Scott Janowiak
Senior Planner, BRT/Small Starts
612-341-5733

Katie Roth Manager, Arterial BRT 612-349-7772



D Line Rapid Bus Overview





- Substantially replaces Route 5, highest-ridership route in system
- 2030 daily corridor ridership forecast with rapid bus improvements: 23,500
- 18-mile corridor, serving four cities
- Service every 10 minutes,
 20-25% faster than Route 5
 - Fewer stops
 - Pre-boarding fare payment
 - All-door boarding
 - Transit signal priority
- More comfortable
 - Rapid bus style shelters with heat, light, security features, signage
 - Larger buses
- Construction in 2020/2021, pending full project funding



D Line Project Funding



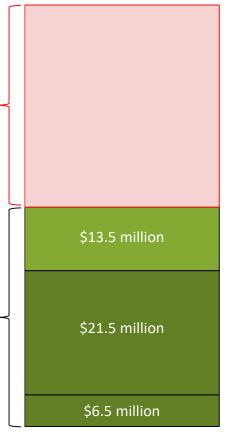
\$75 million

preliminary project cost estimate

\$35 million remaining need

- Full corridor construction
- Proposed in Governor's 2018 state bonding bill

\$40 million identified to date



Replacement bus funds and engineering/delivery funds

TAB-designated federal funds

Local match funds

The D Line and draft Station Plan



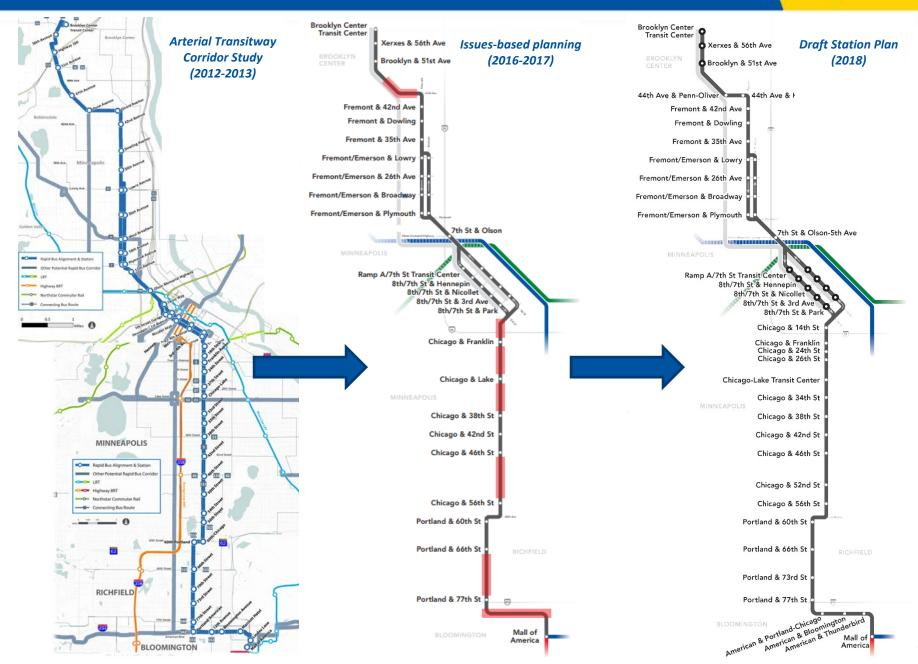


- Draft D Line Station Plan
 - Public release week of February 5th
 - Objective: Where will stations be located?
 - 37 stations, 71 platforms
- Station Plan process
 - Draft plan: February 5th
 - Recommended plan: Spring 2018
 - Approved plan: Summer 2018

Station and platform locations are confirmed after Metropolitan Council approval of the *D Line Station Plan*.

Completed planning work

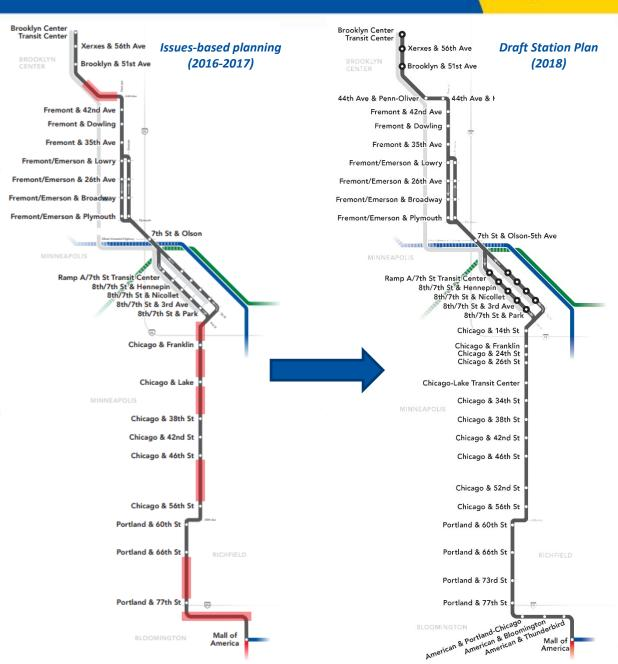




2017 Planning Overview

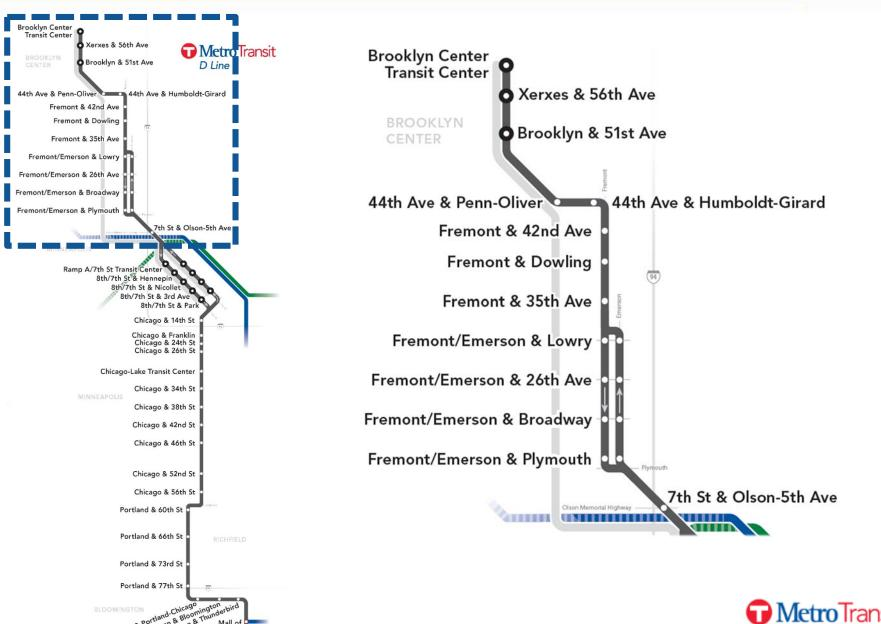


- Issues-based planning review
 - Key question:Where will stations be located?
- Planning inputs
 - System analysis
 - Technical advisory committee
 - Traffic analysis
 - Community outreach and engagement



Corridor tour: Brooklyn Center and North Minneapolis





Corridor tour: Downtown Minneapolis





MINNEAPOLIS

Ramp A/7th St Transit Center
8th/7th St & Hennepin
8th/7th St & Nicollet
8th/7th St & 3rd Ave
8th/7th St & Park

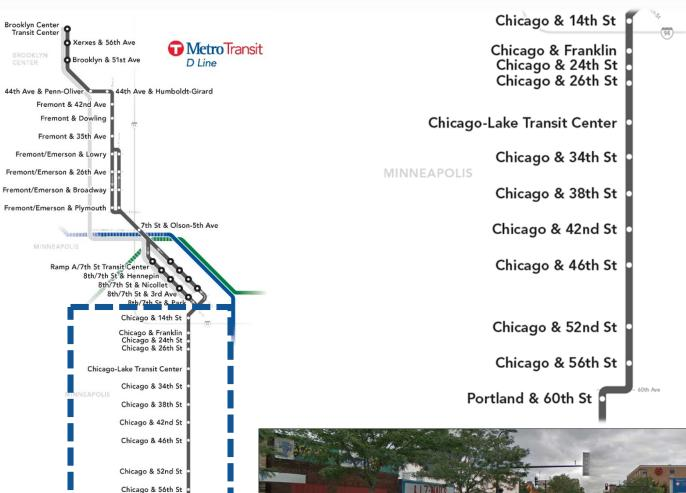


Corridor tour: South Minneapolis

Portland & 60th St

Portland & 73rd St Portland & 77th St



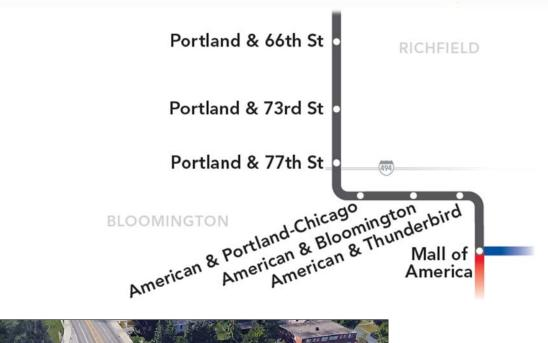




Corridor tour: Richfield and Bloomington





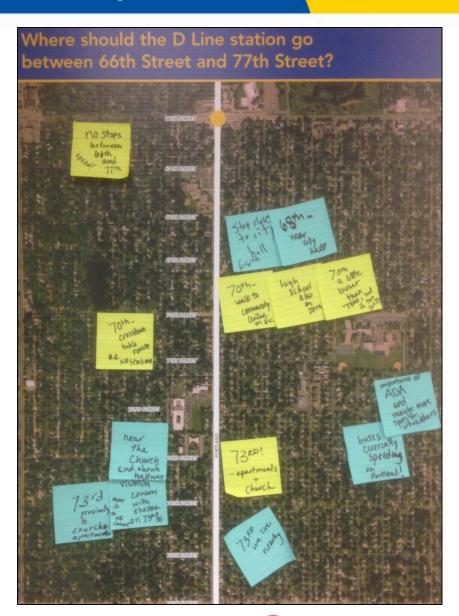




Public comment period and next steps



- February 5th: Release draft Station Plan
- 30-day comment period with release of draft Station Plan
 - Open houses
 - On-bus conversations
 - Neighborhood group outreach
 - Web-based materials
- Seeking comments through March 6th
- Future Station Plan steps
 - Recommended plan: Spring 2018
 - Approved plan: Summer 2018





metrotransit.org/d-line-project

Scott Janowiak, Senior Planner 612-341-5733 | scott.janowiak@metrotransit.org

Katie Roth, Manager 612-349-7772 | <u>katie.roth@metrotransit.org</u>

BRT/Small Starts Project Office