INTRODUCTION: REGIONAL SOLICITATION FOR TRANSPORTATION PROJECTS

The Regional Solicitation is a competitive process to award federal transportation funding to projects that meet regional transportation needs. The solicitation is part of the Metropolitan Council's federally required continuing, comprehensive, and cooperative transportation planning process for the Twin Cities Metropolitan Area. The funding program and related rules and requirements are established by the U.S. Department of Transportation (USDOT) and administered locally through collaboration with the Federal Highway Administration (FHWA), the Federal Transit Administration (FTA), and the Minnesota Department of Transportation (MnDOT).

The online application can be accessed at: https://metrocouncil.org/Transportation/Planning-2/Transportation-Funding/Regional-Solicitation.aspx

Federal Program Overview

As authorized by the most recent federal surface transportation funding act, Fixing America's Surface Transportation (FAST) Act, projects will be selected for funding as part of two federal programs: Surface Transportation Block Grant Program (STBGP) and the Congestion Mitigation and Air Quality Improvement (CMAQ) Program. The Transportation Alternatives Program (TAP) was folded into STBGP in the FAST Act. It is assumed that federal funding will continue to be available in 2026 and 2027, but there is no money set aside at the current time with current federal legislation.

Major Changes for the 2022 Funding Cycle

- 1. A TAB Working Group developed specific criteria, weighting, measures, and a selection process for unique project requests that was approved by the full TAB.
- 2. Based on the Pedestrian Safety Action Plan, the pedestrian safety measure was updated within the relevant roadway applications.
- Given the increase in fatalities and serious injury crashes in the region, TAB increased the amount of points allocated to safety within the Roadway Spot Mobility and Safety application category.
- 4. The Equity and Affordable Housing criterion was updated based on stakeholder feedback. This modified measure is used in each of the application categories.
- 5. Purpose statements were added to describe the primary goals of each application type.
- 6. As part of the Regional Solicitation Before & After Study, Phase 2 (2021), a list of commonly used crash modification factors was created for use in the roadway applications. Applicants have the option to use these crash modification factors, which are posted on the Metropolitan Council's Regional Solicitation website, under Application Resources.

Connection to the Regional Policy

The Regional Solicitation process and criteria were overhauled in 2014 to reflect new federal guidance and regional goals. These regional goals were defined through Thrive MSP 2040, the regional development framework for the metropolitan area. The region's long-range transportation plan, the 2040 Transportation Policy Plan (TPP), was developed to meet federal requirements but also reflect and help implement the regional goals established in Thrive. It is useful to understand the intent behind both Thrive and the TPP to ensure that all projects funded through the Regional Solicitation meet these shared goals. These funds are intended to implement the region's transportation plan and to address local problems identified in required comprehensive plans.

Table 1: Regional Solicitation Connection to Regional Policy

Prioritizing Criteria	Thrive Outcomes	TPP Goals
Role in the Regional Transportation System and Economy	ProsperityLivability	Access to DestinationsCompetitive Economy
Usage	LivabilityProsperity	Access to DestinationsCompetitive Economy
Equity and Housing Performance	EquityLivability	 Access to Destinations Leveraging Transportation Investments to Guide Land Use
Infrastructure Age	StewardshipSustainability	 Transportation System Stewardship
Congestion Reduction/Air Quality	ProsperityLivability	Healthy EnvironmentCompetitive Economy
Safety	LivabilitySustainability	Safety and Security
Multimodal Facilities and Existing Connections	ProsperityEquityLivabilitySustainability	Access to DestinationsTransportation and Land UseCompetitive Economy
Risk Assessment	Stewardship	 Transportation System Stewardship
Risk Assessment	Stewardship	 Transportation System Stewardship

While there are national goals for the region's transportation system, including the implementation of a performance-based planning approach to investments, federal legislation requires metropolitan areas to set their own goals. Projects funded through the Regional Solicitation do not need to be specifically named in the TPP because they must prove consistency with regional goals and policies to pass the qualifying review step of the Regional Solicitation process. In addition, the goals of the TPP are strongly reflected in the prioritizing criteria used to select projects shown in the following table.

Modal Categories and Application Categories

As depicted in Figure 1, the applications are grouped into three primary modal categories:

- 1. Roadways Including Multimodal Elements
- 2. Transit and Travel Demand Management (TDM) Projects
- 3. Bicycle and Pedestrian Facilities

Each of these modal categories includes three to five application categories for a total of 41–12 categories. Applicants for the Regional Solicitation will select the appropriate application category for their proposed project based on the mode requiring the largest percentage of cost. For instance, a roadway reconstruction project that includes a new sidewalk would apply under the Roadway Reconstruction/ Modernization application category because the roadway improvements are the largest cost for the project. If an applicant submits a project in the incorrect application category, the application may be disqualified. It is advised that applicants contact Metropolitan Council staff prior to submission if there are any questions about which application category is the most appropriate for their project.

Funding Availability, Minimums, and Maximums

A total of approximately \$180 million in federal funds is anticipated to be available in this solicitation for program years 2026 and 2027. As shown in Table 2, modal funding ranges have been established by TAB, based on historic levels, to give applicants an understanding of the general funding levels available by mode. TAB reserves the right to adjust these modal funding levels depending on the amount and quality of projects submitted. In addition, TAB approved a target to allocate approximately \$10 million to the Bridge Rehabilitation/Replacement category, as part of the Roadways Including Multimodal Elements category. Base-level 2026 and 2027 TDM funding for the TMOs and Metro Transit will be taken out of the Transit and TDM category for the next solicitation. Additionally, there is \$1.2 million of TDM funding that is available for 2024 and 2025 for innovative projects from the previous solicitation.

Table 2: Modal Funding Levels*

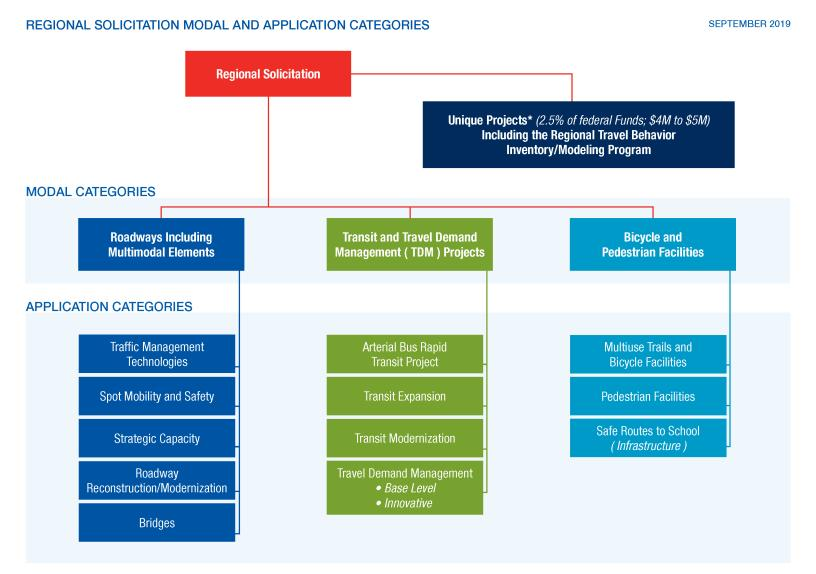
	Roadways Including Multimodal Elements	Transit and TDM	Bicycle and Pedestrian Facilities	Total
Modal	Range of 46%-65%	Range of 25%-35%	Range of 9%-20%	100%
Funding	Range of \$83M-\$117M	Range of \$45M-\$63M	Range of \$16M-\$36M	\$180M
Levels	Midpoint \$100M	Midpoint \$54M	Midpoint \$26M	(Est)*

^{* 2.5% (\$4}M-\$5M) will be set aside for unique projects out of the total funds available, leaving the remaining funds to be distributed to the above modes within the percentage ranges shown. Amounts shown assume that some level of over programming will occur, but TAB will determine the exact amount as part of project selection.

Within Roadways Including Multimodal Elements, at least one project will be funded from each of the five eligible functional classifications: A-minor arterial augmenters, connectors, expanders, and relievers, as well as non-freeway principal arterials.

Within the Transit modal category, there is an Arterial Bus Rapid Transit Project category. There is also a New Market guarantee to ensure that at least one Transit Expansion or Modernization project is funded that serves areas outside of Transit Market Area 1 and 2 from the Transportation Policy Plan for at least one end of the project. The combined maximum funding amount for bus rapid transit projects funded in the Arterial Bus Rapid Transit Project, Transit Expansion, and Transit Modernization categories will be \$32,000,000.

Approximately 2.5% of the total available funds available will be set-aside for Unique Projects, including the Travel Behavior Inventory/Regional Travel Model. These 2026 and 2027 funds will be allocated as part of the 2024 Regional Solicitation, closer to project implementation. TAB will first approve a funding level for the Travel Behavior Inventory/Regional Travel Model and then the remaining funds will be considered for any submitted Unique Projects. TAB may elect to fund Unique Projects at an amount lower than 2.5%, depending on the amount and quality of the submittals.



^{*}Unique projects are projects that do not fit in the scoring measures for other application categories. TAB will accept applications in the 2022 Solicitation for Unique projects to be funded with federal funds in 2024 and 2025.

Table 3 shows the minimum and maximum federal award for application categories that applicants can apply for as part of the Regional Solicitation. The values do not account for 20 percent local match minimum that applicants must contribute to the project. For unique projects, the minimum award is \$500,000 and the maximum award is the total amount available each funding cycle (approximately \$4,000,000 for the 2020 funding cycle).

Table 3: Regional Solicitation Funding Award Minimums and Maximums

Modal Application Categories	Minimum Federal Award	Maximum Federal Award					
Roadways Including Multimodal Elements	Roadways Including Multimodal Elements						
 Traffic Management Technologies (Roadway System Management) 	\$ 250 <u>500</u> ,000	\$3,500,000					
Spot Mobility and Safety	\$1,000,000	\$3,500,000					
Strategic Capacity (Roadway Expansion)	\$1,000,000	\$10,000,000					
Roadway Reconstruction/ Modernization	\$1,000,000	\$7,000,000					
Bridge Rehabilitation/Replacement	\$1,000,000	\$7,000,000					
Transit and TDM Projects							
Arterial Bus Rapid Transit Project	N/A	\$25,000,000					
Transit Expansion	\$500,000	\$7,000,000					
Transit Modernization	\$500,000	\$7,000,000					
Travel Demand Management (TDM)	\$100,000	\$500,000					
Bicycle and Pedestrian Facilities							
Multiuse Trails and Bicycle Facilities	\$250,000	\$5,500,000					
Pedestrian Facilities	\$250,000	\$ <mark>42</mark> ,000,000					
Safe Routes to School (Infrastructure Projects)	\$250,000	\$1,000,000					

The following pages include definitions, examples, and scoring overviews of each of the application categories.

Roadways Including Multimodal Elements

Traffic Management Technologies

Purpose: To fund traffic technology projects that reduce delay, emissions, and crashes.

Definition: An intelligent transportation system (ITS) or similar projects that primarily benefit roadway users. Traffic Management Technology projects can include project elements along a <u>single corridor</u>, <u>multiple corridor</u>, or within a specific geographic area such as a downtown area. <u>continuous route</u> (could be more than one roadway) or defined geographic area such as a downtown area. <u>To be</u> eligible, projects must make improvements to at least one A-minor arterial or non-freeway principal <u>arterial</u>. The system management project must make improvements to at least one A-minor arterial or non-freeway principal arterial as part of the project. Projects that are more transit-focused must apply in the Transit Modernization application category.

Examples of Traffic Management Technology Projects:

- Flashing yellow arrow traffic signals
- Traffic signal retiming projects
- Integrated corridor signal coordination
- Traffic signal control system upgrades
- New/replacement detectors
- Passive detectors for bicyclists and pedestrians
- Other emerging ITS technologies

- New/replacement traffic mgmt. centers
- New/replacement traffic communication
- New/replacement CCTV cameras
- New/replacement variable message signs & other info improvements
- New or replacement detectors
- Incident management coordination
- Vehicle to Infrastructure technology

Criteria and Measures	Points	% of Total Points
1. Role in the Regional Transportation System and Economy	175	16%
Measure A - Functional classification of project	50	
Measure B - Regional Truck Corridor Study Tiers	50	
Measure C - Integration within existing traffic management systems	50	
Measure D - Coordination with other agencies	25	
2. Usage	125	11%
Measure A - Current daily person throughput	85	
Measure B - Forecast 2040 average daily traffic volume	40	
3. Equity and Housing Performance	100	9%
Measure A – <u>Equity engagement</u>	<u>30</u>	
Measure B - Equity population benefits and impacts	<u>40</u>	
Measure C – Affordable housing access	<u>30</u>	
4. Infrastructure Age	75	7%
Measure A – Date of construction	75	
5. Congestion Reduction/Air Quality	200	18%
Measure A - Vehicle delay reduced	150	

Criter	a and Measures	Points	% of Total Points
	Measure B - Kg of emissions reduced	50	
6.	Safety	200	18%
	Measure A - Crashes reduced	50	
	Measure B – Safety issues in project area	150	
7.	Multimodal Elements and Existing Connections	50	5%
	Measure A - Transit, bicycle, or pedestrian project elements and connections	50	
8.	Risk Assessment	75	7%
	Measure A - Risk Assessment Form	75	
9.	Cost Effectiveness	100	9%
	Measure A – Cost effectiveness (total points awarded/total project cost)	100	
Total		1,100	

Spot Mobility and Safety

Purpose: To fund lower-cost, at-grade intersection projects that reduce delay and crashes.

Definition: An at-grade intersection or corridor-level intersection improvement project that focuses on mobility and safety (described as a Regional Mobility project under Spot Mobility in the TPP). New interchanges or projects that add new thru lane capacity (e.g., two-lane to four-lane expansions) should apply in the Strategic Capacity application category. Projects that address mobility and safety at multiple intersections on a corridor are encouraged. However, projects that propose to reconstruct the roadway for the length of the corridor should apply in the Roadway Reconstruction/Modernization application category.

Examples of Spot Mobility and Safety Projects:

- New or extended turn lanes at one or more intersections
- New intersection controls such as roundabouts or traffic signals
- Unsignalized or signalized reduced conflict intersections
- Other innovative/alternative intersection designs such as green t-intersections

Criteri	a and Measures	Points	% of Total Points
1.	Role in the Regional Transportation System and Economy	175 115	16 10%
	Measure A - Congestion within the Project Area, Level of Adjacent Congestion, Principal Arterial Intersection Conversion Study Priorities, or Congestion Management Safety Plan Opportunity Areas	100 70	
	Measure B - Regional Truck Corridor Study Tiers	75 45	
2.	Equity and Housing Performance	100	9%
	Measure A – Equity engagement	<u>30</u>	
	Measure B - Equity population benefits and impacts	<u>40</u>	
	Measure C – Affordable housing access	<u>30</u>	
3.	Congestion Reduction/Air Quality	275	25%
	Measure A - Vehicle delay reduced	200	
	Measure B - Kg of emissions reduced	75	
4.	Safety	275 335	25 <u>30</u> %
	Measure A - Crashes reduced	225 235	
	Measure B - Pedestrian Crash Reduction (Proactive)	50 100	
5.	Multimodal Elements and Existing Connections	100	9%
	Measure A - Transit, bicycle, or pedestrian project elements & connections	100	
6.	Risk Assessment	75	7%
	Measure A - Risk Assessment Form	75	
7.	Cost Effectiveness	100	9%
	Measure A - Cost effectiveness (total points awarded/total project cost)	100	
Total		1,100	

Strategic Capacity (Roadway Expansion)

Purpose: To fund regionally significant highway mobility projects, as prioritized in the Principal Arterial Intersection Conversion Study and the Congestion Management Process (CMP), that reduce delay and crashes and improve multimodal travel options.

Definition: A roadway project that adds thru-lane capacity (described as a Regional Mobility project under Strategic Capacity Enhancements in the TPP). Projects must be located on a non-freeway principal arterial or A-minor arterial functionally classified roadway, consistent with the latest TAB approved functional classification map. However, A-minor connectors cannot be expanded with new thru-lane capacity with these federal funds per regional policy.

Examples of Roadway Expansion Projects:

- New roadways
- Two-lane to four-lane expansions
- Other thru-lane expansions (excludes additions of a continuous center turn lane)
- Four-lane to six-lane expansions
- New interchanges with or without associated frontage roads
- Expanded interchanges with either new ramp movements or added thru lanes
- New bridges, overpasses and underpasses

Criter	a and Measures	Points	% of Total Points
1.	Role in the Regional Transportation System and Economy Measure A - Congestion within Project Area, Level of Adjacent Congestion, or Principal Arterial Intersection Conversion Study Priorities	210 80	19%
	Measure B - Connection to Total Jobs, Manufacturing/Distribution Jobs, and Students	50	
	Measure C - Regional Truck Corridor Study Tiers	80	
2.	Usage	175	16%
	Measure A - Current daily person throughput	110	
	Measure B - Forecast 2040 average daily traffic volume	65	
3.	Equity and Housing Performance	100	9%
	Measure A – Equity engagement	<u>30</u>	
	Measure B - Equity population benefits and impacts	<u>40</u>	
	Measure C – Affordable housing access	<u>30</u>	
4.	Infrastructure Age	40	4%
	Measure A - Date of construction	40	
5.	Congestion Reduction/Air Quality	150	14%
	Measure A - Vehicle delay reduced	100	
	Measure B - Kg of emissions reduced	50	
6.	Safety	150	14%

Criter	a and Measures	Points	% of Total Points
	Measure A - Crashes reduced	120	
	Measure B - Pedestrian Crash Reduction (Proactive)	30	
7.	Multimodal Elements and Existing Connections	100	9%
	Measure A - Transit, bicycle, or pedestrian project elements and connections	100	
8.	Risk Assessment	75	7%
	Measure A- Risk Assessment Form	75	
9.	Cost Effectiveness	100	9%
	Measure A – Cost effectiveness (total points awarded/total project cost)	100	
Total		1,100	

Roadway Reconstruction/Modernization

Purpose: To fund roadway preservation projects that improve infrastructure condition, reduce crashes, and enhance multimodal travel options.

Definition: A roadway project that does not add thru-lane capacity, but reconstructs, reclaims, and/or modernizes a corridor with improved safety, multimodal, or mobility elements (e.g., new turn lanes, traffic signal, or roundabout). Routine maintenance including mill and overlay projects are not eligible. Projects must be located on a non-freeway principal arterial or A-minor arterial functionally classified roadway, consistent with the latest TAB approved functional classification map.

Examples of Roadway Reconstruction/Modernization Projects:

- Intersection improvements, including innovative intersection designs
- Alternative intersections such as unsignalized or signalized reduced conflict intersections (one intersection or multiple intersections)
- Interchange reconstructions that do not involve new ramp movements or added thru lanes
- Turn lanes
- Two-lane to three-lane conversions (with a continuous center turn lane)
- Four-lane to three-lane conversions
- Roundabouts
- Addition or replacement of traffic signals
- Shoulder improvements
- Strengthening a non-10-ton roadway
- Raised medians, frontage roads, access modifications, or other access management
- Roadway improvements with the addition of multimodal elements
- Roadway improvements that add safety elements
- New alignments that replace an existing alignment and do not expand the number of lanes

Criter	a and Measures	Points	% of Total Points
1.	Role in the Regional Transportation System and Economy	105	10%
	Measure A - Connection to Total Jobs and Manufacturing/ Distribution Jobs	65	
	Measure B - Regional Truck Corridor Study Tiers	40	
2.	Usage	175	16%
	Measure A - Current daily person throughput	110	
	Measure B - Forecast 2040 average daily traffic volume	65	
3.	Equity and Housing Performance	100	9%
	Measure A – Equity engagement	30	
	Measure / Equity engagement	<u> </u>	
	Measure B - Equity population benefits and impacts	<u>30</u> <u>40</u>	
4.	Measure B - Equity population benefits and impacts	40	16%
4.	Measure B - Equity population benefits and impacts Measure C - Affordable housing access	<u>40</u> <u>30</u>	16%
4.	Measure B - Equity population benefits and impacts Measure C - Affordable housing access Infrastructure Age/Condition	40 30 175	16%

Criter	ia and Measures	Points	% of Total Points
	Measure A - Vehicle delay reduced	50	
	Measure B - Kg of emissions reduced	30	
6.	Safety	180	16%
	Measure A - Crashes reduced	150	
	Measure B – Pedestrian Crash Reduction (Proactive)	30	
7.	Multimodal Elements and Existing Connections	110	10%
	Measure A - Transit, bicycle, or pedestrian project elements and connections	110	
8.	Risk Assessment	75	7%
	Measure A- Risk Assessment Form	75	
9.	Cost Effectiveness	100	9%
	Measure A – Cost effectiveness (total points awarded/total project cost)	100	
Total		1,100	

Bridge Rehabilitation/Replacement

Purpose: To fund preservation and replacement projects for existing bridges to improve infrastructure condition and multimodal travel options.

Definition: A bridge rehabilitation or replacement project (with a clear span of over 20 feet) located on a non-freeway principal arterial or A-minor arterial functionally classified roadway, consistent with the latest TAB-approved functional classification map. Bridge structures that have a separate span for each direction of travel can apply for both spans as part of one application.

The bridge must carry vehicular traffic but may also include accommodations for other modes. Bridges that are exclusively for bicycle or pedestrian traffic must apply under one of the Bicycle and Pedestrian Facilities application categories. Rail-only bridges are not eligible for funding. Completely new bridges, interchanges, or overpasses should apply in the Strategic Capacity application category. Examples of Bridge Rehabilitation/Replacement Projects:

- Bridge rehabilitation of 20 or more feet with a National Bridge Inventory Condition rating of 6 or less.
- Bridge replacement of 20 or more feet with a National Bridge Inventory Condition rating of 4 or less.

Scorin			
Criter	ia and Measures	Points	% of Total Points
1.	Role in the Regional Transportation System and Economy	195	18%
	Measure A - Distance to the nearest parallel bridge	100	
	Measure B - Connection to Total Jobs, Manufacturing/Distribution Jobs, and post-secondary students	30	
	Measure C - Regional Truck Corridor Study tiers	65	
2.	Usage	130	12%
	Measure A - Current daily person throughput	100	
	Measure B - Forecast 2040 average daily traffic volume	30	
3.	Equity and Housing Performance	100	9%
	Measure A – Equity engagement	<u>30</u>	
	Measure B - Equity population benefits and impacts	<u>40</u>	
	Measure C – Affordable housing access	<u>30</u>	
4.	Infrastructure Condition	400	36%
	Measure A – National Bridge Inventory Condition	300	
	Measure B – Load-Posting	100	
5.	Multimodal Elements and Existing Connections	100	9%
	Measure A - Transit, bicycle, or pedestrian project elements & connections	100	
6.	Risk Assessment	75	7%
	Measure A - Risk Assessment Form	75	
7.	Cost Effectiveness	100	9%
	Measure A - Cost effectiveness (total points awarded/total cost)	100	
Total		1,100	

Arterial Bus Rapid Transit Project

Definition: An arterial bus rapid transit expansion project that is consistent with the definition in the Transportation Policy Plan (TPP). A new project can include extensions to existing or planned lines. Improvements to existing arterial BRT lines are not eligible and should apply under Transit Modernization. Highway BRT and Dedicated Guideway BRT are eligible in the Transit Expansion and Transit Modernization categories.

Scoring and Project Selection:

The arterial bus rapid transit project will not be evaluated with a scored application. TAB will select the arterial BRT project concurrent with other Regional Solicitation project selections. Background information on the potential arterial BRT lines and the prioritization through Network Next will be provided by Metro Transit along with a funding recommendation for TAB decision-making.

Transit Expansion

Purpose: To fund transit projects that provide new or expanded transit service/facilities with the intent of attracting new transit riders to the system and reducing emissions.

Definition: A transit project that provides new or expanded transit service/facilities with the intent of attracting new transit riders to the system. Expansion projects may also benefit existing or future riders, but the projects will be scored primarily on the ability to attract new riders. Routine facility maintenance and upkeep and fleet replacement is not eligible. Projects that deliver elements of a new arterial bus rapid transit (BRT) line are not eligible, although projects that benefit a wide range of services and users that includes arterial BRT lines may be eligible. If a project includes both expansion and modernization elements, it is the applicant's discretion to choose which application category the project would best fit. However, an application can be disqualified if it is submitted to the wrong category. It is suggested that applicants contact Council staff for consultation before the application deadline to determine eligibility.

Applications in the Transit Expansion category cannot include the reinstation of service to routes that were reduced or suspended as a result of the COVID-19 pandemic. Transit Expansion projects must be proposing expanded service beyond what existed prior to March 2020 service changes.

Examples of Transit Expansion Projects:

- Operating funds for new or expanded transit service
- Transit vehicles for new or expanded service
- Customer facilities along a route for new or expanded service, new transit centers or stations
- Park-and-ride facilities or expansions
- Highway BRT and Dedicated Guideway BRT

Criter	ia and Measures	Points	% of Total Points
1.	Role in the Regional Transportation System and Economy	100	9%
	Measure A – Connection to jobs and educational institutions	50	
	Measure B – Average number of weekday transit trips connected to the project	50	
2.	Usage	350	32%
	Measure A – New annual riders	350	
3.	Equity and Housing Performance	200	18%
	Measure A – Equity engagement	<u>60</u>	
	Measure B - Equity population benefits and impacts	<u>80</u>	
	Measure C – Affordable housing access	<u>60</u>	
4.	Emissions Reduction	200	18%
	Measure A – Total emissions reduced	200	
5.	Multimodal Elements and Existing Connections	100	9%
	Measure A – Bicycle and pedestrian elements of the project and connections	100	
6.	Risk Assessment	50	5%

Criteria and Measures	Points	% of Total Points
Measure A – Risk Assessment Form	50	
7. Cost Effectiveness	100	9%
Measure A – Cost effectiveness (total points awarded/total project cost)	100	
Total	1,100	

Transit Modernization

Purpose: To fund transit projects that make transit more attractive to existing riders by offering faster travel times between destinations or improving the customer experience.

Definition: A transit project that makes transit more attractive to existing riders by offering faster travel times between destinations or improving the customer experience. Modernization projects may also benefit new or future riders, but the projects will be scored primarily on the benefit to existing riders. Routine facility maintenance and upkeep and fleet replacement is not eligible. Projects that deliver elements of a new arterial bus rapid transit (BRT) line are not eligible, although projects that benefit a wide range of services and users that includes arterial BRT lines may be eligible. Projects associated wholly or in part with new service/facilities intended to attract new transit riders, such as the purchase of new buses or expansion of an existing park-and-ride, should apply in the Transit Expansion application category. If a project includes both expansion and modernization elements, it is the applicant's discretion to choose which application category the project would best fit. Council staff can be consulted before the application deadline to determine a project's eligibility.

Examples of Transit Modernization Projects:

- Improved boarding areas, lighting, or safety and security equipment, real-time signage;
- Passenger waiting facilities, heated facilities or weather protection
- New transit maintenance and support facilities/garages or upgrades to existing facilities
- Intelligent transportation system (ITS) measures that improve reliability and the customer experience on a specific transit route or in a specific area
- Improved fare collection systems
- Multiple eligible improvements along a route
- Highway BRT and Dedicated Guideway BRT

scoring:					
Criter	ia and Measures	Points	% of Total Points		
1.	Role in the Regional Transportation System and Economy	100	9%		
	Measure A – Connection to jobs and educational institutions	50			
	Measure B – Average number of weekday transit trips connected to the project	50			
2.	Usage	325	30%		
	Measure A – Total existing annual riders	325			
3.	Equity and Housing Performance	175	16%		
	Measure A – Equity engagement	<u>60</u>			
	Measure B - Equity population benefits and impacts	<u>80</u>			
	Measure C – Affordable housing access	<u>60</u>			
4.	Emissions Reduction	50	5%		
	Measure A – Description of emissions reduced	50			
5.	Service and Customer Improvements	200	18%		
	Measure A – Project improvements for transit users	100			
6.	Multimodal Elements and Existing Connections	100	9%		

Criter	ia and Measures	Points	% of Total Points
	Measure A – Bicycle and pedestrian elements of the project and connections	100	
7.	Risk Assessment	50	5%
	Measure A – Risk Assessment Form	50	
8.	Cost Effectiveness	100	9%
	Measure A – Cost effectiveness (total points awarded/total project cost)	100	
Total		1,100	

Travel Demand Management (TDM)

Purpose: To fund lower-cost, innovative TDM projects that reduce emissions and vehicle miles traveled (VMT) in congested corridors.

Definition: Travel demand management (TDM) provides residents/commuters of the Twin Cities Metro Area with greater choices and options regarding how to travel in and throughout the region. Projects should reduce the congestion and emissions during the peak period. Similar to past Regional Solicitations, base-level TDM funding for the Transportation Management Organizations (TMOs) and Metro Transit will be not part of the competitive process.

Examples of TDM Projects:

- Bikesharing
- Carsharing
- Telework strategies
- Carpooling
- Parking management
- Managed lane components

Criter	a and Measures	Points	% of Total Points
1.	Role in the Regional Transportation System and Economy	200	18%
	Measure A - Ability to capitalize on existing regional transportation facilities and resources	200	
2.	Usage	100	9%
	Measure A – Users	100	
3.	Equity and Housing Performance	150	14%
	Measure A – Equity engagement	<u>45</u>	
	Measure B - Equity population benefits and impacts	<u>60</u>	
	Measure C – Affordable housing access	<u>45</u>	
4.	Congestion Reduction/Air Quality	300	27%
	Measure A - Congested roadways in project area	150	
	Measure B - VMT reduced	150	
5.	Innovation	200	18%
	Measure A - Project innovations and geographic expansion	200	
6.	Risk Assessment	50	5%
	Measure A - Technical capacity of applicant's organization	25	
	Measure B - Continuation of project after initial federal funds are expended	25	
7.	Cost Effectiveness	100	9%
	Measure A – Cost effectiveness (total points awarded/total cost)	100	
Total		1,100	

Multiuse Trails and Bicycle Facilities

Purpose: To fund multiuse trail and bicycle facilities that increase the availability and attractiveness of bicycling, walking, or rolling by improving safety: reducing or eliminating user barriers: and improving the Regional Bicycle Transportation Network (RBTN).

Definition: A project that benefits bicyclists (or bicyclists and other non-motorized users). All projects must have a transportation purpose (i.e., connecting people to destinations). A facility may serve both a transportation purpose and a recreational purpose. Multiuse trail bridges or underpasses should apply in this application category instead of the Pedestrian Facilities application category given the nature of the users and the higher maximum award amount. Routine maintenance activities on a multiuse trail or bicycle facility are not eligible for funding. As defined by the FHWA, examples of routine maintenance activities include shrub and brush removal or minor drainage improvements. In order to be eligible for funding, reconstruction projects must be replacing a facility at the end of its useful life or include improvements to the facility (e.g., ADA, safety, other deficiencies). Resurfacing of a facility is eligible only if other improvements to the facility are also included in the proposed project.

Examples of Multiuse Trail and Bicycle Facility Projects:

- Multiuse trails
- Trail bridges/underpasses
- On-street bike lanes

 Filling multiple gaps, improving multiple crossings, or making other similar improvements along a trail corridor

Criteri	a and Measures	Points	% of Total Points
1.	Role in the Regional Transportation System and Economy	200	18%
	Measure A - Identify location of project relative to Regional Bicycle Transportation Network	200	
2.	Potential Usage	200	18%
	Measure A - Existing population and employment within 1 mile	200	
3.	Equity and Housing Performance	120	11%
	Measure A – Equity engagement	<u>36</u>	
	Measure B - Equity population benefits and impacts	<u>48</u>	
	Measure C – Affordable housing access	<u>36</u>	
4.	Deficiencies and Safety	250	23%
	Measure A – Gaps closed/barriers removed and/or continuity between jurisdictions improved by the project	100	
	Measure B - Deficiencies corrected or safety problems addressed	150	
5.	Multimodal Facilities and Existing Connections	100	9%
	Measure A - Transit or pedestrian elements and connections	100	
6.	Risk Assessment/Public Engagement	130	12%
	Measure A - Risk Assessment Form	130	
7.	Cost Effectiveness	100	9%
	Measure A – Cost effectiveness (total points awarded/total cost)	100	
Total		1,100	

Pedestrian Facilities (Sidewalks, Streetscaping, and ADA)

Purpose: To fund pedestrian facility projects that focus on increasing the availability and attractiveness of walking or rolling by improving safety and removing gaps in the system.

Definition: A project that primarily benefits pedestrians as opposed to multiple types of non-motorized users. Most non-motorized projects should apply in the Multiuse Trail and Bicycle Facilities application category. All projects must relate to surface transportation. A facility may serve both a transportation purpose and a recreational purpose; a facility that connects people to recreational destinations may be considered to have a transportation purpose. Multiuse trail bridges or underpasses should apply in the Multiuse Trail and Bicycle Facilities application category instead of this application category given the nature of the users and the higher maximum awards. Routine maintenance activities on a pedestrian facility are not eligible for funding. As defined by the FHWA, examples of routine maintenance activities include shrub and brush removal or minor drainage improvements. In order to be eligible for funding, reconstruction projects must be replacing a facility at the end of its useful life or include improvements to the facility (e.g., ADA, safety, other deficiencies). Resurfacing of a facility is eligible only if other improvements to the facility are also included in the proposed project.

Examples of Pedestrian Facility Projects:

- Sidewalks
- Streetscaping
- Americans with Disabilities Act (ADA) improvements
- Making similar improvements in a concentrated geographic area, such as sidewalk gap closure throughout a defined neighborhood or downtown area

Criteri	a and Measures	Points	% of Total Points
1.	Role in the Regional Transportation System and Economy	150	14%
	Measure A - Connection to Jobs and Educational Institutions	150	
2.	Potential Usage	150	14%
	Measure A - Existing population within ½ mile	150	
3.	Equity and Housing Performance	120	11%
	Measure A – Equity engagement	<u>36</u>	
	Measure B - Equity population benefits and impacts	<u>48</u>	
	Measure C – Affordable housing access	<u>36</u>	
4.	Deficiencies and Safety	300	27%
	Measure A - Barriers overcome or gaps filled	120	
	Measure B - Deficiencies corrected or safety problems addressed	180	
5.	Multimodal Facilities and Existing Connections	150	14%
	Measure A - Transit or bicycle elements of the project and connections	150	
6.	Risk Assessment/Public Engagement	130	12%
	Measure A - Risk Assessment Form	130	
7.	Cost Effectiveness	100	9%

Criteria and Measures	Points	% of Total Points
Measure A – Cost effectiveness (total points awarded/total project cost)	100	
Total	1,100	

Safe Routes to School (Infrastructure Projects)

Purpose: To fund Safe Route to School infrastructure projects that focus on improving safety around school sites.

Definition: An infrastructure project that is within a two-mile radius and directly benefiting a primary, middle, or high school site.

Examples of Safe Routes to School Infrastructure Projects:

- Sidewalks benefiting people going to the school
- Multiuse trails benefiting people going to the school
- Improved crossings benefiting people going to the school
- Multiple improvements

Criter	a and Measures	Points	% of Total Points
1.	Relationship between Safe Routes to School Program Elements	250	23%
	Measure A - Describe how project addresses <u>5-6</u> Es* of SRTS program	170	
	Measure B – Completion of Safe Routes to School Plan or local plan	80	
2.	Potential Usage	250	23%
	Measure A - Average share of student population that bikes or walks	170	
	Measure B - Student population within school's walkshed	80	
3.	Equity and Housing Performance	120	11%
	Measure A – Equity engagement	<u>36</u>	
	Measure B - Equity population benefits and impacts	<u>48</u>	
	Measure C – Affordable housing access	<u>36</u>	
4.	Deficiencies and Safety	250	23%
	Measure A - Barriers overcome or gaps filled	100	
	Measure B - Deficiencies corrected or safety problems addressed	150	
5.	Risk Assessment/Public Engagement	130	12%
	Measure A - Public engagement process	45	
	Measure B - Risk Assessment Form	85	
6.	Cost Effectiveness	100	9%
	Measure A – Cost effectiveness (total points awarded/total project cost)	100	
Total		1,100	

^{*} The 5-6 Es of Safe Routes to School include Evaluation, Education, Encouragement, Equity, Engagement, and Engineering of Safe Routes to School include Evaluation, Engineering, Education, Encouragement, and Enforcement.

Project applicants can also "bundle" two or more projects together, but they must either be:

- Projects located along the same corridor (e.g., filling multiple trail gaps along a trail corridor or projects at stops/stations along a transit route)
- Similar improvements within a defined neighborhood or downtown area (e.g., adding benches along the sidewalks in a downtown area)

Traffic management technologies projects are exempt from the bundling rules.

Bundling of independent projects that are not related to one another as described above are not allowed. For eligible bundled projects, when doing scoring of multiple locations, an average will be used for geographically based measures.

Applicants are encouraged to contact TAB Coordinator Elaine Koutsoukos at *Elaine.koutsoukos@metc.state.mn.us*, if they have questions regarding project bundling.

General Process and Rules

- 1. Project sponsors must incur the cost of the project prior to repayment. Costs become eligible for reimbursement only after a project has been approved by MnDOT State-Aid and the appropriate USDOT modal agency.
- 2. Projects may apply for both the Regional Solicitation and the Highway Safety Improvement Program (HSIP), but projects can only be awarded funds from one of the two programs.
- 3. Projects selected to receive federal funding through this solicitation will be programmed in the regional TIP in years 2026 and 2027, taking into consideration the applicant's request and the TAB's balancing of available funds.
- 4. The fundable amount of a project is based on the original submittal. TAB must approve any significant change in the scope or cost of an approved project as described in TAB's Scope Change Policy. http://www.metrocouncil.org/Transportation/Planning-2/Transportation-Funding/Regional-Solicitation/Regional-Scope-Change-Policy.aspx
- 5. A project will be removed from the program if it does not meet its program year. The program year aligns with the state fiscal year. For example, if the project is programmed for 2026 in the TIP, the project program year begins July 1, 2025, and ends June 30, 2026. Projects selected from this solicitation will be programmed in 2026 and 2027. The Regional Program Year Policy outlines the process to request a one-time program year extension. http://www.metrocouncil.org/Transportation/Planning-2/Transportation-Funding/Regional-Solicitation/TAB-Regional-Program-Year-Policy-(PDF-154-KB).aspx
- 6. Applicants for transit projects should be aware of the schedule and associated time lag for receiving federal funds for transit vehicle and transit operating projects. Applicants are encouraged to contact Michael Hochhalter at the Metropolitan Council Michael.hochhalter@metc.state.mn.us or 651-602-1961 for more details on selecting a preferred program year as part of the application given this time lag.
- 7. Transit projects will be given an opportunity to have their ridership projections reviewed by Council staff prior to submittal in order to determine whether the scoring methodology is sound. Any applicant wanting to have an optional review should submit draft ridership information to the TAB Coordinator two weeks prior to the application deadline.
- 8. The announcement of funding availability is posted on the Metropolitan Council website and emailed to local stakeholders.

- 9. The applicant must show that the project meets all of the qualifying requirements of the appropriate application category to be eligible to be scored and ranked against other projects. Applicants whose projects are disqualified may appeal and participate in the review and determination of eligibility at the Technical Advisory Committee Funding & Programming (TAC F&P) Committee meeting.
- 10. A set of prioritizing criteria with a range of points assigned is provided for each application category. The applicant must respond directly to each prioritizing criterion in order for it to be scored and receive points. Projects are scored based on how well the response meets the requirements of the prioritizing criteria and, in some cases, how well the responses compare to those of other qualifying applications in the same project application category.
- 11. Members of the TAC F&P or other designees will evaluate the applications and prepare a ranked list of projects by application category based on a total score of all the prioritizing criteria. The TAC will forward the ranked list of projects with funding options to TAB. TAB may develop its own funding proposals. TAB will then recommend a list of projects to be included in the region's TIP and the Metropolitan Council concurs. TAB submits the Draft TIP to the Metropolitan Council for concurrence.
- 12. TAB may or may not choose to fund at least one project from each application category.
- 13. Scoring committees have the option to recommend a deviation from the approved scoring guidance if a rationale for the deviation is provided to the TAC Funding and Programming Committee.
- 14. For many of the quantitative measures in the Regional Solicitation, the scoring guidance gives the top project 100% of the points and the remaining projects a proportionate share of the full points. If there is a high-scoring outlier on a particular measure, the TAC F&P Chair, TAB Coordinator, and Council staff will need to approve the scorer will have the option to proratinge the other scores based on the second highest scoring project instead of the top project or similar approach.
- 15. TAB will only fund a roadway or bridge project on a roadway that is spaced at least 3.5 miles away from the center point of another funded project on the same roadway (only applies to two separate applications selected in the same solicitation).
- 16. TAB will not fund more than one transit capital project in a transitway corridor (only applies to two separate applications selected in the same solicitation).
- 15. TAB will not fund more than one bicycle or pedestrian facility project in the same corridor (only applies to two separate applications selected in the same solicitation). For trails, a funded project may be on the same trail facility as another funded project as long as the two projects serve different users and destinations. TAB will not fund more than one project in the same application category that is immediately adjacent to another submitted project on the same corridor (only applies to two separate applications selected in the same solicitation). For example, an applicant cannot break up the project into two separate applications to increase their funding award in the same solicitation cycle.
- 47.16. As a first step to better engage with Minnesota's Tribal Nations, a map of the selected projects will be distributed to the Minnesota Indian Affairs Council (MIAC) so that project sponsors will have ample time to coordinate on projects that potentially impacted culturally sensitive land. MIAC is also adding a query function to its website to help identify the overlap of projects areas and culturally sensitive land. Project sponsors may want to inquire about their project locations early in the project development process. Additional coordination between the MPO and Tribal Nations is expected in other areas of the MPO's work.

Project Schedule To be updated

Contacts

For general questions about the Regional Solicitation, please contact:

Elaine Koutsoukos, TAB Coordinator, *Elaine.Koutsoukos@metc.state.mn.us*

To request special accommodation for submitting Regional Solicitation applications, please email webteam@metc.state.mn.us.

Technical Assistance Contacts

Table 5 provides contacts for technical assistance in providing necessary data in order to address various prioritizing criteria. Before contacting any technical expert below, please use existing local sources. Local experts in many cases are the appropriate contact for much of the data needed to respond to criteria. In some instances, it may take five or more workdays to provide the requested data. Please request data as soon as possible.

Table 5. Technical Assistance Contacts

Subject	Name	Agency	Email	Phone Number
General	Elaine	TAB	Elaine.koutsoukos@metc.state.mn.us	(651) 602-1717
	Koutsoukos	Met	Joseph.barbeau@metc.state.mn.us	(651) 602-1705
	Joe Barbeau	Council		
Traffic Volumes				
Freeway (Realtime / Hourly)	Jason Junge	MnDOT	Jason.Junge@state.mn.us	(651) 234-7875
AADT	Christy	MnDOT	Christy.prentice@state.mn.us	(651) 366-3844
	Prentice	MnDOT	Gene.hicks@state.mn.us	(651) 366-3856
	Gene Hicks			
Heavy Commercial	John Hackett	MnDOT	John.Hackett@state.mn.us	(651) 366-3851
2040 Projections	Jonathan Ehrlich	Met Council	_Jonathan.ehrlich@metc.state.mn.us	(651) 602-1408
	Jim Henrickson	MnDOT	jim.henricksen@state.mn.us	(651) 234-7782
Synchro	Kevin Sommers	MnDOT	Kevin.Sommers@state.mn.us	(651) 234-7844
Crashes	Cherzon Riley	MnDOT	Cherzon.riley@state.mn.us	(612) 322-1080
Freeway Management	Terry Haukom	MnDOT	Terry.haukom@state.mn.us	(651) 234-7980
Trunk Highway Traffic Signals				
Signal Operations	Mike Fairbanks	MnDOT	Mike.Fairbanks@state.mn.us	(651) 234-7819
Signal/Lighting Design	Greg Kern	MnDOT	Gregory.kern@sate.mn.us	(651) 234-7877

Subject	Name	Agency	Email	Phone Number
State Aid Standards	Colleen Brown	MnDOT	Colleen.brown@state.mn.us	(651) 234-7779
Bikeway/Walkway Standards	Mackenzie Turner Bargen	MnDOT	Mackenzie.turnerbargen@state.mn.us	(651) 234-7879
Interchange Approvals	Michael Corbett	MnDOT	Michael.J.Corbett@state.mn.us	(651) 234-7793
Safe Routes to School	Dave Cowan	MnDOT	Dave.Cowan@state.mn.us	(651) 366-4180
Regional Bicycle Transportation Network and Bicycle Barriers	Steve Elmer	Met Council	Steven.elmer@metc.state.mn.us	(651) 602-1756
Housing	Hilary Lovelace	Met Council	hilary.lovelace@metc.state.mn.us	(651)-602-1555
Equity Measures	Heidi Schallberg	Met Council	Heidi.schallberg@metc.state.mn.us	(651) 602-1721
Demographics by TAZ	Dennis Farmer	Met Council	Dennis.farmer@metc.state.mn.us	(651) 602-1552
Transit Ridership	Daniel Pena	Met Council	daniel.pena@metc.state.mn.us	(651) 602-1721
Transit Funding Timeline	Michael Hochhalter	Met Council	Michael.hochhalter@metc.state.mn.us	(651) 602-1961
Emissions Data	Dennis Farmer	Met Council	Dennis.farmer@metc.state.mn.us	(651) 602-1552
Principal Arterial Intersection Conversion Study	Steve Peterson	Met Council	Steven.peterson@metc.state.mn.us	(651) 602-1819
Regional Truck Highway Corridor Study	Steve Elmer	Met Council	Steven.elmer@metc.state.mn.us	(651) 602-1756
Congestion Management Safety Plan	Michael Corbett	MnDOT	Michael.J.Corbett@state.mn.us	(651) 234-7793
MnDOT support letter	Molly McCartney	MnDOT	molly.mccartney@state.mn.us	(651) 234-7789

QUALIFYING REQUIREMENTS

September 15, 2021

The applicant must show that the project meets all of the qualifying requirements to be eligible to be scored and ranked against other projects. All qualifying requirements must be met before completing an application. Applicants whose projects are disqualified may appeal and participate in the review and determination of eligibility at the Technical Advisory Committee (TAC) Funding & Programming Committee meeting. For questions contact Elaine Koutsoukos at *Elaine.Koutsoukos@metc.state.mn.us*.

By s	selecting each checkbox, the applicant confirms compliance with the following project requirements:
1. I	Projects The project must be consistent with the goals and policies in these adopted regional plans: Thrive MSP 2040 (2014), the 2040 Transportation Policy Plan (2021), the 2040 Regional Parks Policy Plan (2018), and the 2040 Water Resources Policy Plan (2015). https://metrocouncil.org/Planning/Projects/Thrive-2040.aspx
□С	check the box to indicate that the project meets this requirement.
-	The project must be consistent with the 2040 Transportation Policy Plan. Reference the 2040 Transportation Plan goals, objectives, and strategies that relate to the project. Briefly list the goals, objectives, strategies, and associated pages:
 	The project or the transportation problem/need that the project addresses must be in a local planning or programming document. Reference the name of the appropriate comprehensive plan, regional/statewide plan, capital improvement program, corridor study document [studies on trunk highway must be approved by the Minnesota Department of Transportation and the Metropolitan Council], or other official plan or program of the applicant agency [includes Safe Routes to School Plans] that the project is included in and/or a transportation problem/need that the project addresses. List the applicable documents and pages: Unique projects are exempt from this qualifying requirement because of their innovative nature.
 	The project must exclude costs for studies, preliminary engineering, design, or construction engineering. Right-of-way costs are only eligible as part of transit stations/stops, transit terminals, park-and-ride facilities, or pool-and-ride lots. Noise barriers, drainage projects, fences, landscaping, etc., are not eligible for funding as a standalone project, but can be included as part of the larger submitted project, which is otherwise eligible. Unique project costs are limited to those that are federally eligible.
□С	theck the box to indicate that the project meets this requirement.
(Applicant is a public agency (e.g., county, city, tribal government, transit provider, etc.) or non-profit organization (TDM and Unique Projects applicants only). Applicants that are not State Aid cities or counties in the seven-county metro area with populations over 5,000 must contact the MnDOT Metro State Aid Office prior to submitting their application to determine if a public agency sponsor is required.
□С	theck the box to indicate that the project meets this requirement.

- 6. Applicants must not submit an application for the same project elements in more than one funding application category.
- ☐ Check the box to indicate that the project meets this requirement.
- 7. The requested funding amount must be more than or equal to the minimum award and less than or equal to the maximum award. The cost of preparing a project for funding authorization can be substantial. For that reason, minimum federal amounts apply. Other federal funds may be combined with the requested funds for projects exceeding the maximum award, but the source(s) must be identified in the application. Funding amounts by application category are listed below in Table 1. For unique projects, the minimum award is \$500,000 and the maximum award is the total amount available each funding cycle (approximately \$4,000,000 for the 2020 funding cycle).

Table 1: Regional Solicitation Funding Award Minimums and Maximums

Modal Application Categories	Minimum Federal Award	Maximum Federal Award					
Roadways Including Multimodal Elements							
 Traffic Management Technologies (Roadway System Management) 	\$ 250 500,000	\$3,500,000					
Spot Mobility and Safety	\$1,000,000	\$3,500,000					
Strategic Capacity (Roadway Expansion)	\$1,000,000	\$10,000,000					
Roadway Reconstruction/ Modernization	\$1,000,000	\$7,000,000					
Bridge Rehabilitation/Replacement	\$1,000,000	\$7,000,000					
Transit and TDM Projects							
Arterial Bus Rapid Transit Project	N/A	\$25,000,000					
Transit Expansion	\$500,000	\$7,000,000					
Transit Modernization	\$500,000	\$7,000,000					
Travel Demand Management (TDM)	\$100,000	\$500,000					
Bicycle and Pedestrian Facilities							
Multiuse Trails and Bicycle Facilities	\$250,000	\$5,500,000					
Pedestrian Facilities	\$250,000	\$ <mark>4</mark> 2,000,000					
Safe Routes to School (Infrastructure Projects)	\$250,000	\$1,000,000					

- 8. The project must comply with the Americans with Disabilities Act (ADA).
- ☐ Check the box to indicate that the project meets this requirement.
- 9. In order for a selected project to be included in the Transportation Improvement Program (TIP) and approved by USDOT, the public agency sponsor must either have a current Americans with Disabilities Act (ADA) self-evaluation or transition plan that covers the public right of way/transportation, as required under Title II of the ADA. The plan must be completed by the local agency before the Regional Solicitation application deadline. For the 2024 Regional Solicitation funding cycle, this requirement may include that the plan is updated within the past five years.

☐ The applicant is a public agency that employs 50 or more people and has a completed ADA transition plan that covers the public right of way/transportation. Date plan completed by governing body and link to plan:
☐ The applicant is a public agency that employs fewer than 50 people and has a completed ADA self-evaluation that covers the public rights of way/transportation. Date self-evaluation completed and link to plan:
☐ (TDM <u>and Unique Project Applicants Only)</u> The applicant is not a public agency subject to the self-evaluation requirements in Title II of the ADA.
10. The project must be accessible and open to the general public.
☐ Check the box to indicate that the project meets this requirement.
11. The owner/operator of the facility must operate and maintain the project year-round for the useful life of the improvement, per <i>FHWA direction established 8/27/2008 and updated4/15/2019</i> . Unique projects are exempt from this qualifying requirement.
☐ Check the box to indicate that the project meets this requirement.
12. The project must represent a permanent improvement with independent utility. The term "independent utility" means the project provides benefits described in the application by itself and does not depend on any construction elements of the project being funded from other sources outside the regional solicitation, excluding the required non-federal match.
Projects that include traffic management or transit operating funds as part of a construction project are exempt from this policy.
☐ Check the box to indicate that the project meets this requirement.
13. The project must not be a temporary construction project. A temporary construction project is defined as work that must be replaced within five years and is ineligible for funding. The project must also not be staged construction where the project will be replaced as part of future stages. Staged construction is eligible for funding as long as future stages build on, rather than replace, previous work.
☐ Check the box to indicate that the project meets this requirement.
14. The project applicant must send written notification regarding the proposed project to all affected state and local units of government prior to submitting the application.
☐ Check the box to indicate that the project meets this requirement.
Roadways Including Multimodal Elements 1. All roadway and bridge projects must be identified as a principal arterial (non-freeway facilities only) or A-minor arterial as shown on the latest TAB approved roadway functional classification map.
☐ Check the box to indicate that the project meets this requirement.

2.	Roadway Strategic Capacity and Reconstruction/Modernization and Spot Mobility projects only: The project must be designed to meet 10-ton load limit standards.
	Check the box to indicate that the project meets this requirement.
3.	Bridge Rehabilitation/Replacement and Strategic Capacity projects only: Projects requiring a grade-separated crossing of a principal arterial freeway must be limited to the federal share of those project costs identified as local (non-MnDOT) cost responsibility using MnDOT's "Cost Participation for Cooperative Construction Projects and Maintenance Responsibilities" manual. In the case of a federally funded trunk highway project, the policy guidelines should be read as if the funded trunk highway route is under local jurisdiction.
	Check the box to indicate that the project meets this requirement.
4.	Bridge Rehabilitation/Replacement projects only: The bridge must carry vehicular traffic. Bridges can carry traffic from multiple modes. However, bridges that <u>are exclusively</u> for bicycle or pedestrian traffic must apply under one of the Bicycle and Pedestrian Facilities application categories. Rail-only bridges are ineligible for funding.
	Check the box to indicate that the project meets this requirement.
5.	Bridge Rehabilitation/Replacement projects only: The length of the bridge <u>clear span</u> must <u>equal or_</u> exceed 20 feet.
	Check the box to indicate that the project meets this requirement.
6.	Bridge Rehabilitation/Replacement projects only : The bridge must have a National Bridge Inventory Rating of 6 or less for rehabilitation projects and 4 or less for replacement projects.
	Check the box to indicate that the project meets this requirement.
7.	Roadway Strategic Capacity, Reconstruction/Modernization, and Bridge Rehabilitation/Replacement projects only: All roadway projects that involve the construction of a new/expanded interchange or new interchange ramps must have approval by the Metropolitan Council/MnDOT Interchange Planning Review Committee prior to application submittal. Please contact Michael Corbett at MnDOT (<i>Michael.J.Corbett@state.mn.us</i> or 651-234-7793) to determine whether your project needs to go through this process as described in Appendix F of the 2040 Transportation Policy Plan.
	Check the box to indicate that the project meets this requirement.
	cycle and Pedestrian Facilities Projects Only All projects must relate to surface transportation. As an example, for multiuse trail and bicycle facilities, surface transportation is defined as primarily serving a commuting purpose and/or that connect two destination points. A facility may serve both a transportation purpose and a recreational purpose; a facility that connects people to recreational destinations may be considered to have a transportation purpose.
	Check the box to indicate that the project meets this requirement.

2.	Multiuse Trails on Active Railroad Right-of-Way: All multiuse trail projects that are located withir right-of-way occupied by an active railroad must attach an agreement with the railroad that this right-of-way will be used for trail purposes.
	Check the box to indicate that the project meets this requirement. (Attach agreement)
	Check the box to indicate that the project is not in active railroad right-of-way.
3.	Multiuse Trails and Bicycle Facilities projects only: All applications must include a letter from the operator of the facility confirming that they will remove snow and ice for year-round bicycle and pedestrian use. The Minnesota Pollution Control Agency has a <u>resource for best practices when using salt</u> .
	Check the box to indicate that the project meets this requirement.
4.	Safe Routes to School projects only: All projects must be located within a two-mile radius of the associated primary, middle, or high school site.
	Check the box to indicate that the project meets this requirement.
5.	Safe Routes to School projects only: All schools benefitting from the SRTS program must conduct after-implementation surveys. These include the <u>student travel tally form</u> and the <u>parent survey</u> available on the <u>National Center for SRTS website</u> . The school(s) must submit the after-evaluation data to the National Center for SRTS within a year of the project completion date. Additional guidance regarding evaluation can be found at the <u>MnDOT SRTS website</u> .
	Check the box to indicate that the applicant understands this requirement and will submit data to the tional Center for SRTS within one year of project completion.
	Transit and Travel Demand Management (TDM) Projects Only Transit Expansion projects only: The project must provide a new or expanded transit facility or service. Applications cannot include the reinstation of service to routes that were reduced or suspended as a result of the COVID-19 pandemic. Transit Expansion projects must be proposing expanded service beyond what existed prior to March 2020 service changes.
	Check the box to indicate that the project meets this requirement.
2.	Transit Expansion projects only: The applicant must have the capital and operating funds necessary to implement the entire project and commit to continuing to fund the service or facility project beyond the initial three-year funding period for transit operating funds if the applicant continues the project.
	Check the box to indicate that the project meets this requirement.
3.	Transit Expansion and Transit Modernization projects only: The project is not eligible for either capital or operating funds if the corresponding capital or operating costs have been funded in a previous solicitation. However, Transit Modernization projects are eligible to apply in multiple solicitations if new project elements are being added with each application. Each transit application must show independent utility and the points awarded in the application should only account for the improvements listed in the application.

☐ Check the box to indicate that the project meets this requirement.
4. Transit Expansion and Transit Modernization projects only: The applicant must affirm that the are able to implement a Federal Transit Administration (FTA) funded project in accordance with the grant application, Master Agreement, and all applicable laws and regulations, using sound management practices. Furthermore, the applicant must certify that they have the technical capacity to carry out the proposed project and manage FTA grants in accordance with the grant agreement, sub recipient grant agreement (if applicable), and with all applicable laws. The applicant must certify that they have adequate staffing levels, staff training and experience, documented procedures, ability to submit required reports correctly and on time, ability to maintain project equipment, and ability to comply with FTA and grantee requirements.
☐ Check the box to indicate that the project meets this requirement.
 Travel Demand Management projects only: The applicant must be properly categorized as a subrecipient in accordance with <u>2CFR200.330</u>.
☐ Check the box to indicate that the project meets this requirement.
 Travel Demand Management projects only: The applicant must adhere to Subpart E Cost Principles of <u>2CFR200</u> under the proposed subaward.
☐ Check the box to indicate that the project meets this requirement.

APPLICATION: REGIONAL SOLICITATION FOR TRANSPORTATION PROJECTS IN 2026 AND 2027

June 4, 2021

Complete and submit the following online application by 4 p.m. on ______

For questions contact Elaine Koutsoukos at *Elaine.Koutsoukos@metc.state.mn.us*.

		IECT	INIEO	DNAA	TION
\mathbf{P}	ĸIJ		INFU	IKIVIA	IICIN

becomes available): 2023

1.	PROJECT NAME:				
2.	PRIMARY COUNTY WHERE THE PROJECT IS LOCATED: (Select from drop down list)				
3. CITIES OR TOWNSHIPS WHERE THE PROJECT IS LOCATED:					
4.	4. JURISDICTIONAL AGENCY (IF DIFFERENT THAN THE APPLICANT):				
5.	BRIEF PROJECT DESCRIPTION (Include location, road name/functional class, type of improvement, etc. – limit to 400 words):				
6.	TRANSPORTATION IMPROVEMENT PROGRAM (TIP) DESCRIPTION – will be used in TIP if the project is selected for funding. See <u>MnDOT's TIP description guidance</u> :				
7.	PROJECT LENGTH (to the nearest one-tenth of a mile):				
PI	PROJECT FUNDING				
8.	Are you applying for competitive funds from another source(s) to implement this project? Yes No If yes, please identify the source(s):				
9.	FEDERAL AMOUNT: \$				
10	. MATCH AMOUNT: \$ (Minimum of 20% of the project total)				
11	. PROJECT TOTAL: \$				
12	. MATCH PERCENTAGE (Minimum of 20%): (Compute the match percentage by dividing the match amount by the project total)				
13	SOURCE OF MATCH FUNDS (A minimum of 20% of the total project cost must come from non-federal sources; additional match funds over the 20% minimum can come from other federal sources):				
14	. PROGRAM YEARS (Check all years that are feasible): 2024 (TDM and Unique) 2025 (TDM and Unique) 2026 2027				

15. ADDITIONAL PROGRAM YEARS (Check all years that are feasible if funding in an earlier year

2025

2024

REQUIRED ATTACHMENTS

Upload a PDF for the applicable project elements listed below. Multiple files can be uploaded with the attachment link below.

Each individual attachment must be saved as an 8.5"X11"pdf and cannot be more than 15 pages in length to be considered. Only pdf files that meet the size and length limits will be accepted.

Documents to Upload Below:

1. SUMMARY:

- Applicants are required to submit a one-page project summary to be used by the scoring committees and TAB members. This one-pager may include the project name, applicant, route, a map, township/city/county where project is located, requested award amount, total project cost, before photo, project description, list of project benefits, or other pertinent information.
- A photograph showing the existing conditions within the project area. If awarded funds, this photograph will be utilized in the Metropolitan Council's online mapping tool to show a beforeand-after comparison of the improvement. By submitting the application, the applicant is agreeing to allow the Council to use this photograph.

2. MAPS:

- A map or concept drawing of the proposed improvements that clearly labels the beginning and end of the project, all roadways in the project area, roadway geometry, and any bicycle, pedestrian, and transit components upon completion of the project.
- All project information maps generated through the Metropolitan Council Make-A-Map webbased application completed at the beginning of the application process. Attachment/upload locations are placed throughout all appropriate web-based application forms. Attach additional maps here.

3. COORDINATION

- The applicant must include a letter of support from the agency that owns/operates the facility and/or the agency that will be operating the transit service (if different than the applicant) indicating that it is aware of and understands the project being submitted, and that it commits to operate and maintain the facility for its design life.
- If the applicant expects any other agency or competitive grant program to provide part of the local match, the applicant must include a letter or resolution from the other agency agreeing to financially participate/documentation of the competitive award.
- For Transit Expansion projects that include service expansion only: Applicants must provide a letter of support for the project from the transit provider that will commit to providing the service or manage the contract for the service provider.
- Transit projects including last-mile shuttle service, upload Letter of Commitment.

4. OTHER

• **For Roadway projects only:** The Synchro/Highway Capacity Manual emission reduction reports including the Timing Page Report that displays input and output information. This report

- must be attached within the web-based application form for Measure 5A (Congestion Reduction/Air Quality). Upload additional attachments for multiple intersection reports.
- For Roadway projects only: The applicant should attach the listing of crashes, the B/C worksheet, and the crash modification factors used. These documents must be attached within the web-based application form for Measure 6A (Crashes Reduced).
- For Bridge projects only: The applicant should attach the latest Structure Inventory Report. These documents must be attached within the web-based application form for Measure 4B (Bridge Sufficiency Rating).
- **For Roadway projects only:** The applicant should attach documentation of any outside, competitive funding awarded to the project. This award amount can be used to reduce the total project cost for the purposes of the Cost Effectiveness scoring measure. These documents must be attached within the web-based application form for the Cost Effectiveness Measure.
- For Transit and TDM Projects that include public/private joint-use parking facilities only: The applicant must upload a plan for and make a commitment to the long-term management and enforcement of ensuring exclusive availability of parking to public transit users during commuting times. Federal rules require that parking spaces funded be available exclusively to transit users during the hours of transit service. In the plan, the applicant must indicate how commuter and transit parking will coexist with parking needs for joint use tenants. The entity charged with ensuring exclusive parking for transit commuters after the facility opens must be designated in the plan.
- **TDM Projects only:** Upload Project Budget (budget should include applicable costs, such as, salary, fringe benefits, overhead expenses, marketing, materials, etc.). If using a sub-vendor as part of the project, proper procurement procedures must be used after the project is awarded to select the vendor.
- For Safe Routes to School Projects only: The completed travel tally and parent survey results from the SRTS planning process. The travel tally form can be found on the Minnesota Department of Transportation (MnDOT) SRTS website: http://saferoutesdata.org/downloads/SRTS_Two_Day_Tally.pdf. The travel tally and parent survey results must be attached within the web-based application form for Measure 2A (Usage).

Project Information Form – Bicycle and Pedestrian Facilities

(To be used to assign State Project Number <u>after</u> project is selected)

Please fill in the following information as it pertains to your proposed project. Items that do not apply to your project, please label N/A.

COUNTY, CITY, OR LEAD AGENCY							
ZIP CODE WHERE MAJORITY OF WORK IS BEING PERFORMED							
APPROXIMATE BEGIN CONSTRUCTION DATE (MO/YR)							
APPROXIMATE END CONSTRUCTION DATE (MO/YR)							
NAME OF TRAIL/PED FACILITY: (i.e., CEDAR LAKE TRAIL)							
TERMINI: (Termini listed must be within 0.3 miles of any work)							
From:							
To:							
(DO NOT INCLUDE LEGAL DESCRIPTION; INCLUDE NAME OF ROADWAY IF MAJORITY OF FACILITY RUNS ADJACENT TO A SINGLE CORRIDOR)							
OR At:							
MILES OF TRAIL (nearest 0.1 miles)							
MILES OF TRAIL ON THE <i>REGIONAL BICYCLE TRANSPORTATION NETWORK</i> (nearest 0.1 miles)							
Is this a new trail? (yes or no):							
PRIMARY TYPES OF WORK							
Examples: GRADE, AGG BASE, BIT BASE, BIT SURF, SIDEWALK, SIGNALS, LIGHTING, GUARDRAIL, BIKE PATH, PED RAMPS, BRIDGE, PARK AND RIDE, ETC.							
BRIDGE/CULVERT PROJECTS (IF APPLICABLE)							
OLD BRIDGE/CULVERT NO.:							
NEW BRIDGE/CULVERT NO.:							
STRUCTURE IS OVER/UNDER:							

Project Information Form – Roadways Including Multimodal Elements

(To be used to assign State Project Number after project is selected)

Please fill in the following information as it pertains to your proposed project. Items that do not apply to your project, please label N/A.

EET)
Э,

Project Information Form – Transit and TDM

(To be used to assign State Project Number after project is selected)
For All Projects Identify the Transit Market Areas that the project serves:
For Park-and-Ride and Transit Station Projects Only Please fill in the following information as it pertains to your proposed project. Items that do not apply to your project, please label N/A.
COUNTY, CITY, OR LEAD AGENCY
ZIP CODE WHERE MAJORITY OF WORK IS BEING PERFORMED
APPROXIMATE BEGIN CONSTRUCTION DATE (MO/YR)
APPROXIMATE END CONSTRUCTION DATE (MO/YR)
NAME OF PARK AND RIDE OR TRANSIT STATION:
TERMINI: (Termini listed must be within 0.3 miles of any work)
From:
To:
(DO NOT INCLUDE LEGAL DESCRIPTION)
OR At-

Examples: GRADE, AGG BASE, BIT BASE, BIT SURF, SIDEWALK, SIGNALS, LIGHTING, GUARDRAIL, BIKE PATH, PED RAMPS, BRIDGE, PARK AND RIDE, ETC.

PRIMARY TYPES OF WORK _____

Estimate of TAB-Eligible Project Costs

Fill out the scoping sheet below and provide the estimate of TAB-eligible costs for the project. Applicants are not required to fill out each row of the cost estimate. The list of project elements is meant to provide a framework to think about the types of costs that may be incurred from the project. The total cost should match the total cost reported for the project on the first page of this application. Costs for specific elements are solely used to help applicants come up with a more accurate total cost; adjustments to these specific costs are expected as the project is more fully developed. Per TAB direction, the project must exclude costs for studies, preliminary engineering, design, or construction engineering. Right-of-way costs are only eligible as part of transit stations/stops, transit terminals, park-and-ride facilities, or pool-and-ride lots. Noise barriers, drainage projects, fences, landscaping, etc., are not eligible for funding as a standalone project, but can be included as part of the larger submitted project, which is otherwise eligible.

Please use 2022 cost estimates for all project elements including transit vehicle and operating costs.

It is important that applicants accurately break out costs for the project's various multimodal elements.

TAB-Eligible Construction Project Elements/Cost Estimates

Specific Roadway Elements

	way Elements	0007
Check all that	ITEM	COST
apply		
	Mobilization (approx. 5% of total cost)	\$
	Removals (approx. 5% of total cost)	\$
	Roadway (grading, borrow, etc.)	\$
	Roadway (aggregates and paving)	\$
	Subgrade Correction (muck)	\$
	Storm Sewer	\$
	Ponds	\$
	Concrete Items (curb & gutter, sidewalks, median barriers)	\$
	Traffic Control	\$
	Striping	\$
	Signing	\$
	Lighting	\$
	Turf - Erosion & Landscaping	\$
	Bridge	\$
	Retaining Walls	\$
	Noise Wall (do not include in cost effectiveness measure)	\$
	Traffic Signals	\$
	Wetland Mitigation	\$
	Other Natural and Cultural Resource Protection	\$
	Railroad Crossing	\$
	Roadway Contingencies	\$
	Other Roadway Elements	\$

Specific Bicycle and Pedestrian Elements Path/Trail Construction \$ Sidewalk Construction \$ **On-Street Bicycle Facility Construction** \$ **Pedestrian Curb Ramps (ADA)** \$ Crossing Aids (e.g., Audible Pedestrian Signals, HAWK) \$ \$ **Pedestrian-Scale Lighting** \$ Streetscaping \$ Wayfinding **Bicycle and Pedestrian Contingencies** \$ **Other Bicycle and Pedestrian Elements Specific Transit and TDM Elements Fixed Guideway Elements** Stations, Stops, and Terminals \$ **Support Facilities** \$ Transit Systems (e.g. communications, signals, controls, \$ fare collection, etc.) **Vehicles** \$ Contingencies \$ Right-of-Way \$ **Other Transit and TDM Elements** \$ \$ TOTAL TAB-ELIGIBLE CONSTRUCTION COSTS **Transit Operating Costs** Number of platform hours Cost per platform hour (fully loaded costs) \$ \$ \$ Other Costs – Administration, Overhead, etc. \$ **Total Transit Operating Costs** \$ **TDM Operating Costs** \$ TOTAL TRANSIT AND TDM OPERATING COSTS \$ **TOTAL TAB-ELIGIBLE COSTS**

Traffic Management Technologies (Roadway System Management) – Prioritizing Criteria and Measures

September 15, 2021

Purpose: To fund traffic technology projects that reduce delay, emissions, and crashes.

Definition: An Intelligent Transportation System (ITS) or similar project that primarily benefits roadway users. Traffic Management Technology projects can include project elements along a single corridor, multiple corridors, or within a specific geographic area such as a downtown area. To be eligible, projects must make improvements to at least one A-minor arterial or non-freeway principal arterial. Projects that are more transit-focused must apply in the Transit Modernization application category.

Examples of Traffic Management Technology Projects:

- Flashing yellow arrow traffic signals
- Traffic signal retiming projects
- Integrated corridor signal coordination
- Traffic signal control system upgrades
- New/replacement detectors
- Passive detectors for bicyclists and peds
- Other emerging ITS technologies

- New/replacement traffic mgmt. centers
- New/replacement traffic communication
- New/replacement CCTV cameras
- New/replacement variable message signs & other info improvements
- Incident management coordination
- Vehicle to Infrastructure Technology

Scoring:

Criteria and Measures	Points	% of Total Points
1. Role in the Regional Transportation System and Economy	175	16%
Measure A - Functional classification of project	50	
Measure B - Regional Truck Corridor Study Tiers	50	
Measure C - Integration within existing traffic management syste	ems 50	
Measure D - Coordination with other agencies	25	
2. Usage	125	11%
Measure A - Current daily person throughput	85	
Measure B - Forecast 2040 average daily traffic volume	40	
3. Equity and Affordable Housing Performance	100	9%
Measure A - Benefits and outreach to disadvantaged populations Engagement	<u>3</u> 50	
Measure B - Equity population benefits and impacts	<u>40</u>	
Measure C - Housing Performance Score / aAffordable housing connectionaccess	<u>3</u> 50	
4. Infrastructure Age	75	7%
Measure A - Upgrades to obsolete equipment	75	
5. Congestion Reduction/Air Quality	200	18%

Criteri	a and Measures	Points	% of Total Points
	Measure A - Congested roadway	150	
	Measure B - Emissions and congestion benefits of project	50	
6.	Safety	200	18%
	Measure A - Crashes reduced	50	
	Measure B – Safety issues in project area	150	
7.	Multimodal Elements and Existing Connections	50	5%
	Measure A - Transit, bicycle, or pedestrian project elements and connections	50	
8.	Risk Assessment	75	7%
	Measure A - Risk Assessment Form	75	
9.	Cost Effectiveness	100	9%
	Measure A - Cost effectiveness (total points awarded/total project cost)	100	
Total		1,100	

1. Role in the Regional Transportation System and Economy (175 Points) Tying regional policy (Thrive MSP2040) to the Regional Solicitation, this criterion measures the

rying regional policy (Thrive MSP2040) to the Regional Solicitation, this criterion measures the project's ability to serve a transportation purpose within the regional transportation system and economy based on how well it fulfills its functional classification role, aligns with the Regional Truck Corridor Study, and integrates with existing traffic management systems, and provides coordination across agencies. The project must be located on at least one non-freeway principal arterial or A-minor arterial.

A. **MEASURE:** Reference the functional classification(s) that the project would serve. Investment in a higher functionally classified roadway (i.e., the principal arterial system) serves a more regional purpose and will result in more points.

RESPONSE (Select one):

- The majority of the project funds will be invested on the principal arterial system: ☐ (50 points)
- The majority of the project funds will be invested on the A-minor arterial system: □ (25 points)
- The majority of the project funds will be invested on the collector or local system with some investment either on the principal arterial or A-minor arterial system: □ (0 points)

SCORING GUIDANCE (50 Points)

The scorer will assign points based on which of the above scores applies. Note that multiple applicants are able to score the maximum point allotment. If no applicant scores 50 points, the 25-point projects will be adjusted to 50 points, while the zero-point projects will remain at zero.

B. **MEASURE**: This measure relies on the results of the Regional Truck Corridor Study, which prioritized all principal and minor arterials based on truck volume, truck percentage of total

traffic, proximity to freight industry clusters, and proximity to regional freight terminals. The truck corridors were grouped into tiers 1, 2, and 3, in order of priority. Use the 2021 Updated Regional Truck Corridors tiers to respond to this measure: 2021 Updated Regional Truck Corridors. (50 points)

Use the final study report for this measure:

RESPONSE (Select one for your project, based on the <u>updated 2021</u> Regional Truck Corridors Study):

•	The majority of the project funds will be invested on either a Tier 1, Tier 2, or Tier 3 corridor: □
	(50 Points) Miles (to the nearest 0.1 miles):
•	A majority of the project funds will NOT be invested on a Tier 1, Tier 2, or Tier 3 corridor, but at
	least 10 percent of the funds will be invested on these corridors: ☐ (25 Points) Miles (to the
	nearest 0.1 miles) :
•	No project funds will be invested on a Tier 1. Tier 2. or Tier 3 corridor: □ (0 Points)

SCORING GUIDANCE (50 Points)

The scorer will assign points based on which of the scores applies. Note that multiple applicants can score the maximum point allotment. If no applicant scores 50 points, the 25-point projects will be adjusted to 50 points, while the zero-point projects will remain at zero.

C. **MEASURE**: Discuss how the proposed project integrates and/or builds on existing traffic management infrastructure (examples of systems include traffic signal systems, freeway management systems, and incident management systems). (50 Points)

RESPONSE (Limit 2,800 characters; approximately 400 words):

SCORING GUIDANCE (50 Points)

The applicant will describe how the project would build on other infrastructure and management systems. Prioritizing projects that complement existing infrastructure and management methods, the scorer will award the full share of points to the project that best builds on other infrastructure and management systems. Remaining projects will receive a share of the full points at the scorer's discretion. This response is intended to be qualitative.

D. **MEASURE**: Demonstrate how the project provides or enhances coordination among operational and management systems and/or jurisdictions. (25 points)

RESPONSE (Limit 2,800 characters; approximately 400 words):

SCORING GUIDANCE (25 Points)

The project that best provides or enhances coordination among operational and management systems and/or jurisdictions will receive the full points. Remaining projects will receive a share of the full points at the scorer's discretion.

2. Usage (125 Points)

This criterion quantifies the project's potential impact by measuring the current daily person throughput and future vehicular traffic that will be served by the project. These roadway users directly benefit from the project improvements.

- A. **MEASURE**: Metropolitan Council staff will calculate the current daily person throughput at one location along the A-minor arterial or non-freeway principal arterial project length using the current average annual daily traffic (AADT) volume and average daily transit ridership. If more than one corridor or location is included in the project, then the applicant should select the corridor where the most investment is being made with the project. The applicant must identify the location along the project length and provide the current AADT volume from the <u>MnDOT Traffic Mapping Application. MnDOT 50-series maps</u> (select Twin Cities Metro Area Street Series under Traffic Volume (AADT)) Due to the potential timing issues with when a traffic count was taken relative to the COVID-19 pandemic (and resulting drop in traffic volumes), applicants may also use a historic AADT volume from the MnDOT Traffic Mapping Application (instructions under the Help Document). Reference the "Transit Connections" map for transit routes along the project. Ridership data will be provided by the Metropolitan Council staff, if public transit is currently provided on the project length. (85 points)
- Current Daily Person Throughput = (current average annual daily traffic volume x 1.30 vehicle occupancy) + average annual daily transit ridership (2019)

RESPONSE:

Location:
Current AADT volume:
Existing transit routes at the location noted above:

Upload the "Transit Connections" map.

SCORING GUIDANCE (85 Points)

The project with highest current daily person throughput will receive the full points for the measure. Remaining projects will receive a proportionate share of the full points. For example, if the application being scored had a daily person throughput of 1,000 people and the top project had a daily person throughput of 1,500 people, this applicant would receive (1,000/1,500) *85 points or 56 points.

B. **MEASURE**: Provide the forecast (2040) average daily traffic volume at the same location along the A-minor arterial or non-freeway principal arterial project length, as identified in the previous measure. The applicant may choose to use a county or city travel demand model based on the Metropolitan Council model to identify the forecast (2040) average daily traffic volume or have Metropolitan Council staff determine the forecast volume using the Metropolitan Council model and project location. Respond as appropriate to the use of one type of forecast model. (40 points)

RESPONSE:

- Use Metropolitan Council model to determine forecast (2040) ADT volume□
- If checked, METC Staff will provide Forecast (2040) ADT volume □

OR

RESPONSE:

•	Identify the approved	county or cit	y travel o	demand i	model to	determine	forecast	(2040)	ADT
	volume□								

Forecast (2040) ADT volume:	
---	--

SCORING GUIDANCE (40 Points)

The applicant with the highest forecast (2040) ADT volume will receive the full points for the measure. Remaining projects will receive a proportionate share of the full points. For example, if the application being scored had a daily forecast of 28,000 vehicles and the top project had a daily forecast of 32,000 vehicles, this applicant would receive (28,000/32,000)* 40 points or 35 points.

3. Equity and Affordable Housing Performance (100 Points)

This criterion addresses the <u>Council's role in advancing equity</u> Council's role in advancing equity by examining how a project directly provides benefits to, or impacts (positively positive and negatively) Black, Indigenous, and People of Color (BIPOC) populations, negative) low-income populations, people of color, people with disabilities, youth, older adults, and residents of affordable housing and the elderly. The criterion evaluates whether the applicant engaged these populations to identify transportation needs and potential solutions and how the project will address these identified needs. The criterion also evaluates a community's overall efforts to implement affordable housing and how the project improves multimodal access to affordable housing residents.

- A. MEASURE: Socio-Economic Equity
- A. <u>Sub-measure</u>: Equity Population Engagement (0 to <u>30</u>20 points). This measure is a qualitative scoring measure.
 -): A successful project is one that is the result of active engagement of Black, Indigenous, and People of Color populations, low-income populations, people of color, persons with disabilities, youth, older adults, and residents in affordable housing, and the elderly. Engagement should occur prior to and during projecta project's development, with the intent to provide direct benefits to, or solve, an expressed transportation issue, while also limiting and mitigating any negative impacts.
 - i. _-Describe and map the location of any Black, Indigenous, and People of Color populations, low-income populations, people of color, disabled populations, youth, or older adults the elderly within a ½ mile of the proposed project. -Describe how these populations relate to regional context. Location of affordable housing will be addressed in Measure C.
 - ii. Describe how Black, Indigenous, and People of Color populations, low-income populations, persons with disabilities, youth, older adults, and residents in affordable housing specific populations were engaged and provided outreach to, whether through community planning efforts, project needs identification, or during the project development process.
 - <u>iii.</u> Describe the progression of engagement activities in this project. A full response should answer these questions:
 - 1. What Describe what engagement methods and tools were used?

- 2. How did you engage and how the input is reflected in the projects' purpose and need and design. Elements of quality engagement include: outreach and engagement to specific communities and populations that are likely to be directly impacted by the project?
- 3. What; techniques did you use to reach-out to populations traditionally not involved in community engagement related to transportation projects?
- 4. How were the project's purpose and need identified?
- 5. How was the community engaged as the project was developed and designed?
- 6. How did you provide multiple opportunities for of Black, Indigenous,; feedback from these populations identifying potential positive and People of Color populations, low-income populations, persons with disabilities, youth, older adults, and residents in affordable housing to engage at different points of project development?
- 7. How did engagement influence the project plans or negative elements of the proposed project through engagement, study recommendations? How did you share back findings with community and re-engage to assess responsiveness of these changes?
- 1.8. , or plans that provide feedback from populations that may be impacted by the proposed project. If applicable relevant, describe how will NEPA or Title VI regulations will guide engagement activities?

(Limit <u>2,800</u> 1,400 characters; approximately <u>400</u> 200 words):						

SCORING GUIDANCE (0 to 30 Points)

Each application will be qualitatively scored based on the available points and will receive the number of points awarded.

B. MEASURESub-measure: Equity Population Benefits and Impacts (0 to 4030 points). This measure): A successful project is a qualitative scoring measure.

<u>Successful projects are one that has been</u> designed to provide direct benefits to <u>Black</u>, <u>Indigenous</u>, <u>and People of Color populations</u>, low-income populations, <u>people of color</u>, persons with disabilities, youth, <u>older adults</u>. <u>and the elderly</u>. All projects must mitigate potential negative benefits as required under federal law.- Projects that are designed to provide benefits go beyond the mitigation requirement to proactively provide transportation benefits and solve transportation issues experienced by Equity populations. <u>Benefits to residents of affordable housing are addressed in Measure C</u>.

(0 to 30 points) Describe the project's benefits to Black, Indigenous, and People of Color populations, low-income populations, people of color, children, people with disabilities, youth, and older adults the elderly. Benefits could relate to:

- pedestrian and bicycle safety improvements;
- -public health benefits;
- -direct access improvements for residents or improved access to destinations such as
 jobs, school, health care, or other; or other; travel time improvements; gap closures; new
 transportation services or modal options, leveraging of other beneficial projects and

investments; and/or community connection and cohesion improvements. Note that this is not an exhaustive list.

(Limit 2,800 characters; approximately 400 words):

- travel time improvements;
- gap closures;
- new transportation services or modal options;
- leveraging of other beneficial projects and investments;
- and/or community connection and cohesion improvements.

This is not an exhaustive list. A full response will support the benefits claimed, identify benefits specific 10 to Equity populations residing or engaged in activities near the project area, identify benefits addressing a transportation issue affecting Equity populations specifically identified through engagement, and substantiate benefits with data.

Acknowledge and describe O points) Describe any negative project impacts to Black, Indigenous, and People of Color populations, low-income populations, people of color, children, people with disabilities, youth, and older adults. Describe and the elderly created by the project, along with measures that will be taken to mitigate these them. Negative impacts. Unidentified or unmitigated negative impacts may that are not adequately mitigated can result in a reduction in points.

-(Limit 2,800 characters; approximately 400 words):							

Below is a list of potential negative impacts. This Note that this is not an exhaustive list.

- Increased difficulty in street crossing caused by increased roadway width, increased traffic speed, wider turning radii, or other elements that negatively impact pedestrian access.
- Increased noise.
- Decreased pedestrian access through sidewalk removal / narrowing, placement of barriers along the walking path, increase in auto-oriented curb cuts, etc.
- Project elements that are detrimental to location-based air quality by increasing stop/start
 activity at intersections, creating vehicle idling areas, directing an increased number of
 vehicles to a particular point, etc.
- Increased speed and/or "cut-through" traffic.
- · Removed or diminished safe bicycle access.
- Inclusion of some other barrier to access to jobs and other destinations.

	(Limit 2,800 characters; approximately 400 words):
L	
	SCOPING CHIDANGE (0 to 40 Points)
	SCORING GUIDANCE (0 to 40 Points)
	Each application will be qualitatively scored based on the available points and will receive the
	number of points awarded.
3.	-MEASURE: Affordable Housing Access (0 to 30 points). Displacement of residents and
	businesses.
.	Mitigation of temporary construction/implementation impacts such as dust; noise; reduced access for travelers and to businesses; disruption of utilities; and eliminated street crossings.
٥.	Other
	Sub-measure: Bonus Points (0 to This measure is a qualitative scoring measure.
<u>ر.</u>	_ sub-measure. Bonds Forms (o to <u>mis measure is a qualitative scoring measure.</u>
	Describe any affordable housing developments—existing, under construction, or planned—
	within ½ mile of the proposed project. The applicant should note the number of existing subsidized units, which will be provided on the Socio-Economic Conditions map. Applicants can
	also describe other types of affordable housing (e.g., naturally-occurring affordable housing,
	manufactured housing) and under construction or planned affordable housing that is within a
	half mile of the project. If applicable, the applicant can provide self-generated PDF maps to
	support these additions. Applicants are encouraged to provide a self-generated PDF map describing how a project connects affordable housing residents to destinations (e.g., childcare,
	grocery stores, schools, places of worship).
	Describe the prejection benefits to express and future effected blocks are recidente within 1/ poils
	Describe the project's benefits to current and future affordable housing residents within ½ mile of the project. Benefits must relate to affordable housing residents. Examples may include:
	specific direct access improvements for residents
	 improved access to destinations such as jobs, school, health care or other; new transportation services or modal options;
	and/or community connection and cohesion improvements.
	This is not an exhaustive list. Since residents of affordable housing are more likely not to own a private vehicle, higher points will be provided to roadway projects that include other multimodal
	access improvements. A full response will support the benefits claimed, identify benefits specific
	to residents of affordable housing, identify benefits addressing a transportation issue affecting
	residents of affordable housing specifically identified through engagement, and substantiate
	benefits with data.
Γ	(Limit 2,800 characters; approximately 400 words):
1	

SCORING GUIDANCE (0 to 30 points)

The project that best provides meaningful improvements to access to affordable housing units will receive the full 30 points. Multiple projects may receive the highest possible score of 30 points based on this assessment. Remaining projects will receive a share of the full points at the scorer's discretion.

E.D. BONUS POINTS (0 TO 25 POINTS ABOVE THE TOTAL CRITERION

<u>POINTS</u>):points) Those projects that score at least 80% of the maximum total points available through <u>Measures A, B,sub-measures 1</u> and <u>C2</u> will be awarded bonus points based on the geographic location of the project. These points will be assigned as follows, based on the highest-scoring geography the project contacts:

- 25 points to projects within an Area of Concentrated Poverty with 50% or more people of color
- 20 points to projects within an Area of Concentrated Poverty
- 15 points to projects within census tracts with the percent of population in poverty or population of color above the regional average percent
- 10 points for all other areas

Upload the "Socio-Economic Conditions" map used for this measure.

RESPONSE (Select one, based on the "Socio-Economic Conditions" map):

- Project is located in an Area of Concentrated Poverty where 50% or more of residents are people of color (ACP50): □
- Project is located in an Area of Concentrated Poverty: □
- Project's census tracts are above the regional average for population in poverty or population of color: □
- Project located in a census tract that is below the regional average for population in poverty
 or populations of color, or includes children, people with disabilities, or the elderly:

SCORING G	SUIDANCE	(<u>0 to 25</u> 50 Po	ints)
------------------	----------	------------------------	-------

Each application will be qualitatively scored based on the available points for each measure and will receive the number of points awarded. If the applicant receives at least 80% of the available points in Measures A, B, and C (, i.e.g., 80, 40 points for the Roadway applications), the project will receive Bonus points as described. under sub-measure 3. If an applicant qualifies for Bonus points it may will result in an a Socio-Economic Equity and Affordable Housing score of more than the total points available.

F. **MEASURE**: Projects will be scored based on two housing measures: 1. the 2019 Housing Performance Score for the city or township in which the project is located (40 points) and 2. the project's connection to affordable housing (10 points) as described below.

Part 1 (40 points): Housing Performance Score

A city or township's housing performance score is calculated annually by the Metropolitan Council using data from four categories: new affordable or mixed-income housing completed in the last ten years; preservation projects completed in the last seven years and/or substantial rehabilitation projects completed in the last three years; housing program participation and production, and housing policies and ordinances; and characteristics of the existing housing stock. Data for the housing performance scores are updated each year by the Council, and the city or township is provided with an opportunity to review and revise the information.

Council staff will use the most current housing score for each city or township. If the project is located in more than one jurisdiction, the points will be awarded based on a weighted average using the percent of total funds to be spent in each jurisdiction. If a project is located in a city or township with no allocation of affordable housing need (either there is no forecasted household growth or the area does not have land to support sewered development), the project will not be disadvantaged by this measure and the project's total score will be adjusted during scoring to remove this scoring measure.

RESPONSE:

City/Township:
Only Township.
Total project cost:
Funds to be spent within each City/Township:
r unus to be spent within each City/Township.
Percent of total funds to be spent within City/Township:

Part 2 (10 points): Affordable Housing Access

This measure is a qualitative scoring measure. Describe and map any affordable housing developments—planned, under construction or existing, within ½ mile of the proposed project. The applicant should note the development stage, number of units, number of bedrooms per unit, and level of affordability using 2019 affordability limits. Also note whether the affordability is guaranteed through funding restrictions (i.e. LIHTC, 4d) or is unsubsidized, if housing choice vouchers are/will be accepted, and if there is a fair housing marketing plan required or in place.

Describe how the proposed project will improve or impact access for residents of the affordable housing locations within ½ mile of the project. This should include a description of improved access by all modes, automobiles, transit, bicycle and pedestrian access. Since residents of affordable housing are more likely not to own a private vehicle, higher points will be provided to roadway projects that include other multimodal access improvements.

RESPONSE:

(Limit 2,100 characters; approximately 300 words):

SCORING GUIDANCE (50 Points)

Part 1 (40 points): The applicant with the highest 2019 Housing Performance Score will receive the full points. Remaining projects will receive a proportionate share of the full points. For example, if the application being scored had a Housing Performance Score of 55 and the top project had a Housing Performance Score of 90, this applicant would receive (55/90)*40 points or 24 points.

Projects will use the city Housing Performance Score based on the project location. If a project is located in more than one jurisdiction, the points will be awarded based on a weighted average of the

city or township scores for the project location based on the funds spent in each jurisdiction.

If a project is located in a city or township with no allocation of affordable housing need (either there is no forecasted household growth or the area does not have land to support sewered development), the project's total score will be adjusted as a result. If this is the case, the hold-harmless method will be used: the total points possible in the application will be 960 instead of 1,000. The total points awarded through the rest of the application (900 as a hypothetical example) will be divided by 960, then multiplied by 1,000. Therefore, a project scoring 900 out of 960, will equate to 938 points on a 1,000-point scale. If a portion of the project is located in a city with an affordable housing allocation and the other portion is located in a township with no affordable housing allocation, then a combination of the Housing Performance Score (or weighted average) and the hold-harmless method should be used. This will result in a total score that will be somewhere between 960 and 1,000; then the score will need to be adjusted to fit a 1,000-point scale. NOTE: Any community without a Housing Performance Score in 2019 will be awarded the better of its new score in 2020 and the above method. NOTE: in these cases, the raw points from Part 2 will be included in the 960-point total.

Part 2 (10 points): The project that best provides meaningful improvements to access to the affordable housing units will receive the full 10 points. Multiple projects may receive the highest possible score of 10 points based on this assessment. Remaining projects will receive a share of the full points at the scorer's discretion.

Final Score (50 points): The scores in Parts 1 and 2 will be totaled. If no application gets 50 points, the highest-scoring project will be awarded 50 points, with other projects adjusted proportionately.

Note: Metropolitan Council staff will score this measure.

4. Infrastructure Age (75 Points)

This criterion will assess the degree to which functionally obsolete infrastructure elements are being replaced and improved.

A. **MEASURE**: Describe how various equipment will be improved or replaced as part of this project relative to its age and whether it is functionally obsolete.

RESPONSE (Limit 2,800 characters; approximately 400 words):

SCORING GUIDANCE (75 Points)

The project that best provides for stewardship of public funds and resource by replacing functionally obsolete equipment and finding cost-effective solutions to upgrade viable equipment will receive the full points. Remaining projects will receive a share of the full points at the scorer's discretion.

5. Congestion Reduction/Air Quality (200 Points)

This criterion measures the project's ability to make improvements in congested corridors using speed data from the Congestion Management Process Plan. The project will also be measured based on its ability to reduce emissions.

MEASURE: Council staff will provide travel speed data to compare the peak hour travel speed in the project area to free flow conditions on the "Level of Congestion" map. If more than one corridor or location is included in the project, then the applicant should select the corridor on which the most investment is being made with the project. The applicant must identify the corridor as part of the

response. It is anticipated that the Congestion Management Process Plan will be further incorporated into the Regional Solicitation as part of the 2022 Regional Solicitation funding cycle. (150 Points)

RESPONSE:

•	Corridor:
•	Corridor Start and End Points:
•	Free-Flow Travel Speed:
•	Peak Hour Travel Speed:
•	Percentage Decrease in Travel Speed in Peak Hour Compared to Free-Flow (online calculation):

Upload the "Level of Congestion" map used for this measure.

SCORING GUIDANCE (150 Points)

The applicant with the most congestion (measured by the largest percentage decrease in peak hour travel speeds relative to free flow conditions) will receive the full points for the measure. Remaining projects will receive a proportionate share of the points. For example, if the application being scored showed a 5% decrease of travel speeds in the peak hour relative to free flow conditions and the top project had a 10% reduction, this applicant would receive (5/10)*150 points, or 75 points.

B. **MEASURE**: Discuss how the project will reduce emissions and congestion. The applicant should focus on any reduction in CO, NOX, and VOC. Projects on roadways that provide relief to congested, parallel principal arterial roadways should reference the current MnDOT Metro Freeway Congestion Report and discuss the systemwide emissions and congestion impact of the proposed improvements.

RESPONSE: (Limit 2,800 characters; approximately 400 words):

SCORING GUIDANCE (50 Points)

The project that is most likely to reduce emissions and congestion will receive the full points. Remaining projects will receive a share of the full points at the scorer's discretion.

6. Safety (200 Points)

This criterion addresses the project's ability to correct deficiencies and improve the overall safety of an existing or future roadway facility. It will assess the project's monetized safety benefits.

A. **MEASURE**: Calculate the reduction in the total number of crashes due to improvements on the A-minor arterial or non-freeway principal arterial made by the project. The applicant must base the estimate of crash reduction on the methodology consistent with the latest MnDOT Metro District Highway Safety Improvement Program (HSIP) application (www.dot.state.mn.us/stateaid/trafficsafety.html). Applicants should focus on the crash analysis for reactive projects.

Crash data must be obtained for the project length using the MnDOT TIS system average for calendar years 2016-2018 through 2018 2020. Crash data should include all crash types and severities, including pedestrian and bicycle crashes.

Only crashes contained within the Minnesota Department of Public Safety's database can be used. If the agency submitting the application has access to MnCMAT, crash data from that system can be used as part of the submittal. MnCMAT data will be reviewed by MnDOT to ensure accuracy. Crash data can also be obtained from MnDOT if an agency does not have access to MnCMAT. MnDOT Metro District Traffic Office will provide a crash listing, upon request. Applicants should request crash data from MnDOT as early as possible. The applicant must then attach a listing of the crashes reduced and the HSIP Benefit/Cost (B/C) worksheet (www.dot.state.mn.us/stateaid/trafficsafety.html) that identifies the resulting benefit associated with the project. As part of the response, please detail and attach the crash modification factor(s) used from FHWA's Crash Modification Factors Clearinghouse: http://www.cmfclearinghouse.org/. As part of the Regional Solicitation Before & After Study, Phase 2 (2021), a list of commonly used crash modification factors was created. Applicants have the option to use these crash modification factors (posted on the Metropolitan Council's Regional Solicitation website, under Application Resources) or find a more appropriate one on

This measure requests the monetized safety benefit of the project. The cost of the project is scored in the Cost Effectiveness criterion.

RESPONSE:

FHWA's Clearinghouse.

•	Crash Modification Factors Used (Limit 700 characters; approximately 100 words): Rationale for Crash Modifications Selected (Limit 1,400 characters; approximately 200 words):
•	Project Benefit (\$) from B/C ratio:
	Total Fatal (K) Crashes:
	Total Serious Injury (A) Crashes:
•	Total Non-Motorized Fatal and Serious Injury Crashes:
•	Total Crashes:
•	Total Fatal (K) Crashes Reduced by Project:
•	Total Serious Injury (A) Crashes Reduced by Project:
•	Total Non-Motorized Fatal and Serious Injury Crashes Reduced by Project:
•	Total Crashes Reduced by Project:

Upload Crash Modification Factors and B/C Worksheet.

SCORING GUIDANCE (50 Points)

The applicant with the highest dollar value of benefits will receive the full points for the measure. Remaining projects will receive a proportionate share of the full points. For example, if the application being scored had safety benefits of \$11,000,000 and the top project had safety benefits of \$16,000,000, this applicant would receive (11,000,000/16,000,000)* 50 points or 34 points.

B. **MEASURE**: Discuss how the project will improve safety issues in the project area. As part of the response, the applicant may want to reference the project relative to County Highway Safety

Plan or similar planning documents and what the project will specifically do to improve the safety issue.

RESPONSE (Limit 2,800 characters; approximately 400 words):

SCORING GUIDANCE (150 Points)

The project that will provide the most safety benefits and alleviate identified safety concerns will receive the full points. Remaining projects will receive a share of the full points at the scorer's discretion.

7. Multimodal Elements and Existing Connections (50 Points)

This criterion measures how the project improves the travel experience, safety, and security for other modes of transportation, and addresses the safe integration of these modes. The Transportation Policy Plan requires that explicit consideration of all users of the transportation system be considered in the planning and scoping phase of roadway projects.

- A. **MEASURE**: Describe how the project positively affects the multimodal system.
- Discuss any bicycle, pedestrian, or transit elements that are included as part of the project and how they improve the travel experience, safety, and security for users of these modes.
 Applicants should make sure that new multimodal elements described in the response are accounted for as part of the cost estimate form earlier in the application. Applicants should note if there is no transit service in the project area and identify supporting studies or plans that address why a mode may not be incorporated in the project (e.g., a bicycle system plan that locates bikeway facilities on a lower-volume parallel route).
- Describe how the proposed multimodal improvements positively affect identified alignments in the Regional Bicycle Transportation Network (RBTN) or along a regional trail, if applicable.
- Describe how the proposed multimodal improvements either provide a new, or improve an
 existing Major River Bicycle Barrier Crossing (MRBBC) as defined in the 2040 Transportation
 Policy Plan (TPP) or how they provide a new or improved crossing of a Regional Bicycle Barrier
 with respect to the tiered Regional Bicycle Barrier Crossing Improvement Areas as defined in
 the TPP and Technical Addendum to the Regional Bicycle Barriers Study (May 2019), if
 applicable.
- Discuss the existing bicycle, pedestrian, and transit connections and how the project enhances these connections.
- Discuss whether the project implements specific locations identified as being deficient in a completed ADA Transition Plan.

RESPONSE (Limit 2, 800 characters; approximately 400 words)

SCORING GUIDANCE (50 Points)

The project that most positively affects the multimodal system will receive the full points. Remaining projects will receive a share of the full points at the scorer's discretion. The project score will be based on the quality of the improvements, as opposed to being based solely on the number of modes addressed. Points can be earned for incorporating multimodal project elements, positively affecting identified alignments in the Regional Bicycle Transportation Network (RBTN) regional trail, Major River Bicycle Barrier Crossing, or Regional Bicycle Barrier, for making connections with existing multimodal systems, or helping to implement an ADA Transition Plan. Projects do not need all of these elements to be awarded all of the points. Multimodal elements for rural roadway projects may include wider shoulders that will be used by bicyclists and pedestrians.

8. Risk Assessment (75 Points)

This criterion measures the number of risks associated with successfully building the project. Highrisk applications increase the likelihood that projects will withdraw at a later date. If this happens, the region is forced to reallocate the federal funds in a short amount of time or return them to the US Department of Transportation. These risks are outlined in the checklist in the required Risk Assessment.

MEASURE: Applications involving construction must complete the Risk Assessment. This checklist includes activities completed to-date, as well as an assessment of risks (e.g., right-of-way acquisition, proximity to historic properties, etc.).

RESPONSE (Complete Risk Assessment):

Please check those that apply and fill in anticipated completion dates for all projects, except for nNew/expanded transit service projects will receive full credit for items 2-5 but must fill out item 1. or tTransit vehicle purchases will receive full credit.

1. Public Involvement (20 Percent of Points)

Projects that have been through a public process with residents and other interested public entities are more likely than others to be successful. The project applicant must indicate that events and/or targeted outreach (e.g., surveys and other web-based input) were held to help identify the transportation problem, how the potential solution was selected instead of other options, and the public involvement completed to date on the project. The focus of this section is on the opportunity for public input as opposed to the quality of input. NOTE: A written response is required and failure to respond will result in zero points.

List Dates of most recent meetings and outreach specific to this project:

Meeting with general public: Meeting with partner agencies: Targeted online/mail outreach: ○ Number of respondents:
100% Multiple types of targeted outreach efforts (such as meetings or online/mail outreach) Meetings specific to this project with the general public and partner agencies have been used to help identify the project need.
75% Targeted outreach specific to this project with the general public and partner agencies have been used to help identify the project need.
50% \square At least one meeting specific to this project with the general public has been used to nelp identify the project need.
50% At least one meeting online/mail outreach effort specific to this project with the general public key partner agencies has been used to help identify the project need.
25% No meeting or outreach specific to the project was conducted, but the project was dentified through meetings and/or outreach related to a larger planning effort.
0% ☐ No outreach has led to the selection of this project.

RESPONSE (Limit 2,800 characters; approximately 400 words). Describe the type(s) of outreach selected for this project (i.e., online or in-person meetings, surveys, demonstration projects), the method(s) used to announce outreach opportunities, and how many people participated. Include any public website links to outreach opportunities.:

2.	Layout (25 Percent of Points) Layout should includes proposed geometrics and existing and proposed right-of-way boundaries. A basic layout should include a base map (north arrow; scale; legend;* city and/or county limits; existing ROW, labeled; existing signals;* and bridge numbers*) and design data (proposed alignments; bike and/or roadway lane widths; shoulder width;* proposed signals;* and proposed ROW). An aerial photograph with a line showing the project's termini does not suffice and will be awarded zero points.				
	*If a	applic	<u>cable</u>		
	citie	es/colo dway currec	Layout approved by the applicant and all impacted jurisdictions (i.e., unties/MnDOT that the project goes through or agencies that maintain the (s)). If a MnDOT trunk highway is impacted, approval by MnDOT must have to receive full points. A PDF of the layout must be attached along with letters ch jurisdiction to receive points.		
	stre laye	eetsca out is	A layout does not apply (signal replacement/signal timing, stand-alone aping, minor intersection improvements). Applicants that are not certain whether a required should contact Colleen Brown at MnDOT Metro State Aid – brown@state.mn.us.		
	Apı juri PD	orove sdicti	For projects where MnDOT trunk highways are impacted and a MnDOT Staff d layout is required. Layout approved by the applicant and all impacted local ons (i.e., cities/counties), and layout review and approval by MnDOT is pending. A the layout must be attached along with letters from each jurisdiction to receive		
			Layout completed but not approved by all jurisdictions. A PDF of the layout must hed to receive points.		
			Layout has been started but is not complete. A PDF of the layout must be d to receive points.		
	0%		ayout has not been started		
3.	Ant	ticipat	ted date or date of completion:		
4. <u>3</u>		Revi	ew of Section 106 Historic Resources (15 Percent of Points)		
100)%		No known historic properties eligible for or listed in the National Register of Historic Places are located in the project area, and project is not located on an identified historic bridge		
100)%		There are historical/archeological properties present but determination of "no historic properties affected" is anticipated.		

	80%		Historic/archeological property impacted; determination of "no adverse effect" anticipated
	40%		Historic/archeological property impacted; determination of "adverse effect" anticipated
	0%		Unsure if there are any historic/archaeological properties in the project area.
	Project	t is lo	cated on an identified historic bridge:
	5. 4.	Righ	t-of-Way (25 Percent of Points)
			Right-of-way, permanent or temporary easements, and MnDOT agreement/limited- nit either not required or all have been acquired
			Right-of-way, permanent or temporary easements, <u>and/or MnDOT</u> ent/limited-use permit required, - plat, legal descriptions, or official map complete
			Right-of-way, permanent or temporary easements, <u>and/or MnDOT</u> ent/limited-use <u>permit</u> required, <u>-</u> parcels identified
			tight-of-way, permanent or temporary easements, <u>and/or MnDOT agreement/limited-nit</u> required, <u></u> parcels not all identified
	Ant	t icipa	ted date or date of acquisition
	6. <u>5.</u>	Railı	road Involvement (15 Percent of Points)
	100%		No railroad involvement on project or railroad Right-of-Way agreement is executed (include signature page, if applicable)
	50%		Railroad Right-of-Way Agreement required; negotiations have begun
	0%		Railroad Right-of-Way Agreement required; negotiations have not begun.
	Anticip	ated	date or date of executed Agreement
SCOR	ING GU	IIDAN	ICE (75 Points)
receive points.	the ful For exa	l poin ample	the most points on the Risk Assessment (more points equate to less project risk) will ts for the measure. Remaining projects will receive a proportionate share of the full e, if the application being scored had 40 points and the top project had 70 points, this eive (40/70)*75 points or 43 points.
Th (no	is criteri ot includ	on wi ing n	veness (100 Points) Il assess the project's cost effectiveness based on the total TAB-eligible project cost pise walls) and total points awarded in the previous 8 criteria. Calculate the cost effectiveness of the project. Metropolitan Council staff will divide
Α.			of points awarded in the previous criteria by the TAB-eligible project cost (not

including noise walls). If a project has been awarded other outside, competitive funding (e.g., state bonding, Transportation Economic Development Program, Minnesota Highway Freight Program), project sponsors may reduce the total project cost for the purposes of this scoring measure by the amount of the outside funding award.

 Cost effectiveness = total number of points awarded in previous criteria/total TAB-eligible project cost (not including noise walls)

RESPONSE (This measure will be calculated after the scores for the other measures are tabulated by the Scoring Committee):

•	Total Project Cost (entered in Project Cost Form): (automatically calculated)
•	Enter amount of Noise Walls:
•	Enter amount of any outside, competitive funding (attach documentation of award):
•	Points Awarded in Previous Criteria: (entered by Metropolitan Council staff)

SCORING GUIDANCE (100 Points)

The applicant with the most points (i.e., the benefits) per dollar will receive the full points for the measure. Remaining projects will receive a proportionate share of the full points. For example, if the top project received .0005 points per dollar and the application being scored received .00025 points per dollar, this applicant would receive (.00025/.0005)*100 points or 50 points.

The scorer for this measure will also complete a reasonableness check of the total project cost that is used for this measure. The scorer may follow up with the applicant to clarify any questions. Up to 50 percent of points awarded for this measure can be deducted if the scorer does not believe that the cost estimate is reasonable.

TOTAL: 1,100 POINTS

Spot Mobility and Safety

Prioritizing Criteria and Measures

September 15, 2021

Purpose: To fund lower-cost, at-grade intersection projects that reduce delay and crashes.

Definition: An at-grade intersection or corridor-level intersection improvement project that focuses on mobility and safety (described as a Regional Mobility project under Spot Mobility in the TPP). New interchanges or projects that add new thru lane capacity (e.g., two-lane to four-lane expansions) should apply in the Strategic Capacity application category. Projects that address mobility and safety at multiple intersections on a corridor are encouraged. However, projects that propose to reconstruct the roadway for the length of the corridor should apply in the Roadway Reconstruction/Modernization application category.

Examples of Spot Mobility and Safety Projects:

- New or extended turn lanes at one or more intersections
- New intersection controls such as roundabouts or traffic signals
- Unsignalized or signalized reduced conflict intersections
- Other innovative/alternative intersection designs such as green t-intersections

Scoring:

	ing:	Doints	0/ -5
Criter	a and Measures	Points	% of Total Points
1.	Role in the Regional Transportation System and Economy	175 115	16 10%
	Measure A - Congestion within the Project Area, Level of Adjacent Congestion, Principal Arterial Intersection Conversion Study Priorities, or Congestion Management Safety Plan Opportunity Areas	100 <u>70</u>	
	Measure B - Regional Truck Corridor Study Tiers	75 45	
2.	Equity and Affordable Housing Performance	100	9%
	Measure A - Benefits and outreach to disadvantaged populations Engagement	<u>3</u> 50	
	Measure B - Equity population benefits and impacts	<u>40</u>	
	Measure C - Housing Performance Score / aAffordable housing connectionaccess	<u>3</u> 50	
3.	Congestion Reduction/Air Quality	275	25%
	Measure A - Vehicle delay reduced	200	
	Measure B - Kg of emissions reduced	75	
4.	Safety	275 335	25 30%
	Measure A - Crashes reduced	225 235	
	Measure B - Pedestrian Crash Reduction (Proactive)	50 100	
5.	Multimodal Elements and Existing Connections	100	9%
	Measure A - Transit, bicycle, or pedestrian project elements & connections	100	
6.	Risk Assessment	75	7%
	Measure A - Risk Assessment Form	75	

Criteria and Measures	Points	% of Total Points
7. Cost Effectiveness	100	9%
Measure A - Cost effectiveness (total points awarded/total project cost)	100	
Total	1,100	

1. Role in the Regional Transportation System and Economy (175 <u>115</u> Points)

Tying regional policy (Thrive MSP2040) to the Regional Solicitation, this criterion measures the project's ability to serve a transportation purpose within the regional transportation system and economy based on the congestion in the project area, congestion levels along the regional transportation system near the project, how it aligns with the Principal Arterial Intersection Conversion Study, Congestion Management Safety Plan IV, , and the Regional Truck Corridor Study.

A. **MEASURE**: Identify the level of congestion within the project area. This measure uses speed data as was used as part of the Congestion Management Process (CMP) Plan. It is anticipated that the CMP Plan will be further incorporated into the Regional Solicitation as part of the 2022 Regional Solicitation funding cycle. Also, identify the level of congestion on a parallel route and how the project area is prioritized in the Principal Arterial Intersection Conversion Study and Congestion Management Safety Plan IV. Respond to each of the four sub-sections below. Projects will get the highest score of the four sub-sections.

Congestion within Project Area:

The measure will analyze the level of congestion within the project area. Council staff will provide travel speed data on the "Level of Congestion" map. The analysis will compare the peak hour travel speed within the project area to free-flow conditions.

RESPONSE:

•	Free-Flow Travel Speed:
•	Peak Hour Travel Speed:
•	Percentage Decrease in Travel Speed in Peak Hour Compared to Free-Flow (calculation):

Upload the "Level of Congestion" map used for this measure.

Congestion on adjacent Parallel Routes:

The measure will analyze the level of congestion on an adjacent parallel A-minor arterial or principal arterial to determine the importance of the roadway in managing congestion on the Regional Highway System. Council staff will provide travel speed data on an applicant-selected adjacent parallel route that is adjacent to the proposed project on the "Level of Congestion" map. The analysis will compare the peak hour travel speed on an adjacent parallel route to free-flow conditions on this same route to understand congestion levels in the area of the project, which correlates to the role that the project plays in the regional transportation system and economy. The applicant must identify the adjacent parallel corridor as part of the response. The end points of this adjacent parallel corridor must align as closely as possible to the project end points.

RESPONSE:

 Adjacent Parallel Corridor:
Principal Arterial Intersection Conversion Study: The measure relies on the results of the Principal Arterial Intersection Conversion Study, which prioritized non-freeway principal arterial intersections. In addition to interchange projects, other lane expansion projects that make improvements to a low-, medium-, or high-priority intersection can also earn points in this measure.
Use the final study report for this measure: <u>metrocouncil.org/PAICs</u>
RESPONSE (Select one for your project, based on the Principal Arterial Intersection Conversion Study):
 Proposed at-grade project that reduces delay at a High Priority Intersection: □ (100-70 Points)
 Proposed at-grade project that reduces delay at a Medium Priority Intersection: □ (90-65 Points)
 Proposed at-grade project that reduces delay at a Low Priority Intersection: □ (80-60 Points) Not listed as a priority in the study: □ (0 Points)
Congestion Management Safety Plan IV: The measure relies on the results on MnDOT's Congestion Management Safety Plan IV (CMSP IV), which prioritized lower cost/high benefit, spot mobility projects on MnDOT-owned roadways. For the Regional Solicitation, only the CMSP opportunity areas on the A-minor arterial or non-freeway principal arterial systems are eligible. Principal arterial projects on the freeway system are not eligible for funding per TAB-adopted rules.
Use the final list of <u>CMSP IV opportunity area locations</u> as depicted in the 2040 Transportation Policy Plan (2018).
RESPONSE (Select one for your project):
 Proposed at-grade project that reduces delay at a CMSP opportunity area: □ (100-70 Points) Not listed as a CMSP priority location: □ (0 Points)
SCORING GUIDANCE (100-70 Points)
Due to the four scoring methods, more than one project can score the maximum points. In order to be awarded points for this measure the proposed project itself must show some delay reduction in measure 3A. If the project does not reduce delay, then it will score 0 points for this measure.
Congestion within Project Area: The applicant with the most congestion within the project area (measured by the largest percentage decrease in peak hour travel speeds relative to free-flow

conditions) will receive the full points. Remaining projects will receive a proportionate share of the full points. For example, if the application being scored showed a 5% decrease of travel speeds in the peak hour relative to free flow conditions and the top project had a 10% reduction, this applicant would receive (5/10)*100 points, or 50 points. If the project covers more than one segment of speed data, the applicants can use the one that is most beneficial to their score.

Congestion on adjacent Parallel Routes: The applicant with the most congestion on an adjacent parallel route (measured by the largest percentage decrease in peak hour travel speeds relative to free-flow conditions) will receive the full points. Remaining projects will receive a proportionate share of the full points. For example, if the application being scored showed a 5% decrease of travel speeds in the peak hour on the adjacent parallel route relative to free flow conditions and the top project had a 10% reduction, this applicant would receive (5/10)*100-70 points, or 50-35 points. Applicants can use the adjacent parallel route that is most beneficial to their score.

Principal Arterial Intersection Conversion Study: Projects will be scored based on their Principal Arterial Intersection Conversion Study priorities.

Congestion Management and Safety Plan IV: Projects will be scored based on whether their project location is in a Congestion Management and Safety Plan opportunity area.

The scorer will assess if the applicant would score highest with congestion on adjacent parallel routes part of the measure, the Principal Arterial Intersection Conversion Study part of the measure, or the CMSP IV part of the measure and give the applicant the highest of the four scores out of a maximum of 1000–70 points.

Note: Due to the use of multiple sub-sections, multiple applicants may receive the full 100-70 points.

B. **MEASURE**: This <u>criterion</u> measure relies on the results on the Truck Highway Corridor Study, which prioritized all principal and minor arterials based on truck volume, truck percentage of total traffic, proximity to freight industry clusters, and proximity to regional freight terminals. The truck corridors were grouped into tiers 1, 2, and 3, in order of priority. Use the 2021 Updated Regional Truck Corridors tiers to respond to this measure: 2021 Updated Regional Truck Corridors. (75-45 points)

Use the final study report for this measure:

RESPONSE:	(Select one	e for your	project,	based	on the	updated	2021	Regional	Truck	Corridors
Study):										

	Along Tier 1: ☐ Miles (to the nearest 0.1 miles):
	Along Tier 2: Miles (to the nearest 0.1 miles):
	Along Tier 3: Miles (to the nearest 0.1 miles).
	The project provides a direct and immediate connection (i.e., intersects) with either a Tier 1,
,	
	Tier 2, or Tier 3 corridor: □
)	None of the tiers: □

SCORING GUIDANCE (75-45 Points)

Applicants will be awarded points as assigned in the above tiers:

- Projects along Tier 1: 75 45 points
- Projects along Tier 2: 65-40 points
- Projects along Tier 3: 55-35 points
- Projects that that provide a direct and immediate connection to a corridor: 10 points.
- None of the tiers: 0 points

If no applicant is along Tier 1, the top-scoring application(s) will be adjusted to 75 45 points, with the others adjusted proportionately.

Note: Due to the use of tiered scoring, multiple applications can receive the full points.

2. Equity and Affordable Housing Performance (100 Points)

This criterion addresses the <u>Council's role in advancing equity</u> by examining how a project directly <u>provides</u> benefits to, or impacts (<u>positivelypositive</u> and <u>negatively</u>) <u>Black, Indigenous, and People of Color (BIPOC) populations, negative</u>) low-income populations, people of color, people with disabilities, youth, <u>older adults, and residents of affordable housing and the elderly</u>. The criterion evaluates whether the applicant engaged these populations to identify transportation needs and potential solutions and how the project will address these identified needs. The criterion also evaluates a community's overall efforts to implement affordable housing and how the project improves multimodal access to affordable housing <u>residents</u>.

- A. MEASURE: Socio-Economic Equity
- A. <u>Sub-measure</u>: Equity Population Engagement (0 to <u>30</u>20 points). This measure is a qualitative scoring measure.

): A successful project is one that is the result of active engagement of Black, Indigenous, and People of Color populations, low-income populations, people of color, persons with disabilities, youth, older adults, and residents in affordable housing, and the elderly. Engagement should occur prior to and during projecta project's development, with the intent to provide direct benefits to, or solve, an expressed transportation issue, while also limiting and mitigating any negative impacts.

- i. _-Describe and map the location of any Black, Indigenous, and People of Color populations, low-income populations, people of color, disabled populations, youth, or older adults the elderly within a ½ mile of the proposed project. -Describe how these populations relate to regional context. Location of affordable housing will be addressed in Measure C.
- <u>ii.</u> Describe how Black, Indigenous, and People of Color populations, low-income populations, persons with disabilities, youth, older adults, and residents in affordable housing specific populations were engaged and provided outreach to, whether through community planning efforts, project needs identification, or during the project development process.
- iii. Describe the progression of engagement activities in this project. A full response should answer these questions:
 - 1. What Describe what engagement methods and tools were used?
 - 2. How did you engage and how the input is reflected in the projects' purpose and need and design. Elements of quality engagement include: outreach and engagement to specific communities and populations that are likely to be directly impacted by the project?

- 3. What; techniques did you use to reach out to populations traditionally not involved in community engagement related to transportation projects?
- 4. How were the project's purpose and need identified?
- 5. How was the community engaged as the project was developed and designed?
- 6. How did you provide multiple opportunities for of Black, Indigenous,; feedback from these populations identifying potential positive and People of Color populations, low-income populations, persons with disabilities, youth, older adults, and residents in affordable housing to engage at different points of project development?
- 7. How did engagement influence the project plans or negative elements of the proposed project through engagement, study recommendations? How did you share back findings with community and re-engage to assess responsiveness of these changes?
- 1.8. , or plans that provide feedback from populations that may be impacted by the proposed project. If applicable relevant, describe how will NEPA or Title VI regulations will guide engagement activities?

(Limit <u>2,800</u> 1,400 characters; approximately <u>400</u> 200 words):	

SCORING GUIDANCE (0 to 30 Points)

Each application will be qualitatively scored based on the available points and will receive the number of points awarded.

B. MEASURESub-measure: Equity Population Benefits and Impacts (0 to 4030 points). This measure: A successful project is a qualitative scoring measure.

Successful projects are one that has been designed to provide direct benefits to Black, Indigenous, and People of Color populations, low-income populations, people of color, persons with disabilities, youth, older adults, and the elderly. All projects must mitigate potential negative benefits as required under federal law. Projects that are designed to provide benefits go beyond the mitigation requirement to proactively provide transportation benefits and solve transportation issues experienced by Equity populations. Benefits to residents of affordable housing are addressed in Measure C.

(0 to 30 points) Describe the project's benefits to Black, Indigenous, and People of Color populations, low-income populations, people of color, children, people with disabilities, youth, and older adults the elderly. Benefits could relate to:

- pedestrian and bicycle safety improvements;
- public health benefits;
- -direct access improvements for residents or improved access to destinations such as
 jobs, school, health care, or other; or other; travel time improvements; gap closures; new
 transportation services or modal options, leveraging of other beneficial projects and
 investments; and/or community connection and cohesion improvements. Note that this is
 not an exhaustive list.

(Limit 2,800 characters; approximately 400 words):

- travel time improvements;
- gap closures;
- new transportation services or modal options;
- leveraging of other beneficial projects and investments;
- and/or community connection and cohesion improvements.

This is not an exhaustive list. A full response will support the benefits claimed, identify benefits specific—10 to Equity populations residing or engaged in activities near the project area, identify benefits addressing a transportation issue affecting Equity populations specifically identified through engagement, and substantiate benefits with data.

Acknowledge and describe 0 points) Describe any negative project impacts to Black, Indigenous, and People of Color populations, low-income populations, people of color, children, people with disabilities, youth, and older adults. Describe and the elderly created by the project, along with measures that will be taken to mitigate these them. Negative impacts. Unidentified or unmitigated negative impacts may that are not adequately mitigated can result in a reduction in points.

(Limit 2,800 characters; approximately 400 words):	

Below is a list of potential negative impacts. This Note that this is not an exhaustive list.

- Increased difficulty in street crossing caused by increased roadway width, increased traffic speed, wider turning radii, or other elements that negatively impact pedestrian access.
- Increased noise.
- Decreased pedestrian access through sidewalk removal / narrowing, placement of barriers along the walking path, increase in auto-oriented curb cuts, etc.
- Project elements that are detrimental to location-based air quality by increasing stop/start
 activity at intersections, creating vehicle idling areas, directing an increased number of
 vehicles to a particular point, etc.
- Increased speed and/or "cut-through" traffic.
- Removed or diminished safe bicycle access.
- Inclusion of some other barrier to access to jobs and other destinations.

(Limit 2,800 characters; approximately 400 words):	

SCORING GUIDANCE (0 to 40 Points)

Each application will be qualitatively scored based on the available points and will receive the number of points awarded.

- B. MEASURE: Affordable Housing Access (0 to 30 points). Displacement of residents and businesses.
- C. Mitigation of temporary construction/implementation impacts such as dust; noise; reduced access for travelers and to businesses; disruption of utilities; and eliminated street crossings.
- D. Other
- C. Sub-measure: Bonus Points (0 to This measure is a qualitative scoring measure.

Describe any affordable housing developments—existing, under construction, or planned—within ½ mile of the proposed project. The applicant should note the number of existing subsidized units, which will be provided on the Socio-Economic Conditions map. Applicants can also describe other types of affordable housing (e.g., naturally-occurring affordable housing, manufactured housing) and under construction or planned affordable housing that is within a half mile of the project. If applicable, the applicant can provide self-generated PDF maps to support these additions. Applicants are encouraged to provide a self-generated PDF map describing how a project connects affordable housing residents to destinations (e.g., childcare, grocery stores, schools, places of worship).

Describe the project's benefits to current and future affordable housing residents within ½ mile of the project. Benefits must relate to affordable housing residents. Examples may include:

- specific direct access improvements for residents
- improved access to destinations such as jobs, school, health care or other;
- new transportation services or modal options;
- and/or community connection and cohesion improvements.

This is not an exhaustive list. Since residents of affordable housing are more likely not to own a private vehicle, higher points will be provided to roadway projects that include other multimodal access improvements. A full response will support the benefits claimed, identify benefits specific to residents of affordable housing, identify benefits addressing a transportation issue affecting residents of affordable housing specifically identified through engagement, and substantiate benefits with data.

<u>Limit 2,800 characters; approximately 400 words):</u>	

SCORING GUIDANCE (0 to 30 points)

The project that best provides meaningful improvements to access to affordable housing units will receive the full 30 points. Multiple projects may receive the highest possible score of 30 points based on this assessment. Remaining projects will receive a share of the full points at the scorer's discretion.

E.D. BONUS POINTS (0 TO 25 POINTS ABOVE THE TOTAL CRITERION

<u>POINTS)</u>:points) Those projects that score at least 80% of the maximum total points available through <u>Measures A, B,sub-measures 1</u> and <u>C2</u> will be awarded bonus points based on the geographic location of the project. These points will be assigned as follows, based on the highest-scoring geography the project contacts:

- 25 points to projects within an Area of Concentrated Poverty with 50% or more people of color
- 20 points to projects within an Area of Concentrated Poverty
- 15 points to projects within census tracts with the percent of population in poverty or population of color above the regional average percent
- 10 points for all other areas

Upload the "Socio-Economic Conditions" map used for this measure.

RESPONSE (Select one, based on the "Socio-Economic Conditions" map):

- Project is located in an Area of Concentrated Poverty where 50% or more of residents are people of color (ACP50): □
- Project is located in an Area of Concentrated Poverty: □
- Project's census tracts are above the regional average for population in poverty or population of color: □
- Project located in a census tract that is below the regional average for population in poverty or populations of color, or includes children, people with disabilities, or the elderly: □

SCORING GUIDANCE	(0 to 25 50 Points)
-------------------------	--------------------------------

Each application will be qualitatively scored based on the available points for each measure and will receive the number of points awarded. If the applicant receives at least 80% of the available points in Measures A, B, and C (, i.e.g., 80., 40 points for the Roadway applications), the project will receive Bonus points as described under sub-measure 3. If an applicant qualifies for Bonus points it maywill result in an a Socio-Economic Equity and Affordable Housing score of more than the total points available.

F. **MEASURE**: Projects will be scored based on two housing measures: 1. the 2019 Housing Performance Score for the city or township in which the project is located (40 points) and 2. the project's connection to affordable housing (10 points) as described below.

Part 1 (40 points): Housing Performance Score

A city or township's housing performance score is calculated annually by the Metropolitan Council using data from four categories: new affordable or mixed-income housing completed in the last ten years; preservation projects completed in the last seven years and/or substantial rehabilitation projects completed in the last three years; housing program participation and production, and housing policies and ordinances; and characteristics of the existing housing stock. Data for the housing performance scores are updated each year by the Council, and the city or township is provided with an opportunity to review and revise the information

Council staff will use the most current housing score for each city or township. If the project is located in more than one jurisdiction, the points will be awarded based on a weighted average using length or population of the project in each jurisdiction. For stand-alone intersection,

bridge, underpass, and interchange projects, a one-mile radius-buffer will be drawn around the project. If the radius-buffer enters more than one jurisdiction, the points will be awarded based on the proportionate population of the Census blocks in each jurisdiction that are all or partially located in the area within the one-mile radius-buffer. If a project is located in a city or township with no allocation of affordable housing need (either there is no forecasted household growth or the area does not have land to support sewered development), the project will not be disadvantaged by this measure and the project's total score will be adjusted during scoring to remove this scoring measure.

		The below bullets				
NEOI ONOE.	140 I E:	THE BEIOW BUILDING	vary ongriny	-	Turrum y	oategory /

	City/Township:
	,
•	- Total project cost:
•	 Length of Segment (For stand-alone projects, enter population from Regional Economy
	map) within each City/Township:
_	Percent of total funds to be spent within City/Township:

Part 2 (10 points): Affordable Housing Access

This measure is a qualitative scoring measure. Describe and map any affordable housing developments—planned, under construction or existing, within ½ mile of the proposed project. The applicant should note the development stage, number of units, number of bedrooms per unit, and level of affordability using 2019 affordability limits. Also note whether the affordability is guaranteed through funding restrictions (i.e. LIHTC, 4d) or is unsubsidized, if housing choice vouchers are/will be accepted, and if there is a fair housing marketing plan required or in place.

Describe how the proposed project will improve or impact access for residents of the affordable housing locations within ½ mile of the project. This should include a description of improved access by all modes, automobiles, transit, bicycle and pedestrian access. Since residents of affordable housing are more likely not to own a private vehicle, higher points will be provided to roadway projects that include other multimodal access improvements.

RESPONSE:

(Limit 2,100 characters; approximately 300 words):

3. Congestion Reduction/Air Quality (275 Points)

This criterion measures the project's ability to reduce intersection delay and emissions during peak hour conditions. In addition, it will address its ability to improve congested intersections operating at unacceptable levels of service during peak hour conditions.

A. **MEASURE**: Conduct a capacity analysis at one or more of the intersections being improved by the roadway project using existing turning movement counts (collected within the last three years) in the weekday a.m. or p.m. peak hour and Synchro or HCM software. The analysis must include build and no build conditions (with and without the project improvements). The applicant must show the current total peak hour delay at one or more intersections and the reduction in total peak hour intersection delay at these intersections in seconds, due to the project. If more

than one intersection is examined, then the delay reduced by each intersection can be can added together to determine the total delay reduced by the project.

The applicant should include the appropriate Synchro or HCM full reports (including the Timing Page Report) that support the improvement in total peak hour delay and should conduct the analysis using the following:

- Under the network settings, all defaults should be used for lanes, saturation flow rates, volumes, and simulation
- Use Synchro's automatic optimization to determine cycle, offset and splits (for traffic signals). Use the setting when assessing delay both with and without the project. This methodology will ensure that all applicants start with their signal systems optimized when determining existing delay.
- Project improvements assumed in the build condition should be reflected in the total project cost, such as additional through or turn lanes and protective left-turn phasing
- Roadway lengths for intersection approaches must be the same length for before and after scenarios
- An average weekday should be used for the existing conditions instead of a weekend, peak
 holiday, or special event time period that is not representative of the corridor for most of the
 year
- For most projects, the volumes with and without the project should be the same; however, some project types such as new roadways, new ramps, or new interchanges may have different volumes.

Total Peak Hour Delay Reduced (Seconds) = Total Peak Hour Delay Per Vehicle x Vehicles Per Hour

RESPONSE:

•	Total Peak Hour Delay/Vehicle without the Project (Seconds/Vehicle):
•	Total Peak Hour Delay/Vehicle with the Project (Seconds/Vehicle):
•	Total Peak Hour Delay/Vehicle Reduced by the Project (Seconds/Vehicle):
	(automatically calculated)
•	Volume without the Project (Vehicles Per Hour):
•	Volume with the Project (Vehicles Per Hour):
•	Total Peak Hour Delay Reduced by the Project (Seconds): (automatically
	calculated)

EXPLANATION of date of last signal retiming for signalized corridors (Limit 1,400 characters; approximately 200 words):

Upload Synchro or HCM Report

SCORING GUIDANCE (200 Points)

The applicant with the most peak hour vehicle delay reduced by the project improvement will receive the full points for the measure. Remaining projects will receive a proportionate share of the points. For example, if the application being scored reduced delay by 5,000 seconds and the top project reduced delay by 25,000 seconds, this applicant would receive (5,000/25,000)*200 points, or 40 points.

- B. **MEASURE**: Using the Synchro or HCM analysis completed in the previous measure, identify the total peak hour emissions reduction in kilograms (CO, NOX, VOC) due to the project. The applicant should include the appropriate Synchro or HCM reports (including the Timing Page Report) that support the improvement in total peak hour emissions. If more than one intersection is examined, then the emissions reduced by each intersection can be can added together to determine the total emissions reduced by the project.
 - Total Peak Hour Emissions Reduced (Kilograms) = Total Peak Hour Emissions without the project Total Peak Hour Emissions with the Project

RESPONSE (Calculation):

•	Total (CO, NOX, and VOC) Peak Hour Emissions without the Project
	(Kilograms):
•	Total (CO, NOX, and VOC) Peak Hour Emissions with the Project (Kilograms):
•	Total (CO, NOX, and VOC) Peak Hour Emissions Reduced by the Project
	(Kilograms):

EXPLANATION of methodology and assumptions used (Limit 1,400 characters; approximately 200 words):

SCORING GUIDANCE (75 Points)

The applicant with the most kilograms reduced by the project improvement will receive the full points for the measure. Remaining projects will receive a proportionate share of the full. For example, if the application being scored reduced emissions by 3 kilograms and the top project reduced emissions by 5 kilograms, this applicant would receive (3/5)*75 points or 45 points.

4. Safety (275 <u>335</u> Points)

This criterion addresses the project's ability to correct deficiencies and improve the overall safety of an existing roadway facility. It will assess the project's monetized safety benefits.

A. **MEASURE**: Calculate the reduction in the total number of crashes due to improvements on the A-minor arterial or non-freeway principal arterial made by the project. The applicant must base the estimate of crash reduction on the methodology consistent with the latest Highway Safety Improvement Program (HSIP) application (www.dot.state.mn.us/stateaid/trafficsafety.html). Applicants should focus on the crash analysis for reactive projects.

Crash data must be obtained for the project length using the MnDOT TIS system average for calendar years 2016 through 2018. Crash data should include all crash types and severities, including pedestrian and bicycle crashes.

Only crashes contained within the Minnesota Department of Public Safety's database can be used. If the agency submitting the application has access to MnCMAT, crash data from that system can be used as part of the submittal. MnCMAT data will be reviewed by MnDOT to ensure accuracy. Crash data can also be obtained from MnDOT if an agency does not have access to MnCMAT. MnDOT Metro District Traffic Office will provide a crash listing, upon request. Applicants should request crash data from MnDOT as early as possible. The applicant must then attach a listing of the crashes reduced and the HSIP Benefit/Cost (B/C) worksheet (www.dot.state.mn.us/stateaid/trafficsafety.html) that identifies the resulting benefit associated

with the project. As part of the response, please detail and attach the crash modification factor(s) used from FHWA's Crash Modification Factors Clearinghouse:

http://www.cmfclearinghouse.org/. As part of the Regional Solicitation Before & After Study, Phase 2 (2021), a list of commonly used crash modification factors was created. Applicants have the option to use these crash modification factors (posted on the Metropolitan Council's Regional Solicitation website, under Application Resources) or find a more appropriate one on FHWA's Clearinghouse.

This measure requests the monetized safety benefit of the project. The cost of the project is scored in the Cost Effectiveness criterion.

RESPONSE.

1
 Crash Modification Factors Used (Limit 700 characters; approximately 100 words):
SCORING GUIDANCE (225-235 Points)
The applicant with the highest dollar value of benefits will receive the full points for the measure. Remaining projects will receive a proportionate share of the full points. For example, if the application being scored had safety benefits of \$11,000,000 and the top project had safety benefits of \$16,000,000, this applicant would receive (11,000,000/16,000,000)*225-235 points or 155-162 points.
B. MEASURE: Pedestrian Safety Measure in Roadway Applications
Determine if these measures do not apply to your project.
Does the project match either of the following descriptions?
Does the project material of the following descriptions:
Project is primarily a freeway (or transitioning to a freeway) and does not provide safe and comfortable pedestrian facilities and crossings.
☐ Existing location lacks any pedestrian facilities (e.g., sidewalks, marked crossings, wide shoulders in rural contexts) and project does not add pedestrian elements (e.g., reconstruction of a roadway without sidewalks, that doesn't also add pedestrian crossings and sidewalk or sidepath on one or both sides).
If either of the items above are checked, then score for entire pedestrian safety measure is zero.

Applicant does not need to respond to the sub-measures and can proceed to the next section.

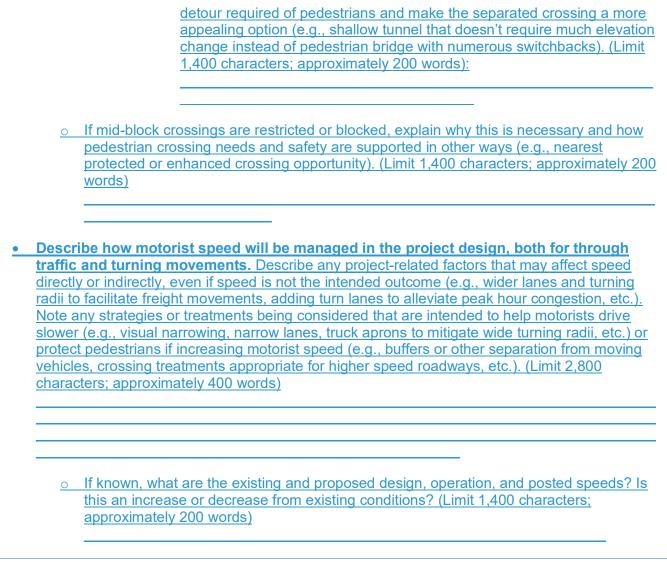
SUB-MEASURE 1: Project-Based Pedestrian Safety Enhancements and Risk Elements

To receive maximum points in this category, pedestrian safety countermeasures selected for implementation in projects should be, to the greatest extent feasible, consistent with the countermeasure recommendations in the Regional Pedestrian Safety Action Plan and state and national best practices. Links to resources are provided on the Regional Solicitation Resources web page.

Please answer the following two questions with as much detail as possible based on the known des ele

ributes of the proposed design. If any aspect referenced in this section is not yet determined, scribe the range of options being considered, to the greatest extent available. If there are project
ments that may increase pedestrian risk, describe how these risks are being mitigated.
 Describe how this project will address the safety needs of people crossing the street at signalized intersections, unsignalized intersections, midblock locations, and roundabouts. Treatments and countermeasures should be well-matched to the roadway's context (e.g., appropriate for the speed, volume, crossing distance, and other location attributes). Refer to the Regional Solicitation Resources web page for guidance links. (Limit 2,800 characters; approximately 400 words)
<u>Considerations</u> Is the distance in between signalized intersections increasing (e.g., removing a signal)?
 No Yes. If yes, describe what measures are being used to fill the gap between protected crossing opportunities for pedestrians (e.g., adding High-Intensity Activated Crosswalk beacons to help motorists yield and help pedestrians find a suitable gap for crossing, turning signal into a roundabout to slow motorist speed etc.). (Limit 1,400 characters; approximately 200 words)
 Will your design increase the crossing distance or crossing time across any leg of an intersection? (e.g., by adding turn or through lanes, widening lanes, using a multi-phase crossing, prohibiting crossing on any leg of an intersection, pedestrian bridge requiring length detour, etc.). This does not include any increases to crossing distances solely due to the addition of bike lanes (i.e., no other through or turn lanes being added or widened). No
Yes. If yes:

- How many intersections will likely be affected?
- Describe what measures are being used to reduce exposure and delay for pedestrians (e.g., median crossing islands, curb bulb-outs, etc.) (Limit 1,400 characters; approximately 200 words)
- If grade separated pedestrian crossings are being added and increasing crossing time, describe any features that are included that will reduce the



SCORING GUIDANCE (33.3 Points)

Projects that will provide the most improvement to pedestrian safety across the two questions will receive full points. Other projects will receive a share of the full points, based on scorer's discretion, considering the following scoring guidance. Weight the responses to each of these questions equally and consider them cumulatively when scoring. If mid-block crossings are not applicable for the project, and the applicant's explanation adequately shows that pedestrian needs are still being safely met, do not penalize the applicant.

See the FHWA STEP Studio resource, FHWA STEP Guide for Improving Pedestrian Safety at Uncontrolled Crossing Locations, NCHRP Report 926: Guidance to Improving Pedestrian and Bicyclist Safety at Intersections, and related resources referenced in the application prompt for state-of-practice guidance on pedestrian-oriented safety design and treatments.

Assume that pedestrians may need to travel along and across the entire extent of the project, and evaluate how well the pedestrian safety countermeasures described serve those needs. Projects that serve those needs with the greatest safety and least pedestrian delay, detour, or discomfort should score highest. For example, projects that provide safe at-grade crossings or comfortable tunnels with

minimal detour and elevation change should score higher than projects that include pedestrian bridges requiring lengthy detours and elevation change. Projects that provide frequent crossing opportunities or crossing opportunities well-aligned with transit or other likely places with pedestrian crossing needs should score higher than projects that have infrequent or non-existent protected crossings.

Consider how safely, easily, and comfortably children, older adults, and people with disabilities will be able to navigate crossing the street. Score projects more highly if the safety countermeasures selected are designed to be comfortably used by people of all ages and abilities.

Consider pedestrian-oriented safety treatments in context with motor vehicle design elements. If there are motor vehicle design elements that raise concerns about pedestrian safety (e.g., increased speed, increased crossing distance) that are not fully mitigated by the pedestrian safety countermeasures described, consider a lower score. For roadway expansion projects, where all projects by definition will be increasing crossing distance, consider how much additional distance is added as well as the types of countermeasures being considered. If the only element causing an increase in crossing distance is the addition of bike lanes or other bike facilities, especially if the project has reduced other elements to help mitigate this impact (e.g., reducing through lane widths), do not penalize the score for the crossing distance attributable to bike lanes.

Regardless of the speed limit, score projects more highly if they include design elements to help motorists drive slowly. For example, narrow lanes, visual narrowing, and elements to help motorists turn slowly, such as tight turning/corner radius or truck aprons, curb extensions, medians/crossing islands, and hardened centerlines.

SUB-MEASURE 2: Existing Location-Based Pedestrian Safety Risk Factors

These factors are based on based on trends and patterns observed in pedestrian crash analysis done for the Regional Pedestrian Safety Action Plan. Check off how many of the following factors are present. Applicants receive more points if more risk factors are present.

Existing road configuration is either:
One-way, 3+ through lanes
o Two-way, 4+ through lanes
Existing road has a design speed, posted speed limit, or speed study/data showing 85 th percentile travel speeds in excess of:
o 30 MPH or more
Existing road has AADT of greater than 15,000 vehicles per day (List the AADT)

SCORING GUIDANCE (33.3 Points)

Multiply the score from Sub-Measure 1 by the proportion of risk factors indicated to calculate the number of points earned for Sub-Measure 2. Applications where all three factors are present score additional points equal to 100% of their Sub-Measure 1 score. Applications where two of the three factors are present score additional points equal to 2/3 (or 67%) of their Sub-Measure 1 score. And so on. To earn the maximum possible score on Sub-Measure 2, a project would need to earn maximum points on Sub-Measure 1 and also have all 3 risk factors present.

SUB-MEASURE 3: Existing Location-Based Pedestrian Safety Exposure Factors
These factors are based on based on trends and patterns observed in pedestrian crash analysis done
for the Regional Pedestrian Safety Action Plan. Check off how many of the following existing location
exposure factors are present. Applicants receive more points if more risk factors are present.
☐ Existing road has transit running on or across it with 1+ transit stops in the project area (If flag-
stop route with no fixed stops, then 1+ locations in the project area where roadside stops are
allowed. Do not count portions of transit routes with no stops, such as non-stop freeway
sections of express or limited-stop routes. If service was temporarily reduced for the pandemic
but is expected to return to 2019 levels, consider 2019 service for this item.)
☐ Existing road has high-frequency transit running on or across it and 1+ high-frequency stops in
the project area (high-frequency defined as service at least every 15 minutes from 6am to 7pm
weekdays and 9am to 6pm Saturdays. If service frequency was temporarily reduced for the
pandemic but is expected to return to 2019 levels, consider 2019 frequency for this item.)
☐ Evicting road is within 500' of 1+ channing, dining, or entertainment dectinations (e.g., grecory
☐ Existing road is within 500' of 1+ shopping, dining, or entertainment destinations (e.g., grocery store, restaurant)
<u>store, restaurant)</u>
If yes, please describe (Limit 1,400 characters; approximately 200 words):
n you, ploude describe (Elittle 1, 100 dilatactors, approximatory 200 words).
☐ Existing road is within 500' of other known pedestrian generators (e.g., school, civic/community
center, senior housing, multifamily housing, regulatorily-designated affordable housing)
If yes, please describe (Limit 1,400 characters; approximately 200 words):

SCORING GUIDANCE (33.3 Points)

Multiply the score from Sub-Measure 1 by the proportion of exposure factors indicated to calculate the number of points earned for Sub-Measure 3. Applications where all four factors are present score additional points equal to 100% of their Sub-Measure 1 score. Applications where two of the four factors are present score additional points equal to 2/4 (or 50%) of their Sub-Measure 1 score. And so on. To earn the maximum possible score on Sub-Measure 3 a project would need to earn maximum points on Sub-Measure 1 and also have all 4 exposure factors present.

Discuss how the project will improve safety for pedestrians. Safety countermeasures for pedestrians can include those identified by the FHWA as part of its <u>Safe Transportation for Every Pedestrian program</u> or others in its <u>Proven Safety Countermeasures</u> (e.g., pedestrian refuge islands, raised crosswalks, pedestrian hybrid beacons, leading pedestrian intervals). More information about pedestrian safety best practices is also available in MnDOT's <u>Best Practices for Pedestrian/Bicycle Safety</u>

SCORING GUIDANCE (50 Points)

The project that will provide the most improvement to pedestrian safety will receive full points. Remaining projects will receive a share of the full points at the scorer's discretion.

5. Multimodal Elements and Existing Connections (100 Points)

This criterion measures how the project improves the travel experience, safety, and security for other modes of transportation and addresses the safe integration of these modes. The Transportation Policy Plan requires that explicit consideration of all users of the transportation system be considered in the planning and scoping phase of roadway projects.

- A. **MEASURE**: Describe how the project positively affects the multimodal system.
- Discuss any bicycle, pedestrian, or transit elements that are included as part of the project and how they improve the travel experience, safety, and security for users of these modes.
 Applicants should make sure that new multimodal elements described in the response are accounted for as part of the cost estimate form earlier in the application. Applicants should note if there is no transit service in the project area and identify supporting studies or plans that address why a mode may not be incorporated in the project (e.g., a bicycle system plan that locates bikeway facilities on a lower-volume parallel route).
- Describe how the proposed multimodal improvements positively affect identified alignments in the Regional Bicycle Transportation Network (RBTN) or along a regional trail, if applicable.
- Describe how the proposed multimodal improvements either provide a new, or improve an
 existing Major River Bicycle Barrier Crossing (MRBBC) as defined in the 2040 Transportation
 Policy Plan (TPP) or how they provide a new or improved crossing of a Regional Bicycle Barrier
 with respect to the tiered Regional Bicycle Barrier Crossing Improvement Areas as defined in
 the TPP and Technical Addendum to the Regional Bicycle Barriers Study (May 2019), if
 applicable.
- Discuss the existing bicycle, pedestrian, and transit connections and how the project enhances these connections.
- Discuss whether the project implements specific locations identified as being deficient in a completed ADA Transition Plan.

RESPONSE (Limit 2, 800 characters; approximately 400 words):

SCORING GUIDANCE (100 Points)

The project that most positively affects the multimodal system will receive the full points. Remaining projects will receive a share of the full points at the scorer's discretion. The project score will be based on the quality of the improvements, as opposed to being based solely on the number of modes addressed. Points can be earned for incorporating multimodal project elements, positively affecting identified alignments in the Regional Bicycle Transportation Network (RBTN), regional trail, Major River Bicycle Barrier Crossing, or Regional Bicycle Barrier, for making connections with existing multimodal systems, or helping to implement an ADA Transition Plan. Projects do not need all of these elements to be awarded all of the points. Multimodal elements for rural roadway projects may include wider shoulders that will be used by bicyclists and pedestrians.

6. Risk Assessment (75 Points)

This criterion measures the number of risks associated with successfully building the project. High-risk applications increase the likelihood that projects will withdraw at a later date. If this happens, the region is forced to reallocate the federal funds in a short amount of time or return them to the US Department of Transportation. These risks are outlined in the checklist in the required Risk Assessment.

A. **MEASURE**: Applications involving construction must complete the Risk Assessment. This checklist includes activities completed to-date, as well as an assessment of risks (e.g., right-of-way acquisition, proximity to historic properties, etc.).

RESPONSE (Complete Risk Assessment):

Please check those that apply and fill in anticipated completion dates for all projects, except for nNew/expanded transit service projects will receive full credit for items 2-5 but must fill out item 1. or tTransit vehicle purchases will receive full credit.

1. Public Involvement (20 Percent of Points)

Projects that have been through a public process with residents and other interested public entities are more likely than others to be successful. The project applicant must indicate that events and/or targeted outreach (e.g., surveys and other web-based input) were held to help identify the transportation problem, how the potential solution was selected instead of other options, and the public involvement completed to date on the project. The focus of this section is on the opportunity for public input as opposed to the quality of input. NOTE: A written response is required and failure to respond will result in zero points.

List Dates of most recent meetings and outreach specific to this project:

Meeting with general public:
Meeting with partner agencies:
Targeted online/mail outreach:
 Number of respondents:
100% Multiple types of targeted outreach efforts (such as meetings or online/mail outreach) Meetings specific to this project with the general public and partner agencies have been used to help identify the project need.
75% Targeted outreach specific to this project with the general public and partner

Spot Mobility and Safety

	50% At least one meeting specific to this project with the general public has been used to help identify the project need.
	50% At least one meeting online/mail outreach effort specific to this project with the general public key partner agencies has been used to help identify the project need.
	25% No meeting or outreach specific to the project was conducted, but the project was identified through meetings and/or outreach related to a larger planning effort.
	0% ☐ No outreach has led to the selection of this project.
selected for method(s)	SE (Limit 2,800 characters; approximately 400 words). Describe the type(s) of outreach or this project (i.e., online or in-person meetings, surveys, demonstration projects), the used to announce outreach opportunities, and how many people participated. Include any osite links to outreach opportunities.
2.	Layout (25 Percent of Points) Layout should-includes proposed geometrics and existing and proposed right-of-way boundaries. A basic layout should include a base map (north arrow; scale; legend;* city and/or county limits; existing ROW, labeled; existing signals;* and bridge numbers*) and design data (proposed alignments; bike and/or roadway lane widths; shoulder width;* proposed signals;* and proposed ROW). An aerial photograph with a line showing the project's termini does not suffice and will be awarded zero points.
	*If applicable
	100% Layout approved by the applicant and all impacted jurisdictions (i.e., cities/counties/MnDOT that the project goes through or agencies that maintain the roadway(s)). If a MnDOT trunk highway is impacted, approval by MnDOT must have occurred to receive full points. A PDF of the layout must be attached along with letters from each jurisdiction to receive points.
	100% A layout does not apply (signal replacement/signal timing, stand-alone streetscaping, minor intersection improvements). Applicants that are not certain whether a layout is required should contact Colleen Brown at MnDOT Metro State Aid – colleen.brown@state.mn.us.
	75% For projects where MnDOT trunk highways are impacted and a MnDOT Staff Approved layout is required. Layout approved by the applicant and all impacted local jurisdictions (i.e., cities/counties), and layout review and approval by MnDOT is pending. A PDF of the layout must be attached along with letters from each jurisdiction to receive points.
	50% Layout completed but not approved by all jurisdictions. A PDF of the layout must be attached to receive points.
	25% Layout has been started but is not complete. A PDF of the layout must be attached to receive points.
	0% ☐ Layout has not been started

4.3. Review of Section 106 Historic Resources (15 Percent of Points) 100% No known historic properties eligible for or listed in the National Register of Historic Places are located in the project area, and project is not located on an identified historic bridge 100% There are historical/archeological properties present but determination of "no historic properties affected" is anticipated. 80% Historic/archeological property impacted; determination of "no adverse effect" anticipated Historic/archeological property impacted; determination of "adverse effect" 40% anticipated 0% Unsure if there are any historic/archaeological properties in the project area. Project is located on an identified historic bridge: 5.4. Right-of-Way (25 Percent of Points) 100% Right-of-way, permanent or temporary easements, and MnDOT agreement/limiteduse permit either not required or all have been acquired 50% Right-of-way, permanent or temporary easements, and/or MnDOT agreement/limited-use permit required, - plat, legal descriptions, or official map complete 25% Right-of-way, permanent or temporary easements, and/or MnDOT agreement/limited-use permit required, - parcels identified 0% Right-of-way, permanent or temporary easements, and/or MnDOT agreement/limiteduse permit required, -- parcels not all identified Anticipated date or date of acquisition 6.5. Railroad Involvement (15 Percent of Points) No railroad involvement on project or railroad Right-of-Way agreement is executed 100% (include signature page, if applicable) 50% Railroad Right-of-Way Agreement required; negotiations have begun 0% Railroad Right-of-Way Agreement required; negotiations have not begun. Anticipated date or date of executed Agreement

3. Anticipated date or date of completion:

SCORING GUIDANCE (75 Points)

The applicant with the most points on the Risk Assessment (more points equate to less project risk) will receive the full points for the measure. Remaining projects will receive a proportionate share of the full points. For example, if the application being scored had 40 points and the top project had 70 points, this applicant would receive (40/70)*75 points or 43 points.

7. Cost Effectiveness (100 Points)

This criterion will assess the project's cost effectiveness based on the total TAB-eligible project cost (not including noise walls) and total points awarded in the previous 8 criteria. If a project has been awarded other outside, competitive funding (e.g., state bonding, Transportation Economic Development Program, Minnesota Highway Freight Program), project sponsors may reduce the total project cost for the purposes of this scoring measure by the amount of the outside funding award.

- A. **MEASURE**: This measure will calculate the cost effectiveness of the project. Metropolitan Council staff will divide the number of points awarded in the previous criteria by the TAB-eligible project cost (not including noise walls).
 - Cost effectiveness = total number of points awarded in previous criteria/total TAB-eligible project cost (not including noise walls)

RESPONSE (This measure will be calculated after the scores for the other measures are tabulated by the Scoring Committee):

	Total Project Cost (entered in Project Cost Form): (automatically calculated)
	Enter amount of Noise Walls: Enter amount of any outside, competitive funding (attach documentation of award):
•	Points Awarded in Previous Criteria: (entered by Metropolitan Council staff)

SCORING GUIDANCE (100 Points)

The applicant with the most points (i.e., the benefits) per dollar will receive the full points for the measure. Remaining projects will receive a proportionate share of the full points. For example, if the top project received .0005 points per dollar and the application being scored received .00025 points per dollar, this applicant would receive (.00025/.0005)*100 points or 50 points.

The scorer for this measure will also complete a reasonableness check of the total project cost that is used for this measure. The scorer may follow up with the applicant to clarify any questions. Up to 50 percent of points awarded for this measure can be deducted if the scorer does not believe that the cost estimate is reasonable.

TOTAL: 1,100 POINTS

Strategic Capacity (Roadway Expansion)

Prioritizing Criteria and Measures

September 15, 2021

Purpose: To fund regionally significant highway mobility projects, as prioritized in the Principal Arterial Intersection Conversion Study and the Congestion Management Process (CMP), that reduce delay and crashes and improve multimodal travel options.

Definition: A roadway project that adds thru-lane capacity (described as a Regional Mobility project under Strategic Capacity Enhancements in the TPP). Projects must be located on a non-freeway principal arterial or A-minor arterial functionally classified roadway, consistent with the latest TAB approved functional classification map. However, A-minor connectors cannot be expanded with new thru-lane capacity with these federal funds per regional policy.

Examples of Roadway Expansion Projects:

- New roadways
- Two-lane to four-lane expansions
- Other thru-lane expansions (excludes additions of a continuous center turn lane)
- Four-lane to six-lane expansions
- New interchanges with or without associated frontage roads
- Expanded interchanges with either new ramp movements or added thru lanes
- New bridges, overpasses and underpasses

Scoring:

Criter	Points	% of Total Points	
1.	Role in the Regional Transportation System and Economy	210	19%
	Measure A - Congestion within Project Area, Level of Adjacent Congestion, or Principal Arterial Intersection Conversion Study Priorities	80	
	Measure B - Connection to Total Jobs, Manufacturing/Distribution Jobs, and Students	50	
	Measure C - Regional Truck Corridor Study Tiers	80	
2.	Usage	175	16%
	Measure A - Current daily person throughput	110	
	Measure B - Forecast 2040 average daily traffic volume	65	
3.	Equity and Affordable Housing Performance	100	9%
	Measure A - Benefits and outreach to disadvantaged populations Engagement	<u>3</u> 50	
	Measure B - Equity population benefits and impacts	<u>40</u>	
	Measure C - Housing Performance Score/ aAffordable housing connectionaccess	<u>3</u> 50	
4.	Infrastructure Age	40	4%
	Measure A - Date of construction	40	

Criter	Points	% of Total Points	
5.	Congestion Reduction/Air Quality	150	14%
	Measure A - Vehicle delay reduced	100	
	Measure B - Kg of emissions reduced	50	
6.	Safety	150	14%
	Measure A - Crashes reduced	120	
	Measure B - Pedestrian Crash Reduction (Proactive)	30	
7.	Multimodal Elements and Existing Connections	100	9%
	Measure A - Transit, bicycle, or pedestrian project elements and connections	100	
8.	Risk Assessment	75	7%
	Measure A – Risk Assessment Form	75	
9.	Cost Effectiveness	100	9%
	Measure A – Cost effectiveness (total points awarded/total project cost)	100	
Total		1,100	

1. Role in the Regional Transportation System and Economy (210 Points)

Tying regional policy (Thrive MSP2040) to the Regional Solicitation, this criterion measures the project's ability to serve a transportation purpose within the regional transportation system and economy based on congestion in the project area, congestion levels along the regional transportation system near the project, how it aligns with the Principal Arterial Intersection Conversion Study, how it connects to employment, manufacturing/distribution-related employment, and students, and how it aligns with the Regional Truck Corridor Study.

A. **MEASURE**: Identify the level of congestion within the project area. This measure uses speed data as was used as part of the Congestion Management Process (CMP) Plan. It is anticipated that the CMP Plan will be further incorporated into the Regional Solicitation as part of the 2022 Regional Solicitation funding cycle. Also, identify the level of congestion on a parallel route and how the project area is prioritized in the Principal Arterial Intersection Conversion Study. Respond to each of the three sub-sections below. Projects will get the highest score of the three sub-sections.

Congestion within Project Area:

The measure will analyze the level of congestion within the project area. Council staff will provide travel speed data on the "Level of Congestion" map. The analysis will compare the peak hour travel speed within the project area to free-flow conditions.

RESPONSE:

•	Free-Flow Travel Speed:
•	Peak Hour Travel Speed:
•	Percentage Decrease in Travel Speed in Peak Hour compared to Free-Flow (calculation)

Upload the "Level of Congestion" map used for this measure.

Congestion on adjacent Parallel Routes:

The measure will analyze the level of congestion on an adjacent parallel A-minor arterial or principal arterial to determine the importance of the roadway in managing congestion on the Regional Highway System. Council staff will provide travel speed data on an applicant-selected adjacent parallel route that is adjacent to the proposed project on the "Level of Congestion" map. The analysis will compare the peak hour travel speed on an adjacent parallel route to free-flow conditions on this same route to understand congestion levels in the area of the project, which correlates to the role that the project plays in the regional transportation system and economy. The applicant must identify the adjacent parallel corridor as part of the response. The end points of this adjacent parallel corridor must align as closely as possible to the project end points.

RESPONSE:

 Adjacent Parallel Corridor: Adjacent Parallel Corridor Start and End Points: Free-Flow Travel Speed): Peak Hour Travel Speed: Percentage Decrease in Travel Speed in Peak Hour Compared to Free-Flow (calculation):
Upload the "Level of Congestion" map used for this measure.
Principal Arterial Intersection Conversion Study: The measure relies on the results of the Principal Arterial Intersection Conversion Study, which prioritized non-freeway principal arterial intersections. In addition to interchange projects, othe lane expansion projects that make improvements to a low-, medium-, or high-priority intersection can also earn points in this measure.
Use the final study report for this measure: <u>metrocouncil.org/PAICS</u>
RESPONSE (Select one for your project, based on the Principal Arterial Intersection Conversion Study):
 Proposed interchange or at-grade project that reduces delay at a High Priority Intersection: □ (80 Points)
 Proposed at-grade project that reduces delay at a Medium Priority Intersection: □ (60 Points)
 Proposed at-grade project that reduces delay at a Low Priority Intersection:

SCORING GUIDANCE (80 Points)

Points)

Due to the three scoring methods, more than one project can score the maximum points. In order to be awarded points for this measure the proposed project itself must show some delay reduction in

Not listed as a priority in the study: \Box (0 Points)

• Proposed interchange project that reduces delay at a Low Priority Intersection: □ (0 Points)

measure 5A. If the project does not reduce delay, then it will score 0 points for this measure.

Congestion within Project Area: The applicant with the most congestion within the project area (measured by the largest percentage decrease in peak hour travel speeds relative to free-flow conditions) will receive the full points. Remaining projects will receive a proportionate share of the full points. For example, if the application being scored showed a 5% decrease of travel speeds in the peak hour relative to free flow conditions and the top project had a 10% reduction, this applicant would receive (5/10)*80 points, or 40 points. If the project covers more than one segment of speed data, the applicants can use the one that is most beneficial to their score.

Congestion on adjacent Parallel Routes: The applicant with the most congestion on an adjacent parallel route (measured by the largest percentage decrease in peak hour travel speeds relative to free-flow conditions) will receive the full points. Remaining projects will receive a proportionate share of the full points. For example, if the application being scored showed a 5% decrease of travel speeds in the peak hour on the adjacent parallel route relative to free flow conditions and the top project had a 10% reduction, this applicant would receive (5/10)*80 points, or 40 points. Applicants can use the adjacent parallel route that is most beneficial to their score.

Principal Arterial Intersection Conversion Study: Projects will be scored based on their Principal Arterial Intersection Conversion Study priorities.

The scorer will assess if the applicant would score highest with congestion on the adjacent parallel routes part of the measure or the Principal Arterial Intersection Conversion Study part of the measure and give the applicant the highest of the two scores out of a maximum of 80 points. However, all interchange projects must only use the scoring output from the Principal Arterial Intersection Conversion Study.

Note: Due to the use of multiple sub-sections, multiple applicants may receive the full 80 points.

B. **MEASURE**: Reference the "Regional Economy" map generated at the beginning of the application process. Report the existing employment, manufacturing/distribution-related employment, and post-secondary students enrolled within one mile, as depicted on the "Regional Economy" map.

RESPONSE (Data from the "Regional Economy" map):

- Existing Employment within 1 Mile: (Maximum of 50 points)
- Existing Manufacturing/Distribution-Related Employment within 1 Mile:_____ (Maximum of 50 points)
- Existing Post-Secondary Students within 1 Mile: (Maximum of 30 points)
- Upload the "Regional Economy" map used for this measure.

SCORING GUIDANCE (50 Points)

All Census block groups that are included within or intersect the buffer area around the project will be included.

The applicant with the highest existing total employment will receive the full points. Remaining projects will receive a proportionate share of the full points. For example, if the application being scored had 1,000 workers within one mile and the top project had 1,500 workers, this applicant would receive

(1,000/1,500)*50 points or 33 points.

The applicant with the highest existing manufacturing/distribution-related employment will receive the full points. Remaining projects will receive a proportionate share of the full points equal to the existing manufacturing/distribution-related employment within one mile of the project being scored divided by the project with the highest manufacturing/distribution-related employment within one mile multiplied by the maximum points available for the measure. For example, if the application being scored had 1,000 manufacturing/distribution-related workers within one mile and the top project had 1,500 manufacturing/distribution-related workers, this applicant would receive (1,000/1,500)*50 points or 33 points.

The applicant with the highest number of post-secondary students will receive 30 points. Remaining projects will receive a proportionate share of the 30 points. For example, if the application being scored had 1,000 students within one mile and the top project had 1,500 students, this applicant would receive (1,000/1,500)*30 points or 20 points.

The scorer will assess if the applicant would score highest with the total employment part of the measure, the manufacturing/distribution employment part of the measure, or the education part of the measure and give the applicant the highest of the three scores out of a maximum of 50 points.

Note: Due to the use of multiple sub-measures, two applicants can receive the full 50 points.

C. MEASURE: This <u>criterion</u> mesaure relies on the results on the Truck Highway Corridor Study, which prioritized all principal and minor arterials based on truck volume, truck percentage of total traffic, proximity to freight industry clusters, and proximity to regional freight terminals. The truck corridors were grouped into tiers 1, 2, and 3, in order of priority. Use the 2021 Updated Regional Truck Corridors tiers to respond to this measure: 2021 Updated Regional Truck Corridors. (80 points)

Use the final study report for this measure:

RESPONSE:	(Select	one for	your pr	oject,	based (on the	2021	updated	Regional	Truck	Corridors
Study):											

Along Tier 1: ☐ Miles (to the nearest 0.1 miles) :
Along Tier 2: ☐ Miles (to the nearest 0.1 miles) :
Along Tier 3: ☐ Miles (to the nearest 0.1 miles) :
The project provides a direct and immediate connection (i.e., intersects) with either a Tier 1,
Tier 2, or Tier 3 corridor: □

None of the tiers: □

SCORING GUIDANCE (80 Points)

Applicants will be awarded points as assigned in the above tiers:

- Projects along Tier 1: 80 points
- Projects along Tier 2: 60 points
- Projects along Tier 3: 40 points
- Projects that that provide a direct and immediate connection to a corridor: 10 points.

None of the tiers: 0 points

If no applicant is along Tier 1, the top-scoring application(s) will be adjusted to 80 points, with the others adjusted proportionately.

Note: Due to the use of tiered scoring, multiple applications can receive the full points.

2. Usage (175 Points)

This criterion quantifies the project's potential impact by measuring the current daily person throughput and future vehicular traffic that will be served by the project. These roadway users directly benefit from the project improvements on the A-minor arterial or non-freeway principal arterial.

- A. **MEASURE**: The applicant must identify the location along the project length and provide the current AADT volume from the <u>MnDOT Traffic Mapping Application MnDOT 50</u> series maps (select Twin Cities Metro Area Street Series under Traffic Volume (AADT)) and existing transit routes that travel on the road (reference "Transit Connections" map). <u>Due to the potential timing issues with when a traffic count was taken relative to the COVID-19 pandemic (and resulting drop in traffic volumes), applicants may also use a historic AADT volume from the MnDOT <u>Traffic Mapping Application (instructions under the Help Document)</u>. Ridership data will be provided by the Metropolitan Council staff, if public transit is currently provided on the project length. Metropolitan Council staff will calculate the current daily person throughput at one location along the A-minor arterial or non-freeway principal arterial project length using the current average annual daily traffic (AADT) volume and average annual ridership.</u>
 - Current Daily Person Throughput = (current average annual daily traffic volume x 1.30 vehicle occupancy) + average annual daily transit ridership (2019)
 - For new roadways, identify the estimated existing daily traffic volume based on traffic modeling.

RESPONSE:

)	Location:
•	Current AADT volume:
•	Existing Transit Routes on the Project:
	Transit routes that will likely be diverted to the new proposed roadway (if applicable):
	Upload "Transit Connections" map.

SCORING GUIDANCE (110 Points)

The applicant with highest current daily person throughput will receive the full points for the measure. Remaining projects will receive a proportionate share of the full points. For example, if the application being scored had a daily person throughput of 1,000 people and the top project had a daily person throughput of 1,500 people, this applicant would receive (1,000/1,500)*110 points or 73 points.

B. **MEASURE**: Provide the forecast (2040) average daily traffic volume at the same location along the A-minor arterial or non-freeway principal arterial project length, as identified in the previous measure. The applicant may choose to use a county or city travel demand model based on the

Metropolitan Council model to identify the forecast (2040) average daily traffic volume or have Metropolitan Council staff determine the forecast volume using the Metropolitan Council model and project location. Respond as appropriate to the use of one type of forecast model. (65 Points)

For new roadways, identify the modeled forecast daily traffic volume

RESPONSE:

- Use Metropolitan Council model to determine forecast (2040) ADT volume□
- If checked, METC Staff will provide Forecast (2040) ADT volume _______

OR

RESPONSE:

- Identify the approved county or city travel demand model to determine forecast (2040) ADT volume:
- Forecast (2040) ADT volume: _____

SCORING GUIDANCE (65 Points)

The applicant with the highest forecast (2040) ADT volume will receive the full points for the measure. Remaining projects will receive a proportionate share of the full points. For example, if the application being scored had a daily forecast of 28,000 vehicles and the top project had a daily forecast of 32,000 vehicles, this applicant would receive (28,000/32,000)*65 points or 57 points.

3. Equity and Affordable Housing Performance (100 Points)

This criterion addresses the <u>Council's role in advancing equity Council's role in advancing equity</u> by examining how a project directly <u>provides</u> benefits to, or impacts (<u>positivelypositive</u> and <u>negatively</u>) <u>Black, Indigenous, and People of Color (BIPOC) populations, negative</u>) low-income populations, people <u>of color, people</u> with disabilities, youth, <u>and</u> older adults, <u>and residents of affordable housing</u>. The criterion evaluates whether the applicant engaged these populations to identify transportation needs and potential solutions and how the project will address these identified needs. The criterion also evaluates a community's overall efforts to implement affordable housing and how the project improves multimodal access to affordable housing-residents.

- A. MEASURE: Socio-Economic Equity
- A. <u>Sub-measure</u>: Equity Population Engagement (0 to <u>3020</u> points). This measure is a qualitative scoring measure.

*A successful project is one that is the result of active engagement of Black, Indigenous, and People of Color populations, low-income populations, people of color, persons with disabilities, youth, and older adults, and residents in affordable housing. Engagement should occur prior to and during projecta project's development, with the intent to provide direct benefits to, or solve, an expressed transportation issue, while also limiting and mitigating any negative impacts.

i. _-Describe and map the location of any <u>Black, Indigenous, and People of Color populations,</u> low-income populations, people of color, disabled populations, youth, or older adults within a

- ½ mile of the proposed project. -Describe how these <u>populations relate to regional context</u>. Location of affordable housing will be addressed in Measure C.
- <u>ii.</u> Describe how Black, Indigenous, and People of Color populations, low-income populations, persons with disabilities, youth, older adults, and residents in affordable housing specific populations were engaged, whether through community planning efforts, project needs identification, or during the project development process.
- iii. Describe the progression of engagement activities in this project. A full response should answer these questions:
 - 1. What Describe what engagement methods and tools were used?
 - 2. How did you engage and how the input from these groups is reflected in the project's purpose and need and design. Elements of quality engagement include: outreach and engagement to specific communities and populations that are likely to be directly impacted by the project?
 - 3. What; techniques did you use to reach out to populations traditionally not involved in community engagement related to transportation projects?
 - 4. How were the project's purpose; feedback from these populations identifying potential positive and need identified?
 - <u>5. How was negative elements of the community engaged as the proposed project was developed and designed?</u>
 - 6. How did you provide multiple opportunities for of Black, Indigenous, and People of Color populations, low-income populations, persons with disabilities, youth, older adults, and residents in affordable housing to engage at different points of project development?
 - 7. How didthrough engagement influence the project plans or, study recommendations?

 How did you share back findings with community and re-engage to assess responsiveness of these changes?
 - 1.8. , or plans that provide feedback from populations that may be impacted by the proposed project. If applicable relevant, describe how will NEPA or Title VI regulations will guide engagement activities?

(Limit 2,8001,400 characters; approximately 400200 words):	

SCORING GUIDANCE (0 to 30 Points)

Each application will be qualitatively scored based on the available points and will receive the number of points awarded.

B. <u>MEASURESub-measure</u>: Equity Population Benefits and Impacts (0 to <u>40</u>30 points). This measure): A successful project is a qualitative scoring measure.

<u>Successful projects are one that has been</u> designed to provide direct benefits to <u>Black</u>, <u>Indigenous</u>, <u>and People of Color populations</u>, low-income populations, <u>people of color</u>, persons with disabilities, youth, <u>and</u> older adults. -All projects must mitigate potential negative benefits as required under federal law.- Projects that are designed to provide benefits go beyond the mitigation requirement to proactively provide transportation benefits and solve transportation

issues experienced by Equity populations. <u>Benefits to residents of affordable housing are</u> addressed in Measure C.

(0 to 30 points) Describe the project's benefits to <u>Black, Indigenous, and People of Color populations, low-income populations, people of color, children, people with disabilities, youth, and older adults. Benefits could relate to:</u>

- pedestrian and bicycle safety improvements;
- -public health benefits;
- -direct access improvements for residents or improved access to destinations such as
 jobs, school, health care, or other; or other; travel time improvements; gap closures; new
 transportation services or modal options, leveraging of other beneficial projects and
 investments; and/or community connection and cohesion improvements. Note that this is
 not an exhaustive list.

(Limit 2,800 characters; approximately 400 words):

- travel time improvements;
- gap closures;
- new transportation services or modal options;
- leveraging of other beneficial projects and investments;
- and/or community connection and cohesion improvements.

This is not an exhaustive list. A full response will support the benefits claimed, identify benefits specific (-10 to Equity populations residing or engaged in activities near the project area, identify benefits addressing a transportation issue affecting Equity populations specifically identified through engagement, and substantiate benefits with data.

Acknowledge and describe <u>0 points</u>) <u>Describe</u> any negative <u>project</u> impacts to <u>Black</u>, <u>Indigenous</u>, and <u>People of Color populations</u>, low-income populations, <u>people of color</u>, children, people with disabilities, <u>youth</u>, and older adults. <u>Describe</u> <u>-created by the project</u>, <u>along with</u> measures <u>that will be taken</u> to mitigate <u>thesethem</u>. <u>Negative</u> impacts. <u>Unidentified or unmitigated negative impacts may</u> <u>that are not adequately mitigated can</u> result in a reduction in points.

-(Limit 2,800 characters; approximately 400 words):	

Below is a list of potential negative impacts. This Note that this is not an exhaustive list.

- Increased difficulty in street crossing caused by increased roadway width, increased traffic speed, wider turning radii, or other elements that negatively impact pedestrian access.
- Increased noise.
- Decreased pedestrian access through sidewalk removal / narrowing, placement of barriers along the walking path, increase in auto-oriented curb cuts, etc.

- Project elements that are detrimental to location-based air quality by increasing stop/start
 activity at intersections, creating vehicle idling areas, directing an increased number of
 vehicles to a particular point, etc.
- Increased speed and/or "cut-through" traffic.
- Removed or diminished safe bicycle access.
- Inclusion of some other barrier to access to jobs and other destinations.

(Limit 2,800 characters; approximately 400 words):	

SCORING GUIDANCE (0 to 40 Points)

Each application will be qualitatively scored based on the available points and will receive the number of points awarded.

- B. <u>MEASURE</u>: Affordable Housing Access (0 to 30 points). Displacement of residents and businesses.
- C. Mitigation of temporary construction/implementation impacts such as dust; noise; reduced access for travelers and to businesses; disruption of utilities; and eliminated street crossings.
- D. Other
- C. Sub-measure: Bonus Points (0 to This measure is a qualitative scoring measure.

Describe any affordable housing developments—existing, under construction, or planned—within ½ mile of the proposed project. The applicant should note the number of existing subsidized units, which will be provided on the Socio-Economic Conditions map. Applicants can also describe other types of affordable housing (e.g., naturally-occurring affordable housing, manufactured housing) and under construction or planned affordable housing that is within a half mile of the project. If applicable, the applicant can provide self-generated PDF maps to support these additions. Applicants are encouraged to provide a self-generated PDF map describing how a project connects affordable housing residents to destinations (e.g., childcare, grocery stores, schools, places of worship).

Describe the project's benefits to current and future affordable housing residents within ½ mile of the project. Benefits must relate to affordable housing residents. Examples may include:

- specific direct access improvements for residents
- improved access to destinations such as jobs, school, health care or other;
- new transportation services or modal options;
- and/or community connection and cohesion improvements.

This is not an exhaustive list. Since residents of affordable housing are more likely not to own a private vehicle, higher points will be provided to roadway projects that include other multimodal access improvements. A full response will support the benefits claimed, identify benefits specific to residents of affordable housing, identify benefits addressing a transportation issue affecting

	residents of affordable housing specifically identified through engagement, and substantiate benefits with data.
	(Limit 2,800 characters; approximately 400 words):
	SCORING GUIDANCE (0 to 30 Points)
	The project that best provides meaningful improvements to access to affordable housing units will receive the full 30 points. Multiple projects may receive the highest possible score of 30 points based on this assessment. Remaining projects will receive a share of the full points at the scorer's discretion.
<u>⊒.</u> [D. BONUS POINTS (0 TO 25 POINTS ABOVE THE TOTAL CRITERION POINTS): points) Those projects that score at least 80% of the maximum total points available through Measures A, B, sub-measures 1 and C2 will be awarded bonus points based on the geographic location of the project. These points will be assigned as follows, based on the highest-scoring geography the project contacts:
	 25 points to projects within an Area of Concentrated Poverty 1520 points to projects within census tracts with the percent of population in poverty or population of color above the regional average percent 10 points for all other areas
	Upload the "Socio-Economic Conditions" map used for this measure.
	RESPONSE (Select one, based on the "Socio-Economic Conditions" map):
	 Project is located in an Area of Concentrated Poverty: □ Project's census tracts are above the regional average for population in poverty or population of color: □

SCORING GUIDANCE (0 to 2550 Points)

or populations of color: □

Each application will be qualitatively scored based on the available points for each measure and will receive the number of points awarded. If the applicant receives at least 80% of the available points in Measures A, B, and C (, i.e.g., 80, 40 points for the Roadway applications), the project will receive Bonus points as described under sub-measure 3. If an applicant qualifies for Bonus points it maywill result in an a Socio-Economic Equity and Affordable Housing score of more than the total points available.

Project located in a census tract that is below the regional average for population in poverty

F. **MEASURE**: Projects will be scored based on two housing measures: 1. the 2019 Housing Performance Score for the city or township in which the project is located (40 points) and 2. the project's connection to affordable housing (10 points) as described below.

Part 1 (40 points): Housing Performance Score

A city or township's housing performance score is calculated annually by the Metropolitan Council using data from four categories: new affordable or mixed-income housing completed in the last ten years; preservation projects completed in the last seven years and/or substantial rehabilitation projects completed in the last three years; housing program participation and production, and housing policies and ordinances; and characteristics of the existing housing stock. Data for the housing performance scores are updated each year by the Council, and the city or township is provided with an opportunity to review and revise the information.

Council staff will use the most current housing score for each city or township. If the project is located in more than one jurisdiction, the points will be awarded based on a weighted average using length or population of the project in each jurisdiction. For stand-alone intersection, bridge, underpass, and interchange projects, a one-mile radius-buffer will be drawn around the project. If the radius-buffer enters more than one jurisdiction, the points will be awarded based on the proportionate population of the Census blocks in each jurisdiction that are all or partially located in the area within the one-mile radius-buffer. If a project is located in a city or township with no allocation of affordable housing need (either there is no forecasted household growth or the area does not have land to support sewered development), the project will not be disadvantaged by this measure and the project's total score will be adjusted during scoring to remove this scoring measure.

RESPONSE: (NOTE: The below bullets vary slightly by funding category)

	-City/Township:
	Oky/Township.
•	- Total project cost:
•	 Length of Segment (For stand-alone projects, enter population from Regional Economy
	map) within each City/Township:
•	Percent of total funds to be spent within City/Township:

Part 2 (10 points): Affordable Housing Access

This measure is a qualitative scoring measure. Describe and map any affordable housing developments—planned, under construction or existing, within ½ mile of the proposed project. The applicant should note the development stage, number of units, number of bedrooms per unit, and level of affordability using 2019 affordability limits. Also note whether the affordability is guaranteed through funding restrictions (i.e. LIHTC, 4d) or is unsubsidized, if housing choice vouchers are/will be accepted, and if there is a fair housing marketing plan required or in place.

Describe how the proposed project will improve or impact access for residents of the affordable housing locations within ½ mile of the project. This should include a description of improved access by all modes, automobiles, transit, bicycle and pedestrian access. Since residents of affordable housing are more likely not to own a private vehicle, higher points will be provided to roadway projects that include other multimodal access improvements.

RESPONSE:

(Limit 2,100 characters; approximately 300 words):

4	Infrastructure	Age	(40	Points)
4.	IIIII asii ucture	Age	(40	Pullis,	,

This criterion will assess the age of the roadway facility being improved. Roadway improvement investments should focus on the higher needs of an aging facility, whereas improvements to a recently reconstructed roadway does not display as efficient use of funds.

A. **MEASURE**: Identify the year of the roadway's original construction or most recent reconstruction. If the reconstruction date is used for the roadway, a full reconstruction must have been completed during the indicated year. Routine maintenance, such as an overlay or sealcoating project does not constitute a reconstruction and should not be used to determine the infrastructure age.

If construction was completed over several years, enter the segment lengths for each year. The average age will be calculated.

RESPONSE:

•	Year of original roadway constr	uction or most recent reconstruction:	
•	Segment length:		
•	Average Age:	(online calculation)	

SCORING GUIDANCE (40 Points)

The applicant with the oldest roadway will receive full points. Remaining projects will receive a proportionate share of the full points. For example, if the application being scored was constructed 41 years ago and the oldest project was constructed 48 years ago, this applicant would receive (41/48)*40 points or 34 points.

This measure is not applicable to new roadway projects, so the project's total score for new roadways will be adjusted as a result.

If this is the case, then the total points possible in the application will be 960 instead of 1,000. The total points awarded through the rest of the application (900 as a hypothetical example) will be divided by 960, then multiplied by 1,000. Therefore, a project scoring 900 out of 960, will equate to 938 points on a 1,000-point scale.

Note: Because of the reporting of year of construction, it is possible for multiple projects to receive the full allotment of 40 points.

5. Congestion Reduction/Air Quality (150 Points)

This criterion measures the project's ability to reduce intersection delay and emissions during peak hour conditions. In addition, it will address its ability to improve congested intersections operating at unacceptable levels of service during peak hour conditions.

A. **MEASURE**: Conduct a capacity analysis at one or more of the intersections (or rail crossings) being improved by the roadway project using existing turning movement counts (collected within the last three years) in the weekday a.m. or p.m. peak hour and Synchro or HCM software. The analysis must include build and no build conditions (with and without the project improvements). The applicant must show the current total peak hour delay at one or more intersections (or rail

crossings) and the reduction in total peak hour intersection delay at these intersections (or rail crossings) in seconds, due to the project. If more than one intersection is examined, then the delay reduced by each intersection (or rail crossing) can be can added together to determine the total delay reduced by the project.

- For new roadways, identify the key intersection(s) on any parallel roadway(s) that will
 experience reduced delay as a result of traffic diverting to the new roadway. If more than
 one intersection is examined, then the delay reduced by each intersection can be can added
 together.
- For roadway projects that include a railroad crossing, the applicant should conduct fieldwork during either the weekday a.m. or p.m. peak hour to determine the total peak hour delay reduced by the project. Applicants can also add together intersection delay reduced and railroad delay reduced, if they both will be improved by the project.

The applicant should include the appropriate Synchro or HCM full reports (including the Timing Page Report) that support the improvement in total peak hour delay and should conduct the analysis using the following:

- Under the network settings, all defaults should be used for lanes, saturation flow rates, volumes, and simulation
- Use Synchro's automatic optimization to determine cycle, offset and splits (for traffic signals). Use the setting when assessing delay both with and without the project. This methodology will ensure that all applicants start with their signal systems optimized when determining existing delay.
- Project improvements assumed in the build condition should be reflected in the total project cost, such as additional through or turn lanes and protective left-turn phasing
- Roadway lengths for intersection approaches must be the same length for before and after scenarios
- An average weekday should be used for the existing conditions instead of a weekend, peak
 holiday, or special event time period that is not representative of the corridor for most of the
 year
- For most projects, the volumes with and without the project should be the same; however, some project types such as new roadways, new ramps, or new interchanges may have different volumes.

Total Peak Hour Delay Reduced (Seconds) = Total Peak Hour Delay Per Vehicle x Vehicles Per Hour

RESPONSE:

•	Total Peak Hour Delay/Vehicle without the Project (Seconds/Vehicle):
•	Total Peak Hour Delay/Vehicle with the Project (Seconds/Vehicle):
•	Total Peak Hour Delay/Vehicle Reduced by the Project (Seconds/Vehicle):
	(automatically calculated)
•	Volume without the Project (Vehicles Per Hour):
•	Volume with the Project (Vehicles Per Hour):
•	Total Peak Hour Delay Reduced by the Project (Seconds): (automatically
	calculated)

EXPLANATION of methodology used to calculate railroad crossing delay, if applicable, or date of last signal retiming for signalized corridors (Limit 1,400 characters; approximately 200 words):

Upload Synchro or HCM Report

SCORING GUIDANCE (100 Points)

The applicant with the most peak hour vehicle delay reduced by the project improvement will receive the full points for the measure. Remaining projects will receive a proportionate share of the points. For example, if the application being scored reduced delay by 5,000 seconds and the top project reduced delay by 25,000 seconds, this applicant would receive (5,000/25,000)*100 points, or 20 points.

B. **MEASURE**: Using the Synchro or HCM analysis completed in the previous measure, identify the total peak hour emissions reduction in kilograms (CO, NOX, VOC) due to the project. The applicant should include the appropriate Synchro or HCM reports (including the Timing Page Report) that support the improvement in total peak hour emissions. If more than one intersection is examined, then the emissions reduced by each intersection can be can added together to determine the total emissions reduced by the project.

Roadway projects that do not include new roadway segments or railroad gradeseparation elements:

 Total Peak Hour Emissions Reduced (Kilograms) = Total Peak Hour Emissions without the project – Total Peak Hour Emissions with the Project

RESPONSE (Calculation):

•	Total (CO, NOX, and VOC) Peak Hour Emissions without the Project
	(Kilograms):
•	Total (CO, NOX, and VOC) Peak Hour Emissions with the Project (Kilograms):
•	Total (CO, NOX, and VOC) Peak Hour Emissions Reduced by the Project
	(Kilograms):

Roadway projects that are constructing new roadway segments, but do not include railroad grade-separation elements:

For new roadways, identify the key intersection(s) on any parallel roadway(s) that will experience reduced emissions as a result of traffic diverting to the new roadway (using Synchro). If more than one intersection is examined, then the emissions reduced by each intersection can be can added together.

However, new roadways will also generate new emissions compared to existing conditions as traffic diverts from the parallel roadways. The applicant needs to estimate four variables to determine the new emissions generated once the project is completed on any major intersections. Those variables include: speed, vehicle mile traveled, delay, and total vehicle stops. The applicant needs to detail any assumptions used for conditions after the project is built. The variables will be used in the exact same equation used Synchro required of the other project types.

The equation below should only be used to estimate the new emissions generated by new roadways.

Enter data for Parallel Roadways and New Roadways.

Parallel Roadways

• Total Peak Hour Emissions Reduced (Kilograms) = Total Peak Hour Emissions without the project – Total Peak Hour Emissions with the Project

RESPONSE:

 Total (CO, NOX, and VOC) Peak Hour Emissions without the Project (Kilograms): (Applicant inputs number) Total (CO, NOX, and VOC) Peak Hour Emissions with the Project (Kilograms): (Applicant inputs number) Total (CO, NOX, and VOC) Peak Hour Emissions Reduced by the Project (Kilograms): (Online Calculation)
New Roadway Portion Enter data for New Roadway.
 Cruise speed in miles per hour with the project:
EXPLANATION of methodology and assumptions used: (Limit 1,400 characters; approximately 200 words)
Speed = cruise speed in miles per hour Total Travel = vehicle miles traveled Total Delay = total delay in hours Stops = total stops in vehicles per hour K4 = 0.075283-0.0015892 * Speed + 0.000015066 * Speed2 K2 = 0.7329 K5 = 0.0000061411 * Speed2
F2 = Fuel consumption in gallons
CO = F2 * 0.0699 kg/gallon NOX = F2 * 0.0136 kg/gallon VOC = F2 * 0.0162 kg/gallon
Total = Total Peak Hour Emissions reduced on Parallel Roadways – (CO + NOx + VOC)
Total (CO, NOX, and VOC) Peak Hour Emissions Reduced by the Project (Kilograms): (calculated online)

Roadway projects that include railroad grade-separation elements:

For roadway projects that include a railroad crossing, the applicant needs to input four variables before and after the project to determine the change in emissions. Those variables include: speed, vehicle mile traveled, delay, and total vehicle stops. The applicant needs to conduct fieldwork during either the a.m. or p.m. peak hour to determine the existing conditions and then detail any assumptions used for conditions after the project is built. The variables will be used in the exact same equation used within the software program (i.e., Synchro) required of the other project types. Therefore, the approach to calculate the kilograms emissions reduced for railroad grade-separation projects will be comparable to intersection improvement projects.

RI	F۶	3P	വ	N	S	F	•
	_	•			J	_	

•	Cruise speed in miles per hour without the project:
	Speed = cruise speed in miles per hour Total Travel = vehicle miles traveled Total Delay = total delay in hours Stops = total stops in vehicles per hour K1 = 0.075283-0.0015892 * Speed + 0.000015066 * Speed2 K2 = 0.7329 K3 = 0.0000061411 * Speed2
	F1 (or F2 – without the project) = Fuel consumption in gallons
	F1 = Total Travel * k1 + Total Delay * k2 + Stops * k3 F2 = Total Travel * k1 + Total Delay * k2 + Stops * k3
	F3 = F1 – F2
	CO = F3 * 0.0699 kg/gallon NOX = F3 * 0.0136 kg/gallon VOC = F3 * 0.0162 kg/gallon
Εq	uation Automatically Provides Emissions Reduced:
•	Total (CO, NOX, and VOC) Peak Hour Emissions Reduced by the Project (Kilograms):

____ (Online Calculation)

EXPLANATION of methodology and assumptions used (Limit 1,400 characters; approximately 200 words):

SCORING GUIDANCE (50 Points)

The applicant with the most kilograms reduced by the project improvement will receive the full points for the measure. Remaining projects will receive a proportionate share of the full. For example, if the application being scored reduced emissions by 3 kilograms and the top project reduced emissions by 5 kilograms, this applicant would receive (3/5)*50 points or 30 points.

6. Safety (150 Points)

This criterion addresses the project's ability to correct deficiencies and improve the overall safety of an existing or future roadway facility. It will assess the project's monetized safety benefits.

A. **MEASURE**: Respond as appropriate to one of the two project types below.

Roadway projects that do not include railroad grade-separation elements:

Calculate the reduction in the total number of crashes due to improvements on the A-minor arterial or non-freeway principal arterial made by the project. The applicant must base the estimate of crash reduction on the methodology consistent with the latest Highway Safety Improvement Program (HSIP) application (www.dot.state.mn.us/stateaid/trafficsafety.html). Applicants should focus on the crash analysis for reactive projects.

Crash data must be obtained for the project length using the MnDOT TIS system average for calendar years 2016-2018 through 20182020. Crash data should include all crash types and severities, including pedestrian and bicycle crashes.

Only crashes contained within the Minnesota Department of Public Safety's database can be used. If the agency submitting the application has access to MnCMAT, crash data from that system can be used as part of the submittal. MnCMAT data will be reviewed by MnDOT to ensure accuracy. Crash data can also be obtained from MnDOT if an agency does not have access to MnCMAT. MnDOT Metro District Traffic Office will provide a crash listing, upon request. Applicants should request crash data from MnDOT as early as possible. The applicant must then attach a listing of the crashes reduced and the HSIP Benefit/Cost (B/C) worksheet (www.dot.state.mn.us/stateaid/trafficsafety.html) that identifies the resulting benefit associated with the project. As part of the response, please detail and attach the crash modification factor(s) used from FHWA's Crash Modification Factors Clearinghouse:

http://www.cmfclearinghouse.org/. As part of the Regional Solicitation Before & After Study, Phase 2 (2021), a list of commonly used crash modification factors was created. Applicants

have the option to use these crash modification factors (posted on the Metropolitan Council's Regional Solicitation website, under Application Resources) or find a more appropriate one on FHWA's Clearinghouse.

This measure requests the monetized safety benefit of the project. The cost of the project is scored in the Cost Effectiveness criterion.

New Roadways:

1. For new roadways, identify the parallel roadway(s) from which traffic will be diverted to the new roadway.

- 2. Using the crash data for 20162018-2018 calculate the existing crash rate for the parallel roadway(s) identified in Step 1.
- 3. Identify the daily traffic volume that will be relocated from the parallel roadway(s) to the new roadway.
- 4. Calculate the number of crashes on the parallel roadway(s) using the existing crash rate from Step 2 and the relocated traffic volume to determine the change in number of crashes due to the relocated traffic volume. For instance, if 5,000 vehicles are expected to relocate from the existing parallel roadway to the new roadway, calculate the number of crashes related to the 5,000 vehicles.
- 5. Identify the average crash rate for the new roadway using MnDOT's average crash rates by roadway type. Using the average crash rate for the new roadway, calculate the number of crashes related to the relocated traffic (i.e., the 5,000 vehicles).
- 6. Calculate the crash reduction factor using the existing number of crashes on the existing parallel roadway (Step 4) compared to the estimated crashes calculated for the new roadway (Step 5), due to the relocated traffic volume (i.e., the 5,000 vehicles).
- 7. The calculated crash reduction factor should be used in the HSIP B/C worksheet.
- 8. Upload additional documentation materials into the "Other Attachments" Form in the online application.

RESPONSE:

	Crash Modification Factor Used (Limit 700 characters; approximately 100 words):
Jpl	oad Crash Modification Factors and B/C Worksheet.
Sin con	adway projects that include railroad grade-separation elements: ce the number of observed crashes at an existing at-grade railroad crossing is minor inpared to an intersection, this measure will assess crash risk exposure that exists in order to inpare projects. As a proactive safety measure, railroad grade-separation projects eliminate crash risk exposure.
	Crash Risk Exposure Eliminated = current average annual daily traffic volume x average number of daily trains at the at-grade crossing
RE	SPONSE (Calculation):
	Current AADT volume: Average daily trains: Crash Risk Exposure eliminated: (automatically calculated)

SCORING GUIDANCE (1250 Points)

This measure will be considered separately for projects that do and do not include a railroad grade-separation project. As a result, two projects (one project without a railroad grade-separation project and one with a railroad grade-separation project) may receive the full points.

For projects that do not include a grade-separation project, the applicant with the highest dollar value of benefits will receive the full points for the measure. Remaining projects will receive a proportionate share of the full points. For example, if the application being scored had safety benefits of \$11,000,000 and the top project had safety benefits of \$16,000,000, this applicant would receive (11,000,000/16,000,000)*1520 points or 82.5103 points.

For railroad grade-separation projects, the applicant with the highest crash risk exposure eliminated due to the project will receive the full points for the measure. Remaining projects will receive a proportionate share of the full points. For example, if the application being scored reduced 11,000 exposures and the top project reduced 16,000 exposures this applicant would receive (11,000 /16,000)*1520 points or 82.5103 points.

B. **MEASURE**: Pedestrian Safety Measure in Roadway Applications

Determine if these measures do not apply to your project.

Does the project match either of the following descriptions?

Project is prima	arily a fre	eeway (or	transitioning	to a fr	eeway) an o	d does not	provide	safe	and
comfortable pe	destrian	facilities	and crossing	S.					

Existing location lacks any pedestrian facilities (e.g., sidewalks, marked crossings, wide
shoulders in rural contexts) and project does not add pedestrian elements (e.g., reconstruction
of a roadway without sidewalks, that doesn't also add pedestrian crossings and sidewalk or
sidepath on one or both sides).

If either of the items above are checked, then **score for entire pedestrian safety measure is zero**. Applicant does not need to respond to the sub-measures and can proceed to the next section.

SUB-MEASURE 1: Project-Based Pedestrian Safety Enhancements and Risk Elements
To receive maximum points in this category, pedestrian safety countermeasures selected for
implementation in projects should be, to the greatest extent feasible, consistent with the
countermeasure recommendations in the Regional Pedestrian Safety Action Plan and state and
national best practices. Links to resources are provided on the Regional Solicitation Resources web
page.

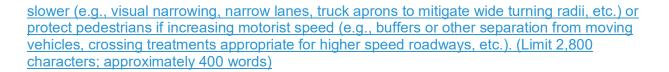
Please answer the following two questions with as much detail as possible based on the known attributes of the proposed design. If any aspect referenced in this section is not yet determined, describe the range of options being considered, to the greatest extent available. If there are project elements that may increase pedestrian risk, describe how these risks are being mitigated.

 Describe how this project will address the safety needs of people crossing the street at signalized intersections, unsignalized intersections, midblock locations, and roundabouts.

<u>Treatments and countermeasures should be well-matched to the roadway's context (e.g., appropriate for the speed, volume, crossing distance, and other location attributes).</u> Refer to the

Regional Solicitation Resources web page for guidance links. (Limit 2,800 characters; approximately 400 words)
Considerations
Considerations Let the distance in between signalized intersections increasing (e.g., removing a signal)?
Is the distance in between signalized intersections increasing (e.g., removing a signal)? ■ No
 Yes. If yes, describe what measures are being used to fill the gap between
protected crossing opportunities for pedestrians (e.g., adding High-Intensity
Activated Crosswalk beacons to help motorists yield and help pedestrians find a
suitable gap for crossing, turning signal into a roundabout to slow motorist speed
etc.). (Limit 1,400 characters; approximately 200 words)
<u> </u>
 Will your design increase the crossing distance or crossing time across any leg of an
intersection? (e.g., by adding turn or through lanes, widening lanes, using a multi-phase
crossing, prohibiting crossing on any leg of an intersection, pedestrian bridge requiring
length detour, etc.). This does not include any increases to crossing distances solely du
to the addition of bike lanes (i.e., no other through or turn lanes being added or
widened).
 No
Yes. If yes:
How many intersections will likely be affected?
 Describe what measures are being used to reduce exposure and delay
for pedestrians (e.g., median crossing islands, curb bulb-outs, etc.) (Limit
1,400 characters; approximately 200 words)
 If grade separated pedestrian crossings are being added and increasing
crossing time, describe any features that are included that will reduce the
detour required of pedestrians and make the separated crossing a more
appealing option (e.g., shallow tunnel that doesn't require much elevation
change instead of pedestrian bridge with numerous switchbacks). (Limit
1,400 characters; approximately 200 words):
o If mid-block crossings are restricted or blocked, explain why this is necessary and how
pedestrian crossing needs and safety are supported in other ways (e.g., nearest
protected or enhanced crossing opportunity). (Limit 1,400 characters; approximately 200
words)
Describe how motorist speed will be managed in the project design, both for through
traffic and turning movements. Describe any project-related factors that may affect speed
directly or indirectly, even if speed is not the intended outcome (e.g., wider lanes and turning
radii to facilitate freight movements, adding turn lanes to alleviate peak hour congestion, etc.).

Note any strategies or treatments being considered that are intended to help motorists drive



 If known, what are the existing and proposed design, operation, and posted speeds? Is this an increase or decrease from existing conditions? (Limit 1,400 characters; approximately 200 words)

SCORING GUIDANCE (10 Points)

Projects that will provide the most improvement to pedestrian safety across the two questions will receive full points. Other projects will receive a share of the full points, based on scorer's discretion, considering the following scoring guidance. Weight the responses to each of these questions equally and consider them cumulatively when scoring. If mid-block crossings are not applicable for the project, and the applicant's explanation adequately shows that pedestrian needs are still being safely met, do not penalize the applicant.

See the FHWA STEP Studio resource, FHWA STEP Guide for Improving Pedestrian Safety at Uncontrolled Crossing Locations, NCHRP Report 926: Guidance to Improving Pedestrian and Bicyclist Safety at Intersections, and related resources referenced in the application prompt for state-of-practice guidance on pedestrian-oriented safety design and treatments.

Assume that pedestrians may need to travel along and across the entire extent of the project, and evaluate how well the pedestrian safety countermeasures described serve those needs. Projects that serve those needs with the greatest safety and least pedestrian delay, detour, or discomfort should score highest. For example, projects that provide safe at-grade crossings or comfortable tunnels with minimal detour and elevation change should score higher than projects that include pedestrian bridges requiring lengthy detours and elevation change. Projects that provide frequent crossing opportunities or crossing opportunities well-aligned with transit or other likely places with pedestrian crossing needs should score higher than projects that have infrequent or non-existent protected crossings.

Consider how safely, easily, and comfortably children, older adults, and people with disabilities will be able to navigate crossing the street. Score projects more highly if the safety countermeasures selected are designed to be comfortably used by people of all ages and abilities.

Consider pedestrian-oriented safety treatments in context with motor vehicle design elements. If there are motor vehicle design elements that raise concerns about pedestrian safety (e.g., increased speed, increased crossing distance) that are not fully mitigated by the pedestrian safety countermeasures described, consider a lower score. For roadway expansion projects, where all projects by definition will be increasing crossing distance, consider how much additional distance is added as well as the types of countermeasures being considered. If the only element causing an increase in crossing distance is the addition of bike lanes or other bike facilities, especially if the project has reduced other elements to help mitigate this impact (e.g., reducing through lane widths), do not penalize the score for the crossing distance attributable to bike lanes.

Regardless of the speed limit, score projects more highly if they include design elements to help motorists drive slowly. For example, narrow lanes, visual narrowing, and elements to help motorists turn slowly, such as tight turning/corner radius or truck aprons, curb extensions, medians/crossing islands, and hardened centerlines.

SUB-MEASURE 2: Existing Location-Based Pedestrian Safety Risk Factors These factors are based on based on trends and patterns observed in pedestrian crash analysis done for the Regional Pedestrian Safety Action Plan. Check off how many of the following factors are present. Applicants receive more points if more risk factors are present. Existing road configuration is either: One-way, 3+ through lanes

- Two-way, 4+ through lanes
 Existing road has a design speed, posted speed limit, or speed study/data showing 85th percentile travel speeds in excess of:
 - o 30 MPH or more
- ☐ Existing road has AADT of greater than 15,000 vehicles per day (List the AADT)

SCORING GUIDANCE (10 Points)

Multiply the score from Sub-Measure 1 by the proportion of risk factors indicated to calculate the number of points earned for Sub-Measure 2. Applications where all three factors are present score additional points equal to 100% of their Sub-Measure 1 score. Applications where two of the three factors are present score additional points equal to 2/3 (or 67%) of their Sub-Measure 1 score. And so on. To earn the maximum possible score on Sub-Measure 2, a project would need to earn maximum points on Sub-Measure 1 and also have all 3 risk factors present.

SUB-MEASURE 3: Existing Location-Based Pedestrian Safety Exposure Factors

These factors are based on based on trends and patterns observed in pedestrian crash analysis done for the Regional Pedestrian Safety Action Plan. Check off how many of the following existing location exposure factors are present. Applicants receive more points if more risk factors are present.

Existing road has transit running on or across it with 1+ transit stops in the project area (If flag-
stop route with no fixed stops, then 1+ locations in the project area where roadside stops are
allowed. Do not count portions of transit routes with no stops, such as non-stop freeway
sections of express or limited-stop routes. If service was temporarily reduced for the pandemic
but is expected to return to 2019 levels, consider 2019 service for this item.)
Existing road has high-frequency transit running on or across it and 1+ high-frequency stops in
the project area (high-frequency defined as service at least every 15 minutes from 6am to 7pm
weekdays and 9am to 6pm Saturdays. If service frequency was temporarily reduced for the
pandemic but is expected to return to 2019 levels, consider 2019 frequency for this item.)
Existing road is within 500' of 1+ shopping, dining, or entertainment destinations (e.g., grocery
store, restaurant)
If yes, please describe (Limit 1,400 characters; approximately 200 words):
Existing road is within 500' of other known pedestrian generators (e.g., school, civic/community
center, senior housing, multifamily housing, regulatorily-designated affordable housing)

If yes, please describe (Limit 1,400 characters; approximately 200 words):	

SCORING GUIDANCE (10 Points)

Multiply the score from Sub-Measure 1 by the proportion of exposure factors indicated to calculate the number of points earned for Sub-Measure 3. Applications where all four factors are present score additional points equal to 100% of their Sub-Measure 1 score. Applications where two of the four factors are present score additional points equal to 2/4 (or 50%) of their Sub-Measure 1 score. And so on. To earn the maximum possible score on Sub-Measure 3 a project would need to earn maximum points on Sub-Measure 1 and also have all 4 exposure factors present.

Discuss how the project will improve safety for pedestrians. Safety countermeasures for pedestrians can include those identified by the FHWA as part of its <u>Safe Transportation for Every Pedestrian program</u> or others in its <u>Proven Safety Countermeasures</u> (e.g., pedestrian refuge islands, raised crosswalks, pedestrian hybrid beacons, leading pedestrian intervals). More information about pedestrian safety best practices is also available in MnDOT's <u>Best Practices for Pedestrian/Bicycle Safety</u>.

SCORING GUIDANCE (30 Points)

The project that will provide the most improvement to pedestrian safety will receive full points. Remaining projects will receive a share of the full points at the scorer's discretion.

7. Multimodal Elements and Existing Connections (100 Points)

This criterion measures how the project improves the travel experience, safety, and security for other modes of transportation and addresses the safe integration of these modes. The Transportation Policy Plan requires that explicit consideration of all users of the transportation system be considered in the planning and scoping phase of roadway projects.

- A. **MEASURE**: Describe how the project positively affects the multimodal system.
- Discuss any bicycle, pedestrian, or transit elements that are included as part of the project and how they improve the travel experience, safety, and security for users of these modes.
 Applicants should make sure that new multimodal elements described in the response are accounted for as part of the cost estimate form earlier in the application. Applicants should note if there is no transit service in the project area and identify supporting studies or plans that address why a mode may not be incorporated in the project (e.g., a bicycle system plan that locates bikeway facilities on a lower-volume parallel route).
- Describe how the proposed multimodal improvements positively affect identified alignments in the Regional Bicycle Transportation Network (RBTN) or along a regional trail, if applicable.
- Describe how the proposed multimodal improvements either provide a new, or improve an
 existing Major River Bicycle Barrier Crossing (MRBBC) as defined in the 2040 Transportation
 Policy Plan (TPP) or how they provide a new or improved crossing of a Regional Bicycle Barrier
 with respect to the tiered Regional Bicycle Barrier Crossing Improvement Areas as defined in
 the TPP and Technical Addendum to the Regional Bicycle Barriers Study (May 2019), if
 applicable.

- Discuss the existing bicycle, pedestrian, and transit connections and how the project enhances these connections.
- Discuss whether the project implements specific locations identified as being deficient in a completed ADA Transition Plan.

RESPONSE (Limit 2,800 characters; approximately 400 words):

SCORING GUIDANCE (100 Points)

The project that most positively affects the multimodal system will receive the full points. Remaining projects will receive a share of the full points at the scorer's discretion. The project score will be based on the quality of the improvements, as opposed to being based solely on the number of modes addressed. Points can be earned for incorporating multimodal project elements, positively affecting identified alignments in the Regional Bicycle Transportation Network (RBTN), regional trail, Major River Bicycle Barrier Crossing, or Regional Bicycle Barrier, for making connections with existing multimodal systems, or helping to implement an ADA Transition Plan. Projects do not need all of these elements to be awarded all of the points. Multimodal elements for rural roadway projects may include wider shoulders that will be used by bicyclists and pedestrians.

8. Risk Assessment (75 Points)

This criterion measures the number of risks associated with successfully building the project. High-risk applications increase the likelihood that projects will withdraw at a later date. If this happens, the region is forced to reallocate the federal funds in a short amount of time or return them to the US Department of Transportation. These risks are outlined in the checklist in the required Risk Assessment.

A. **MEASURE**: Applications involving construction must complete the Risk Assessment. This checklist includes activities completed to-date, as well as an assessment of risks (e.g., right-of-way acquisition, proximity to historic properties, etc.).

RESPONSE (Complete Risk Assessment):

Please check those that apply and fill in anticipated completion dates for all projects, except for nNew/expanded transit service projects will receive full credit for items 2-5 but must fill out item 1. or tTransit vehicle purchases will receive full credit.

1. Public Involvement (20 Percent of Points)

Projects that have been through a public process with residents and other interested public entities are more likely than others to be successful. The project applicant must indicate that events and/or targeted outreach (e.g., surveys and other web-based input) were held to help identify the transportation problem, how the potential solution was selected instead of other options, and the public involvement completed to date on the project. The focus of this section is on the opportunity for public input as opposed to the quality of input. NOTE: A written response is required and failure to respond will result in zero points.

List Dates of most recent meetings and outreach specific to this project:

	Meeting with general public:
	wiccung with general public.
	Meeting with partner agencies:
_	Meeting with partitle agenoics.
_	Targeted online/mail outreach:

	→ Number of respondents:
	100% Multiple types of targeted outreach efforts (such as meetings or online/mail outreach) Meetings specific to this project with the general public and partner agencies have been used to help identify the project need.
	75% Targeted outreach specific to this project with the general public and partner agencies have been used to help identify the project need.
	50% \square At least one meeting specific to this project with the general public has been used to help identify the project need.
	50% At least one meeting online/mail outreach effort specific to this project with the general public key partner agencies has been used to help identify the project need.
	25% No meeting or outreach specific to the project was conducted, but the project was identified through meetings and/or outreach related to a larger planning effort.
	0% No outreach has led to the selection of this project.
selected t method(s	SE (Limit 2,800 characters; approximately 400 words). Describe the type(s) of outreach for this project (i.e., online or in-person meetings, surveys, demonstration projects), the used to announce outreach opportunities, and how many people participated. Include any besite links to outreach opportunities.
2.	Layout (25 Percent of Points)
	Layout should-includes proposed geometrics and existing and proposed right-of-way boundaries. A basic layout should include a base map (north arrow; scale; legend;* city and/or county limits; existing ROW, labeled; existing signals;* and bridge numbers*) and design data (proposed alignments; bike and/or roadway lane widths; shoulder width;* proposed signals;* and proposed ROW). An aerial photograph with a line showing the project's termini does not suffice and will be awarded zero points.
	*If applicable
	100% Layout approved by the applicant and all impacted jurisdictions (i.e., cities/counties/MnDOT that the project goes through or agencies that maintain the roadway(s)). If a MnDOT trunk highway is impacted, approval by MnDOT must have occurred to receive full points A PDF of the layout must be attached along with letters from each jurisdiction to receive points.
	100% A layout does not apply (signal replacement/signal timing, stand-alone streetscaping, minor intersection improvements). Applicants that are not certain whether a layout is required should contact Colleen Brown at MnDOT Metro State Aid – colleen.brown@state.mn.us.
	75% For projects where MnDOT trunk highways are impacted and a MnDOT Staff Approved layout is required. Layout approved by the applicant and all impacted local jurisdictions (i.e., cities/counties), and layout review and approval by MnDOT is pending. A

PDF of the layout must be attached along with letters from each jurisdiction to receive points.					
50% Layout completed but not approved by all jurisdictions. A PDF of the layout must be attached to receive points.					
25% Layout has been started but is not complete. A PDF of the layout must be attached to receive points.					
0% ☐ Layout has not been started					
3. Anticipated date or date of completion:					
4.3. Review of Section 106 Historic Resources (15 Percent of Points)					
100% No known historic properties eligible for or listed in the National Register of Historic Places are located in the project area, and project is not located on an identified historic bridge					
100% There are historical/archeological properties present but determination of "no historic properties affected" is anticipated.					
80% Historic/archeological property impacted; determination of "no adverse effect" anticipated					
40% Historic/archeological property impacted; determination of "adverse effect" anticipated					
0% Unsure if there are any historic/archaeological properties in the project area.					
Project is located on an identified historic bridge:					
5.4. Right-of-Way (25 Percent of Points)					
100% Right-of-way, permanent or temporary easements, and MnDOT agreement/limited-use permit either not required or all have been acquired					
50% Right-of-way, permanent or temporary easements, and/or MnDOT agreement/limited-use permit required, - plat, legal descriptions, or official map complete					
25% Right-of-way, permanent or temporary easements, and/or MnDOT agreement/limited-use permit required, - parcels identified					
0% Right-of-way, permanent or temporary easements, and/or MnDOT agreement/limited-use permit required, parcels not all identified					
Anticipated date or date of acquisition					
6-5. Railroad Involvement (15 Percent of Points)					

-			
Strat	Dallo	(an	2CITV
Juai	CHIC	Cap	acity

	100%		No railroad involvement on project or railroad Right-of-Way agreement is executed (include signature page, if applicable)
	50%		Railroad Right-of-Way Agreement required; negotiations have begun
	0%		Railroad Right-of-Way Agreement required; negotiations have not begun.
	Anticipa	ated (date or date of executed Agreement
SCOR	ING GU	IDAN	ICE (75 Points)
receive points.	the full For exa	l poin ample	he most points on the Risk Assessment (more points equate to less project risk) will ts for the measure. Remaining projects will receive a proportionate share of the full e, if the application being scored had 40 points and the top project had 70 points, this eive (40/70)*75 points or 43 points.
This cr	iterion v	vill as	veness (100 Points) seess the project's cost effectiveness based on the total TAB-eligible project cost walls) and total points awarded in the previous 8 criteria.
A.	Counci project funding Highwa	I staff cost g (e.g ay Fre	This measure will calculate the cost effectiveness of the project. Metropolitan f will divide the number of points awarded in the previous criteria by the TAB-eligible (not including noise walls). If a project has been awarded other outside, competitive ., state bonding, Transportation Economic Development Program, Minnesota eight Program), project sponsors may reduce the total project cost for the purposes ng measure by the amount of the outside funding award.
			ectiveness = total number of points awarded in previous criteria/total TAB-eligible ost (not including noise walls)
			(This measure will be calculated after the scores for the other measures are the Scoring Committee):
	cal	culate	oject Cost (entered in Project Cost Form): (automatically ed) nount of Noise Walls:
			nount of any outside, competitive funding (attach documentation of award): warded in Previous Criteria: (entered by Metropolitan Council staff)

SCORING GUIDANCE (100 Points)

The applicant with the most points (i.e., the benefits) per dollar will receive the full points for the measure. Remaining projects will receive a proportionate share of the full points. For example, if the top project received .0005 points per dollar and the application being scored received .00025 points per dollar, this applicant would receive (.00025/.0005)*100 points or 50 points.

The scorer for this measure will also complete a reasonableness check of the total project cost that is used for this measure. The scorer may follow up with the applicant to clarify any questions. Up to 50 percent of points awarded for this measure can be deducted if the scorer does not believe that the cost estimate is reasonable.

TOTAL: 1,100 POINTS

Prioritizing Criteria and Measures

September 15, 2021

<u>Purpose:</u> To fund roadway preservation projects that improve infrastructure condition, reduce crashes, and enhance multimodal travel options.

Definition: A roadway project that does not add thru-lane capacity, but reconstructs, reclaims, and/or modernizes a corridor with improved safety, multimodal, or mobility elements (e.g., new turn lanes, traffic signal, or roundabout). Routine maintenance including mill and overlay projects are not eligible. Projects must be located on a non-freeway principal arterial or A-minor arterial functionally classified roadway, consistent with the latest TAB approved functional classification map.

Examples of Roadway Reconstruction/Modernization Projects:

- Intersection improvements, including innovative intersection designs
- Alternative intersections such as unsignalized or signalized reduced conflict intersections (one intersection or multiple intersections)
- Interchange reconstructions that do not involve new ramp movements or added thru lanes
- Turn lanes
- Two-lane to three-lane conversions (with a continuous center turn lane)
- Four-lane to three-lane conversions
- Roundabouts
- Addition or replacement of traffic signals
- Shoulder improvements
- Strengthening a non-10-ton roadway
- Raised medians, frontage roads, access modifications, or other access management
- Roadway improvements with the addition of multimodal elements
- Roadway improvements that add safety elements
- New alignments that replace an existing alignment and do not expand the number of lanes

Scoring:

	ia and Measures	Points	% of Total Points
1.	Role in the Regional Transportation System and Economy	105	10%
	Measure A - Connection to Total Jobs and Manufacturing/ Distribution Jobs	65	
	Measure B - Regional Truck Corridor Study Tiers	40	
2.	Usage	175	16%
	Measure A - Current daily person throughput	110	
	Measure B - Forecast 2040 average daily traffic volume	65	
3.	Equity and Affordable Housing-Performance	100	9%
	Measure A - Benefits and outreach to disadvantaged populations Engagement	50 <u>30</u>	
	Measure B - Equity population benefits and impacts	<u>40</u>	
	Measure C - Housing Performance Score/ aAffordable housing	50 30	

Criter	a and Measures	Points	% of Total Points
	<u>connectionaccess</u>		
4.	Infrastructure Age/Condition	175	16%
	Measure A - Date of construction	50	
	Measure B - Geometric, structural, or infrastructure deficiencies	125	
5.	Congestion Reduction/Air Quality	80	7%
	Measure A - Vehicle delay reduced	50	
	Measure B - Kg of emissions reduced	30	
6.	Safety	180	16%
	Measure A - Crashes reduced	150	
	Measure B – Pedestrian Crash Reduction (Proactive)	30	
7.	Multimodal Elements and Existing Connections	110	10%
	Measure A - Transit, bicycle, or pedestrian project elements and connections	110	
8.	Risk Assessment	75	7%
	Measure A – Risk Assessment Form	75	
9.	Cost Effectiveness	100	9%
	Measure A – Cost effectiveness (total points awarded/total project cost)	100	
Total		1,100	

Role in the Regional Transportation System and Economy (170 Points)

Tying regional policy (Thrive MSP2040) to the Regional Solicitation, this criterion measures the project's ability to serve a transportation purpose within the regional transportation system and economy based on how it connects to employment, manufacturing/distribution-related employment, and post-secondary students; and how it aligns with the Regional Truck Corridor Study.

A. **MEASURE**: Reference the "Regional Economy" map generated at the beginning of the application process. Report the existing employment and manufacturing/distribution-related employment, and post-secondary students enrolled within one mile, as depicted on the "Regional Economy" map.

RESPONSE (Data from the "Regional Economy" map):

•	Existing Employment within 1 Mile:(Maximum of 65 p	oints)	
•	Existing Manufacturing/Distribution-Related Employment withi	n 1 Mile:	_ (Maximum of 65
	points)		
•	Existing Post-Secondary Students within 1 Mile:	(Maximum of 4	0 points)

Upload the "Regional Economy" map used for this measure.

SCORING GUIDANCE (65 Points)

All Census block groups that are included within or intersect the buffer area around the project will be

included.

The applicant with the highest existing total employment will receive the full points. Remaining projects will receive a proportionate share of the full points. For example, if the application being scored had 1,000 workers within one mile and the top project had 1,500 workers, this applicant would receive (1,000/1,500)*65 points or 43 points.

The applicant with the highest existing manufacturing/distribution-related employment will receive the full points. Remaining projects will receive a proportionate share of the full points equal to the existing manufacturing/distribution-related employment within one mile of the project being scored divided by the project with the highest manufacturing/distribution-related employment within one mile multiplied by the maximum points available for the measure (30). For example, if the application being scored had 1,000 manufacturing/distribution-related workers within one mile and the top project had 1,500 manufacturing/distribution-related workers, this applicant would receive (1,000/1,500)*65 points or 43 points.

The applicant with the highest number of post-secondary students will receive 40 points. Remaining projects will receive a proportionate share of the 40 points. For example, if the application being scored had 1,000 students within one mile and the top project had 1,500 students, this applicant would receive (1,000/1,500)*40 points or 27 points.

The scorer will assess if the applicant would score highest with the total employment part of the measure, the manufacturing/distribution employment part of the measure, or the education part of the measure and give the applicant the highest of the three scores out of a maximum of 65 points.

Note: Due to the use of multiple sub-measures, two applicants can receive the full 65 points.

B. **MEASURE**: This <u>criterion</u> measure relies on the results on the Regional Truck Corridor Study, which prioritized all principal and minor arterials based on truck volume, truck percentage of total traffic, proximity to freight industry clusters, and proximity to regional freight terminals. The truck corridors were grouped into tiers 1, 2, and 3, in order of priority. Use the 2021 Updated Regional Truck Corridors tiers to respond to this measure: 2021 Updated Regional Truck Corridors. (40 points)

Use the final study report for this measure:

RESPONSE: (Select one for your project, based on the <u>updated 2021</u> Regional Truck Corridors Study):

Along Tier 1: ☐ Miles (to the nearest 0.1 miles) :
Along Tier 2: ☐ Miles (to the nearest 0.1 miles) :
Along Tier 3: ☐ Miles (to the nearest 0.1 miles) :
The project provides a direct and immediate connection (i.e., intersects) with either a Tier 1,
Tier 2, or Tier 3 corridor: □
None of the tiers: □

SCORING GUIDANCE (40 Points)

Applicants will be awarded points as assigned in the above tiers:

- Projects along Tier 1: 40 points
- Projects along Tier 2: 30 points
- Projects along Tier 3: 20 points
- Projects that that provide a direct and immediate connection to a corridor: 10 points.
- None of the tiers: 0 points

If no applicant is along Tier 1, the top-scoring application(s) will be adjusted to 40 points, with the others adjusted proportionately.

Note: Due to the use of tiered scoring, multiple applications can receive the full points.

2. Usage (175 Points)

This criterion quantifies the project's potential impact by measuring the current daily person throughput and future vehicular traffic that will be served by the project. These roadway users directly benefit from the project improvements on the A-minor arterial or non-freeway principal arterial. For interchange reconstruction projects, the cross-street traffic volumes should be used instead of the mainline volumes.

- A. **MEASURE**: The applicant must identify the location along the project length and provide the current AADT volume from the <u>MnDOT Traffic Mapping Application</u> MnDOT 50 series maps (select Twin Cities Metro Area Street Series under Traffic Volume (AADT)) and existing transit routes that travel on the road (reference "Transit Connections" map). <u>Due to the potential timing issues with when a traffic count was taken relative to the COVID-19 pandemic (and resulting drop in traffic volumes), applicants may also use a historic AADT volume from the MnDOT Traffic Mapping Application (instructions under the Help Document). Ridership data will be provided by the Metropolitan Council staff, if public transit is currently provided on the project length. Metropolitan Council staff will calculate the current daily person throughput at one location along the A-minor arterial or non-freeway principal arterial project length using the current average annual daily traffic (AADT) volume and average annual ridership.</u>
 - Current Daily Person Throughput = (current average annual daily traffic volume x 1.30 vehicle occupancy) + average annual daily transit ridership (2019)

RESPONSE:

•	Location:
•	Current AADT volume:
•	Existing Transit Routes on the Project:

Upload "Transit Connections" map.

SCORING GUIDANCE (110 Points)

The applicant with highest current daily person throughput will receive the full points for the measure. Remaining projects will receive a proportionate share of the full points. For example, if the application being scored had a daily person throughput of 1,000 people and the top project had a daily person throughput of 1,500 people, this applicant would receive (1,000/1,500)*110 points or 73 points.

B. **MEASURE**: Provide the forecast (2040) average daily traffic volume at the same location along the A-minor arterial or non-freeway principal arterial project length, as identified in the previous measure. The applicant may choose to use a county or city travel demand model based on the Metropolitan Council model to identify the forecast (2040) average daily traffic volume or have Metropolitan Council staff determine the forecast volume using the Metropolitan Council model and project location. Respond as appropriate to the use of one type of forecast model.

RESPONSE:

- Use Metropolitan Council model to determine forecast (2040) ADT volume□
- If checked, METC Staff will provide Forecast (2040) ADT volume □

OR

RESPONSE:

•	Identify the approved county or city travel demand model to determine forecast (2040) ADT
	volume:
•	Forecast (2040) ADT volume :

SCORING GUIDANCE (65 Points)

The applicant with the highest forecast (2040) ADT volume will receive the full points for the measure. Remaining projects will receive a proportionate share of the full points. For example, if the application being scored had a daily forecast of 28,000 vehicles and the top project had a daily forecast of 32,000 vehicles, this applicant would receive (28,000/32,000)*65 points or 57 points.

3. Equity and Affordable Housing Performance (100 Points)

This criterion addresses the <u>Council's role in advancing equity Council's role in advancing equity</u> by examining how a project directly <u>provides</u> benefits to, or impacts (<u>positivelypositive</u> and <u>negatively</u>) <u>Black, Indigenous, and People of Color (BIPOC) populations, negative</u>) low-income populations, people <u>of color, people</u> with disabilities, youth, <u>and</u> older adults, <u>and residents of affordable housing</u>. The criterion evaluates whether the applicant engaged these populations to identify transportation needs and potential solutions and how the project will address these identified needs. The criterion also evaluates a community's overall efforts to implement affordable housing and how the project improves multimodal access to affordable housing-<u>residents</u>.

A. MEASURE: Socio-Economic Equity

A. Sub-measure: Equity Population Engagement (0 to 3020 points). This measure is a qualitative scoring measure.

): A successful project is one that is the result of active engagement of Black, Indigenous, and People of Color populations, low-income populations, people of color, persons with disabilities,

youth, and older adults, and residents in affordable housing. Engagement should occur prior to and during projecta project's development, with the intent to provide direct benefits to, or solve, an expressed transportation issue, while also limiting and mitigating any negative impacts.

- i. _-Describe and map the location of any Black, Indigenous, and People of Color populations, low-income populations, people of color, disabled populations, youth, or older adults within a ½ mile of the proposed project. -Describe how these populations relate to regional context. Location of affordable housing will be addressed in Measure C.
- <u>ii.</u> Describe how Black, Indigenous, and People of Color populations, low-income populations, persons with disabilities, youth, older adults, and residents in affordable housing specific populations were engaged, whether through community planning efforts, project needs identification, or during the project development process.
- iii. Describe the progression of engagement activities in this project. A full response should answer these questions:
 - 1. What Describe what engagement methods and tools were used?
 - 2. How did you engage and how the input from these groups is reflected in the project's purpose and need and design. Elements of quality engagement include: outreach and engagement to specific communities and populations that are likely to be directly impacted by the project?
 - 3. What; techniques did you use to reach-out to populations traditionally not involved in community engagement related to transportation projects?
 - 4. How were the project's purpose; feedback from these populations identifying potential positive and need identified?
 - <u>5. How was negative elements of the community engaged as the proposed project was developed and designed?</u>
 - 6. How did you provide multiple opportunities for of Black, Indigenous, and People of Color populations, low-income populations, persons with disabilities, youth, older adults, and residents in affordable housing to engage at different points of project development?
 - 7. How didthrough engagement influence the project plans or, study recommendations?

 How did you share back findings with community and re-engage to assess responsiveness of these changes?
 - 1.8. ____, or plans that provide feedback from populations that may be impacted by the proposed project. If applicable relevant, describe how will NEPA or Title VI regulations will guide engagement activities?

(Limit <u>2,800</u> 1,400 characters; approximately <u>400</u> 200 words):	

SCORING GUIDANCE (0 to 30 Points)

Each application will be qualitatively scored based on the available points and will receive the number of points awarded.

B. MEASURESub-measure: Equity Population Benefits and Impacts (0 to 4030 points). This measure: A successful project is a qualitative scoring measure.

Successful projects are one that has been designed to provide direct benefits to Black, Indigenous, and People of Color populations, low-income populations, people of color, persons with disabilities, youth, and older adults. -All projects must mitigate potential negative benefits as required under federal law.- Projects that are designed to provide benefits go beyond the mitigation requirement to proactively provide transportation benefits and solve transportation issues experienced by Equity populations. Benefits to residents of affordable housing are addressed in Measure C.

(0 to 30 points) Describe the project's benefits to <u>Black, Indigenous, and People of Color populations, low-income populations, people of color, children, people with disabilities, youth, and older adults. Benefits could relate to:</u>

- pedestrian and bicycle safety improvements;
- -public health benefits;
- -direct access improvements for residents or improved access to destinations such as
 jobs, school, health care, or other; or other; travel time improvements; gap closures; new
 transportation services or modal options, leveraging of other beneficial projects and
 investments; and/or community connection and cohesion improvements. Note that this is
 not an exhaustive list.

(Limit 2,800 characters; approximately 400 words):

- travel time improvements;
- gap closures;
- new transportation services or modal options;
- leveraging of other beneficial projects and investments;
- and/or community connection and cohesion improvements.

This is not an exhaustive list. A full response will support the benefits claimed, identify benefits specific (-10 to Equity populations residing or engaged in activities near the project area, identify benefits addressing a transportation issue affecting Equity populations specifically identified through engagement, and substantiate benefits with data.

Acknowledge and describe <u>O points</u>) Describe any negative <u>project</u> impacts to <u>Black</u>, <u>Indigenous</u>, and <u>People of Color populations</u>, low-income populations, <u>people of color</u>, children, people with disabilities, <u>youth</u>, and older adults. <u>Describe ereated by the project</u>, along with measures <u>that will be taken</u> to mitigate <u>thesethem</u>. <u>Negative</u> impacts. <u>Unidentified or unmitigated negative impacts may</u> <u>that are not adequately mitigated can</u> result in a reduction in points.

(Limit 2,800 characters; approximately 400 words):

Below is a list of potential negative impacts. This Note that this is not an exhaustive list.

- Increased difficulty in street crossing caused by increased roadway width, increased traffic speed, wider turning radii, or other elements that negatively impact pedestrian access.
- Increased noise.
- Decreased pedestrian access through sidewalk removal / narrowing, placement of barriers along the walking path, increase in auto-oriented curb cuts, etc.
- Project elements that are detrimental to location-based air quality by increasing stop/start
 activity at intersections, creating vehicle idling areas, directing an increased number of
 vehicles to a particular point, etc.
- Increased speed and/or "cut-through" traffic.
- Removed or diminished safe bicycle access.
- Inclusion of some other barrier to access to jobs and other destinations.

(Limit 2,800 characters; approximately 400 words):	

SCORING GUIDANCE (0 to 40 Points)

Each application will be qualitatively scored based on the available points and will receive the number of points awarded.

- B. <u>MEASURE</u>: Affordable Housing Access (0 to 30 points). Displacement of residents and businesses.
- C. Mitigation of temporary construction/implementation impacts such as dust; noise; reduced access for travelers and to businesses; disruption of utilities; and eliminated street crossings.
- D. Other
- C. Sub-measure: Bonus Points (0 to This measure is a qualitative scoring measure.

Describe any affordable housing developments—existing, under construction, or planned—within ½ mile of the proposed project. The applicant should note the number of existing subsidized units, which will be provided on the Socio-Economic Conditions map. Applicants can also describe other types of affordable housing (e.g., naturally-occurring affordable housing, manufactured housing) and under construction or planned affordable housing that is within a half mile of the project. If applicable, the applicant can provide self-generated PDF maps to support these additions. Applicants are encouraged to provide a self-generated PDF map describing how a project connects affordable housing residents to destinations (e.g., childcare, grocery stores, schools, places of worship).

Describe the project's benefits to current and future affordable housing residents within ½ mile of the project. Benefits must relate to affordable housing residents. Examples may include:

- specific direct access improvements for residents
- improved access to destinations such as jobs, school, health care or other;
- new transportation services or modal options;

and/or community connection and cohesion improvements.

This is not an exhaustive list. Since residents of affordable housing are more likely not to own a private vehicle, higher points will be provided to roadway projects that include other multimodal access improvements. A full response will support the benefits claimed, identify benefits specific to residents of affordable housing, identify benefits addressing a transportation issue affecting residents of affordable housing specifically identified through engagement, and substantiate benefits with data.

(Limit 2,800 characters; approximately 400 words):	

SCORING GUIDANCE (0 to 30 points)

The project that best provides meaningful improvements to access to affordable housing units will receive the full 30 points. Multiple projects may receive the highest possible score of 30 points based on this assessment. Remaining projects will receive a share of the full points at the scorer's discretion.

E.D. BONUS POINTS (0 TO 25 POINTS ABOVE THE TOTAL CRITERION

POINTS): points) Those projects that score at least 80% of the maximum total points available through Measures A, B, sub-measures 1 and C2 will be awarded bonus points based on the geographic location of the project. These points will be assigned as follows, based on the highest-scoring geography the project contacts:

- 25 points to projects within an Area of Concentrated Poverty
- <u>1520</u> points to projects within census tracts with the percent of population in poverty or population of color above the regional average percent
- 10 points for all other areas

Upload the "Socio-Economic Conditions" map used for this measure.

RESPONSE (Select one, based on the "Socio-Economic Conditions" map):

- or populations of color:

SCORING GUIDANCE (0 to 25 50 Points)

Each application will be qualitatively scored based on the available points for each measure and will receive the number of points awarded. If the applicant receives at least 80% of the available points in Measures A, B, and C (, i.e.g., 80, 40 points for the Roadway applications), the project will receive Bonus points as described under sub-measure 3. If an applicant qualifies for Bonus points it maywill result in an a Socio-Economic Equity and Affordable Housing score of more than the total points available.

F. **MEASURE**: Projects will be scored based on two housing measures: 1. the 2019 Housing Performance Score for the city or township in which the project is located (40 points) and 2. the project's connection to affordable housing (10 points) as described below.

Part 1 (40 points): Housing Performance Score

A city or township's housing performance score is calculated annually by the Metropolitan Council using data from four categories: new affordable or mixed-income housing completed in the last ten years; preservation projects completed in the last seven years and/or substantial rehabilitation projects completed in the last three years; housing program participation and production, and housing policies and ordinances; and characteristics of the existing housing stock. Data for the housing performance scores are updated each year by the Council, and the city or township is provided with an opportunity to review and revise the information.

Council staff will use the most current housing score for each city or township. If the project is located in more than one jurisdiction, the points will be awarded based on a weighted average using length or population of the project in each jurisdiction. For stand-alone intersection, bridge, underpass, and interchange projects, a one-mile radius-buffer will be drawn around the project. If the radius-buffer enters more than one jurisdiction, the points will be awarded based on the proportionate population of the Census blocks in each jurisdiction that are all or partially located in the area within the one-mile radius-buffer. If a project is located in a city or township with no allocation of affordable housing need (either there is no forecasted household growth or the area does not have land to support sewered development), the project will not be disadvantaged by this measure and the project's total score will be adjusted during scoring to remove this scoring measure.

BESDUNSE	(NOTE)	The helow	hullate van	y eliahtly hy	funding category
REDI DITOL.	(1401E:	THE BEIDW	buncto var	y ongritiy by	Turiuiriy Galeyory

	City/Township:
_	- City/Township.
	Total project cost:
	Total project cost.
_	Length of Segment (For stand-alone projects, enter population from Regional Economy
	man) within each City/Township:
	map/ within caon only rownship.
	Percent of total funds to be spent within City/Township:
	T Crocht of total fariable be sport within Oity/Township.

Part 2 (10 points): Affordable Housing Access

This measure is a qualitative scoring measure. Describe and map any affordable housing developments—planned, under construction or existing, within ½ mile of the proposed project. The applicant should note the development stage, number of units, number of bedrooms per unit, and level of affordability using 2019 affordability limits. Also note whether the affordability is guaranteed through funding restrictions (i.e. LIHTC, 4d) or is unsubsidized, if housing choice vouchers are/will be accepted, and if there is a fair housing marketing plan required or in place.

Describe how the proposed project will improve or impact access for residents of the affordable housing locations within ½ mile of the project. This should include a description of improved access by all modes, automobiles, transit, bicycle and pedestrian access. Since residents of affordable housing are more likely not to own a private vehicle, higher points will be provided to roadway projects that include other multimodal access improvements.

RESPONSE:

r	(Limit 2,100 characters; approximately 300 words):					
This crinvestr	frastructure Age/Condition (175 Points) riterion will assess the age of the roadway facility being improved. Roadway improvement ments should focus on the higher needs of an aging facility, whereas, improvements to a recently structed roadway does not display an efficient use of funds.					
A.	MEASURE : Identify the year of the roadway's original construction or most recent reconstruction. If the reconstruction date is used for the roadway, a full reconstruction must have been completed during the indicated year. Routine maintenance, such as an overlay or sealcoating project does not constitute a reconstruction and should not be used to determine the infrastructure age.					
	If construction was completed over several years, enter the segment lengths for each year. The average age will be calculated.					
	RESPONSE:					
	 Year of original roadway construction or most recent reconstruction: Location(s) used: 					
SCOR	ING GUIDANCE (50 Points)					
propor years	oplicant with the oldest roadway will receive full points. Remaining projects will receive a tionate share of the full points. For example, if the application being scored was constructed 41 ago and the oldest project was constructed 48 years ago, this applicant would receive (41/48)*50 or 43 points.					
	Because of the reporting of year of construction, it is possible for multiple projects to receive the otment of 50 points.					
В.	MEASURE : Select the geometric, structural, or infrastructure deficiencies listed below that will be improved as part of this project, as reflected in the project cost estimate. (125 Points)					
	RESPONSE (Select all that apply. Please identify the proposed improvement):					
•	Improved roadway to better accommodate freight movements: □ 0-15 pts ○ RESPONSE (Limit 700 characters; approximately 100 words):					
•	Improved clear zones or sight lines: □ 0-10 pts ○ RESPONSE (Limit 700 characters; approximately 100 words)					
•	Improved roadway geometrics: □ 0-15 pts ◦ RESPONSE (Limit 700 characters; approximately 100 words)					
•	Access management enhancements: □ 0-20 pts • RESPONSE (Limit 700 characters; approximately 100 words)					
•	Vertical/horizontal alignment improvements: □ 0-10 pts					

o RESPONSE (Limit 700 characters; approximately 100 words)

Improved stormwater mitigation: □ 0-10 pts

- o RESPONSE (Limit 700 characters; approximately 100 words)
- Signals/lighting upgrades: □ 0-10 pts
 - o RESPONSE (Limit 700 characters; approximately 100 words)
- Other Improvements: ☐ 0-10 pts
 - o RESPONSE (Limit 700 characters; approximately 100 words)

SCORING GUIDANCE (125 Points)

Within each improvement sub-measure, the answer most responsive to the need will receive full points (e.g., the top project that improves clear zones or sight lines will receive 10 points), with each remaining project receiving a share of the full points at the scorer's discretion. It is possible for more than one project to receive maximum points for a sub-measure.

The highest-scoring application for this measure will be adjusted to receive the full 125 points. Remaining projects will receive a proportionate share of the full points equal to the points for the project being scored divided by the points assigned to the highest-scoring project multiplied by the maximum points available for the measure (100). For example, if the application being scored had 25 points and the top project had 50 points, this applicant would receive (25/50)*125 points or 63 points.

5. Congestion Reduction/Air Quality (80 Points)

This criterion measures the project's ability to reduce congestion. In addition, it will address its ability to improve congested intersections operating at unacceptable levels of service during peak hour conditions. The project will also be measured based on its ability to reduce emissions.

- A. **MEASURE**: Conduct a capacity analysis at one or more of the intersections (or rail crossings) being improved by the roadway project using existing turning movement counts (collected within the last three years) in the weekday a.m. or p.m. peak hour and the Synchro or HCM software. The applicant must show the current total peak hour delay at one or more intersections (or rail crossings) and the reduction in total peak hour intersection delay at these intersections (or rail crossings) in seconds due to the project. If more than one intersection (or rail crossing) is examined, then the delay reduced by each intersection can be can added together to determine the total delay reduced by the project.
 - For roadway projects that include a railroad crossing, the applicant should conduct fieldwork during either the weekday a.m. or p.m. peak hour to determine the total peak hour delay reduced by the project. Applicants can also add together intersection delay reduced and railroad delay reduced, if they both will be improved by the project.
 - The applicant should include the appropriate Synchro or HCM full reports (including the Timing Page Report) that support the improvement in total peak hour delay and should conduct the analysis using the following:
 - Under the network settings, all defaults should be used for lanes, saturation flow rates, volumes, and simulation
 - Use Synchro's automatic optimization to determine cycle, offset and splits (for traffic signals). Use the setting when assessing delay both with and without the project. This methodology will ensure that all applicants start with their signal systems optimized when determining existing delay.
 - Project improvements assumed in the build condition should be reflected in the total project cost, such as additional through or turn lanes and protective left-turn phasing
 - Roadway lengths for intersection approaches must be the same length for before and after scenarios

An average weekday should be used for the existing conditions instead of a weekend, peak
holiday, or special event time period that is not representative of the corridor for most of the
year

Total Peak Hour Delay Reduced (Seconds) = Total Peak Hour Delay/Vehicle x Vehicles Per Hour

RESPONSE:

•	Total Peak Hour Delay/Vehicle without the Project (Seconds/Vehicle):
•	Total Peak Hour Delay/Vehicle with the Project (Seconds/Vehicle):
•	Total Peak Hour Delay/Vehicle Reduced by the Project (Seconds/Vehicle):
	(automatically calculated)
•	Volume (Vehicles Per Hour):
•	Total Peak Hour Delay Reduced by the Project (Seconds): (automatically
	calculated)

EXPLANATION of methodology used to calculate railroad crossing delay, if applicable (Limit 1,400 characters; approximately 200 words):

SCORING GUIDANCE (50 Points)

The applicant with the most peak hour vehicle delay reduced by the project improvement will receive the full points for the measure. Remaining projects will receive a proportionate share of the points. For example, if the application being scored reduced delay by 5,000 seconds and the top project reduced delay by 25,000 seconds, this applicant would receive (5,000/25,000)*50 points, or 10 points.

B. **MEASURE**: Using the Synchro or HCM analysis completed in the previous measure, identify the total peak hour emissions reduction in kilograms (CO, NOX, VOC) due to the project. The applicant should include the appropriate Synchro or full HCM reports (including the Timing Page Report) that support the improvement in total peak hour emissions. If more than one intersection is examined, then the emissions reduced by each intersection can be can added together to determine the total emissions reduced by the project.

Roadway projects that do not include railroad grade-separation elements:

 Total Peak Hour Emissions Reduced (Kilograms)= Total Peak Hour Emissions without the project – Total Peak Hour Emissions with the Project

RESPONSE:

•	Total (CO, NOX, and VOC) Peak Hour Emissions without the Project
	(Kilograms):
•	Total (CO, NOX, and VOC) Peak Hour Emissions with the Project (Kilograms):
•	Total (CO, NOX, and VOC) Peak Hour Emissions Reduced by the Project
	(Kilograms): (calculated online)

If more than one intersection is examined, the response should include a total of all emissions reduced.

Roadway projects that include railroad grade-separation elements:

• For roadway projects that include a railroad crossing, the applicant needs to input four variables before and after the project to determine the change in emissions. Those variables include: speed, vehicle mile traveled, delay, and total vehicle stops. The applicant needs to conduct fieldwork during either the a.m. or p.m. peak hour to determine the existing conditions and then detail any assumptions used for conditions after the project is built. The variables will be used in the exact same equation used within the software program (i.e., Synchro) required of the other project types. Therefore, the approach to calculate the kilograms emissions reduced for railroad grade-separation projects will be comparable to intersection improvement projects.

RESPONSE:

•	Cruise speed in miles per nour without the project: (Applicant inputs number)
•	Vehicle miles traveled without the project: (Applicant inputs number)
•	Total delay in hours without the project: (Applicant inputs number)
•	Total stops in vehicles per hour without the project: (Applicant inputs number)
•	Cruise speed in miles per hour with the project: (Applicant inputs number)
•	Vehicle miles traveled with the project: (Applicant inputs number)
•	Total delay in hours with the project:(Applicant inputs number)
•	Total stops in vehicles per hour with the project: (Applicant inputs number)
•	Fuel consumption in gallons (F1)
•	Fuel consumption in gallons (F2)
•	Fuel consumption in gallons (F3)
	Speed = cruise speed in miles per hour Total Travel = vehicle miles traveled Total Delay = total delay in hours Stops = total stops in vehicles per hour
	K1 = 0.075283-0.0015892 * Speed + 0.000015066 * Speed2 K2 = 0.7329 K3 = 0.0000061411 * Speed2
	F1 (or F2 – without the project) = Fuel consumption in gallons
	F1 = Total Travel * k1 + Total Delay * k2 + Stops * k3 F2 = Total Travel * k1 + Total Delay * k2 + Stops * k3
	F3 = F1 – F2
	CO = F3 * 0.0699 kg/gallon NOX = F3 * 0.0136 kg/gallon VOC = F3 * 0.0162 kg/gallon

Equation Automatically Provides Emissions Reduced:

Total (CO, NOX, and VOC) Peak Hour Emissions Reduced by the Project (Kilograms):
 _____(Online Calculation)

EXPLANATION of methodology and assumptions used (Limit 1,400 characters; approximately 200 words):

SCORING GUIDANCE (30 Points)

The applicant with the most kilograms reduced by the project improvement will receive the full points for the measure. Remaining projects will receive a proportionate share of the full. For example, if the application being scored reduced emissions by 3 kilograms and the top project reduced emissions by 5 kilograms, this applicant would receive (3/5)*30 points or 18 points.

6. Safety (180 Points)

This criterion addresses the project's ability to correct deficiencies and improve the overall safety of a roadway facility. It will assess the project's monetized safety benefits.

A. **MEASURE**: Respond as appropriate to one of the two project types below. (1750 Points)

Roadway projects that do not include railroad grade-separation elements:

Calculate the reduction in the total number of crashes due to improvements on the A-minor arterial or non-freeway principal arterial made by the project. The applicant must base the estimate of crash reduction on the methodology consistent with the latest Highway Safety Improvement Program (HSIP) application (www.dot.state.mn.us/stateaid/trafficsafety.html). Applicants should focus on the crash analysis for reactive projects.

Crash data must be obtained for the project length using the MnDOT TIS system average for calendar years 2016 2018 through 2018 2020. Crash data should include all crash types and severities, including pedestrian and bicycle crashes.

Only crashes contained within the Minnesota Department of Public Safety's database can be used. If the agency submitting the application has access to MnCMAT, crash data from that system can be used as part of the submittal. MnCMAT data will be reviewed by MnDOT to ensure accuracy. Crash data can also be obtained from MnDOT if an agency does not have access to MnCMAT. MnDOT Metro District Traffic Office will provide a crash listing, upon request. Applicants should request crash data from MnDOT as early as possible. The applicant must then attach a listing of the crashes reduced and the HSIP Benefit/Cost (B/C) worksheet (www.dot.state.mn.us/stateaid/trafficsafety.html) that identifies the resulting benefit associated with the project. As part of the response, please detail and attach the crash modification factor(s) used from FHWA's Crash Modification Factors Clearinghouse:

http://www.cmfclearinghouse.org/. As part of the Regional Solicitation Before & After Study, Phase 2 (2021), a list of commonly used crash modification factors was created. Applicants have the option to use these crash modification factors (posted on the Metropolitan Council's Regional Solicitation website, under Application Resources) or find a more appropriate one on FHWA's Clearinghouse.

This measure requests the monetized safety benefit of the project. The cost of the project is scored in the Cost Effectiveness criterion.

RESPONSE:

 Crash Modification Factors Used (Limit 700 characters; approximately 100 words):
Upload Crash Modification Factors and B/C Worksheet.
Roadway projects that include railroad grade-separation elements: Since the number of observed crashes at an existing at-grade railroad crossing is minor compared to an intersection, this measure will assess crash risk exposure that exists in order to compare projects. As a proactive safety measure, railroad grade-separation projects eliminate the crash risk exposure.
Crash Risk Exposure Eliminated = current average annual daily traffic volume x average number of daily trains at the at-grade crossing
RESPONSE:
 Current AADT volume: Average daily trains: Crash Risk Exposure eliminated:
SCORING GUIDANCE (1750 Points)
This measure will be considered separately for projects that do and do not include a railroad grade-separation project. As a result, two projects (one without a railroad grade-separation project and one with a railroad grade-separation) may receive the full points.
For projects that do not include a grade-separation project, the applicant with the highest dollar value of benefits will receive the full points for the measure. Remaining projects will receive a proportionate share of the full points. For example, if the application being scored had safety benefits of \$11,000,000 and the top project had safety benefits of \$16,000,000, this applicant would receive (11,000,000/16,000,000)*1750 points or 12003 points.
For railroad grade-separation projects, the applicant with the highest crash risk exposure eliminated due to the project will receive the full points for the measure. Remaining projects will receive a proportionate share of the full points. For example, if the application being scored reduced 11,000 exposures and the top project reduced 16,000, this applicant would receive (11,000 /16,000)*1750 points or 12003 points.

B. MEASURE: Pedestrian Safety Measure in Roadway Applications

2021-51; Page 126

length detour, etc.). This does not include any increases to crossing distances solely due to the addition of bike lanes (i.e., no other through or turn lanes being added or widened).

- No
- Yes. If yes:
 - How many intersections will likely be affected?
 - Describe what measures are being used to reduce exposure and delay for pedestrians (e.g., median crossing islands, curb bulb-outs, etc.) (Limit 1,400 characters; approximately 200 words)
 - If grade separated pedestrian crossings are being added and increasing crossing time, describe any features that are included that will reduce the detour required of pedestrians and make the separated crossing a more appealing option (e.g., shallow tunnel that doesn't require much elevation change instead of pedestrian bridge with numerous switchbacks). (Limit 1,400 characters; approximately 200 words):
- o If mid-block crossings are restricted or blocked, explain why this is necessary and how pedestrian crossing needs and safety are supported in other ways (e.g., nearest protected or enhanced crossing opportunity). (Limit 1,400 characters; approximately 200 words)
- Describe how motorist speed will be managed in the project design, both for through traffic and turning movements. Describe any project-related factors that may affect speed directly or indirectly, even if speed is not the intended outcome (e.g., wider lanes and turning radii to facilitate freight movements, adding turn lanes to alleviate peak hour congestion, etc.). Note any strategies or treatments being considered that are intended to help motorists drive slower (e.g., visual narrowing, narrow lanes, truck aprons to mitigate wide turning radii, etc.) or protect pedestrians if increasing motorist speed (e.g., buffers or other separation from moving vehicles, crossing treatments appropriate for higher speed roadways, etc.). (Limit 2,800 characters; approximately 400 words)
 - If known, what are the existing and proposed design, operation, and posted speeds? Is this an increase or decrease from existing conditions? (Limit 1,400 characters; approximately 200 words)

SCORING GUIDANCE (10 Points)

<u>Projects that will provide the most improvement to pedestrian safety across the two questions will receive full points. Other projects will receive a share of the full points, based on scorer's discretion, considering the following scoring guidance. Weight the responses to each of these questions equally</u>

and consider them cumulatively when scoring. If mid-block crossings are not applicable for the project, and the applicant's explanation adequately shows that pedestrian needs are still being safely met, do not penalize the applicant.

See the FHWA STEP Studio resource, FHWA STEP Guide for Improving Pedestrian Safety at Uncontrolled Crossing Locations, NCHRP Report 926: Guidance to Improving Pedestrian and Bicyclist Safety at Intersections, and related resources referenced in the application prompt for state-of-practice guidance on pedestrian-oriented safety design and treatments.

Assume that pedestrians may need to travel along and across the entire extent of the project, and evaluate how well the pedestrian safety countermeasures described serve those needs. Projects that serve those needs with the greatest safety and least pedestrian delay, detour, or discomfort should score highest. For example, projects that provide safe at-grade crossings or comfortable tunnels with minimal detour and elevation change should score higher than projects that include pedestrian bridges requiring lengthy detours and elevation change. Projects that provide frequent crossing opportunities or crossing opportunities well-aligned with transit or other likely places with pedestrian crossing needs should score higher than projects that have infrequent or non-existent protected crossings.

Consider how safely, easily, and comfortably children, older adults, and people with disabilities will be able to navigate crossing the street. Score projects more highly if the safety countermeasures selected are designed to be comfortably used by people of all ages and abilities.

Consider pedestrian-oriented safety treatments in context with motor vehicle design elements. If there are motor vehicle design elements that raise concerns about pedestrian safety (e.g., increased speed, increased crossing distance) that are not fully mitigated by the pedestrian safety countermeasures described, consider a lower score. For roadway expansion projects, where all projects by definition will be increasing crossing distance, consider how much additional distance is added as well as the types of countermeasures being considered. If the only element causing an increase in crossing distance is the addition of bike lanes or other bike facilities, especially if the project has reduced other elements to help mitigate this impact (e.g., reducing through lane widths), do not penalize the score for the crossing distance attributable to bike lanes.

Regardless of the speed limit, score projects more highly if they include design elements to help motorists drive slowly. For example, narrow lanes, visual narrowing, and elements to help motorists turn slowly, such as tight turning/corner radius or truck aprons, curb extensions, medians/crossing islands, and hardened centerlines.

SUB-MEASURE 2: Existing Location-Based Pedestrian Safety Risk Factors

These factors are based on based on trends and patterns observed in pedestrian crash analysis done for the Regional Pedestrian Safety Action Plan. Check off how many of the following factors are present. Applicants receive more points if more risk factors are present.

Existing road configuration is either:
 One-way, 3+ through lanes
 Two-way, 4+ through lanes
Existing road has a design speed, posted speed limit, or speed study/data showing 85th percentile travel speeds in excess of:

o 30 MPH or more
☐ Existing road has AADT of greater than 15,000 vehicles per day (List the AADT)
SCORING GUIDANCE (10 Points)
Multiply the score from Sub-Measure 1 by the proportion of risk factors indicated to calculate the number of points earned for Sub-Measure 2. Applications where all three factors are present score additional points equal to 100% of their Sub-Measure 1 score. Applications where two of the three factors are present score additional points equal to 2/3 (or 67%) of their Sub-Measure 1 score. And so on. To earn the maximum possible score on Sub-Measure 2, a project would need to earn maximum points on Sub-Measure 1 and also have all 3 risk factors present.
SUB-MEASURE 3: Existing Location-Based Pedestrian Safety Exposure Factors These factors are based on based on trends and patterns observed in pedestrian crash analysis done for the Regional Pedestrian Safety Action Plan. Check off how many of the following existing location exposure factors are present. Applicants receive more points if more risk factors are present.
Existing road has transit running on or across it with 1+ transit stops in the project area (If flagstop route with no fixed stops, then 1+ locations in the project area where roadside stops are allowed. Do not count portions of transit routes with no stops, such as non-stop freeway sections of express or limited-stop routes. If service was temporarily reduced for the pandemic but is expected to return to 2019 levels, consider 2019 service for this item.)
Existing road has high-frequency transit running on or across it and 1+ high-frequency stops in the project area (high-frequency defined as service at least every 15 minutes from 6am to 7pm weekdays and 9am to 6pm Saturdays. If service frequency was temporarily reduced for the pandemic but is expected to return to 2019 levels, consider 2019 frequency for this item.)
☐ Existing road is within 500' of 1+ shopping, dining, or entertainment destinations (e.g., grocery store, restaurant)
If yes, please describe (Limit 1,400 characters; approximately 200 words):
☐ Existing road is within 500' of other known pedestrian generators (e.g., school, civic/community center, senior housing, multifamily housing, regulatorily-designated affordable housing)
If yes, please describe (Limit 1,400 characters; approximately 200 words):

SCORING GUIDANCE (10 Points)

Multiply the score from Sub-Measure 1 by the proportion of exposure factors indicated to calculate the number of points earned for Sub-Measure 3. Applications where all four factors are present score additional points equal to 100% of their Sub-Measure 1 score. Applications where two of the four factors are present score additional points equal to 2/4 (or 50%) of their Sub-Measure 1 score. And so on. To earn the maximum possible score on Sub-Measure 3 a project would need to earn maximum points on Sub-Measure 1 and also have all 4 exposure factors present.

Discuss how the project will improve safety for pedestrians. Safety countermeasures for pedestrians can include those identified by the FHWA as part of its <u>Safe Transportation for Every Pedestrian program</u> or others in its <u>Proven Safety Countermeasures</u> (e.g., pedestrian refuge islands, raised crosswalks, pedestrian hybrid beacons, leading pedestrian intervals). More information about pedestrian safety best practices is also available in MnDOT's <u>Best Practices for Pedestrian/Bicycle Safety</u>.

SCORING GUIDANCE (30 Points)

The project that will provide the most improvement to pedestrian safety will receive full points. Remaining projects will receive a share of the full points at the scorer's discretion.

7. Multimodal Elements and Existing Connections (110 Points)

This criterion measures how the project improves the travel experience, safety, and security for other modes of transportation and addresses the safe integration of these modes. The Transportation Policy Plan requires that explicit consideration of all users of the transportation system be considered in the planning and scoping phase of roadway projects.

- A. **MEASURE**: Describe how the project positively affects the multimodal system.
 - Discuss any bicycle, pedestrian, or transit elements that are included as part of the project
 and how they improve the travel experience, safety, and security for users of these modes.
 Applicants should make sure that new multimodal elements described in the response are
 accounted for as part of the cost estimate form earlier in the application. Applicants should
 note if there is no transit service in the project area and identify supporting studies or plans
 that address why a mode may not be incorporated in the project (e.g., a bicycle system plan
 that locates bikeway facilities on a lower-volume parallel route).
 - Describe how the proposed multimodal improvements positively affect identified alignments in the Regional Bicycle Transportation Network (RBTN) or along a regional trail, if applicable.
 - Describe how the proposed multimodal improvements either provide a new, or improve an
 existing Major River Bicycle Barrier Crossing (MRBBC) as defined in the 2040
 Transportation Policy Plan (TPP) or how they provide a new or improved crossing of a
 Regional Bicycle Barrier with respect to the tiered Regional Bicycle Barrier Crossing
 Improvement Areas as defined in the TPP and Technical Addendum to the Regional Bicycle
 Barriers Study (May 2019), if applicable.
 - Discuss the existing bicycle, pedestrian, and transit connections and how the project enhances these connections.
 - Discuss whether the project implements specific locations identified as being deficient in a completed ADA Transition Plan.

RESPONSE (Limit 2,800 characters; approximately 400 words):

SCORING GUIDANCE (110 Points)

The project that most positively affects the multimodal elements system will receive the full points. Remaining projects will receive a share of the full points at the scorer's discretion. The project score will be based on the quality of the improvements, as opposed to being based solely on the number of modes addressed. Points can be earned for incorporating multimodal project elements, positively affecting identified alignments in the Regional Bicycle Transportation Network (RBTN), regional trail, Major River Bicycle Barrier Crossing, or Regional Bicycle Barrier, or for making connections with existing multimodal systems or helping to implement an ADA Transition Plan. Projects do not need all of these elements to be awarded all of the points. Multimodal elements for rural roadway projects may include wider shoulders that will be used by bicyclists and pedestrians.

8. Risk Assessment (75 Points)

This criterion measures the number of risks associated with successfully building the project. High-risk applications increase the likelihood that projects will withdraw at a later date. If this happens, the region is forced to reallocate the federal funds in a short amount of time or return them to the US Department of Transportation. These risks are outlined in the checklist in the required Risk Assessment.

A. **MEASURE**: Applications involving construction must complete the Risk Assessment. This checklist includes activities completed to-date, as well as an assessment of risks (e.g., right-of-way acquisition, proximity to historic properties, etc.).

RESPONSE (Complete Risk Assessment):

Please check those that apply and fill in anticipated completion dates for all projects, except for nNew/expanded transit service projects will receive full credit for items 2-5 but must fill out item 1. or tTransit vehicle purchases will receive full credit.

1. Public Involvement (20 Percent of Points)

Projects that have been through a public process with residents and other interested public entities are more likely than others to be successful. The project applicant must indicate that events and/or targeted outreach (e.g., surveys and other web-based input) were held to help identify the transportation problem, how the potential solution was selected instead of other options, and the public involvement completed to date on the project. The focus of this section is on the opportunity for public input as opposed to the quality of input. NOTE: A written response is required and failure to respond will result in zero points.

List Dates of most recent meetings and outreach specific to this project:

 Meeting with general public: Meeting with partner agencies: Targeted online/mail outreach: Number of respondents:
100% Multiple types of targeted outreach efforts (such as meetings or online/mail outreach) Meetings specific to this project with the general public and partner agencies have been used to help identify the project need.
75% Targeted outreach specific to this project with the general public and partner

50% \square At least one meeting specific to this project with the general public has been used to help identify the project need.
50% At least one meeting online/mail outreach offort specific to this project with the general public key partner agencies has been used to help identify the project need.
25% \square No meeting or outreach specific to the project was conducted, but the project was identified through meetings and/or outreach related to a larger planning effort.
0% No outreach has led to the selection of this project.
RESPONSE (Limit 2,800 characters; approximately 400 words). Describe the type(s) of outreach selected for this project (i.e., online or in-person meetings, surveys, demonstration projects), the method(s) used to announce outreach opportunities, and how many people participated. Include any public website links to outreach opportunities.:
2. Layout (25 Percent of Points) Layout should-includes proposed geometrics and existing and proposed right-of-way boundaries. A basic layout should include a base map (north arrow; scale; legend;* city and/or county limits; existing ROW, labeled; existing signals;* and bridge numbers*) and design data (proposed alignments; bike and/or roadway lane widths; shoulder width;* proposed signals;* and proposed ROW). An aerial photograph with a line showing the project's termini does not suffice and will be awarded zero points.
*If applicable
100% Layout approved by the applicant and all impacted jurisdictions (i.e., cities/counties/MnDOT that the project goes through or agencies that maintain the roadway(s)). If a MnDOT trunk highway is impacted, approval by MnDOT must have occurred to receive full points. A PDF of the layout must be attached along with letters from each jurisdiction to receive points.
100% A layout does not apply (signal replacement/signal timing, stand-alone streetscaping, minor intersection improvements). Applicants that are not certain whether a layout is required should contact Colleen Brown at MnDOT Metro State Aid – colleen.brown@state.mn.us.
75% For projects where MnDOT trunk highways are impacted and a MnDOT Staff Approved layout is required. Layout approved by the applicant and all impacted local jurisdictions (i.e., cities/counties), and layout review and approval by MnDOT is pending. A PDF of the layout must be attached along with letters from each jurisdiction to receive points.
50% \square Layout completed but not approved by all jurisdictions. A PDF of the layout must be attached to receive points.
25% Layout has been started but is not complete. A PDF of the layout must be attached to receive points.
0% ☐ Layout has not been started
3. Anticipated date or date of completion:

	4. <u>3.</u>	Revi	ew of Section 106 Historic Resources (15 Percent of Points)
	100%		No known historic properties eligible for or listed in the National Register of Historic Places are located in the project area, and project is not located on an identified historic bridge
	100%		There are historical/archeological properties present but determination of "no historic properties affected" is anticipated.
	80%		Historic/archeological property impacted; determination of "no adverse effect" anticipated
	40%		Historic/archeological property impacted; determination of "adverse effect" anticipated
	0%		Unsure if there are any historic/archaeological properties in the project area.
historic bridge 100%			
SCORIN	5. 4.	Righ	nt-of-Way (25 Percent of Points)
Places are located in the project area, and project is not located on an identificitoric bridge 100%			
use permit either not required or all have been acquired 50% Right-of-way, permanent or temporary easements, a agreement/limited-use permit required, - plat, legal description 25% Right-of-way, permanent or temporary easements, a agreement/limited-use permit required, - parcels identified 0% Right-of-way, permanent or temporary easements, an use permit required, - parcels not all identified Anticipated date or date of acquisition 6.5. Railroad Involvement (15 Percent of Points) No railroad involvement on project or railroad Right-			ted date or date of acquisition
	6. <u>5.</u>	Rail	road Involvement (15 Percent of Points)
	100%		No railroad involvement on project or railroad Right-of-Way agreement is executed (include signature page, if applicable)
	50%		Railroad Right-of-Way Agreement required; negotiations have begun
	0%		Railroad Right-of-Way Agreement required; negotiations have not begun.
	Anticip	ated	date or date of executed Agreement
SCOR	ING GU	IIDAN	ICE (75 Points)
			the most points on the Risk Assessment (more points equate to less project risk) will to for the measure. Remaining projects will receive a proportionate share of the full

points. For example, if the application being scored had 40 points and the top project had 70 points, this applicant would receive (40/70)*75 points or 43 points.

9. Cost Effectiveness (100 Points)

This criterion will assess the project's cost effectiveness based on the total TAB-eligible project cost (not including noise walls) and total points awarded in the previous criteria.

- A. **MEASURE**: This measure will calculate the cost effectiveness of the project. Metropolitan Council staff will divide the number of points awarded in the previous criteria by the TAB-eligible project cost (not including noise walls). If a project has been awarded other outside, competitive funding (e.g., state bonding, Transportation Economic Development Program, Minnesota Highway Freight Program), project sponsors may reduce the total project cost for the purposes of this scoring measure by the amount of the outside funding award.
 - Cost- effectiveness = total number of points awarded in previous criteria/total TAB-eligible project cost

RESPONSE (This measure will be calculated after the scores for the other measures are tabulated by the Scoring Committee):

Total Project Cost (entered in Project Cost Form): (automatically calculated)
Enter amount of Noise Walls: Enter amount of any outside, competitive funding (attach documentation of award):
Points Awarded in Previous Criteria: (entered by Metropolitan Council staff)

SCORING GUIDANCE (100 Points)

The applicant with the most points (i.e., the benefits) per dollar will receive the full points for the measure. Remaining projects will receive a proportionate share of the full points. For example, if the top project received .0005 points per dollar and the application being scored received .00025 points per dollar, this applicant would receive (.0005/.00025) *100 points for 50 points.

The scorer for this measure will also complete a reasonableness check of the total project cost that is used for this measure. The scorer may follow up with the applicant to clarify any questions. Up to 50 percent of points awarded for this measure can be deducted if the scorer does not believe that the cost estimate is reasonable.

TOTAL: 1,100 POINTS

Bridges

Prioritizing Criteria and Measures

September 15, 2021

<u>Purpose:</u> To fund preservation and replacement projects for existing bridges to improve infrastructure condition and multimodal travel options.

Definition: A bridge rehabilitation or replacement project (with a clear span of over 20 feet) located on a non-freeway principal arterial or A-minor arterial functionally classified roadway, consistent with the latest TAB-approved functional classification map. Bridge structures that have a separate span for each direction of travel can apply for both spans as part of one application.

The bridge must carry vehicular traffic but may also include accommodations for other modes. Bridges that are **exclusively** for bicycle or pedestrian traffic must apply under one of the Bicycle and Pedestrian Facilities application categories. Rail-only bridges are not eligible for funding. Completely new bridges, interchanges, or overpasses should apply in the Strategic Capacity application category.

Examples of Bridge Rehabilitation/Replacement Projects:

- Bridge rehabilitation of 20 or more feet with a National Bridge Inventory Condition rating of 6 or less.
- Bridge replacement of 20 or more feet with a National Bridge Inventory Condition rating of 4 or less.

Scoring:

Criteri	a and Measures	Points	% of Total Points
1.	Role in the Regional Transportation System and Economy	195	18%
	Measure A - Distance to the nearest parallel bridge	100	
	Measure B - Connection to Total Jobs, Manufacturing/Distribution Jobs, and post-secondary students	30	
	Measure C - Regional Truck Corridor Study tiers	65	
2.	Usage	130	12%
	Measure A - Current daily person throughput	100	
	Measure B - Forecast 2040 average daily traffic volume	30	
3.	Equity and Affordable Housing Performance	100	9%
	Measure A - Benefits and outreach to disadvantaged populations Engagement	50 <u>30</u>	
	Measure B - Equity population benefits and impacts	<u>40</u>	
	Measure C - Housing Performance Score/ aAffordable housing connectionaccess	50 <u>30</u>	
4.	Infrastructure Condition	400	36%
	Measure A – National Bridge Inventory Condition Rating	300	
	Measure B – Load-Posting	100	
5.	Multimodal Elements and Existing Connections	100	9%
	Measure A - Transit, bicycle, or pedestrian project elements & connections	100	

Criteria and Measures			% of Total Points
6.	Risk Assessment	75	7%
	Measure A - Risk Assessment Form	75	
7.	Cost Effectiveness	100	9%
	Measure A - Cost effectiveness (total points awarded/total project cost)	100	
Total		1,100	

Role in the Regional Transportation System and Economy (195 Points)

Tying regional policy (Thrive MSP2040) to the Regional Solicitation, this criterion measures the project's ability to serve a transportation purpose within the regional transportation system and economy based on how well it fulfills its functional classification role, connects to employment, post-secondary students, and manufacturing/distribution-related employment, and aligns with the Regional Truck Corridor Study tiers.

A. **MEASURE**: Address how the project route fulfills its role in the regional transportation system by measuring the diversion to the nearest parallel crossing (must be an A-minor arterial or principal arterial) if the proposed project is closed. The project itself must be located on a non-freeway principal arterial or an A-minor arterial.

RESPONSE:

•	Location of nearest parallel crossing:			
•	Explanation (Limit 2,800 characters; approximately 400 words):			
•	Distance from one end of proposed project to nearest parallel crossing (that is an A-minor			
	arterial or principal arterial) and then back to the other side of the proposed project using			
	non-local functionally-classified roadways: (calculated by Council Staff			

SCORING GUIDANCE (100 Points)

The applicant with the furthest distance from the closest parallel A-minor arterial or principal arterial bridge will receive the full points. Remaining projects will receive a proportionate share of the full points. For example, if the project being scored had a distance of 8 miles and the top project was had a distance of 10 miles, this applicant would receive (8/10)*100 points or 80 points.

B. **MEASURE**: Reference the "Regional Economy" map generated at the beginning of the application process. Report the employment, manufacturing/distribution-related employment, and post-secondary students enrolled within one mile, as depicted on the "Regional Economy" map.

RESPONSE: (Data from the "Regional Economy" map):

Existing Employment within 1 Mile:(Maximum of 30 points)
Existing Manufacturing/Distribution-Related Employment within 1 Mile: (Maximum
of 30 points)
Existing Post-Secondary Students within 1 Mile:(Maximum of 18 points)

Upload the "Regional Economy" map used for this measure.

SCORING GUIDANCE (30 Points)

All Census block groups that are included within or intersect the buffer area around the project will be included.

The applicant with the highest existing total employment will receive the full points. Remaining projects will receive a proportionate share of the full points. For example, if the application being scored had 1,000 workers within one mile and the top project had 1,500 workers, this applicant would receive (1,000/1,500)*30 points or 20 points.

The applicant with the highest existing manufacturing/distribution-related employment will receive the full points. Remaining projects will receive a proportionate share of the full points equal to the existing manufacturing/distribution-related employment within one mile of the project being scored divided by the project with the highest manufacturing/distribution-related employment within one mile multiplied by the maximum points available for the measure (20). For example, if the application being scored had 1,000 manufacturing/distribution-related workers within one mile and the top project had 1,500 manufacturing/distribution-related workers, this applicant would receive (1,000/1,500)*30 points or 20 points.

The applicant with the highest number of post-secondary students will receive 18 points. Remaining projects will receive a proportionate share of the 18 points. For example, if the application being scored had 1,000 students within one mile and the top project had 1,500 students, this applicant would receive (1,000/1,500)*18 points or 12 points.

The scorer will assess if the applicant would score highest with the total employment part of the measure, the manufacturing/distribution employment part of the measure, or the education part of the measure and give the applicant the highest of the three scores out of a maximum of 30 points.

Note: Due to the use of multiple sub-measures, two applicants can receive the full 30 points.

C. MEASURE: This measure relies on the results in the Regional Truck Corridor Study, which prioritized all principal and minor arterials based on truck volume, truck percentage of total traffic, proximity to freight industry clusters, and proximity to regional freight terminals. The truck corridors were grouped into tiers 1, 2, and 3, in order of priority. Use the 2021 Updated Regional Truck Corridors tiers to respond to this measure: 2021 Updated Regional Truck Corridors. (65 points)

Use the final study report for this measure:

RESPONSE (Select one for your project, based on the <u>updated 2021</u> Regional Truck Corridors Study):

- Along Tier 1: ☐ Miles (to the nearest 0.1 miles): (65 points)
 Along Tier 2: ☐ Miles (to the nearest 0.1 miles): (60 points)
 Along Tier 3: ☐ Miles (to the nearest 0.1 miles) (55 points)
- The project is located on either a Tier 1, Tier 2, or Tier 3 corridor: ☐ (65 Points) Miles (to the nearest 0.1 miles):

Bridge Rehabilitation/Replacement

- The project provides a direct and immediate connection (i.e., intersects) with either a Tier 1, Tier 2, or Tier 3 corridor: □ (10 Points)
- The project is not located on a Tier 1, Tier 2, or Tier 3 corridor: □ (0 Points)

SCORING GUIDANCE (65 Points)

The scorer will assign points based on which of the scores applies.

If no applicant is along Tier 1, the top-scoring application(s) will be adjusted to 65 points, with the others adjusted proportionately.

Note that multiple applicants can score the maximum point allotment.

2. Usage (130 Points)

This criterion quantifies the project's potential impact by measuring the current daily person throughput and future vehicular traffic that will be served by the project. These roadway users directly benefit from the project improvements on the A-minor arterial or non-freeway principal arterial.

- A. **MEASURE**: Metropolitan Council staff will calculate the current daily person throughput at one location on the A-minor arterial or non-freeway principal arterial bridge using the current average annual daily traffic (AADT) volume and average annual ridership. The applicant must identify the location along the project length and provide the current AADT volume from the *MnDOT Traffic Mapping Application*. *MnDOT 50-series maps* (select Twin Cities Metro Area Street Series under Traffic Volume (AADT)). Due to the potential timing issues with when a traffic count was taken relative to the COVID-19 pandemic (and resulting drop in traffic volumes), applicants may also use a historic AADT volume or take their own count, assuming the methodology is consistent with MnDOT's methodology. Reference the "Transit Connections" map for transit routes along the project. Ridership data will be provided by the Metropolitan Council staff, if public transit is currently provided on the project length.
 - Current Daily Person Throughput = (current average annual daily traffic volume x 1.30 vehicle occupancy) + average annual daily transit ridership (2019)

RESPONSE:

•	Location:
•	Current AADT volume:
•	Existing Transit Routes on the Project:
•	Upload the "Transit Connections" map.

SCORING GUIDANCE (100 Points)

The applicant with highest current daily person throughput will receive the full points for the measure. Remaining projects will receive a proportionate share of the full. For example, if the application being scored had a daily person throughput of 1,000 people and the top project had a daily person throughput of 1,500 people, this applicant would receive (1,000/1,500)*100 points or 67 points.

B. **MEASURE**: Provide the forecast (2040) average daily traffic volume at the same location on the A-minor arterial or non-freeway principal arterial bridge, as identified in the previous measure. The applicant may choose to use a county or city travel demand model based on the

Bridge Rehabilitation/Replacement

Metropolitan Council model to identify the forecast (2040) average daily traffic volume or have Metropolitan Council staff determine the forecast volume using the Metropolitan Council model and project location. Respond as appropriate to the use of one type of forecast model. (30 points)

RESPONSE:

- Use Metropolitan Council model to determine forecast (2040) ADT volume □
- METC Staff-Forecast (2040) ADT volume □

OR

RESPONSE:

- Identify the approved county or city travel demand model to determine forecast (2040) ADT volume□
- Forecast (2040) ADT volume : _____

SCORING GUIDANCE (30 Points)

The applicant with the highest forecast (2040) ADT volume will receive the full points for the measure. Remaining projects will receive a proportionate share of the full points. For example, if the application being scored had a daily forecast of 28,000 vehicles and the top project had a daily forecast of 32,000 vehicles, this applicant would receive (28,000/32,000)*30 points or 26 points.

3. Equity and Affordable Housing Performance (100 Points)

This criterion addresses the <u>Council's role in advancing equity Council's role in advancing equity provides</u> by examining how a project directly <u>provides</u> benefits to, or impacts (<u>positively positive</u> and <u>negatively</u>) <u>Black, Indigenous, and People of Color (BIPOC) populations, negative</u>) low-income populations, people <u>of color, people</u> with disabilities, youth, <u>and</u> older adults, <u>and residents of affordable housing</u>. The criterion evaluates whether the applicant engaged these populations to identify transportation needs and potential solutions and how the project will address these identified needs. The criterion also evaluates a community's overall efforts to implement affordable housing and how the project improves multimodal access to affordable housing-<u>residents</u>.

- A. MEASURE: Socio-Economic Equity
- A. Sub-measure: Equity Population Engagement (0 to 3020 points). This measure is a qualitative scoring measure.

): A successful project is one that is the result of active engagement of Black, Indigenous, and People of Color populations, low-income populations, people of color, persons with disabilities, youth, and older adults, and residents in affordable housing. Engagement should occur prior to and during projecta project's development, with the intent to provide direct benefits to, or solve, an expressed transportation issue, while also limiting and mitigating any negative impacts.

i. _-Describe and map the location of any Black, Indigenous, and People of Color populations, low-income populations, people of color, disabled populations, youth, or older adults within a ½ mile of the proposed project. -Describe how these populations relate to regional context. Location of affordable housing will be addressed in Measure C.

- <u>ii.</u> Describe how Black, Indigenous, and People of Color populations, low-income populations, persons with disabilities, youth, older adults, and residents in affordable housing specific populations were engaged-and, whether through community planning efforts, project needs identification, or during the project development process.
- iii. Describe the progression of engagement activities in this project. A full response should answer these questions:
 - 1. What Describe what engagement methods and tools were used?
 - 2. How did you engage and how the input from these groups is reflected in the project's purpose and need and design. Elements of quality engagement include: outreach and engagement to specific communities and populations that are likely to be directly impacted by the project?
 - 3. What; techniques did you use to reach out to populations traditionally not involved in community engagement related to transportation projects?
 - 4. How were the project's purpose; feedback from these populations identifying potential positive and need identified?
 - <u>5. How was negative elements of the community engaged as the proposed project was developed and designed?</u>
 - 6. How did you provide multiple opportunities for of Black, Indigenous, and People of Color populations, low-income populations, persons with disabilities, youth, older adults, and residents in affordable housing to engage at different points of project development?
 - 7. How didthrough engagement influence the project plans or, study recommendations?

 How did you share back findings with community and re-engage to assess responsiveness of these changes?
 - 1.8. , or plans that provide feedback from populations that may be impacted by the proposed project. If applicable_relevant, describe how will NEPA or Title VI regulations will guide engagement activities?

(Limit <u>2,800</u> 1,400 characters; approximately <u>400</u> 200 words):	

SCORING GUIDANCE (0 to 30 Points)

Each application will be qualitatively scored based on the available points and will receive the number of points awarded.

B. <u>MEASURESub-measure</u>: Equity Population Benefits and Impacts (0 to <u>4030</u> points). This <u>measure</u>): A successful project is <u>a qualitative scoring measure</u>.

Successful projects are one that has been designed to provide direct benefits to Black, Indigenous, and People of Color populations, low-income populations, people of color, persons with disabilities, youth, and older adults. -All projects must mitigate potential negative benefits as required under federal law.- Projects that are designed to provide benefits go beyond the mitigation requirement to proactively provide transportation benefits and solve transportation issues experienced by Equity populations. Benefits to residents of affordable housing are addressed in Measure C.

(0 to 30 points) Describe the project's benefits to <u>Black, Indigenous, and People of Color populations, low-income populations, people of color, children, people with disabilities, youth, and older adults. Benefits could relate to:</u>

- pedestrian and bicycle safety improvements;
- -public health benefits;
- -direct access improvements for residents or improved access to destinations such as
 jobs, school, health care, or other; or other; travel time improvements; gap closures; new
 transportation services or modal options, leveraging of other beneficial projects and
 investments; and/or community connection and cohesion improvements. Note that this is
 not an exhaustive list.

(Limit 2,800 characters; approximately 400 words):

- travel time improvements;
- gap closures;
- new transportation services or modal options;
- leveraging of other beneficial projects and investments;
- and/or community connection and cohesion improvements.

This is not an exhaustive list. A full response will support the benefits claimed, identify benefits specific (-10 to Equity populations residing or engaged in activities near the project area, identify benefits addressing a transportation issue affecting Equity populations specifically identified through engagement, and substantiate benefits with data.

Acknowledge and describe 0 points) Describe any negative project impacts to Black, Indigenous, and People of Color populations, low-income populations, people of color, children, people with disabilities, youth, and older adults. Describe created by the project, along with measures that will be taken to mitigate these them. Negative impacts. Unidentified or unmitigated negative impacts may that are not adequately mitigated can result in a reduction in points.

(Limit 2,800 characters; approximately 400 words):			

Below is a list of potential negative impacts. This Note that this is not an exhaustive list.

- Increased difficulty in street crossing caused by increased roadway width, increased traffic speed, wider turning radii, or other elements that negatively impact pedestrian access.
- Increased noise.
- Decreased pedestrian access through sidewalk removal / narrowing, placement of barriers along the walking path, increase in auto-oriented curb cuts, etc.
- Project elements that are detrimental to location-based air quality by increasing stop/start
 activity at intersections, creating vehicle idling areas, directing an increased number of
 vehicles to a particular point, etc.

- Increased speed and/or "cut-through" traffic.
- Removed or diminished safe bicycle access.
- Inclusion of some other barrier to access to jobs and other destinations.

(Limit 2,800 characters; approximately 400 words):	

SCORING GUIDANCE (0 to 40 Points)

Each application will be qualitatively scored based on the available points and will receive the number of points awarded.

- B. <u>MEASURE</u>: Affordable Housing Access (0 to 30 points). Displacement of residents and businesses.
- C. Mitigation of temporary construction/implementation impacts such as dust; noise; reduced access for travelers and to businesses; disruption of utilities; and eliminated street crossings.
- D. Other
- C. Sub-measure: Bonus Points (0 to This measure is a qualitative scoring measure.

Describe any affordable housing developments—existing, under construction, or planned—within ½ mile of the proposed project. The applicant should note the number of existing subsidized units, which will be provided on the Socio-Economic Conditions map. Applicants can also describe other types of affordable housing (e.g., naturally-occurring affordable housing, manufactured housing) and under construction or planned affordable housing that is within a half mile of the project. If applicable, the applicant can provide self-generated PDF maps to support these additions. Applicants are encouraged to provide a self-generated PDF map describing how a project connects affordable housing residents to destinations (e.g., childcare, grocery stores, schools, places of worship).

Describe the project's benefits to current and future affordable housing residents within ½ mile of the project. Benefits must relate to affordable housing residents. Examples may include:

- specific direct access improvements for residents
- improved access to destinations such as jobs, school, health care or other;
- new transportation services or modal options;
- and/or community connection and cohesion improvements.

This is not an exhaustive list. Since residents of affordable housing are more likely not to own a private vehicle, higher points will be provided to roadway projects that include other multimodal access improvements. A full response will support the benefits claimed, identify benefits specific to residents of affordable housing, identify benefits addressing a transportation issue affecting residents of affordable housing specifically identified through engagement, and substantiate benefits with data.

(Limit 2,800 characters; approximately 400 words):	

SCORING GUIDANCE (0 to 30 points)

The project that best provides meaningful improvements to access to affordable housing units will receive the full 30 points. Multiple projects may receive the highest possible score of 30 points based on this assessment. Remaining projects will receive a share of the full points at the scorer's discretion.

E.D. BONUS POINTS (0 TO 25 POINTS ABOVE THE TOTAL CRITERION

POINTS): points) Those projects that score at least 80% of the maximum total points available through Measures A, B, sub-measures 1 and C2 will be awarded bonus points based on the geographic location of the project. These points will be assigned as follows, based on the highest-scoring geography the project contacts:

- 25 points to projects within an Area of Concentrated Poverty
- <u>1520</u> points to projects within census tracts with the percent of population in poverty or population of color above the regional average percent
- 10 points for all other areas

Upload the "Socio-Economic Conditions" map used for this measure.

RESPONSE (Select one, based on the "Socio-Economic Conditions" map):

- Project is located in an Area of Concentrated Poverty: □
- Project's census tracts are above the regional average for population in poverty or population of color: □
- Project located in a census tract that is below the regional average for population in poverty or populations of color: □

SCORING GUIDANCE (<u>0 to 25</u>50 Points)

Each application will be qualitatively scored based on the available points for each measure and will receive the number of points awarded. If the applicant receives at least 80% of the available points in Measures A, B, and C (, i.e.g., 80, 40 points for the Roadway applications), the project will receive Bonus points as described under sub-measure 3. If an applicant qualifies for Bonus points it maywill result in an a Socio-Economic Equity and Affordable Housing score of more than the total points available.

F. **MEASURE**: Projects will be scored based on two housing measures: 1. the 2019 Housing Performance Score for the city or township in which the project is located (40 points) and 2. the project's connection to affordable housing (10 points) as described below.

Part 1 (40 points): Housing Performance Score

A city or township's housing performance score is calculated annually by the Metropolitan Council using data from four categories: new affordable or mixed-income housing completed in

the last ten years; preservation projects completed in the last seven years and/or substantial rehabilitation projects completed in the last three years; housing program participation and production, and housing policies and ordinances; and characteristics of the existing housing stock. Data for the housing performance scores are updated each year by the Council, and the city or township is provided with an opportunity to review and revise the information

Council staff will use the most current housing score for each city or township. If the project is located in more than one jurisdiction, the points will be awarded based on a weighted average using length or population of the project in each jurisdiction. For stand-alone intersection, bridge, underpass, and interchange projects, a one-mile radius-buffer will be drawn around the project. If the radius-buffer enters more than one jurisdiction, the points will be awarded based on the proportionate population of the Census blocks in each jurisdiction that are all or partially located in the area within the one-mile radius-buffer. If a project is located in a city or township with no allocation of affordable housing need (either there is no forecasted household growth or the area does not have land to support sewered development), the project will not be disadvantaged by this measure and the project's total score will be adjusted during scoring to remove this scoring measure.

RESPONSE:

	v/Townshii	
Oit	y/ r o wrioin	γ

- Length of Segment (For stand-alone projects, enter population from Regional Economy map) within each City/Township:
- Percent of segments within each City/Township:

Part 2 (10 points): Affordable Housing Access

This measure is a qualitative scoring measure. Describe and map any affordable housing developments—planned, under construction or existing, within ½ mile of the proposed project. The applicant should note the development stage, number of units, number of bedrooms per unit, and level of affordability using 2019 affordability limits. Also note whether the affordability is guaranteed through funding restrictions (i.e. LIHTC, 4d) or is unsubsidized, if housing choice vouchers are/will be accepted, and if there is a fair housing marketing plan required or in place.

Describe how the proposed project will improve or impact access for residents of the affordable housing locations within ½ mile of the project. This should include a description of improved access by all modes, automobiles, transit, bicycle and pedestrian access. Since residents of affordable housing are more likely not to own a private vehicle, higher points will be provided to roadway projects that include other multimodal access improvements.

RESPONSE:

(Limit 2,100 characters; approximately 300 words):

4. Infrastructure Condition (400 Points)

This criterion will assess the age and condition of the bridge facility being improved. Bridge improvement investments should focus on the higher needs of unsafe facilities. If there are two separate spans, then the applicant should take the average bridge inventory condition rating of the two spans.

A.	MEASURE: Identify the lowest National Bridge Inventory condition rating among Deck,
	Superstructure, and Substructure from the most recent Structure Inventory Report. Attach the
	report to the application.

R	ES	P	0	N	9	F١

)	Lowest National Bridge Inventory Condition Rating:
	o Deck Rating:
	 Superstructure Rating:
	Substructure Rating:
	Channel Rating:
	o Culvert Rating:

Upload Structure Inventory Report.

SCORING GUIDANCE (300 Points)

The lowest National Bridge Inventory (NBI) Condition Rating among Deck, Superstructure, and Substructure will be used as the NBI rating. The ratings will be scored as follows:

Rating of 3 or lower: 300 points

Rating of 4: 250 points Rating of 5: 150 points Rating of 6: 100 points

B. **MEASURE**: Identify whether the bridge is posted for load restrictions.

RESPONSE: (Check box if the bridge is load-posted):

• Load-Posted (Check box if the bridge is load-posted): □

SCORING GUIDANCE (100 Points)

Applicants will receive the points shown depending on whether the bridge is load-posted. The applicant can only score 0 or 100 points for this measure.

5. Multimodal Elements and Connections (100 Points)

This criterion measures how the project improves the travel experience, safety, and security for other modes of transportation and addresses the safe integration of these modes. The Transportation Policy Plan requires that explicit consideration of all users of the transportation system be considered in the planning and scoping phase of roadway projects.

- A. **MEASURE**: Describe how the project positively affects the multimodal system.
 - Discuss any bicycle, pedestrian, or transit elements that are included as part of the project and how they improve the travel experience, safety, and security for users of these modes. Applicants should make sure that new multimodal elements described in the response are accounted for as part of the cost estimate form earlier in the application. Applicants should note if there is no transit service in the project area and identify supporting studies or plans

- that address why a mode may not be incorporated in the project (e.g., a bicycle system plan that locates bikeway facilities on a lower-volume parallel route).
- Describe how the proposed multimodal improvements positively affect identified alignments in the Regional Bicycle Transportation Network (RBTN) or along a regional trail, if applicable.
- Describe how the proposed multimodal improvements either provide a new, or improve an
 existing Major River Bicycle Barrier Crossing (MRBBC) as defined in the 2040
 Transportation Policy Plan (TPP) or how they provide a new or improved crossing of a
 Regional Bicycle Barrier with respect to the tiered Regional Bicycle Barrier Crossing
 Improvement Areas as defined in the TPP and Technical Addendum to the Regional Bicycle
 Barriers Study (May 2019), if applicable.
- Discuss the existing bicycle, pedestrian, and transit connections and how the project enhances these connections.
- Discuss whether the project implements specific locations identified as being deficient in a completed ADA Transition Plan.

RESPONSE: (Limit 2,800 characters; approximately 400 words):

SCORING GUIDANCE (100 Points)

The project that most positively affects the multimodal will receive the full points. Remaining projects will receive a share of the full points at the scorer's discretion. The project score will be based on the quality of the improvements, as opposed to being based solely on the number of modes addressed. Points can be earned for incorporating multimodal project elements, positively affecting identified alignments in the Regional Bicycle Transportation Network (RBTN), regional trail, Major River Bicycle Barrier Crossing, or Regional Bicycle Barrier, or for making connections with existing multimodal systems, or helping to implement an ADA Transition Plan. Projects do not need all of these elements to be awarded all of the points. Multimodal elements for rural roadway projects may include wider shoulders that will be used by bicyclists and pedestrians.

6. Risk Assessment (75 Points)

This criterion measures the number of risks associated with successfully building the project. High-risk applications increase the likelihood that projects will withdraw at a later date. If this happens, the region is forced to reallocate the federal funds in a short amount of time or return them to the US Department of Transportation. These risks are outlined in the checklist in the required Risk Assessment.

A. **MEASURE**: Applications involving construction must complete the Risk Assessment. This checklist includes activities completed to-date, as well as an assessment of risks (e.g., right-of-way acquisition, proximity to historic properties, etc.).

RESPONSE: (Complete Risk Assessment):

Please check those that apply and fill in anticipated completion dates for all projects, except for nNew/expanded transit service projects will receive full credit for items 2-5 but must fill out item 1. or tTransit vehicle purchases will receive full credit.

1. Public Involvement (20 Percent of Points)

Bridge Rehabilitation/Replacement

Projects that have been through a public process with residents and other interested public entities are more likely than others to be successful. The project applicant must indicate that events and/or targeted outreach (e.g., surveys and other web-based input) were held to help identify the transportation problem, how the potential solution was selected instead of other options, and the public involvement completed to date on the project. The focus of this section is on the opportunity for public input as opposed to the quality of input. NOTE: A written response is required and failure to respond will result in zero points.

		meetings and			
List Dates o	- 111031 100011	moonings and	roatroaorra	peomo to truo	project.

00	curre	(s)). If a MnDOT trunk highway is impacted, approval by MnDOT must have to receive full points A PDF of the layout must be attached along with letters ch jurisdiction to receive points.
st la	reetsc yout is	A layout does not apply (signal replacement/signal timing, stand-alone aping, minor intersection improvements). Applicants that are not certain whether a required should contact Colleen Brown at MnDOT Metro State Aid – prown@state.mn.us.
<u>A</u> p jui Pl	oprove risdicti	For projects where MnDOT trunk highways are impacted and a MnDOT Staff and layout is required. Layout approved by the applicant and all impacted local ons (i.e., cities/counties), and layout review and approval by MnDOT is pending. A the layout must be attached along with letters from each jurisdiction to receive
		Layout completed but not approved by all jurisdictions. A PDF of the layout must ched to receive points.
		Layout has been started but is not complete. A PDF of the layout must be d to receive points.
0%	% □ L	ayout has not been started
3. Ar	nticipa	ted date or date of completion:
4. <u>3.</u>	Rev	iew of Section 106 Historic Resources (15 Percent of Points)
100%		No known historic properties eligible for or listed in the National Register of Historic Places are located in the project area, and project is not located on an identified historic bridge
100%		There are historical/archeological properties present but determination of "no historic properties affected" is anticipated.
80%		Historic/archeological property impacted; determination of "no adverse effect" anticipated
40%		Historic/archeological property impacted; determination of "adverse effect" anticipated
0%		Unsure if there are any historic/archaeological properties in the project area.
Proje	ct is lo	cated on an identified historic bridge:
	00% 🗌	nt-of-Way (25 Percent of Points) Right-of-way, permanent or temporary easements, and MnDOT agreement/limited- nit either not required or all have been acquired
		Right-of-way, permanent or temporary easements, <u>and/or MnDOT</u> ent/limited-use <u>permit</u> required, <u>-</u> plat, legal descriptions, or official map complete

Bridge Rehabilitation/Replacement

		Right-of-way, permanent or te nent/limited-use permit required		<u>MnDOT</u>
		Right-of-way, permanent or ten mit required , parcels not all i		InDOT agreement/limited-
	Anticipa	ated date or date of acquisition		
6. 5	Rai	Iroad Involvement (15 Percer	nt of Points)	
100	0%	No railroad involvement on p (include signature page, if ap		ay agreement is executed
50°	% 🗌	Railroad Right-of-Way Agree	ment required; negotiations	have begun
0%		Railroad Right-of-Way Agree	ment required; negotiations	have not begun.
An	ticipated	I date or date of executed Agre	ement	
SCORING	GUIDA	NCE (75 Points)		
receive the points. For	e full poi exampl	the most points on the Risk As nts for the measure. Remaining le, if the application being score ceive (40/70)*75 points or 43 p	g projects will receive a prope ed had 40 points and the top	ortionate share of the full
This criteri including rawarded or Program, I	on will a noise wa other out Minneso	rveness (100 Points) assess the project's cost effective and total points awarded in side, competitive funding (e.g., at a Highway Freight Program), projecting measure by the amounts	the previous six criteria. If a state bonding, Transportatio project sponsors may reduce	a project has been on Economic Development to the total project cost for
Co	uncil sta	: This measure will calculate the firm will divide the number of poir t (not including noise walls).		
•		fectiveness = total number of p cost (not including noise walls)		iteria/total TAB-eligible
		E (This measure will be calcularly the Scoring Committee):	ated after the scores for the o	other measures are
•	calculat	,	Cost Form):	_ (automatically
•		mount of Noise Walls: mount of any outside, competit	 :ive funding (attach documen	tation of award):
•	Points /	 Awarded in Previous Criteria: _	(entered by Metropolitar	า Council staff)

SCORING GUIDANCE (100 Points)

The applicant with the most points (i.e., the benefits) per dollar will receive the full points for the measure. Remaining projects will receive a proportionate share of the full points. For example, if the top project received .0005 points per dollar and the application being scored received .00025 points per dollar, this applicant would receive (.00025/.0005)*100 points or 50 points.

The scorer for this measure will also complete a reasonableness check of the total project cost that is used for this measure. The scorer may follow up with the applicant to clarify any questions. Up to 50 percent of points awarded for this measure can be deducted if the scorer does not believe that the cost estimate is reasonable.

TOTAL: 1,100 POINTS

Transit Expansion

Prioritizing Criteria and Measures

September 15, 2021

Purpose: To fund transit projects that provide new or expanded transit service/facilities with the intent of attracting new transit riders to the system and reducing emissions.

Definition: A transit project that provides new or expanded transit service/facilities with the intent of attracting new transit riders to the system. Expansion projects may also benefit existing or future riders, but the projects will be scored primarily on the ability to attract new riders. Routine facility maintenance and upkeep and fleet replacement is not eligible. Projects that deliver elements of a new arterial bus rapid transit (BRT) line are not eligible, although projects that benefit a wide range of services and users that includes arterial BRT lines may be eligible. If a project includes both expansion and modernization elements, it is the applicant's discretion to choose which application category the project would best fit. However, an application can be disqualified if it is submitted to the wrong category. It is suggested that applicants contact Council staff for consultation before the application deadline to determine eligibility.

Applications in the Transit Expansion category cannot include the reinstation of service to routes that were reduced or suspended as a result of the COVID-19 pandemic. Transit Expansion projects must be proposing expanded service beyond what existed prior to March 2020 service changes.

Examples of Transit Expansion Projects:

- Operating funds for new or expanded transit service
- Transit vehicles for new or expanded service
- Customer facilities along a route for new or expanded service, new transit centers or stations
- Park-and-ride facilities or expansions
- Highway BRT and Dedicated Guideway BRT

Scoring:

Criteri	a and Measures	Points	% of Total Points
1.	Role in the Regional Transportation System and Economy	100	9%
	Measure A – Connection to jobs and educational institutions	50	
	Measure B – Average number of weekday transit trips connected to the project	50	
2.	Usage	350	32%
	Measure A – New annual riders	350	
3.	Equity and Affordable Housing Performance	200	18%
	Measure A – Benefits and outreach to disadvantaged populations Engagement	<u>6</u> 150	
	Measure B – Equity population benefits and impacts	<u>80</u>	
	Measure B – Housing Performance Score/ aAffordable housing connectionaccess	<u>6</u> 50	

Criteria and	Points	% of Total Points	
4. Emis	ssions Reduction	200	18%
Meas	sure A – Total emissions reduced	200	
5. Mult	imodal Elements and Existing Connections	100	9%
	sure A – Bicycle and pedestrian elements of the project and ections	100	
6. Risk	Assessment	50	5%
Meas	sure A – Risk Assessment Form	50	
7. Cost	Effectiveness	100	9%
Meas cost)	sure A – Cost effectiveness (total points awarded/total project	100	
Total		1,100	

1. Role in the Regional Transportation System and Economy (100 Points)

This criterion measures the regional significance of the project, including the project's connections to jobs and post-secondary educational institutions (as defined in Thrive MSP 2040) and the project's ability to provide regional transit system connections (measured through the number of connecting, weekday transit trips).

A. **MEASURE**: Reference the "Population/Employment" map generated at the beginning of the application process. Report the existing employment and educational institution enrollment within 1/4 mile of the project's bus stops or within 1/2 mile of the project's transitway stations. Existing employment will be measured by summing the employment located in the census blocks that intersect the 1/4-mile or 1/2-mile buffers. Enrollment at public and private post-secondary institutions will also be measured. Applications for projects that include "last mile" service provided by employers or educational institutions can get credit for the employment and enrollment, respectively, if a commitment letter is provided guaranteeing service for three years. (50 Points)

RESPONSE: (Data from the "Population/Employment" map):

Existing Employment within ¼ (bus stop) or ½ mile (transitway station) buffer:
Existing Post-Secondary Enrollment within ¼ (bus stop) or ½ mile transitway station)
huffer

- Existing Employment outside of the ¼- or ½ mile buffer to be served by shuttle service (Letter of commitment required):_____
- Existing Post-Secondary Enrollment outside of the ½- or ½ mile buffer to be served by shuttle service (Letter of commitment required):

EXPLANATION of last-mile service, if necessary (Limit 1,400 characters; approximately 200 words):

Upload the "Population/Employment" map used for this measure.

SCORING GUIDANCE (50 Points)

The applicant with the highest combined total employment and post-secondary education enrollment will receive the full points for this measure. Remaining projects will receive a proportionate share of the full points. For example, if the application being scored had 1,000 workers/students within 1/4 mile and the top project had 1,500 workers/students, this applicant would receive (1,000/1,500)*50 points or 33 points. Using the Metropolitan Council model, all Census blocks that are included within or intersect the buffer area around the project will be included in the analysis.

B. **MEASURE**: Reference the "Transit Connections" map generated at the beginning of the application process. List the transit routes directly connected to the project to help determine the average weekday transit trips these connecting routes provide, as depicted on the "Transit Connections" map. Metropolitan Council staff will provide the average number of weekday trips for each connecting transit route.

Connections to planned transitway stations should be separately cited. Any transitway connection is worth 15 points.

RESPONSE: (Data from the "Transit Connections" map):

- Existing transit routes directly connected to the project: (35 Points)
- Planned transitways directly connected to the project (mode and alignment determined and identified in the Current Revenue Scenario of the 2040 TPP): (15 Points)

Upload the "Transit Connections" map used for this measure.

Note: Transitways offer travel time advantages for transit vehicles, improve transit service reliability, and increase the convenience and attractiveness of transit service. Transitways are defined in the 2040 Transportation Policy Plan to include commuter rail, light rail, bus rapid transit (dedicated, highway, and arterial), and modern streetcar. Eligible transitway projects are those that have a mode and alignment identified in the Current Revenue Scenario of the 2040 Transportation Policy Plan.

If the project includes construction of a park-and-ride facility, employment and eligible educational institutions only include those directly connected by the transit routes exiting the facility.

SCORING GUIDANCE (50 Points)

The applicant with route connections having the highest number of weekday trips will receive the full points. To account for the impacts of the COVID-19 pandemic while still recognizing the resiliency of certain routes through 2020, average weekday trips will be based on a weighted average of 2019 and 2020 trips. The weighted average will be based on the following formula:

(Average 2019 Weekday Trips x 0.75) + (Average 2020 Weekday Trips x 0.25)

Remaining projects will receive a proportionate share of the full points. For example, if the application being scored had connecting <u>ridershipservice</u> of 100 trips and the top project had 150 trips, this applicant would receive (100/150)*35 points or 23 points.

Any project with a connection to a planned transitway station should be awarded 15 points.

After each of the above scores are tabulated the top total score will be adjusted to 50 with all other projects adjusted proportionately. For example, if the top application scored 28 points, it would be adjusted to 50. A project that scored 19 points would be awarded (19/28)*50, or 34 points.

2. Usage (350 Points)

This criterion quantifies the project's impact by estimating the annual new transit ridership of the project.

A. **MEASURE**: This measure will calculate the project's new riders. Based on the service type, estimate and provide the new annual transit ridership that is produced by the new project in the third year of service. (350 points)

Note: Up until two weeks prior to the application due date, applicants will be able to submit their projections to Council staff, who will advise whether the projections need to be corrected. This optional review, or lack thereof, will be made available to the scorer of this criterion. Applicants who plan to use an alternative ridership estimation methodology are strongly encouraged to do this to avoid risking a deduction in their score.

Select the service type and provide the annual transit ridership, based on the methodology listed below.

Park-and-Rides and Express Routes Projects to Minneapolis and St. Paul Only:

Use a technically sound forecast methodology to estimate the third year of ridership. The
ridership estimate should be include only new transit users and should exclude transit riders
that shift from an existing facility or service. Applicants must clearly describe the
methodology and assumptions used to estimate annual ridership.

The Metropolitan Council has developed a park-and-ride demand estimation model that provides technical data on potential new park-and-ride locations that can be a source of data for new or expanded park-and-ride projects. The data should still be reviewed for reasonableness when including in any application.

Note: Any Express routes not going to these downtown areas should follow the peer route methodology described in the "For Urban and Suburban Local Routes and Suburb-to-Suburb Express Routes Only" section.

Transitways Projects Only:

Use most recent forecast data (current or opening year and 2040) to estimate ridership for
the third year of service. Forecast data for the transitway must be derived from a study or
plan that uses data approved by Metropolitan Council staff. This includes the most up-todate estimates from plans that have been already adopted. Describe the study or plan
where the ridership is derived from and where the documentation can be found (provide
weblinks, if available).

Note: Transitways offer travel time advantages for transit vehicles, improve transit service reliability, and increase the convenience and attractiveness of transit service. Transitways are defined in the 2040 Transportation Policy Plan to include commuter rail; light rail; highway, dedicated, and arterial bus rapid transit; and modern streetcar. Eligible transitway

projects are those included in either funding scenarios in the 2040 Transportation Policy Plan and that have a mode and alignment identified through a local process.

Urban and Suburban Local Routes and Suburb-to-Suburb Express Routes Only:

• Use peer routes that are currently in service to develop a ridership estimate for the third year of service. Applicants must use the most recent annual ridership figures that are available. To account for impacts of the COVID-19 pandemic while still recognizing the resiliency of certain routes through 2020, applicants will use their best judgement to choose annual ridership figures from 2019 or 2020. The year chosen should be appropriate to the proposed service. To select the peer routes, the applicant should identify routes in the same transit market area (as defined in the 2040 Transportation Policy Plan), or routes that serve locations with similar development patterns. Applicants must use the average passengers per service hour of at least three peer routes to apply a rate of ridership for the proposed service project. The route proposed for expansion and all three routes must use the same year's annual ridership. Additionally, describe how a peer route was selected in the response and any assumptions used. The applicant must also explain why they chose a given year for their forecast.

RESPONSE:

•	Service Type:
•	New Annual Ridership (Integer Only):
•	Assumptions Used (Limit 2,800 characters; approximately 400 words):
•	Describe Methodology: How Park-and-Ride and Express Route Projections were
	calculated, which Urban and Suburban Local Route(s) were selected, and how the third year

SCORING GUIDANCE (350 Points)

The applicant with the highest new annual ridership will receive the full points. Remaining projects will receive a proportionate share of the full points. For example, if the application being scored had ridership of 1,000,000 riders and the top project had a ridership of 1,500,000 riders, this applicant would receive (1,000,000/1,500,000)*350 points or 233 points.

of service was estimated (Limit 2,800 characters; approximately 400 words):

For urban and suburban local bus service and suburb-to-suburb express service, applicants should use peer routes from the same Transportation Policy Plan market area or peer routes that serve locations with similar development patterns. Points are scored based on sound methodology and clear relationship to the peer routes.

For all service types, up to 100 percent of points can be deducted if the applicant provides no methodology. If a methodology is provided, then points should only be deducted if the estimation methodology is not sound.

3. Equity and Affordable Housing Performance (200 Points)

This criterion addresses the <u>Council's role in advancing equity</u> by examining how a project directly <u>provides</u>-benefits to, or impacts (<u>positivelypositive</u> and <u>negatively</u>) <u>Black, Indigenous, and People of Color (BIPOC) populations, negative</u>) low-income populations, people <u>of color, people</u>-with disabilities, youth, <u>older adults, and residents of affordable housing and the elderly</u>. The criterion evaluates whether the applicant engaged these populations to identify transportation needs and potential solutions and how the project will address these identified needs. The criterion also

evaluates a community's overall efforts to implement affordable housing and how the project improves multimodal access to affordable housing residents.

- A. MEASURE: Socio-Economic Equity
- A. <u>Sub-measure</u>: Equity Population Engagement (0 to 60 points). This measure is a qualitative scoring measure.
 -): A successful project is one that is the result of active engagement of Black, Indigenous, and People of Color populations, low-income populations, people of color, persons with disabilities, youth, older adults, and residents in affordable housing, and the elderly. Engagement should occur prior to and during projecta project's development, with the intent to provide direct benefits to, or solve, an expressed transportation issue, while also limiting and mitigating any negative impacts.
 - i. _-Describe and map the location of any Black, Indigenous, and People of Color populations, low-income populations, people of color, disabled populations, youth, or older adults the elderly within a ½ mile of the proposed project. -Describe how these populations relate to regional context. Location of affordable housing will be addressed in Measure C.
 - <u>ii.</u> Describe how Black, Indigenous, and People of Color populations, low-income populations, persons with disabilities, youth, older adults, and residents in affordable housing specific populations were engaged and provided outreach to, whether through community planning efforts, project needs identification, or during the project development process.
 - iii. Describe the progression of engagement activities in this project. A full response should answer these questions:
 - 1. What Describe what engagement methods and tools were used?
 - 2. How did you engage and how the input is reflected in the projects' purpose and need and design. Elements of quality engagement include: outreach and engagement to specific communities and populations that are likely to be directly impacted by the project?
 - 3. What; techniques did you use to reach-out to populations traditionally not involved in community engagement related to transportation projects?
 - 4. How were the project's purpose and need identified?
 - 5. How was the community engaged as the project was developed and designed?
 - 6. How did you provide multiple opportunities for of Black, Indigenous,; feedback from these populations identifying potential positive and People of Color populations, low-income populations, persons with disabilities, youth, older adults, and residents in affordable housing to engage at different points of project development?
 - 7. How did engagement influence the project plans or negative elements of the proposed project through engagement, study recommendations? How did you share back findings with community and re-engage to assess responsiveness of these changes?
 - 1.8. , or plans that provide feedback from populations that may be impacted by the proposed project. If applicable, relevant, describe how will NEPA or Title VI regulations will guide engagement activities?.

(Limit <u>2,800</u> 1,400 characters; approximately <u>400</u> 200 words):

SCORING GUIDANCE (0 to 60 Points)

Each application will be qualitatively scored based on the available points and will receive the number of points awarded.

B. MEASURESub-measure: Equity Population Benefits and Impacts (0 to 8090 points). This measure): A successful project is a qualitative scoring measure.

Successful projects are one that has been designed to provide direct benefits to Black, Indigenous, and People of Color populations, low-income populations, people of color, persons with disabilities, youth, older adults. and the elderly. All projects must mitigate potential negative benefits as required under federal law. Projects that are designed to provide benefits go beyond the mitigation requirement to proactively provide transportation benefits and solve transportation issues experienced by Equity populations. Benefits to residents of affordable housing are addressed in Measure C.

(0 to 90 points) Describe the project's benefits to Black, Indigenous, and People of Color populations, low-income populations, people of color, children, people with disabilities, youth, and older adults the elderly. Benefits could relate to:

- pedestrian and bicycle safety improvements;
- public health benefits:
- -direct access improvements for residents or improved access to destinations such as
 jobs, school, health care, or other; or other; travel time improvements; gap closures; new
 transportation services or modal options, leveraging of other beneficial projects and
 investments; and/or community connection and cohesion improvements. Note that this is
 not an exhaustive list.

(Limit 2,800 characters; approximately 400 words):

- travel time improvements;
- gap closures;
- new transportation services or modal options;
- leveraging of other beneficial projects and investments;
- and/or community connection and cohesion improvements.

This is not an exhaustive list. A full response will support the benefits claimed, identify benefits specific (-10 to Equity populations residing or engaged in activities near the project area, identify benefits addressing a transportation issue affecting Equity populations specifically identified through engagement, and substantiate benefits with data.

Acknowledge and describe 0 points) Describe any negative project impacts to Black, Indigenous, and People of Color populations, low-income populations, people of color, children, people with disabilities, youth, and older adults. Describe and the elderly created by the project, along with measures that will be taken to mitigate these them. Negative impacts. Unidentified or unmitigated negative impacts may that are not adequately mitigated can result in a reduction in points.

-(Limit 2,800 characters; approximately 400 words):	

Below is a list of potential negative impacts. This Note that this is not an exhaustive list.

- Increased difficulty in street crossing caused by increased roadway width, increased traffic speed, wider turning radii, or other elements that negatively impact pedestrian access.
- Increased noise.
- Decreased pedestrian access through sidewalk removal / narrowing, placement of barriers along the walking path, increase in auto-oriented curb cuts, etc.
- Project elements that are detrimental to location-based air quality by increasing stop/start
 activity at intersections, creating vehicle idling areas, directing an increased number of
 vehicles to a particular point, etc.
- Increased speed and/or "cut-through" traffic.
- Removed or diminished safe bicycle access.
- Inclusion of some other barrier to access to jobs and other destinations.

(Limit 2,800 characters; approximately 400 words):	

SCORING GUIDANCE (0 to 80 Points)

Each application will be qualitatively scored based on the available points and will receive the number of points awarded.

- B. <u>MEASURE</u>: Affordable Housing Access (0 to 60 points). Displacement of residents and businesses.
- C. Mitigation of temporary construction/implementation impacts such as dust; noise; reduced access for travelers and to businesses; disruption of utilities; and eliminated street crossings.
- D. Other
- C. Sub-measure: Bonus Points (0 to This measure is a qualitative scoring measure.

Describe any affordable housing developments—existing, under construction, or planned—within ½ mile of the proposed project. The applicant should note the number of existing

subsidized units, which will be provided on the Socio-Economic Conditions map. Applicants can also describe other types of affordable housing (e.g., naturally-occurring affordable housing, manufactured housing) and under construction or planned affordable housing that is within a half mile of the project. If applicable, the applicant can provide self-generated PDF maps to support these additions. Applicants are encouraged to provide a self-generated PDF map describing how a project connects affordable housing residents to destinations (e.g., childcare, grocery stores, schools, places of worship).

Describe the project's benefits to current and future affordable housing residents within ½ mile of the project. Benefits must relate to affordable housing residents. Examples may include:

- specific direct access improvements for residents
- improved access to destinations such as jobs, school, health care or other;
- new transportation services or modal options;
- and/or community connection and cohesion improvements.

This is not an exhaustive list. A full response will support the benefits claimed, identify benefits specific to residents of affordable housing, identify benefits addressing a transportation issue affecting residents of affordable housing specifically identified through engagement, and substantiate benefits with data.

(Limit 2,800 characters; approximately 400 words):	
12 mile 21000 on an action of approximation from the rate fr	

SCORING GUIDANCE (0 to 60 Points)

The project that best provides meaningful improvements to access to affordable housing units will receive the full 60 points. Multiple projects may receive the highest possible score of 60 points based on this assessment. Remaining projects will receive a share of the full points at the scorer's discretion.

E.D. BONUS POINTS (0 TO 25 POINTS ABOVE THE TOTAL CRITERION

POINTS): points) Those projects that score at least 80% of the maximum total points available through Measures Measures A, and B, and C will be awarded bonus points based on the geographic location of the project. These points will be assigned as follows, based on the highest-scoring geography the project contacts:

- 25 points to projects within an Area of Concentrated Poverty with 50% or more people of color
- 20 points to projects within an Area of Concentrated Poverty
- 15 points to projects within census tracts with the percent of population in poverty or population of color above the regional average percent
- 10 points for all other areas

Upload the "Socio-Economic Conditions" map used for this measure.

RESPONSE (Select one, based on the "Socio-Economic Conditions" map):

- Project is located in an Area of Concentrated Poverty where 50% or more of residents are people of color (ACP50): □
- Project is located in an Area of Concentrated Poverty: □
- Project's census tracts are above the regional average for population in poverty or population of color: □
- Project located in a census tract that is below the regional average for population in poverty or populations of color, or includes children, people with disabilities, or the elderly: □

SCORING GUIDANCE	(0 to 25150 Points)
-------------------------	---------------------

Each application will be qualitatively scored based on the available points for each measure and will receive the number of points awarded. If the applicant receives at least 80% of the available points in Measures A, B, and C (, i.e.g., 160., 40 points for Transit Expansionthe Roadway applications), the project will receive Bonus points as described under Measure C. If an applicant qualifies for Bonus points it maywill result in an a Socio-Economic Equity and Affordable Housing score of more than the total points available.

F. **MEASURE**: Projects will be scored based on two housing measures: 1. the 2019 Housing Performance Score for the city or township in which the project is located (40 points) and 2. the project's connection to affordable housing (10 points) as described below.

Part 1 (40 points): Housing Performance Score

A city or township's housing performance score is calculated annually by the Metropolitan Council using data from four categories: new affordable or mixed-income housing completed in the last ten years; preservation projects completed in the last seven years and/or substantial rehabilitation projects completed in the last three years; housing program participation and production, and housing policies and ordinances; and characteristics of the existing housing stock. Data for the housing performance scores are updated each year by the Council, and the city or township is provided with an opportunity to review and revise the information

Council staff will use the most current housing score for each city or township. If the project is located in more than one jurisdiction, the points will be awarded based on a weighted average using the number of stops in each jurisdiction. If the project includes express service with no reverse commute trips, the applicant should only report the number of stops and corresponding jurisdictions in which the inbound service originates. If a project is located in a city or township with no allocation of affordable housing need (either there is no forecasted household growth or the area does not have land to support sewered development), the project will not be disadvantaged by this measure and the project's total score will be adjusted during scoring to remove this scoring measure.

RESPONSE: (NOTE: The below bullets vary slightly by funding category)

•	City/Townshi	n'
	OILY/ TOWNSHI	O

- Number of stops within each City/Township:
- Percent of stops within each City/Township:

Part 2 (10 points): Affordable Housing Access

This measure is a qualitative scoring measure. Describe and map any affordable housing developments—planned, under construction or existing, within ½ mile of the proposed project. The applicant should note the development stage, number of units, number of bedrooms per unit, and level of affordability using 2019 affordability limits. Also note whether the affordability is guaranteed through funding restrictions (i.e. LIHTC, 4d) or is unsubsidized, if housing choice vouchers are/will be accepted, and if there is a fair housing marketing plan required or in place.

Describe how the proposed project will improve or impact access for residents of the affordable housing locations within ½ mile of the project. This should include a description of improved access by all modes, automobiles, transit, bicycle and pedestrian access. Since residents of affordable housing are more likely not to own a private vehicle, higher points will be provided to roadway projects that include other multimodal access improvements.

RESPONSE:

(Limit 2,100 characters; approximately 300 words):

4. Emissions Reduction (200 Points)

This criterion measures the impact that the project's implementation will have on air quality as measured by reductions in CO, NOx, CO2e, PM2.5, and VOC emissions. Applications for transit operating, vehicle or capital funds must calculate the benefit for the third year of service.

A. MEASURE: The applicant must show that the project will reduce CO, NOx, CO2e, PM2.5, and/or VOC due to the reduction in VMT. Calculate and provide the number of new daily transit riders and the distance from terminal to terminal in miles to calculate VMT reduction. The emissions factors will be automatically applied to the VMT reduction to calculate the total reduced emissions.

Daily VMT Reduction = New Daily Transit Riders multiplied by Distance from Terminal to Terminal

Emissions Factors

- CO reduced = VMT reduced * 2.39
- NOX reduced = VMT reduced * 0.16
- CO2e reduced = VMT reduced * 366.60
- PM2.5 reduced = VMT reduced * 0.005
- VOCs reduced = VMT reduced * 0.03

RESPONSE: (All reductions below including total reduced emissions will automatically calculate):

	New Daily Transit Riders:
)	Distance from Terminal to Terminal (Miles)
	VMT Reduction (online calculation)
	CO Reduced (online calculation)

NOx Reduced	(online calculation)
CO2e Reduced	(online calculation)
PM2.5 Reduced	(online calculation)
VOCs Reduced	(online calculation)
Total Emissions Reduced	(online calculation)

SCORING GUIDANCE (200 Points)

The applicant with the greatest daily reduction in emissions due to VMT reduction will receive the full points. Remaining projects will receive a proportionate share of the full points. For example, if the application being scored reduced emissions by 3 kilograms and the top project reduced emissions by 5 kilograms, this applicant would receive (3/5)*200 points or 120 points.

Note on Deductions: For all service types, up to 100 percent of points can be deducted if the applicant provides no methodology for the Usage Measure (#2). The percent of points deducted for Emissions Reduction will be equivalent to any methodology deduction for the Usage Measure.

5. Multimodal Elements and Existing Connections (100 Points)

This criterion measures how the project improves the travel experience, safety, and security for other modes of transportation, provides strong connections, and addresses the safe integration of these modes.

A. MEASURE: Discuss any bicycle or pedestrian elements that are included as part of the total project and how they improve the travel experience, safety, and security for users of these modes. Also, describe the existing bicycle and pedestrian facilities and accommodations or bicycle and pedestrian connections. Furthermore, address how the proposed project safely integrates all modes of transportation (i.e., transit, vehicles, bicyclists, and pedestrians). Applicants should also identify supporting studies or plans that address why a mode may not be incorporated into the project.

RESPONSE: (Limit 2,800 characters; approximately 400 words):

SCORING GUIDANCE (100 Points)

The project that results in the most comprehensive connectivity to non-motorized modes (via existing or added elements), as addressed in the required response will receive the full points. Remaining projects will receive a share of the full points at the scorer's discretion. Example improvements are listed below:

- Improves the safety and security of the pedestrian or bicyclist (e.g., pedestrian-scale lighting, removing obstructions to create safe gathering spaces, leading pedestrian signal phasing, traffic calming, bike facilities separated from pedestrians)
- Improves the quality of the travel experience (e.g., pavement improvements, public art, benches, wayfinding)
- Improves the pedestrian network near the transit stop/station

- Improves the bicycle network near the transit stop/station
- Uses roadway shoulders or MnPASS lanes for faster service
- Connects to transit stops accessible via bike
- Connects to transit stops with safe / comfortable areas for pedestrians to walk or wait

6. Risk Assessment (50 Points)

This criterion measures the number of risks associated with the project and the steps already completed in the project development process. These steps are outlined in the checklist in the required Risk Assessment.

Facility Projects:

Α.	MEASURE: Applications involving construction must complete the Risk Assessment. This
	checklist includes activities completed to-date, as well as an assessment of risks (e.g., right-of-
	way acquisition, proximity to historic properties, etc.)

If the applicant is completing a transit application that is operations only, check the box and do
not complete the remainder of the form. These projects will receive full points for the Risk
Assessment.

Park-and-Ride and other transit construction projects require completion of the Risk Assessment below.

RESPONSE: (Complete Risk Assessment):

Please check those that apply and fill in anticipated completion dates for all projects, except for nNew/expanded transit service projects will receive full credit for items 2-5 but must fill out item 1. or tTransit vehicle purchases will receive full credit.

1. Public Involvement (20 Percent of Points)

Projects that have been through a public process with residents and other interested public entities are more likely than others to be successful. The project applicant must indicate that events and/or targeted outreach (e.g., surveys and other web-based input) were held to help identify the transportation problem, how the potential solution was selected instead of other options, and the public involvement completed to date on the project. The focus of this section is on the opportunity for public input as opposed to the quality of input. NOTE: A written response is required and failure to respond will result in zero points.

List Dates of most recent meetings and outreach specific to this project:

Meeting with general public:
Meeting with partner agencies:
Targeted online/mail outreach:
Number of respondents:
00% Multiple types of targeted outreach efforts (such as meetings or online/mail
utreach)Meetings specific to this project with the general public and partner agencies have
een used to help identify the project need.

	75% Targeted outreach specific to this project with the general public and partner agencies have been used to help identify the project need.
	50% \square At least one meeting specific to this project with the general public has been used to help identify the project need.
	50% At least one meeting online/mail outreach effort specific to this project with the general public key partner agencies has been used to help identify the project need.
	25% No meeting or outreach specific to the project was conducted, but the project was identified through meetings and/or outreach related to a larger planning effort.
	0% No outreach has led to the selection of this project.
selected for method(s)	SE (Limit 2,800 characters; approximately 400 words). Describe the type(s) of outreach or this project (i.e., online or in-person meetings, surveys, demonstration projects), the used to announce outreach opportunities, and how many people participated. Include any osite links to outreach opportunities.:
2.	Layout (25 Percent of Points)
	Layout should includes proposed geometrics and existing and proposed right-of-way boundaries. A basic layout should include a base map (north arrow; scale; legend;* city and/or county limits; existing ROW, labeled; existing signals;* and bridge numbers*) and design data (proposed alignments; bike and/or roadway lane widths; shoulder width;* proposed signals;* and proposed ROW). An aerial photograph with a line showing the project's termini does not suffice and will be awarded zero points.
	*If applicable
	100% Layout approved by the applicant and all impacted jurisdictions (i.e., cities/counties/MnDOT_that the project goes through or agencies that maintain the roadway(s)). If a MnDOT trunk highway is impacted, approval by MnDOT must have occurred to receive full points A PDF of the layout must be attached along with letters from each jurisdiction to receive points.
	100% A layout does not apply (signal replacement/signal timing, stand-alone streetscaping, minor intersection improvements). Applicants that are not certain whether a layout is required should contact Colleen Brown at MnDOT Metro State Aid – colleen.brown@state.mn.us.
	75% For projects where MnDOT trunk highways are impacted and a MnDOT Staff Approved layout is required. Layout approved by the applicant and all impacted local jurisdictions (i.e., cities/counties), and layout review and approval by MnDOT is pending. A PDF of the layout must be attached along with letters from each jurisdiction to receive points.
	50% Layout completed but not approved by all jurisdictions. A PDF of the layout must be attached to receive points.

	25% Layout has been started but is not complete. A PDF of the layout must be attached to receive points.				
00	0% ☐ Layout has not been started				
3. A	nticipa	ted date or date of completion:			
4. <u>3.</u>	Rev	iew of Section 106 Historic Resources (15 Percent of Points)			
100%		No known historic properties eligible for or listed in the National Register of Historic Places are located in the project area, and project is not located on an identified historic bridge			
100%		There are historical/archeological properties present but determination of "no historic properties affected" is anticipated.			
80%		Historic/archeological property impacted; determination of "no adverse effect" anticipated			
40%		Historic/archeological property impacted; determination of "adverse effect" anticipated			
0%		Unsure if there are any historic/archaeological properties in the project area.			
Proje	ct is lo	cated on an identified historic bridge:			
5. 4.	Righ	nt-of-Way (25 Percent of Points)			
		Right-of-way, permanent or temporary easements <u>, and MnDOT agreement/limited-mit</u> either not required or all have been acquired			
		Right-of-way, permanent or temporary easements, <u>and/or MnDOT</u> ent/limited-use <u>permit</u> required, <u>-</u> plat, legal descriptions, or official map complete			
	25% Right-of-way, permanent or temporary easements, and/or MnDOT agreement/limited-use permit required, - parcels identified				
	0% Right-of-way, permanent or temporary easements, and/or MnDOT agreement/limited-use permit required, parcels not all identified				
Anticipated date or date of acquisition					
6. <u>5.</u>	_Rail	road Involvement (15 Percent of Points)			
100%		No railroad involvement on project or railroad Right-of-Way agreement is executed (include signature page, if applicable)			
50%		Railroad Right-of-Way Agreement required; negotiations have begun			
0%		Railroad Right-of-Way Agreement required; negotiations have not begun.			

Anticipated	date or	date of	f executed	Agreement	

SCORING GUIDANCE (50 Points)

The applicant with the most points on the Risk Assessment (more points equate to less project risk) will receive the full points for the measure. Remaining projects will receive a proportionate share of the full points. For example, if the application being scored had 40 points and the top project had 70 points, this applicant would receive (40/70)*50 points or 29 points.

7. Cost Effectiveness (100 Points)

This criterion will assess the project's cost effectiveness based on the total annual TAB-eligible project cost and total points awarded.

A. **MEASURE**: This measure will calculate the cost effectiveness of the project. Metropolitan Council staff will divide the total number of points awarded in the previous criteria by the total annual TAB-eligible project cost.

Estimate and provide the annualized capital cost of the project and the annual operating cost of the project; the sum of these cost components equals the total annual project cost. The annualized project cost is derived from the Federal Transit Administration (FTA) guidelines on useful life.

Total annual project cost is the lump sum total project cost divided by the FTA "years of useful life" as listed here. As noted in the useful life table, operating costs should also be annualized. If the project has two or more components with differing years of useful life, annualize each component. If the project type is not listed in the document, use most similar project type or provide supporting documentation on useful life value used.

Applicants should include all operating and capital costs associated with implementing the entire project, even though the applicant may only be applying for part of these costs as part of the solicitation.

Project Type	Years of Useful Life
Operating funds	3
Passenger Automobile/Sedan/Minivan	4
Medium Duty Transit Buses	5
Heavy Duty Transit Buses	12
Over-the-Road Coach Buses	14
Park & Ride – Surface Lot	20
Park & Ride – Structured	50
Transit Center/Station/Platform	70
Transit Shelter	
Light Rail Vehicles	25
Commuter Rail Vehicles	25
Land Purchase	100

RESPONSE: (This measure will be calculated after the scores for the other measures are tabulated by the Scoring Committee):

•	Total Annual Operating Cost:
•	Total Annual Capital Cost of Project:
•	Total Annual Project Cost:
•	Assumptions Used (Limit 1,400 characters; approximately 200 words):
•	Points Awarded in Previous Criteria: (entered by Metropolitan Council staff)
•	Cost effectiveness = total number of points awarded in previous criteria/total TAB-eligible

SCORING GUIDANCE (100 Points)

annual project cost

The applicant with the most points (i.e., the benefits) per dollar will receive the full points for the measure. Remaining projects will receive a proportionate share of the full points. For example, if the top project received .0005 points per dollar and the application being scored received .00025 points per dollar, this applicant would receive (.00025/.0005)*100 points or 50 points.

The scorer for this measure will also complete a reasonableness check of the total project cost that is used for this measure. The scorer may follow up with the applicant to clarify any questions. Up to 50 percent of points awarded for this measure can be deducted if the scorer does not believe that the cost estimate is reasonable.

TOTAL: 1,100 POINTS

Transit Modernization

Prioritizing Criteria and Measures

September 15, 2021

Purpose: To fund transit projects that make transit more attractive to existing riders by offering faster travel times between destinations or improving the customer experience.

Definition: A transit project that makes transit more attractive to existing riders by offering faster travel times between destinations or improving the customer experience. Modernization projects may also benefit new or future riders, but the projects will be scored primarily on the benefit to existing riders. Routine facility maintenance and upkeep and fleet replacement is not eligible. Projects that deliver elements of a new arterial bus rapid transit (BRT) line are not eligible, although projects that benefit a wide range of services and users that includes arterial BRT lines may be eligible. Projects associated wholly or in part with new service/facilities intended to attract new transit riders, such as the purchase of new buses or expansion of an existing park-and-ride, should apply in the Transit Expansion application category. If a project includes both expansion and modernization elements, it is the applicant's discretion to choose which application category the project would best fit. Council staff can be consulted before the application deadline to determine a project's eligibility.

Examples of Transit Modernization Projects:

- Improved boarding areas, lighting, or safety and security equipment, real-time signage;
- Passenger waiting facilities, heated facilities or weather protection
- New transit maintenance and support facilities/garages or upgrades to existing facilities
- Intelligent transportation system (ITS) measures that improve reliability and the customer experience on a specific transit route or in a specific area
- Improved fare collection systems
- Multiple eligible improvements along a route
- Highway BRT and Dedicated Guideway BRT

Scoring:

Criter	a and Measures	Points	% of Total Points
1.	Role in the Regional Transportation System and Economy	100	9%
	Measure A – Connection to jobs and educational institutions	50	
	Measure B – Average number of weekday transit trips connected to the project	50	
2.	Usage	325	30%
	Measure A - Total existing annual riders	325	
3.	Equity and Affordable Housing Performance	175	16%
	Measure A – Benefits and outreach to disadvantaged populations Engagement	125 <u>50</u>	
	Measure B – Equity population benefits and impacts	<u>75</u>	
	Measure C – Housing Performance Score/ aAffordable housing connectionaccess	50	

Criteri	a and Measures	Points	% of Total Points
4.	Emissions Reduction	50	5%
	Measure A – Description of emissions reduced	50	
5.	Service and Customer Improvements	200	18%
	Measure A – Project improvements for transit users	100	
6.	Multimodal Elements and Existing Connections	100	9%
	Measure A – Bicycle and pedestrian elements of the project and connections	100	
7.	Risk Assessment	50	5%
	Measure A – Risk Assessment Form	50	
8.	Cost Effectiveness	100	9%
	Measure A – Cost effectiveness (total points awarded/total project cost)	100	
Total		1,100	

1. Role in the Regional Transportation System and Economy (100 Points)

This criterion measures the regional significance of the project, including the project's connections to jobs and post-secondary educational institutions (as defined in Thrive MSP 2040) and the project's ability to provide regional transit system connections (measured through the number of connecting, weekday transit trips).

A. **MEASURE**: Reference the "Population/Employment" map generated at the beginning of the application process. Report the existing employment and educational institution enrollment within 1/4 mile of the project's bus stops or within 1/2 mile of the project's transitway stations. Existing employment will be measured by summing the employment located in the census block groups that intersect the 1/4-mile or 1/2-mile buffers. Enrollment at public and private post-secondary institutions will also be measured. Applications for projects that include "last mile" service provided by employers or educational institutions can get credit for the employment and enrollment, respectively, if a commitment letter is provided guaranteeing service for three years. (50 Points)

RESPONSE: (Data from the "Population/Employment" map):

•	Existing Employment within ¼ (bus stop) or ½ mile (transitway station) buffer:
•	Existing Post-Secondary Enrollment within ¼ (bus stop) or ½ mile (transitway station)
	buffer:

- Existing Employment outside ¼- or ½ mile buffer to be served by shuttle service (Letter of commitment required):
- Existing Post-Secondary Enrollment outside ½- or ½ mile buffer to be served by shuttle service (Letter of commitment required):_____

EXPLANATION of last-mile service, if necessary (Limit 1,400 characters; approximately 200 words):

Upload the "Population/Employment" map used for this measure.

SCORING GUIDANCE (50 Points)

The applicant with the highest combined total employment and post-secondary education enrollment will receive the full points for this measure. Remaining projects will receive a proportionate share of the full points. For example, if the application being scored had 1,000 workers/students within 1/4 mile and the top project had 1,500 workers/students, this applicant would receive (1,000/1,500)*50 points or 33 points. Using the Metropolitan Council model, all Census block groups that are included within or intersect the buffer area around the project will be included in the analysis.

B. **MEASURE**: Reference the "Transit Connections" map generated at the beginning of the application process. List the transit routes directly connected to the project to help determine the average weekday transit trips these connecting routes provide, as depicted on the "Transit Connections" map. Metropolitan Council staff will provide the average number of weekday trips for each connecting transit route.

Connections to planned transitway stations should be separately cited. Any transitway connection is worth 15 points.

RESPONSE (Data from the "Transit Connections" map):

- Existing transit routes directly connected to the project: (35 Points).
- Planned transitways directly connected to the project (mode and alignment determined and identified in the Current Revenue Scenario of the 2040 TPP): (15 Points)

Upload the "Transit Connections" map used for this measure.

Note: Transitways offer travel time advantages for transit vehicles, improve transit service reliability, and increase the convenience and attractiveness of transit service. Transitways are defined in the 2040 Transportation Policy Plan to include commuter rail, light rail, bus rapid transit (dedicated, highway, and arterial), and modern streetcar. Eligible transitway projects are those that have a mode and alignment identified in the Current Revenue Scenario of the 2040 Transportation Policy Plan.

If the project includes construction of a park-and-ride facility, employment and eligible educational institutions only include those directly connected by the transit routes exiting the facility.

SCORING GUIDANCE (50 Points)

The applicant with route connections having the highest number of weekday trips will receive the full points. To account for the impacts of the COVID-19 pandemic while still recognizing the resiliency of certain routes through 2020, average weekday trips will be based on a weighted average of 2019 and 2020 trips. The weighted average will be based on the following formula:

(Average 2019 Weekday Trips x 0.75) + (Average 2020 Weekday Trips x 0.25)

Remaining projects will receive a proportionate share of the full points. For example, if the application being scored had connecting ridership service of 100 trips and the top project had 150 trips, this applicant would receive (100/150)*35 points or 23 points.

Any project with a connection to a planned transitway station should be awarded 15 points.

After each of the above scores are tabulated the top total score will be adjusted to 50 with all other projects adjusted proportionately. For example, if the top application scored 28 points, it would be adjusted to 50. A project that scored 19 points would be awarded (19/28)*50, or 34 points.

2. Usage (325 points)

This criterion quantifies the project's impact based on how many riders the improvement(s) will impact, i.e., existing riders.

A. **MEASURE**: This measure will display the existing riders that will benefit from the project. This would entail, for example, riders on a bus route with buses fitted for Wi-Fi or users boarding or alighting at a park-and-ride being improved. Ridership data will be provided by the Metropolitan Council staff.

RESPONSE:

Existing Transit Routes on the Project:

Note: Reference the "Transit Connections" map generated at the beginning of the application process to determine existing transit routes.

SCORING GUIDANCE (325 Points)

The applicant with the highest existing annual ridership will receive the full points. To account for the impacts of the COVID-19 pandemic while still recognizing the resiliency of certain routes through 2020, annual ridership will be based on a weighted average of 2019 and 2020 annual ridership. The weighted average will be based on the following formula:

(2019 Annual Ridership x 0.75) + (2020 Annual Ridership x 0.25)

Remaining projects will receive a proportionate share of the full points equal to the existing ridership of the project being scored divided by the project with the highest existing ridership multiplied by the maximum points available for the measure (325). For example, if the application being scored had ridership of 1,000 riders and the top project had a ridership of 1,500 riders, this applicant would receive (1,000/1,500)*325 points or 217 points.

3. Equity and Affordable Housing Performance (175 Points)

This criterion addresses the <u>Council's role in advancing equity</u> by examining how a project directly <u>provides</u> benefits to, or impacts (<u>positivelypositive</u> and <u>negatively</u>) <u>Black, Indigenous, and People of Color (BIPOC) populations, negative</u>) low-income populations, people of color, people with disabilities, youth, <u>older adults, and residents of affordable housing and the elderly</u>. The criterion evaluates whether the applicant engaged these populations to identify transportation needs and potential solutions and how the project will address these identified needs. The criterion also evaluates a community's overall efforts to implement affordable housing and how the project improves multimodal access to affordable housing <u>residents</u>.

A. MEASURE: Socio-Economic Equity

A. Sub-measure: Equity Population Engagement (0 to 50 points). This measure is a qualitative scoring measure.

): A successful project is one that is the result of active engagement of Black, Indigenous, and People of Color populations, low-income populations, people of color, persons with disabilities, youth, older adults, and residents in affordable housing, and the elderly. Engagement should occur prior to and during projecta project's development, with the intent to provide direct benefits to, or solve, an expressed transportation issue, while also limiting and mitigating any negative impacts.

- i. _-Describe and map the location of any Black, Indigenous, and People of Color populations, low-income populations, people of color, disabled populations, youth, or older adults the elderly within a ½ mile of the proposed project. -Describe how these populations relate to regional context. Location of affordable housing will be addressed in Measure C.
- <u>ii.</u> Describe how Black, Indigenous, and People of Color populations, low-income populations, persons with disabilities, youth, older adults, and residents in affordable housing specific populations were engaged and provided outreach to, whether through community planning efforts, project needs identification, or during the project development process.
- iii. Describe the progression of engagement activities in this project. A full response should answer these questions:
 - 1. What Describe what engagement methods and tools were used?
 - 2. How did you engage and how the input is reflected in the projects' purpose and need and design. Elements of quality engagement include: outreach and engagement to specific communities and populations that are likely to be directly impacted by the project?
 - 3. What; techniques did you use to reach out to populations traditionally not involved in community engagement related to transportation projects?
 - 4. How were the project's purpose and need identified?
 - 5. How was the community engaged as the project was developed and designed?
 - 6. How did you provide multiple opportunities for of Black, Indigenous,; feedback from these populations identifying potential positive and People of Color populations, low-income populations, persons with disabilities, youth, older adults, and residents in affordable housing to engage at different points of project development?
 - 7. How did engagement influence the project plans or negative elements of the proposed project through engagement, study recommendations? How did you share back findings with community and re-engage to assess responsiveness of these changes?
 - 1.8. ____, or plans that provide feedback from populations that may be impacted by the proposed project. If applicable, relevant, describe how will NEPA or Title VI regulations will guide engagement activities?

):
,

SCORING GUIDANCE (0 to 50 Points)

Each application will be qualitatively scored based on the available points and will receive the number of points awarded.

B. <u>MEASURESub-measure</u>: Equity Population Benefits and Impacts (0 to 75 points). This measure): A successful project is a qualitative scoring measure.

<u>Successful projects are one that has been</u> designed to provide direct benefits to <u>Black</u>, <u>Indigenous</u>, <u>and People of Color populations</u>, low-income populations, <u>people of color</u>, persons with disabilities, youth, <u>older adults</u>. <u>and the elderly</u>. All projects must mitigate potential negative benefits as required under federal law.- Projects that are designed to provide benefits go beyond the mitigation requirement to proactively provide transportation benefits and solve transportation issues experienced by Equity populations. <u>Benefits to residents of affordable housing are addressed in Measure C</u>.

(0 to 75 points) Describe the project's benefits to <u>Black, Indigenous, and People of Color populations</u>, low-income populations, people of color, children, people with disabilities, <u>youth</u>, and older adultsthe elderly. Benefits could relate to:

- pedestrian and bicycle safety improvements;
- public health benefits;
- -direct access improvements for residents or improved access to destinations such as
 jobs, school, health care, or other; or other; travel time improvements; gap closures; new
 transportation services or modal options, leveraging of other beneficial projects and
 investments; and/or community connection and cohesion improvements. Note that this is
 not an exhaustive list.

(Limit 2,800 characters; approximately 400 words):

- travel time improvements;
- gap closures;
- new transportation services or modal options:
- leveraging of other beneficial projects and investments;
- and/or community connection and cohesion improvements.

This is not an exhaustive list. A full response will support the benefits claimed, identify benefits specific (-10 to Equity populations residing or engaged in activities near the project area, identify benefits addressing a transportation issue affecting Equity populations specifically identified through engagement, and substantiate benefits with data.

Acknowledge and describe 0 points) Describe any negative project impacts to Black, Indigenous, and People of Color populations, low-income populations, people of color, children, people with disabilities, youth, and older adults. Describe and the elderly created by the project, along with measures that will be taken to mitigate these them. Negative impacts. Unidentified or unmitigated negative impacts may that are not adequately mitigated can result in a reduction in points.

-(Limit 2,800 characters; approximately 400 words):				

Below is a list of potential negative impacts. This Note that this is not an exhaustive list.

- Increased difficulty in street crossing caused by increased roadway width, increased traffic speed, wider turning radii, or other elements that negatively impact pedestrian access.
- Increased noise.
- Decreased pedestrian access through sidewalk removal / narrowing, placement of barriers along the walking path, increase in auto-oriented curb cuts, etc.
- Project elements that are detrimental to location-based air quality by increasing stop/start
 activity at intersections, creating vehicle idling areas, directing an increased number of
 vehicles to a particular point, etc.
- Increased speed and/or "cut-through" traffic.
- Removed or diminished safe bicycle access.
- Inclusion of some other barrier to access to jobs and other destinations.

(Limit 2,800 characters; approximately 400 words):	

SCORING GUIDANCE (0 to 75 Points)

Each application will be qualitatively scored based on the available points and will receive the number of points awarded.

- B. <u>MEASURE</u>: Affordable Housing Access (0 to 50 points). Displacement of residents and businesses.
- C. Mitigation of temporary construction/implementation impacts such as dust; noise; reduced access for travelers and to businesses; disruption of utilities; and eliminated street crossings.
- D. Other
- C. Sub-measure: Bonus Points (0 to This measure is a qualitative scoring measure.

Describe any affordable housing developments—existing, under construction, or planned—within ½ mile of the proposed project. The applicant should note the number of existing subsidized units, which will be provided on the Socio-Economic Conditions map. Applicants can also describe other types of affordable housing (e.g., naturally-occurring affordable housing, manufactured housing) and under construction or planned affordable housing that is within a half mile of the project. If applicable, the applicant can provide self-generated PDF maps to support these additions. Applicants are encouraged to provide a self-generated PDF map describing how a project connects affordable housing residents to destinations (e.g., childcare, grocery stores, schools, places of worship).

Describe the project's benefits to current and future affordable housing residents within ½ mile of the project. Benefits must relate to affordable housing residents. Examples may include:

- specific direct access improvements for residents
- improved access to destinations such as jobs, school, health care or other;

- new transportation services or modal options;
- and/or community connection and cohesion improvements.

This is not an exhaustive list. A full response will support the benefits claimed, identify benefits specific to residents of affordable housing, identify benefits addressing a transportation issue affecting residents of affordable housing specifically identified through engagement, and substantiate benefits with data.

(Limit 2,800 characters; approximately 400 words):

SCORING GUIDANCE (0 to 50 Points)

The project that best provides meaningful improvements to access to affordable housing units will receive the full 50 points. Multiple projects may receive the highest possible score of 50 points based on this assessment. Remaining projects will receive a share of the full points at the scorer's discretion.

E.D. BONUS POINTS (0 TO 25 POINTS ABOVE THE TOTAL CRITERION

POINTS): points) Those projects that score at least 80% of the maximum total points available through Measures A, B, sub-measures 1 and C2 will be awarded bonus points based on the geographic location of the project. These points will be assigned as follows, based on the highest-scoring geography the project contacts:

- 25 points to projects within an Area of Concentrated Poverty with 50% or more people of color
- 20 points to projects within an Area of Concentrated Poverty
- 15 points to projects within census tracts with the percent of population in poverty or population of color above the regional average percent
- 10 points for all other areas

Upload the "Socio-Economic Conditions" map used for this measure.

RESPONSE (Select one, based on the "Socio-Economic Conditions" map):

- Project is located in an Area of Concentrated Poverty where 50% or more of residents are people of color (ACP50): □
- Project is located in an Area of Concentrated Poverty: □
- Project's census tracts are above the regional average for population in poverty or population of color: □
- Project located in a census tract that is below the regional average for population in poverty or populations of color, or includes children, people with disabilities, or the elderly: □

SCORING	GUIDANCE	(0 to 25 125 Points)

Each application will be qualitatively scored based on the available points for each measure and will receive the number of points awarded. If the applicant receives at least 80% of the available points in Measures A, B, and C (, i.e.g., 140, 40 points for Transit Modernization the Roadway applications), the

project will receive Bonus points as described. under sub-measure 3. If an applicant qualifies for Bonus points it may will result in an a Socio-Economic Equity and Affordable Housing score of more than the total points available.

F. **MEASURE**: Projects will be scored based on two housing measures: 1. the 2019 Housing Performance Score for the city or township in which the project is located (40 points) and 2. the project's connection to affordable housing (10 points) as described below.

Part 1 (40 points): Housing Performance Score

A city or township's housing performance score is calculated annually by the Metropolitan Council using data from four categories: new affordable or mixed-income housing completed in the last ten years; preservation projects completed in the last seven years and/or substantial rehabilitation projects completed in the last three years; housing program participation and production, and housing policies and ordinances; and characteristics of the existing housing stock. Data for the housing performance scores are updated each year by the Council, and the city or township is provided with an opportunity to review and revise the information

Council staff will use the most current housing score for each city or township. If the project is located in more than one jurisdiction, the points will be awarded based on a weighted average using the number of stops in each jurisdiction. If the project includes express service with no reverse commute trips, the applicant should only report the number of stops and corresponding jurisdictions in which the inbound service originates. If a project is located in a city or township with no allocation of affordable housing need (either there is no forecasted household growth or the area does not have land to support sewered development), the project will not be disadvantaged by this measure and the project's total score will be adjusted during scoring to remove this scoring measure.

RESPONSE:

	City/Township:	
•	Oity/ Fownship.	
	Number of Stops within each City/Township:	
_	Number of Glops Within Caon Oity/ Township.	
_	Percent of Stops within each City/Township:	<u> </u>
_	T CIOCITI OI OLODO WILITIII CAOIT OILVI TOWITSITID.	

Part 2 (10 points): Affordable Housing Access

This measure is a qualitative scoring measure. Describe and map any affordable housing developments—planned, under construction or existing, within ½ mile of the proposed project. The applicant should note the development stage, number of units, number of bedrooms per unit, and level of affordability using 2019 affordability limits. Also note whether the affordability is guaranteed through funding restrictions (i.e. LIHTC, 4d) or is unsubsidized, if housing choice vouchers are/will be accepted, and if there is a fair housing marketing plan required or in place.

Describe how the proposed project will improve or impact access for residents of the affordable housing locations within ½ mile of the project. This should include a description of improved access by all modes, automobiles, transit, bicycle and pedestrian access. Since residents of affordable housing are more likely not to own a private vehicle, higher points will be provided to roadway projects that include other multimodal access improvements.

RESPONSE:

(Limit 2,100 characters; approximately 300 words):

4. Emissions Reduction (50 Points)

This criterion measures the impact that the project's implementation may have on air quality by rating the potential that project's elements have to contribute to reductions in CO, NOx, CO2e, PM2.5, and VOC emissions. Projects can include improvements to rolling stock; increases in travel speed and reductions in idling; and facility improvements that reduce emissions, reduce exposure, reduce congestion, and/or improve energy efficiency and use of renewable energy.

- A. **MEASURE**: Discuss how the project will reduce emissions. Examples of project elements that can reduce emissions include (note that this is not an exhaustive list):
 - Improved fuel efficiency and reduced tailpipe emissions through vehicle upgrades
 - Improved ability for riders to access transit via non-motorized transportation
 - Improved accommodation of transit-oriented development walkable from transit stop(s) and/or station(s)
 - Reduced vehicle acceleration/deceleration cycles, "dead head" time, or idling time
 - Electric vehicle charging stations
 - Sustainable facility features such as energy efficient equipment, "green infrastructure" for storm water management, and use of renewable energy

RESPONSE: Applicants are recommended to provide any data to support their argument.

SCORING GUIDANCE (50 Points)

The project that has the most benefits for reduced emissions, reduced exposures, reduced congestion, and/or improved energy efficiency will receive the full points. Remaining projects will receive a share of the full points at the scorer's discretion.

5. Service and Customer Improvements (200 Points)

Measures under this criterion assess how the overall quality of transit service is improved, and how the regional transit system will provide a better customer experience as a result of this project. Service and customer improvements include but are not limited to providing faster travel times, providing new or improved amenities or customer facilities, and improving customer interface with transit. This criterion will place particularly emphasis on travel time and reliability improvements.

- A. **MEASURE**: Discuss how the project will improve transit service to the users. Proposed improvements and amenities can include, but are not limited to the following (200 Points):
 - Travel time or reliability improvements
 - Improved boarding area
 - Improved customer waiting facilities
 - Real-time signage
 - Heated facilities or weather protection
 - Safety and security equipment
 - Improved lighting
 - ITS measures that improve reliability and the customer experience
 - Transit advantages

When providing a description of improvements and amenities, provide quantitative information, as applicable. This could include number of improved customer facilities by the type of amenity, number of routes impacted, or number of riders impacted. Of particular importance is quantifying travel time and reliability improvement. Examples include time saved per route, the portion of the route along which time is saved, and ridership or frequency on this route(s).

RESPONSE: (Limit 5,600 characters; approximately 800 words):

SCORING GUIDANCE (200 Points)

The applicant should describe improvements included in the project that will make transit service more attractive and improve the user experience. The project will be scored based on the quality of the responses. When possible, quantitative information on service and customer improvements will be considered in the quality of the responses. A particular emphasis will be placed on travel time or reliability improvements. Projects will receive a share of the full points at the scorer's discretion.

6. Multimodal Elements and Existing Connections (100 Points)

This criterion measures how the project improves the travel experience, safety, and security for other modes of transportation, provides strong connections, and addresses the safe integration of these modes.

A. MEASURE: Discuss any bicycle or pedestrian elements that are included as part of the total project and how they improve the travel experience, safety, and security for users of these modes. Also, describe the existing bicycle, and pedestrian facilities and accommodations or bicycle and pedestrian connections. Furthermore, address how the proposed project safely integrates all modes of transportation (i.e., transit, vehicles, bicyclists, and pedestrians). Applicants should also identify supporting studies or plans that address why a mode may not be incorporated into the project.

RESPONSE (Limit 2,800 characters; approximately 400 words):

SCORING GUIDANCE (100 Points)

The project that results in the most comprehensive connectivity to non-motorized modes (via existing or added elements), as addressed in the required response (2,800 or fewer characters), will receive the full points. Remaining projects will receive a share of the full points at the scorer's discretion. Example improvements are listed below:

- Improves the safety and security of the pedestrian or bicyclist (e.g., pedestrian-scale lighting, removing obstructions to create safe gathering spaces, leading pedestrian signal phasing, traffic calming, bike facilities separated from pedestrians)
- Improves the quality of the travel experience (e.g., pavement improvements, public art, benches, wayfinding)
- Improves the pedestrian network near the transit stop/station
- Improves the bicycle network near the transit stop/station
- Uses roadway shoulders or MnPASS lanes for faster service
- Connects to transit stops accessible via bike
- Connects to transit stops with safe / comfortable areas for pedestrians to walk or wait

7. Risk Assessment (50 Points)

This criterion measures the number of risks associated with the project. High-risk applications increase the likelihood that projects will withdraw at a later date. If this happens, the region is forced to reallocate the federal funds in a short amount of time or return them to the US Department of Transportation. These risks are outlined in the required Risk Assessment.

nsp	ortation. These risks are outlined in the required Risk Assessment.		
Α.	MEASURE : Applications involving construction must complete the Risk Assessment. This checklist includes activities completed to-date, as well as an assessment of risks (e.g., right-of-way acquisition, proximity to historic properties, etc.)		
	If the applicant is completing a transit application that is operations only, check the box and do not complete the remainder of the form. These projects will receive full points for the Risk Assessment.		
	Park-and-Ride and other transit construction projects require completion of the Risk Assessment below.		
	RESPONSE: (Complete Risk Assessment):		
	Please check those that apply and fill in anticipated completion dates for all projects, except for nNew/expanded transit service projects will receive full credit for items 2-5 but must fill out item 1. or tTransit vehicle purchases will receive full credit.		
	1. Public Involvement (20 Percent of Points)		
	Projects that have been through a public process with residents and other interested public entities are more likely than others to be successful. The project applicant must indicate the events and/or targeted outreach (e.g., surveys and other web-based input) were held to be identify the transportation problem, how the potential solution was selected instead of othe options, and the public involvement completed to date on the project. The focus of this section is on the opportunity for public input as opposed to the quality of input. NOTE: A written response is required and failure to respond will result in zero points.		
	List Dates of most recent meetings and outreach specific to this project:		
	 Meeting with general public: Meeting with partner agencies: Targeted online/mail outreach: Number of respondents: 		
	100% Multiple types of targeted outreach efforts (such as meetings or online/mail outreach) Meetings specific to this project with the general public and partner agencies have been used to help identify the project need.		
	75% Targeted outreach specific to this project with the general public and partner agencies have been used to help identify the project need.		
	50% At least one meeting specific to this project with the general public has been used to help identify the project need.		

	50% At least one meeting online/mail outreach effort specific to this project with the general public key partner agencies has been used to help identify the project need.
	25% No meeting or outreach specific to the project was conducted, but the project was identified through meetings and/or outreach related to a larger planning effort.
	0% No outreach has led to the selection of this project.
selected for method(s)	SE (Limit 2,800 characters; approximately 400 words). Describe the type(s) of outreach or this project (i.e., online or in-person meetings, surveys, demonstration projects), the used to announce outreach opportunities, and how many people participated. Include any osite links to outreach opportunities.
2.	Layout (25 Percent of Points)
	Layout should includes proposed geometrics and existing and proposed right-of-way boundaries. A basic layout should include a base map (north arrow; scale; legend;* city and/or county limits; existing ROW, labeled; existing signals;* and bridge numbers*) and design data (proposed alignments; bike and/or roadway lane widths; shoulder width;* proposed signals;* and proposed ROW). An aerial photograph with a line showing the project's termini does not suffice and will be awarded zero points.
	*If applicable
	100% Layout approved by the applicant and all impacted jurisdictions (i.e., cities/counties/MnDOT that the project goes through or agencies that maintain the roadway(s)). If a MnDOT trunk highway is impacted, approval by MnDOT must have occurred to receive full points. A PDF of the layout must be attached along with letters from each jurisdiction to receive points.
	100% A layout does not apply (signal replacement/signal timing, stand-alone streetscaping, minor intersection improvements). Applicants that are not certain whether a layout is required should contact Colleen Brown at MnDOT Metro State Aid – colleen.brown@state.mn.us.
	75% For projects where MnDOT trunk highways are impacted and a MnDOT Staff Approved layout is required. Layout approved by the applicant and all impacted local jurisdictions (i.e., cities/counties), and layout review and approval by MnDOT is pending. A PDF of the layout must be attached along with letters from each jurisdiction to receive
	points.
	50% Layout completed but not approved by all jurisdictions. A PDF of the layout must be attached to receive points.
	25% Layout has been started but is not complete. A PDF of the layout must be attached to receive points.
	0% Layout has not been started
3.	Anticipated date or date of completion:

4. <u>3.</u>	_Rev	iew of Section 106 Historic Resources (15 Percent of Points)
100%		No known historic properties eligible for or listed in the National Register of Historic Places are located in the project area, and project is not located on an identified historic bridge
100%		There are historical/archeological properties present but determination of "no historic properties affected" is anticipated.
80%		Historic/archeological property impacted; determination of "no adverse effect" anticipated
40%		Historic/archeological property impacted; determination of "adverse effect" anticipated
0%		Unsure if there are any historic/archaeological properties in the project area.
Projec	t is lo	cated on an identified historic bridge:
5. 4.	Righ	nt-of-Way (25 Percent of Points)
		Right-of-way, permanent or temporary easements <u>, and MnDOT agreement/limited-mit</u> either not required or all have been acquired
		Right-of-way, permanent or temporary easements <u>, and/or MnDOT</u> ent/limited-use permit required—plat, legal descriptions, or official map complete
		Right-of-way, permanent or temporary easements, <u>and/or MnDOT</u> ent/limited-use <u>permit</u> required, <u>-</u> parcels identified
		Right-of-way, permanent or temporary easements <u>, and/or MnDOT agreement/limited- mit</u> required , parcels not all identified
Ar	iticipa	ted date or date of acquisition
6. <u>5.</u>	_Rail	road Involvement (15 Percent of Points)
100%		No railroad involvement on project or railroad Right-of-Way agreement is executed (include signature page, if applicable)
50%		Railroad Right-of-Way Agreement required; negotiations have begun
0%		Railroad Right-of-Way Agreement required; negotiations have not begun.
Anticip	oated	date or date of executed Agreement

SCORING GUIDANCE (50 Points)

The applicant with the most points on the Risk Assessment (more points equate to less project risk) will receive the full points for the measure. Remaining projects will receive a proportionate share of the full points. For example, if the application being scored had 40 points and the top project had 70 points, this applicant would receive (40/70)*50 points or 29 points.

8. Cost Effectiveness (100 Points)

This criterion will assess the project's cost effectiveness based on the total annual TAB-eligible project cost and total points awarded.

A. **MEASURE**: This measure will calculate the cost effectiveness of the project. Metropolitan Council staff will divide the total number of points awarded in the previous criteria by the total annual TAB-eligible project cost.

Estimate and provide the annualized capital cost of the project and the annual operating cost of the project; the sum of these cost components equals the total annual project cost. The annualized project cost is derived from the Federal Transit Administration (FTA) guidelines on useful life.

Total annual project cost is the lump sum total project cost divided by the FTA "years of useful life" as listed here. As noted in the useful life table, operating costs should also be annualized. If the project has two or more components with differing years of useful life, annualize each component. If the project type is not listed in the document, use most similar project type or provide supporting documentation on useful life value used.

Applicants should include all operating and capital costs associated with implementing the entire project, even though the applicant may only be applying for part of these costs as part of the solicitation.

Project Type	Years of Useful Life
Operating funds	3
Passenger Automobile/Sedan/Minivan	4
Medium Duty Transit Buses	5
Heavy Duty Transit Buses	12
Over-the-Road Coach Buses	14
Park & Ride – Surface Lot	20
Park & Ride – Structured	50
Transit Center/Station/Platform	70
Transit Shelter	20
Light Rail Vehicles	25
Commuter Rail Vehicles	25
Land Purchase	100

RESPONSE: (This measure will be calculated after the scores for the other measures are tabulated by the Scoring Committee):

 Total Annua 	
 Total Annua 	Capital Cost of Project:
• Total Annua	Project Cost:
 Assumptions 	Used (Limit 1,400 characters; approximately 200 words):
 Points Aware 	ded in Previous Criteria: (entered by Metropolitan Council staff)

• Cost effectiveness = total number of points awarded in previous criteria/total TAB-eligible annual project cost

SCORING GUIDANCE (100 Points)

The applicant with the most points (i.e., the benefits) per dollar will receive the full points for the measure. Remaining projects will receive a proportionate share of the full points. For example, if the top project received .0005 points per dollar and the application being scored received .00025 points per dollar, this applicant would receive (.00025/.0005)*100 points or 50 points.

The scorer for this measure will also complete a reasonableness check of the total project cost that is used for this measure. The scorer may follow up with the applicant to clarify any questions. Up to 50 percent of points awarded for this measure can be deducted if the scorer does not believe that the cost estimate is reasonable.

TOTAL: 1,100 POINTS

Travel Demand Management (TDM)

Prioritizing Criteria and Measures

September 15, 2021

<u>Purpose:</u> To fund lower-cost, innovative TDM projects that reduce emissions and vehicle miles traveled (VMT) in congested corridors.

Definition: Travel demand management (TDM) provides residents/commuters of the Twin Cities Metro Area with greater choices and options regarding how to travel in and throughout the region. Projects should reduce the congestion and emissions during the peak period. Similar to past Regional Solicitations, base-level TDM funding for the Transportation Management Organizations (TMOs) and Metro Transit will be not part of the competitive process.

Examples of TDM Projects:

- Bikesharing
- Carsharing
- Telework strategies
- Carpooling
- Parking management
- Managed lane components

Scoring:

riteri	a and Measures	Points	% of Total Points
1.	Role in the Regional Transportation System and Economy	200	18%
	Measure A - Ability to capitalize on existing regional transportation facilities and resources	200	
2.	Usage	100	9%
	Measure A – Users	100	
3.	Equity and Affordable Housing Performance	150	14%
	Measure A – Benefits and outreach to disadvantaged populations Engagement	100 45	
	Measure B – Equity population benefits and impacts	<u>60</u>	
	Measure C – Housing Performance Score/ aAffordable housing connectionaccess	50 45	
4.	Congestion Reduction/Air Quality	300	27%
	Measure A - Congested roadways in project area	150	
	Measure B - VMT reduced	150	
5.	Innovation	200	18%
	Measure A - Project innovations and geographic expansion	200	
6.	Risk Assessment	50	5%
	Measure A - Technical capacity of applicant's organization	25	
	Measure B - Continuation of project after initial federal funds are	25	

Criteria and Measures		% of Total Points
expended		
7. Cost Effectiveness	100	9%
Measure A – Cost effectiveness (total points awarded/total project cost)	100	
Total	1,100	

1. Role in the Regional Transportation System and Economy (200 Points)

This criterion measures the existing regional transportation resources that can be capitalized on as part of this project.

A. **MEASURE**: Identify the existing regional transportation facilities and resources on which the project will capitalize (transit stations, key roadways, bikeways, etc.).

RESPONSE: (Limit 2,800 characters; approximately 400 words):

SCORING GUIDANCE (200 Points)

The applicant will receive points based on the quality of the response. Projects that effectively use existing organization and regional infrastructure and manage congestion and use on key facilities will receive the most points. The applicant with the top score will receive full points. Remaining projects will receive a share of the full points.

2. Usage (100 Points)

This criterion quantifies the project's impact by estimating the number of direct users of the TDM by identifying the strength of its connection to target groups.

A. **MEASURE**: Calculate and provide the number of average weekday users of the project. A direct project user is someone who will participate in the TDM program or project, and not one who receives an indirect benefit from the project. For example, if the project involves teleworking, a user would be the individual that is teleworking, not the roadway users that benefit from reduced congestion. Applicants must describe their methodology for determining the number of project users. Also, provide a description of the people/groups that will receive either direct or indirect benefits from the project.

Benefits may include:

- Access to jobs
- Reduced congestion
- Reverse commute assistance
- Ability to live car-free
- Overcoming barriers to non-traditional commuting (e.g., shift times not adhering to transit schedules; long transit trips due to transfers/timing)
- Major employers or employment areas
- Reduced transportation costs through subsidizing/incentivizing alternative modes

RESPONSE:

•	Average	Weekday	Users:
---	---------	---------	--------

RESPONSE: (Limit 2,800 characters; approximately 400 words):

SCORING GUIDANCE (100 Points)

The applicant will receive points based on the quality of the response and the number of average weekday users. The project that most effectively defines a targeted population and the ability to reach that population, along with the most effective benefits will receive the full points. Remaining projects will receive a share of the full points.

Applicants that provide an unclear or unreasonable methodology will receive 0 points.

3. Equity and Affordable Housing Performance (150 Points)

This criterion addresses the <u>Council's role in advancing equity</u> by examining how a project directly <u>provides</u> benefits to, or impacts (<u>positivelypositive</u> and <u>negatively</u>) <u>Black, Indigenous, and People of Color (BIPOC) populations, negative</u>) low-income populations, people of color, people with disabilities, youth, <u>older adults, and residents of affordable housing and the elderly</u>. The criterion evaluates whether the applicant engaged these populations to identify transportation needs and potential solutions and how the project will address these identified needs. The criterion also evaluates a community's overall efforts to implement affordable housing and how the project improves multimodal access to affordable housing <u>residents</u>.

- A. MEASURE: Socio-Economic Equity
- A. Sub-measure: Equity Population Engagement (0 to 4540 points). This measure is a qualitative scoring measure.
 -): A successful project is one that is the result of active engagement of Black, Indigenous, and People of Color populations, low-income populations, people of color, persons with disabilities, youth, older adults, and residents in affordable housing, and the elderly. Engagement should occur prior to and during projecta project's development, with the intent to provide direct benefits to, or solve, an expressed transportation issue, while also limiting and mitigating any negative impacts.
 - i. __-Describe and map the location of any Black, Indigenous, and People of Color populations, low-income populations, people of color, disabled populations, youth, or older adults the elderly within a ½ mile of the proposed project. -Describe how these populations relate to regional context. Location of affordable housing will be addressed in Measure C.
 - <u>ii.</u> Describe how Black, Indigenous, and People of Color populations, low-income populations, persons with disabilities, youth, older adults, and residents in affordable housing specific populations were engaged and provided outreach to, whether through community planning efforts, project needs identification, or during the project development process.
 - <u>iii.</u> Describe the progression of engagement activities in this project. A full response should answer these questions:
 - 1. What Describe what engagement methods and tools were used?
 - 2. How did you engage and how the input is reflected in the projects' purpose and need and design. Elements of quality engagement include: outreach and engagement to

- specific communities and populations that are likely to be directly impacted by the project?
- 3. What; techniques did you use to reach out to populations traditionally not involved in community engagement related to transportation projects?
- 4. How were the project's purpose and need identified?
- 5. How was the community engaged as the project was developed and designed?
- 6. How did you provide multiple opportunities for of Black, Indigenous,; feedback from these populations identifying potential positive and People of Color populations, low-income populations, persons with disabilities, youth, older adults, and residents in affordable housing to engage at different points of project development?
- 7. How did engagement influence the project plans or negative elements of the proposed project through engagement, study recommendations? How did you share back findings with community and re-engage to assess responsiveness of these changes?
- 1.8. , or plans that provide feedback from populations that may be impacted by the proposed project. If applicable.relevant, describe how will NEPA or Title VI regulations will guide engagement activities?-

(Limit <u>2,800</u> 1,400 characters; approximately <u>400</u> 200 words):	

SCORING GUIDANCE (0 to 45 points)

Each application will be qualitatively scored based on the available points and will receive the number of points awarded.

B. MEASURESub-measure: Equity Population Benefits and Impacts (0 to 60 points). This measure): A successful project is a qualitative scoring measure.

Successful projects are one that has been designed to provide direct benefits to Black, Indigenous, and People of Color populations, low-income populations, people of color, persons with disabilities, youth, older adults. and the elderly. All projects must mitigate potential negative benefits as required under federal law. Projects that are designed to provide benefits go beyond the mitigation requirement to proactively provide transportation benefits and solve transportation issues experienced by Equity populations. Benefits to residents of affordable housing are addressed in Measure C.

(0 to 60 points) Describe the project's benefits to <u>Black, Indigenous, and People of Color populations, low-income populations, people of color, children, people with disabilities, youth, and older adultsthe elderly.</u> Benefits could relate to:

- pedestrian and bicycle safety improvements;
- public health benefits;
- -direct access improvements for residents or improved access to destinations such as
 jobs, school, health care, or other; or other; travel time improvements; gap closures; new
 transportation services or modal options, leveraging of other beneficial projects and
 investments; and/or community connection and cohesion improvements. Note that this is
 not an exhaustive list.

(Limit 2,800 characters; approximately 400 words):

- travel time improvements;
- gap closures;
- new transportation services or modal options;
- leveraging of other beneficial projects and investments;
- and/or community connection and cohesion improvements.

This is not an exhaustive list. A full response will support the benefits claimed, identify benefits specific—10 to Equity populations residing or engaged in activities near the project area, identify benefits addressing a transportation issue affecting Equity populations specifically identified through engagement, and substantiate benefits with data.

Acknowledge and describe 0 points) Describe any negative project impacts to Black, Indigenous, and People of Color populations, low-income populations, people of color, children, people with disabilities, youth, and older adults. Describe and the elderly created by the project, along with measures that will be taken to mitigate these them. Negative impacts. Unidentified or unmitigated negative impacts may that are not adequately mitigated can result in a reduction in points.

-(Limit 2,800 characters; approximately 400 words):	

Below is a list of potential negative impacts. This Note that this is not an exhaustive list.

- Increased difficulty in street crossing caused by increased roadway width, increased traffic speed, wider turning radii, or other elements that negatively impact pedestrian access.
- Increased noise.
- Decreased pedestrian access through sidewalk removal / narrowing, placement of barriers along the walking path, increase in auto-oriented curb cuts, etc.
- Project elements that are detrimental to location-based air quality by increasing stop/start
 activity at intersections, creating vehicle idling areas, directing an increased number of
 vehicles to a particular point, etc.
- Increased speed and/or "cut-through" traffic.
- Removed or diminished safe bicycle access.
- Inclusion of some other barrier to access to jobs and other destinations.

(Limit 2,800 characters; approximately 400 words):	

SCORING GUIDANCE (0 to 60 points)

Each application will be qualitatively scored based on the available points and will receive the number of points awarded.

- B. MEASURE: Affordable Housing Access (0 to 45 points). Displacement of residents and businesses.
- C. Mitigation of temporary construction/implementation impacts such as dust; noise; reduced access for travelers and to businesses; disruption of utilities; and eliminated street crossings.
- D. Other
- C. Sub-measure: Bonus Points (0 to This measure is a qualitative scoring measure.

Describe any affordable housing developments—existing, under construction, or planned—within ½ mile of the proposed project. The applicant should note the number of existing subsidized units, which will be provided on the Socio-Economic Conditions map. Applicants can also describe other types of affordable housing (e.g., naturally-occurring affordable housing, manufactured housing) and under construction or planned affordable housing that is within a half mile of the project. If applicable, the applicant can provide self-generated PDF maps to support these additions. Applicants are encouraged to provide a self-generated PDF map describing how a project connects affordable housing residents to destinations (e.g., childcare, grocery stores, schools, places of worship).

Describe the project's benefits to current and future affordable housing residents within ½ mile of the project. Benefits must relate to affordable housing residents. Examples may include:

- specific direct access improvements for residents
- improved access to destinations such as jobs, school, health care or other;
- new transportation services or modal options;
- and/or community connection and cohesion improvements.

This is not an exhaustive list. A full response will support the benefits claimed, identify benefits specific to residents of affordable housing, identify benefits addressing a transportation issue affecting residents of affordable housing specifically identified through engagement, and substantiate benefits with data.

(Limit 2,800 characters; approximately 400 words):	

SCORING GUIDANCE (45 points)

The project that best provides meaningful improvements to access to affordable housing units will receive the full 45 points. Multiple projects may receive the highest possible score of 45 points based on this assessment. Remaining projects will receive a share of the full points at the scorer's discretion.

E.D. BONUS POINTS (0 TO 25 POINTS ABOVE THE TOTAL CRITERION

POINTS): points) Those projects that score at least 80% of the maximum total points available

through <u>Measures A, B, sub-measures 1</u> and <u>C2</u> will be awarded bonus points based on the geographic location of the project. These points will be assigned as follows, based on the highest-scoring geography the project contacts:

- 25 points to projects within an Area of Concentrated Poverty with 50% or more people of color
- 20 points to projects within an Area of Concentrated Poverty
- 15 points to projects within census tracts with the percent of population in poverty or population of color above the regional average percent
- 10 points for all other areas

Upload the "Socio-Economic Conditions" map used for this measure.

RESPONSE (Select one, based on the "Socio-Economic Conditions" map):

- Project is located in an Area of Concentrated Poverty where 50% or more of residents are people of color (ACP50): □
- Project is located in an Area of Concentrated Poverty: □
- Project's census tracts are above the regional average for population in poverty or population of color: □
- Project located in a census tract that is below the regional average for population in poverty
 or populations of color, or includes children, people with disabilities, or the elderly:

SCORING GUIDANCE (0 to 25100 Points)

Each application will be qualitatively scored based on the available points for each measure and will receive the number of points awarded. If the applicant receives at least 80% of the available points in Measures A, B, and C (, i.e.g., 120., 40 points for Travel Demand Management the Roadway applications), the project will receive Bonus points as described under sub-measure 3. If an applicant qualifies for Bonus points it maywill result in an a Socio-Economic Equity and Affordable Housing score of more than the total points available.

F. **MEASURE**: Projects will be scored based on two housing measures: 1. the 2019 Housing Performance Score for the city or township in which the project is located (40 points) and 2. the project's connection to affordable housing (10 points) as described below.

Part 1 (40 points): Housing Performance Score

A city or township's housing performance score is calculated annually by the Metropolitan Council using data from four categories: new affordable or mixed-income housing completed in the last ten years; preservation projects completed in the last seven years and/or substantial rehabilitation projects completed in the last three years; housing program participation and production, and housing policies and ordinances; and characteristics of the existing housing stock. Data for the housing performance scores are updated each year by the Council, and the city or township is provided with an opportunity to review and revise the information.

Council staff will use the most current housing score for each city or township. If the project is located in more than one jurisdiction, the points will be awarded based on a weighted average using the percent of population in each jurisdiction. If a project is located in a city or township with no allocation of affordable housing need (either there is no forecasted household growth or the area does not have land to support sewered development), the project will not be

disadvantaged by this measure and the project's total score will be adjusted during scoring to remove this scoring measure.

RESPONSE:

City/Township:
— Oity/Township.
Population within each City/Township:
Fopulation within each Gity/Township.
Percent of population within City/Township:
Tercent or population within oity rownship.

Part 2 (10 points): Affordable Housing Access

This measure is a qualitative scoring measure. Describe and map any affordable housing developments—planned, under construction or existing, within ½ mile of the proposed project. The applicant should note the development stage, number of units, number of bedrooms per unit, and level of affordability using 2019 affordability limits. Also note whether the affordability is guaranteed through funding restrictions (i.e. LIHTC, 4d) or is unsubsidized, if housing choice vouchers are/will be accepted, and if there is a fair housing marketing plan required or in place.

Describe how the proposed project will improve or impact access for residents of the affordable housing locations within ½ mile of the project. This should include a description of improved access by all modes, automobiles, transit, bicycle and pedestrian access. Since residents of affordable housing are more likely not to own a private vehicle, higher points will be provided to roadway projects that include other multimodal access improvements.

RESPONSE:

(Limit 2,100 characters; approximately 300 words):

SCORING GUIDANCE (50 Points)

Part 1 (40 points): The applicant with the highest 2019 Housing Performance Score will receive the full points. Remaining projects will receive a proportionate share of the full points. For example, if the application being scored had a Housing Performance Score of 55 and the top project had a Housing Performance Score of 90, this applicant would receive (55/90)*40 points or 24 points.

Projects will use the city Housing Performance Score based on the project location. If a project is located in more than one jurisdiction, the points will be awarded based on a weighted average of the city or township scores for the project location based on the population in each jurisdiction.

If a project is located in a city or township with no allocation of affordable housing need (either there is no forecasted household growth or the area does not have land to support sewered development), the project's total score will be adjusted as a result. If this is the case, the hold-harmless method will be used: the total points possible in the application will be 960 instead of 1,000. The total points awarded through the rest of the application (900 as a hypothetical example) will be divided by 960, then multiplied by 1,000. Therefore, a project scoring 900 out of 960, will equate to 938 points on a 1,000-point scale. If a portion of the project is located in a city with an affordable housing allocation and the other portion is located in a township with no affordable housing allocation, then a combination of the Housing Performance Score (or weighted average) and the hold-harmless method should be used. This will result in a total score that will be somewhere between 960 and 1,000; then the score will need to be adjusted to fit a 1,000-point scale. NOTE: Any community without a Housing Performance Score in 2019 will be awarded the better of its new score in 2020 and the above method. NOTE: in these

cases, the raw points from Part 2 will be included in the 960-point total.

Part 2 (10 points): The project that best provides meaningful improvements to access to the affordable housing units will receive the full 10 points. Multiple projects may receive the highest possible score of 10 points based on this assessment. Remaining projects will receive a share of the full points at the scorer's discretion.

Final Score (50 points): The scores in Parts 1 and 2 will be totaled. If no application gets 50 points, the highest-scoring project will be awarded 50 points, with other projects adjusted proportionately.

Note: Metropolitan Council staff will score this measure.

4. Congestion Reduction/Air Quality (300 Points)

This criterion measures the project's ability to reduce congestion during the peak period in an area or corridor. This criterion also measures the impact that the project's implementation will have on air quality as measured by reductions in CO, NOx, CO2e, PM2.5, and VOC emissions.

A. **MEASURE**: Describe the congested roadways in the geographic area of the project and how this project will address or alleviate those issues by reducing congestion and/or single occupancy vehicle (SOV) trips. (150 Points)

RESPONSE: (Limit 2,800 characters; approximately 400 words):

SCORING GUIDANCE (150 Points)

The applicant with best response will receive the full points. Remaining projects will receive a share of the full points at the scorer's discretion.

- The project is located in an area of traffic congestion served by one or more principal arterials or A-minor arterials: Up to 50 Points, plus
- The project will reduce congestion and/or SOV trips in the project area: Up to 100 Points
- B. **MEASURE**: The applicant must show that the project will reduce CO, NOx, CO2e, PM2.5, and/or VOC due to the reduction in VMT. Calculate and provide the number <u>daily</u> of one-way commute trips reduced and the average commute trip length to calculate VMT reduction. The emissions factors will be automatically applied to the VMT reduction to calculate the total reduced emissions. Applicants must describe their methodology for determining the number of <u>daily</u> one-way trips reduced. (200 Points)

NOTE: A "trip" is defined as the journey from origin to destination. Round trip travel is considered two trips. Using multiple modes or multiple transit routes between an origin and destination does not constitute multiple trips.

VMT reduced = Number daily of one-way commute trips reduced * 12.1

(12.1 is the regional average commute trip length in miles as determined by the 2011 Travel Behavior Inventory, conducted by Metropolitan Transportation Services. You may use a number other than 12.1 if you know the commute length of your targeted market area).

Emissions Factors

- CO reduced = VMT reduced * 2.39
- NOX reduced = VMT reduced * 0.16
- CO2e reduced = VMT reduced * 366.60
- PM2.5 reduced = VMT reduced * 0.005
- VOCs reduced = VMT reduced * 0.03

RESPONSE: (Emissions reduction will be automatically calculated):

- Number of <u>Daily</u> One-Way Commute Trips Reduced:
- Average Commute Trip Length (Default 12.1):_______

RESPONSE: (Limit 2,800 characters; approximately 400 words):

SCORING GUIDANCE (150 Points)

The applicant with the greatest reduction in emissions will receive the full points. Remaining projects will receive a proportional share of the full points. For example, if the top project reduced 5 kg and the application being scored reduced 4 kg, this applicant would receive (4/5)*150 points or 120 points.

Applicants that do not provide methodology will receive 0 points. If a methodology is provided, then points should only be deducted if the estimation methodology is not sound.

5. Innovation (200 Points)

This prioritizing criterion measures how well the project introduces new concepts to the region or expands to a new geographic region. Innovative TDM projects may involve the deployment of new creative strategies for the region, expand the geographic scope of a project to a new geographic area, serve populations that were previously unserved, or incorporate enhancements to an existing program.

A. **MEASURE**: Describe how the project is innovative or expands the geographic area of an existing project. (200 Points)

RESPONSE (Limit 2,800 characters; approximately 400 words):

SCORING GUIDANCE (200 Points)

The applicant will receive the full points shown for each of the innovation categories based on the quality of the response. The applicant with the top score will receive full points. Remaining projects will receive a proportional share of the full points.

- Project introduces a new policy, program, or creative strategy (Up to 200 Points),
- Project replicates another project done in another region or applies research from another organization (Up to 125 Points),
- Project expands the geographic scope of an existing successful project, serves or engages a new group of people, or significantly enhances an existing program (Up to 75 Points)

A project that duplicates efforts already occurring within the same geography can be subjected to a reduced score, at the scorer's discretion, if the scorer feels it is redundant and therefore not good

stewardship of public funds.

6. Risk Assessment (50 Points)

This criterion measures technical capacity of the applicant and their long-term strategy to sustain their proposed projects beyond the initial funding period.

A. **MEASURE**: Describe the technical capacity of the applicant's organization and what makes them well suited to deliver the project. (25 Points)

RESPONSE: (Limit 1,400 characters; approximately 200 words):

SCORING GUIDANCE (25 Points)

The applicant will receive a maximum of the points listed below, based on the quality of their response (200 words or less). Highest scoring projects will be led by agencies with staff expertise in TDM, experience in the field, and adequate resources to deliver the project in a timely manner. The applicant with the top score will receive full points. Remaining projects will receive a proportional share of the full points. For example, if the top project had 15 points and the application being scored had 10, this applicant would receive (10/15)*25 points or 17 points.

- Organization has experience implementing similar projects: Up to 10 Points, plus
- Organization has adequate resources to implement the project in a timely manner: Up to 15 Points
- B. **MEASURE**: Describe if the project will continue after the initial federal funds are expended. Identify potential future sources of funding, if needed, to continue the project. (25 Points)

RESPONSE: (Check one):

- Project funding sources are identified and secured to continue the project past the initial funding period, and/or carry on the project to a future phase:
 ☐ (25 Points)
- Applicant has identified potential funding sources that could support the project beyond the initial funding period: ☐ (15 Points)
- Applicant has not identified funding sources to carry the project beyond the initial funding period: □ (0 Points)

RESPONSE: (Limit 2,800 characters; approximately 400 words):

SCORING GUIDANCE (25 Points)

The applicant will receive a maximum of the points shown below based on the quality of their response. Applicants that receive the highest scores will have a financial plan in place to continue the project after the initial funding period. The applicant with the top score will receive full points. Remaining projects will receive a proportional share of the full points. For example, if the top project had 15 and the application being scored had 0, this applicant would receive (0/15)*25 points or 0 points.

7. Cost Effectiveness (100 Points)

This criterion will assess the project's cost effectiveness based on the total TAB-eligible project cost (not including noise walls) and total points awarded in the previous 6 criteria.

- A. **MEASURE**: This measure will calculate the cost effectiveness of the project. Metropolitan Council staff will divide the number of points awarded in the previous criteria by the TAB-eligible project cost (not including noise walls).
- Cost effectiveness = total number of points awarded in previous criteria/total TAB-eligible project cost/

RESPONSE: (This measure will be calculated after the scores for the other measures are tabulated by the Scoring Committee):

- Total Project Cost (entered in Project Cost Form):_____ (automatically calculated)
- Points Awarded in Previous Criteria: (entered by Metropolitan Council staff)

SCORING GUIDANCE (100 Points)

The applicant with the most points (i.e., the benefits) per dollar will receive the full points for the measure. Remaining projects will receive a proportional share of the full points. For example, if the top project received .0005 points per dollar and the application being scored received .00025 points per dollar, this applicant would receive (.00025/.0005)*100 points or 50 points.

The scorer for this measure will also complete a reasonableness check of the total project cost that is used for this measure. The scorer may follow up with the applicant to clarify any questions. Up to 50 percent of points awarded for this measure can be deducted if the scorer does not believe that the cost estimate is reasonable.

TOTAL: 1,100 POINTS

Multiuse Trails and Bicycle Facilities

Prioritizing Criteria and Measures

September 15, 2021

Purpose: To fund multiuse trail and bicycle facilities that increase the availability and attractiveness of bicycling, walking, or rolling by improving safety: reducing or eliminating user barriers: and improving the Regional Bicycle Transportation Network (RBTN).

Definition: A project that benefits bicyclists (or bicyclists and other non-motorized users). All projects must have a transportation purpose (i.e., connecting people to destinations). A facility may serve both a transportation purpose and a recreational purpose. Multiuse trail bridges or underpasses should apply in this application category instead of the Pedestrian Facilities application category given the nature of the users and the higher maximum award amount. Routine maintenance activities on a multiuse trail or bicycle facility are not eligible for funding. As defined by the FHWA, examples of routine maintenance activities include shrub and brush removal or minor drainage improvements. In order to be eligible for funding, reconstruction projects must be replacing a facility at the end of its useful life or include improvements to the facility (e.g., ADA, safety, other deficiencies). Resurfacing of a facility is eligible only if other improvements to the facility are also included in the proposed project.

Examples of Multiuse Trail and Bicycle Facility Projects:

- Multiuse trails
- Trail bridges/underpasses
- On-street bike lanes

 Filling multiple gaps, improving multiple crossings, or making other similar improvements along a trail corridor

Scoring:

Criter	ia and Measures	Points	% of Total Points
1.	Role in the Regional Transportation System and Economy	200	18%
	Measure A - Identify location of project relative to Regional Bicycle Transportation Network	200	
2.	Potential Usage	200	18%
	Measure A - Existing population and employment within 1 mile	200	
3.	Equity and Affordable Housing Performance	120	11%
	Measure A – Benefits and outreach to disadvantaged populations Engagement	70 <u>36</u>	
	Measure B – Equity population benefits and impacts	<u>48</u>	
	Measure C – Housing Performance Score/ aAffordable housing connectionaccess	50	
4.	Deficiencies and Safety	250	23%
	Measure A – Gaps closed/barriers removed and/or continuity between jurisdictions improved by the project	100	
	Measure B - Deficiencies corrected or safety problems addressed	150	
5.	Multimodal Facilities and Existing Connections	100	9%
	Measure A - Transit or pedestrian elements of the project and connections	100	

Criteria and Measures			% of Total Points
6.	Risk Assessment/Public Engagement	130	12%
	Measure A - Risk Assessment Form	130	
7.	Cost Effectiveness	100	9%
	Measure A – Cost effectiveness (total points awarded/total project cost)	100	
Total		1,100	

1. Role in the Regional Transportation System and Economy (200 Points)

This criterion measures the project's ability to serve a transportation purpose within the regional transportation system and economy through its inclusion within or direct connection to the Regional Bicycle Transportation Network (RBTN), which is based on the Twin Cities Regional Bicycle System Study (2015).

A. **MEASURE**: Reference the "Project to RBTN Orientation" map generated at the beginning of the application process. Draw the proposed trail on the map.

RESPONSE: (Select one, based on the "Project to RBTN Orientation" map):

- Tier 1, Priority RBTN Corridor (200 Points)
- Tier 1, RBTN Alignment (200 points)
- Tier 2, RBTN Corridor (175 Points)
- Tier 2, RBTN Alignment (175 Points)
- Direct connection to an RBTN Tier 1 Corridor or Alignment (150 Points)
- Direct connection to an RBTN Tier 2 Corridor or Alignment (125 Points)

OR

 Project is not located on or directly connected to the RBTN but is part of a local system and identified within an adopted county, city, or regional parks implementing agency plan. (50 Points)

Upload the "Project to RBTN Orientation" map used for this measure.

SCORING GUIDANCE (200 Points)

The applicant will receive the points shown in the above bullets based on the location of the project relative to the RBTN.

RBTN Projects (Tier 1/Tier 2 corridors and alignments)

To receive the available points associated with Tier 1 and Tier 2 corridors and alignments, a project must accomplish one of the following:

- Improve a segment of an existing Tier 1 or Tier 2 alignment beyond a simple resurfacing of the facility;
- Implement a currently non-existing segment of a Tier 1 or Tier 2 alignment within and along a Tier 1 or Tier 2 corridor; OR

• Connect directly to a specific Tier 1 or Tier 2 corridor or alignment of the RBTN.

Note: if connecting to a RBTN corridor, the project must connect to a roadway or to the planned terminus of a trail in a way that makes possible a future connection to a potential RBTN alignment for the corridor.

Projects that include both on-RBTN and off-RBTN improvements

Projects will be scored based on the proportion of the project that is within and along a RBTN corridor or along a designated RBTN alignment as shown on the Project to RBTN Orientation map. Specifically:

- Tier 1 projects with 50% or more of the project's length within and along a Tier 1 corridor or alignment will receive 200 points.
- Tier 2 projects with 50% or more of the project's length within and along a Tier 2 corridor or alignment will receive 175 points.
- A project with less than 50% of its length within and along a Tier 1 corridor or alignment will be considered a Tier 1 direct connection and will receive 150 points for providing the direct connection.
- A project with less than 50% of its length within and along a Tier 2 corridor or alignment will be considered a Tier 2 direct connection and will receive 125 points for providing the direct connection.
- A project with less than 50% of its length within and along a Tier 1 or Tier 2 corridor or along a Tier 1 or Tier 2 alignment, but with 50% or more of its length within and along a combined Tier 1/Tier 2 corridor or alignment will receive the number of points corresponding to the Tier level with the higher proportion of project length.

Note: If no projects meet the above criterion for 200 points, the top scoring project(s) will be adjusted to 200 points and all other project scores will be adjusted proportionately. Due to tiered scoring, it is possible that multiple projects will receive the maximum allotment of 200 points.

2. Potential Usage (200 Points)

This criterion quantifies the project's potential usage based on the existing population and employment adjacent to the project. Metropolitan Council staff will calculate the potential usage of the project using the Metropolitan Council model.

A. **MEASURE**: Reference the "Population Summary" map generated at the beginning of the application process. Report the existing population and employment within one mile, as depicted on the "Population Summary" map.

RESPONSE: (Data from the "Population Summary" map):

- Existing Employment within 1 Mile (Integer Only, 100 points):

Upload the "Population Summary" map used for this measure.

SCORING GUIDANCE (200 Points)

The applicant with highest population will receive the full 100 points, as will the applicant with the highest number of jobs. Remaining projects will receive a proportionate share of the full points for population and jobs, respectively. As an example for population, projects will score equal to the existing population within 1 mile of the project being scored divided by the project with the highest population within 1 mile multiplied by the maximum points available for the measure (100). For example, if the application being scored had 1,000 people within 1 mile and the top project had 2,000 people, this applicant would receive (1,000/2,000)*100 points or 50 points.

A. Existing population: 100 PointsB. Existing employment: 100 Points

Using the Metropolitan Council model, all Census block groups that are included within or intersect the buffer area around the project will be included in the analysis.

The highest-scoring application for this measure will be adjusted to receive the full 200 points. Remaining projects will receive a proportional share of the full points. For example, if the application being scored had 100 points and the top project had 180 points, this applicant would receive (100/180)*200 points or 111 points.

3. Equity and Affordable Housing Performance (120 Points)

This criterion addresses the <u>Council's role in advancing equity</u> by examining how a project directly <u>provides</u> benefits to, or impacts (<u>positivelypositive</u> and <u>negatively</u>) <u>Black, Indigenous, and People of Color (BIPOC) populations, negative</u>) low-income populations, people of color, people with disabilities, youth, <u>older adults, and residents of affordable housing-and the elderly</u>. The criterion evaluates whether the applicant engaged these populations to identify transportation needs and potential solutions and how the project will address these identified needs. The criterion also evaluates a community's overall efforts to implement affordable housing and how the project improves multimodal access to affordable housing <u>residents</u>.

A. MEASURE: Socio-Economic Equity

A. Sub-measure: Equity Population Engagement (0 to <u>36</u>30 points). This measure is a qualitative scoring measure.

): A successful project is one that is the result of active engagement of Black, Indigenous, and People of Color populations, low-income populations, people of color, persons with disabilities, youth, older adults, and residents in affordable housing, and the elderly. Engagement should occur prior to and during projecta project's development, with the intent to provide direct benefits to, or solve, an expressed transportation issue, while also limiting and mitigating any negative impacts.

- i. _-Describe and map the location of any Black, Indigenous, and People of Color populations, low-income populations, people of color, disabled populations, youth, or <u>older adults</u>the elderly within a ½ mile of the proposed project. -Describe how these <u>populations relate to</u> regional context. Location of affordable housing will be addressed in Measure C.
- <u>ii.</u> Describe how Black, Indigenous, and People of Color populations, low-income populations, persons with disabilities, youth, older adults, and residents in affordable housing specific populations were engaged and provided outreach to, whether through community planning efforts, project needs identification, or during the project development process.
- <u>iii.</u> Describe the progression of engagement activities in this project. A full response should <u>answer these questions:</u>
 - 1. What Describe what engagement methods and tools were used?
 - 2. How did you engage and how the input is reflected in the projects' purpose and need and design. Elements of quality engagement include: outreach and engagement to specific communities and populations that are likely to be directly impacted by the project?
 - 3. What; techniques did you use to reach out to populations traditionally not involved in community engagement related to transportation projects?
 - 4. How were the project's purpose and need identified?
 - 5. How was the community engaged as the project was developed and designed?
 - 6. How did you provide multiple opportunities for of Black, Indigenous,; feedback from these populations identifying potential positive and People of Color populations, low-income populations, persons with disabilities, youth, older adults, and residents in affordable housing to engage at different points of project development?
 - 7. How did engagement influence the project plans or negative elements of the proposed project through engagement, study recommendations? How did you share back findings with community and re-engage to assess responsiveness of these changes?
 - 1.8. ____, or plans that provide feedback from populations that may be impacted by the proposed project. If applicable, relevant, describe how will NEPA or Title VI regulations will guide engagement activities?

(Limit <u>2,800</u> 1,400 characters; approximately <u>400</u> 200 words):				

SCORING GUIDANCE (0 to 36 points)

Each application will be qualitatively scored based on the available points and will receive the number of points awarded.

B. <u>MEASURESub-measure</u>: Equity Population Benefits and Impacts (0 to <u>4840</u> points). This measure): A successful project is a qualitative scoring measure.

<u>Successful projects are one that has been</u> designed to provide direct benefits to <u>Black</u>, <u>Indigenous</u>, <u>and People of Color populations</u>, low-income populations, <u>people of color</u>, persons with disabilities, youth, <u>older adults</u>. <u>and the elderly</u>. All projects must mitigate potential negative benefits as required under federal law.- Projects that are designed to provide benefits go beyond the mitigation requirement to proactively provide transportation benefits and solve transportation issues experienced by Equity populations. <u>Benefits to residents of affordable</u> housing are addressed in Measure C.

(0 to 40 points) Describe the project's benefits to Black, Indigenous, and People of Color populations, low-income populations, people of color, children, people with disabilities, youth, and older adults the elderly. Benefits could relate to:

- pedestrian and bicycle safety improvements;
- public health benefits;
- -direct access improvements for residents or improved access to destinations such as
 jobs, school, health care, or other; or other; travel time improvements; gap closures; new
 transportation services or modal options, leveraging of other beneficial projects and
 investments; and/or community connection and cohesion improvements. Note that this is
 not an exhaustive list.

(Limit 2,800 characters; approximately 400 words):

- travel time improvements;
- gap closures;
- new transportation services or modal options:
- leveraging of other beneficial projects and investments;
- and/or community connection and cohesion improvements.

This is not an exhaustive list. A full response will support the benefits claimed, identify benefits specific (-10 to Equity populations residing or engaged in activities near the project area, identify benefits addressing a transportation issue affecting Equity populations specifically identified through engagement, and substantiate benefits with data.

Acknowledge and describe 0 points) Describe any negative project impacts to Black, Indigenous, and People of Color populations, low-income populations, people of color, children, people with disabilities, youth, and older adults. Describe and the elderly created by the project, along with measures that will be taken to mitigate these them. Negative impacts. Unidentified or unmitigated negative impacts may that are not adequately mitigated can result in a reduction in points.

(Limit 2,800 characters; approximately 400 words):				

Below is a list of potential negative impacts. This Note that this is not an exhaustive list.

- Increased difficulty in street crossing caused by increased roadway width, increased traffic speed, wider turning radii, or other elements that negatively impact pedestrian access.
- Increased noise.
- Decreased pedestrian access through sidewalk removal / narrowing, placement of barriers along the walking path, increase in auto-oriented curb cuts, etc.
- Project elements that are detrimental to location-based air quality by increasing stop/start
 activity at intersections, creating vehicle idling areas, directing an increased number of
 vehicles to a particular point, etc.
- Increased speed and/or "cut-through" traffic.
- · Removed or diminished safe bicycle access.
- Inclusion of some other barrier to access to jobs and other destinations.

(Limit 2,800 characters; approximately 400 words):	

SCORING GUIDANCE (0 to 48 points)

Each application will be qualitatively scored based on the available points and will receive the number of points awarded.

- B. <u>MEASURE</u>: Affordable Housing Access (0 to 36 points). Displacement of residents and businesses.
- C. Mitigation of temporary construction/implementation impacts such as dust; noise; reduced access for travelers and to businesses; disruption of utilities; and eliminated street crossings.
- D. Other
- C. Sub-measure: Bonus Points (0 to This measure is a qualitative scoring measure.

Describe any affordable housing developments—existing, under construction, or planned—within ½ mile of the proposed project. The applicant should note the number of existing subsidized units, which will be provided on the Socio-Economic Conditions map. Applicants can also describe other types of affordable housing (e.g., naturally-occurring affordable housing, manufactured housing) and under construction or planned affordable housing that is within a half mile of the project. If applicable, the applicant can provide self-generated PDF maps to support these additions. Applicants are encouraged to provide a self-generated PDF map describing how a project connects affordable housing residents to destinations (e.g., childcare, grocery stores, schools, places of worship).

Describe the project's benefits to current and future affordable housing residents within ½ mile of the project. Benefits must relate to affordable housing residents. Examples may include:

- specific direct access improvements for residents
- improved access to destinations such as jobs, school, health care or other;

- new transportation services or modal options;
- and/or community connection and cohesion improvements.

This is not an exhaustive list. A full response will support the benefits claimed, identify benefits specific to residents of affordable housing, identify benefits addressing a transportation issue affecting residents of affordable housing specifically identified through engagement, and substantiate benefits with data.

(Limit 2,800 characters; approximately 400 words):	

SCORING GUIDANCE (36 points)

The project that best provides meaningful improvements to access to affordable housing units will receive the full 36 points. Multiple projects may receive the highest possible score of 36 points based on this assessment. Remaining projects will receive a share of the full points at the scorer's discretion.

E.D. BONUS POINTS (0 TO 25 POINTS ABOVE THE TOTAL CRITERION

POINTS): points) Those projects that score at least 80% of the maximum total points available through Measures A, B, sub-measures 1 and C2 will be awarded bonus points based on the geographic location of the project. These points will be assigned as follows, based on the highest-scoring geography the project contacts:

- 25 points to projects within an Area of Concentrated Poverty with 50% or more people of color
- 20 points to projects within an Area of Concentrated Poverty
- 15 points to projects within census tracts with the percent of population in poverty or population of color above the regional average percent
- 10 points for all other areas

Upload the "Socio-Economic Conditions" map used for this measure.

RESPONSE (Select one, based on the "Socio-Economic Conditions" map):

- Project is located in an Area of Concentrated Poverty where 50% or more of residents are people of color (ACP50): □
- Project is located in an Area of Concentrated Poverty: □
- Project's census tracts are above the regional average for population in poverty or population of color: □
- Project located in a census tract that is below the regional average for population in poverty or populations of color, or includes children, people with disabilities, or the elderly: □

C	\boldsymbol{c}		2 CI		(0 to 2570 Dointo
J		אוואכ	ש פו	UIDANGE	0 to 25 70 Points

Each application will be qualitatively scored based on the available points for each measure and will receive the number of points awarded. If the applicant receives at least 80% of the available points in Measures A, B, and C (-i.e.g., 96, 40 points for the Bicycle and Pedestrian Roadway applications), the

project will receive Bonus points as described. under sub-measure 3. If an applicant qualifies for Bonus points it may will result in an a Socio-Economic Equity and Affordable Housing score of more than the total points available.

F. **MEASURE**: Projects will be scored based on two housing measures: 1. the 2019 Housing Performance Score for the city or township in which the project is located (40 points) and 2. the project's connection to affordable housing (10 points) as described below.

Part 1 (40 points): Housing Performance Score

A city or township's housing performance score is calculated annually by the Metropolitan Council using data from four categories: new affordable or mixed-income housing completed in the last ten years; preservation projects completed in the last seven years and/or substantial rehabilitation projects completed in the last three years; housing program participation and production, and housing policies and ordinances; and characteristics of the existing housing stock. Data for the housing performance scores are updated each year by the Council, and the city or township is provided with an opportunity to review and revise the information

Council staff will use the most current housing score for each city or township. If the project is located in more than one jurisdiction, the points will be awarded based on a weighted average using length or population of the project in each jurisdiction. If a project is located in a city or township with no allocation of affordable housing need (either there is no forecasted household growth or the area does not have land to support sewered development), the project will not be disadvantaged by this measure and the project's total score will be adjusted during scoring to remove this scoring measure.

RESPONSE: (NOTE: The below bullets vary slightly by funding category)

	City/Township:
•	Only Township.
•	-Total project cost:
	Length of Segment within each City/Township:
	Length of Segment Wallin Cach City/19Wholip.
•	Percent of total funds to be spent within City/Township:

Part 2 (10 points): Affordable Housing Access

This measure is a qualitative scoring measure. Describe and map any affordable housing developments—planned, under construction or existing, within ½ mile of the proposed project. The applicant should note the development stage, number of units, number of bedrooms per unit, and level of affordability using 2019 affordability limits. Also note whether the affordability is guaranteed through funding restrictions (i.e. LIHTC, 4d) or is unsubsidized, if housing choice vouchers are/will be accepted, and if there is a fair housing marketing plan required or in place.

Describe how the proposed project will improve or impact access for residents of the affordable housing locations within ½ mile of the project. This should include a description of improved access by all modes, automobiles, transit, bicycle and pedestrian access. Since residents of affordable housing are more likely not to own a private vehicle, higher points will be provided to roadway projects that include other multimodal access improvements.

RESPONSE:

(Limit 2,100 characters; approximately 300 words):

4. Deficiencies and Safety (250 Points)

This criterion addresses the project's ability to overcome barriers or system gaps through completion of a <u>Critical Bicycle Transportation Link</u>, or through implementing new or improved Regional Bicycle Barrier Crossings or Major River Bicycle Barrier Crossings (MRBBC)as defined in the 2040 TPP. In addition to providing critical links, projects will be scored on their ability to correct deficiencies and improve the overall safety/security of an existing facility or expand safe biking opportunities with a future multiuse trail or bicycle facility.

Note: Routine maintenance activities on a multiuse trail or bicycle facility are not eligible for funding. As defined by the FHWA, examples of routine maintenance activities include shrub and brush removal or minor drainage improvements. In order to be eligible for funding, reconstruction projects must be replacing a facility at the end of its useful life or include improvements to the facility (e.g., ADA, safety, other deficiencies). Resurfacing of a facility is eligible only if other improvements to the facility are also included in the proposed project.

A. **MEASURE**: Bikeway Network Gaps, Physical Barriers, and Continuity of Bicycle Facilities. (100 Points)

Note: For this criterion, applications will be given the higher of the Part 1 and Part 2 scores as described below. Applicants are encouraged to complete both Parts 1 and 2. If applicants for projects involving Tier 1 regional barriers or Major River Bicycle Barrier Crossings **choose not to complete Part I, it is recommended that they first confirm with Council staff** the Tier 1 or MRBBC status of the project location.

PART 1: Qualitative assessment of project narrative discussing how the project will close a bicycle network gap, create a new or improved physical bike barrier crossing, and/or improve continuity and connections between jurisdictions. Specifically, describe how the project would accomplish the following: **Close a transportation network gap, provide a facility that crosses or circumvents a physical barrier, and/or improve continuity or connections between jurisdictions.**

Bike system gap improvements may include the following:

- Providing a missing link between existing or improved segments of a local transportation network or regional bicycle facility (i.e., regional trail or RBTN alignment);
- Improving bikeability to better serve all ability and experience levels by:
 - o Providing a safer, more protected on-street facility or off-road trail:
 - Improving safety of bicycle crossings at busy intersections (e.g., through signal operations, revised signage, pavement markings, etc.); OR
 - Providing a trail adjacent or parallel to a highway or arterial roadway or improving a bike route along a nearby and parallel lower-volume neighborhood collector or local street.

Physical bicycle barrier crossing improvements include grade-separated crossings (over or under) of rivers and streams, railroad corridors, freeways and expressways, and multi-lane arterials, or enhanced routes to circumvent the barrier by channeling bicyclists to existing safe crossings or grade separations. Surface crossing improvements (at-grade) of major highway and rail barriers that upgrade the bicycle facility treatment or replace an existing facility at the end of its useful life may also be considered as bicycle barrier improvements. (For new barrier

crossing projects, distances to the nearest parallel crossing must be included in the application to be considered for the full allotment of points under Part 1).

Examples of continuity/connectivity improvements may include constructing a bikeway across jurisdictional lines where none exists or upgrading an existing bicycle facility treatment so that it connects to and is consistent with an adjacent jurisdiction's bicycle facility.

RESPONSE: (Limit 2,800 characters; approximately 400 words):

PART 2: Regional Bicycle Barrier Crossing Improvements and Major River Bicycle Barrier Crossings

DEFINITIONS:

Regional Bicycle Barrier Crossing Improvements include crossings of barrier segments within the "Regional Bicycle Barrier Crossing Improvement Areas" as updated in the 2019 Technical Addendum to the Regional Bicycle Barriers Study and shown in the RBBS online map (insert link to forthcoming RBBS Online Map). Projects must create a new regional barrier crossing, replace an existing regional barrier crossing at the end of its useful life, or upgrade an existing barrier crossing to a higher level of bike facility treatment, to receive points for Part 2.

Major River Bicycle Barrier Crossings include all existing and planned highway and bicycle/pedestrian bridge crossings of the Mississippi, Minnesota and St. Croix Rivers as identified in the 2018 update of the 2040 Transportation Policy Plan. Projects must create a new major river bicycle barrier crossing, replace an existing major river crossing at the end of its useful life, or upgrade the crossing to a higher level of bike facility treatment, to receive points for Part 2.

Projects that construct new or improve existing Regional Bicycle Barrier Crossings or Major River Bicycle Barrier Crossings will be assigned points as follows:

- Tier 1 Regional Bicycle Barrier Crossing Improvement Area segments & any Major River Bicycle Barrier Crossings: □ (100 Points)
- Tier 2 Regional Bicycle Barrier Crossing Improvement Area segments: ☐ (75 Points)
- Tier 3 Regional Bicycle Barrier Crossing Improvement Area segments: ☐ (50 Points)
- Crossings of non-tiered Regional Bicycle Barrier segments: ☐ (25 Points)
- No improvements to barrier crossings □ (0 Points)

Projects that improve crossings of multiple regional bicycle barriers receive bonus points (except Tier 1 & MRBBCs) : ☐ (+15 Points)

SCORING GUIDANCE (100 Points)

Project scores for Criterion 4.A will be the **higher of the Part 1 and Part 2 sub-scores**, to be determined as follows:

Part 1 (Qualitative Assessment): The project that best closes a bicycle network gap, provides a facility that crosses or circumvents a physical barrier, and/or improves continuity or connections between jurisdictions will receive the full 100 points. Remaining projects will receive a share of the full points at the scorer's discretion. Multiple projects may receive the highest possible score of 100

points based on this assessment. Projects should be compared and rated irrespective to the assigned scores they may receive under Part 2.

OR

Part 2: (Quantitative Assignment): Scorer will assign points based on the project's standing in relation to the Regional Bicycle Barrier Crossing Improvement Areas and Major River Bicycle Barrier Crossings as follows:

- Tier 1 Regional Bicycle Barrier Crossing Improvement Area segments & Major River Bicycle Barrier Crossings (100 points)
- Tier 2 Regional Bicycle Barrier Crossing Improvement Area segments (75 Points)
- Tier 3 Regional Bicycle Barrier Crossing Improvement Area segments (50 Points)
- Crossings of non-tiered Regional Bicycle Barriers (i.e., barrier segments that are outside of the Regional Bicycle Barrier Crossing Improvement Areas) (25 Points)
- For projects that do not create or improve a regional or major river bicycle barrier crossing, Part 2 is not applicable and the score for Part 1 will be used as the project score for this measure.

Projects that improve crossings of multiple Regional Bicycle Barriers will receive 15 bonus points in addition to their Tier 2, Tier 3, or non-tiered regional barrier segment-based points. (This does not apply to Tier 1 barrier crossings or MRBBC projects which already receive the maximum points possible.)

B. **MEASURE**: Discuss how the project will correct existing deficiencies or address an identified safety or security problem on the facility. The applicant should also include any available project site-related safety data (e.g. crash data, number of conflict points to be eliminated by the project by type of conflict (bicyclist/pedestrian, bicyclist/vehicle, pedestrian/vehicle, and vehicle/vehicle)) to demonstrate the magnitude of the existing safety problem. Where available, use of local crash data for the project length is highly encouraged. If the agency submitting the application has access to MnCMAT, crash data from that system can be used as part of the submittal. Crashes involving bicyclists and pedestrians should be reported for the latest available 10-year period. As part of the response, demonstrate that the project improvements will reduce the crash potential and provide a safer environment (by referencing crash reduction factors or safety studies) and/or correct a deficiency. (150 Points)

RESPONSE: (Limit 2,800 characters; approximately 400 words):

MULTIUSE TRAILS/BICYCLE FACILITIES SCORING GUIDANCE (150 Points)

The applicant will receive the points shown below, based on the magnitude of the deficiencies or safety issues and the quality of the improvements, as addressed in the response. The scorer will first place each project into one of the two categories below based on whether crash data is cited as part of the response. The project with the most extensive improvements will receive the full points for each category. Remaining projects will receive a share of the full points as listed below.

- A. For applicants that provide actual bicycle and pedestrian crash data to demonstrate the magnitude of the existing safety problem only. Project also demonstrates that the project will reduce the crash potential and provide a safer environment and/or correct a deficiency. The project that will reduce the most crashes will receive 150 points. The other projects in this category will receive a proportional share between 76 and 150 points (i.e., a project that reduces one-half of the crashes of the top project would receive 125 points): 76 to 150 Points
- B. For applicants that do not provide actual bicycle and pedestrian crash data. However, the applicant demonstrates the project's ability to reduce the risk for bicycle and pedestrian crashes with the reduction of modal conflict points (bike/pedestrian, bike/vehicle, pedestrian/vehicle, and vehicle/vehicle), safety improvements that address these modal conflicts, or the project's ability to correct deficiencies. The top project will receive 100 points while other projects will receive a portion of the 100 points based on the quality of the project and response: 0 to 100 Points

5. Multimodal Elements and Connections (100 Points)

This criterion measures how the project improves the travel experience, safety, and security for other modes of transportation, provides strong connections, and addresses the safe integration of these modes.

A. **MEASURE**: Discuss any transit or pedestrian elements that are included as part of the project and how they improve the travel experience, safety, and security for users of these modes. Applicants should make sure that new multimodal elements described in the response are accounted for as part of the cost estimate form earlier in the application. Also, describe the existing transit and pedestrian connections. Furthermore, address how the proposed bikeway project safely integrates all modes of transportation (i.e., bicyclists, transit, pedestrians, and vehicles). Applicants should note if there is no transit service in the project area and identify supporting studies or plans that address why a mode may not be incorporated in the project.

RESPONSE: (400 words or less):

SCORING GUIDANCE (100 Points)

The project with the most comprehensive enhancements to the travel experience and safe integration of other modes, as addressed in the required response, will receive the full points. Remaining projects will receive a share of the full points at the scorer's discretion. The project score will be based on the quality of the improvements, as opposed to being based solely on the number of modes addressed. Projects that include the transit or pedestrian elements as part of the project should receive slightly more points than existing or planned multimodal facilities on parallel routes, consistent with the supporting plans and studies.

6. Risk Assessment (130 Points)

This criterion measures the number of risks associated with the project. High-risk applications increase the likelihood that projects will withdraw at a later date. If this happens, the region is forced to reallocate the federal funds in a short amount of time or return them to the US Department of Transportation. These risks are outlined in the checklist in the required Risk Assessment.

A. **MEASURE**: Applications involving construction must complete the Risk Assessment. This checklist includes activities completed to-date, as well as an assessment of risks (e.g., right-of-way acquisition, proximity to historic properties, etc.).

RESPONSE (Complete Risk Assessment):

Please check those that apply and fill in anticipated completion dates for all projects, except for nNew/expanded transit service projects will receive full credit for items 2-5 but must fill out item 1. or tTransit vehicle purchases will receive full credit.

1. Public Involvement (20 Percent of Points)

Projects that have been through a public process with residents and other interested public entities are more likely than others to be successful. The project applicant must indicate that events and/or targeted outreach (e.g., surveys and other web-based input) were held to help identify the transportation problem, how the potential solution was selected instead of other options, and the public involvement completed to date on the project. The focus of this section is on the opportunity for public input as opposed to the quality of input. NOTE: A written response is required and failure to respond will result in zero points.

List Dates of most recent meetings and outreach specific to this project:

 Meeting with general public: Meeting with partner agencies: Targeted online/mail outreach: Number of respondents: 	
100% Multiple types of targeted outreach efforts (such outreach) Meetings specific to this project with the general been used to help identify the project need.	
75% Targeted outreach specific to this project with the agencies have been used to help identify the project need	
50% At least one meeting specific to this project with the help identify the project need.	the general public has been used to
50% At least one meeting online/mail outreach effort segeneral public key partner agencies has been used to he	
25% No meeting or outreach specific to the project waidentified through meetings and/or outreach related to a la	
0% No outreach has led to the selection of this project	t.
RESPONSE (Limit 2,800 characters; approximately 400 words). Des	scribe the type(s) of outreach

selected for this project (i.e., online or in-person meetings, surveys, demonstration projects), the method(s) used to announce outreach opportunities, and how many people participated. Include any public website links to outreach opportunities.:

2. Layout (25 Percent of Points)

Layout should includes proposed geometrics and existing and proposed right-of-way boundaries. A basic layout should include a base map (north arrow; scale; legend;* city and/or county limits; existing ROW, labeled; existing signals;* and bridge numbers*) and

proposed signals;* and proposed ROW). An aerial photograph with a line showing the project's termini does not suffice and will be awarded zero points. *If applicable 100% Layout approved by the applicant and all impacted jurisdictions (i.e., cities/counties/MnDOT that the project goes through or agencies that maintain the roadway(s)). If a MnDOT trunk highway is impacted, approval by MnDOT must have occurred to receive full points.- A PDF of the layout must be attached along with letters from each jurisdiction to receive points. 100% A layout does not apply (signal replacement/signal timing, stand-alone streetscaping, minor intersection improvements). Applicants that are not certain whether a layout is required should contact Colleen Brown at MnDOT Metro State Aid colleen.brown@state.mn.us. 75% For projects where MnDOT trunk highways are impacted and a MnDOT Staff Approved layout is required. Layout approved by the applicant and all impacted local jurisdictions (i.e., cities/counties), and layout review and approval by MnDOT is pending. A PDF of the layout must be attached along with letters from each jurisdiction to receive points. 50% Layout completed but not approved by all jurisdictions. A PDF of the layout must be attached to receive points. 25% Layout has been started but is not complete. A PDF of the layout must be attached to receive points. 0% Layout has not been started 3. Anticipated date or date of completion: 4.3. Review of Section 106 Historic Resources (15 Percent of Points) 100% No known historic properties eligible for or listed in the National Register of Historic Places are located in the project area, and project is not located on an identified historic bridge 100% There are historical/archeological properties present but determination of "no historic properties affected" is anticipated. 80% Historic/archeological property impacted; determination of "no adverse effect" anticipated Historic/archeological property impacted; determination of "adverse effect" 40% anticipated 0% Unsure if there are any historic/archaeological properties in the project area. Project is located on an identified historic bridge:

design data (proposed alignments: bike and/or roadway lane widths: shoulder width:*

100% Right-of-way, permanent or temporary easements, and MnDOT agreer use permit either not required or all have been acquired	nent/limited-
50% Right-of-way, permanent or temporary easements, and/or MnDOT agreement/limited-use permit required, plat, legal descriptions, or official map	complete
25% Right-of-way, permanent or temporary easements, and/or MnDOT agreement/limited-use permit required, parcels identified	
0% Right-of-way, permanent or temporary easements, and/or MnDOT agreer use permit required, parcels not all identified	nent/limited-
Anticipated date or date of acquisition	
6.5. Railroad Involvement (15 Percent of Points)	
100% No railroad involvement on project or railroad Right-of-Way agreement (include signature page, if applicable)	t is executed
50% Railroad Right-of-Way Agreement required; negotiations have begun	
0% Railroad Right-of-Way Agreement required; negotiations have not beg	un.
Anticipated date or date of executed Agreement	

SCORING GUIDANCE (130 Points)

5.4.

Right-of-Way (25 Percent of Points)

The applicant with the most points on the Risk Assessment (more points equate to less project risk) will receive the full points for the measure. Remaining projects will receive a proportional share of the full points. For example, if the application being scored had 40 points and the top project had 70 points, this applicant would receive (40/70)*130 points or 74 points.

7. Cost Effectiveness (100 Points)

This criterion will assess the project's cost effectiveness based on the total TAB-eligible project cost and total points awarded in the previous 6 criteria.

- A. **MEASURE**: This measure will calculate the cost effectiveness of the project. Metropolitan Council staff will divide the number of points awarded in the previous criteria by the TAB-eligible project cost (not including noise walls).
- Cost effectiveness = total number of points awarded in previous criteria/total TAB-eligible project cost (not including noise walls)

RESPONSE: (This measure will be calculated after the scores for the other measures are tabulated by the Scoring Committee):

Multiuse Trails and Bicycle Facilities

•	Total Project Cost (entered in Project Cost Form):	(automatically
	calculated)	
•	Enter amount of Noise Walls:	
•	Points Awarded in Previous Criteria: (entered by Metropolitan C	Council staff)

SCORING GUIDANCE (100 Points)

The applicant with the most points (i.e., the benefits) per dollar will receive the full points for the measure. Remaining projects will receive a proportionate share of the full points. For example, if the top project received .0005 points per dollar and the application being scored received .00025 points per dollar, this applicant would receive (.00025/.0005)*100 points or 50 points.

The scorer for this measure will also complete a reasonableness check of the total project cost that is used for this measure. The scorer may follow up with the applicant to clarify any questions. Up to 50 percent of points awarded for this measure can be deducted if the scorer does not believe that the cost estimate is reasonable.

TOTAL: 1,100 POINTS

Pedestrian Facilities (Sidewalks, Streetscaping, And ADA)

Prioritizing Criteria and Measures

September 15, 2021

Purpose: To fund pedestrian facility projects that focus on increasing the availability and attractiveness of walking or rolling by improving safety and removing gaps in the system.

Definition: A project that primarily benefits pedestrians as opposed to multiple types of non-motorized users. Most non-motorized projects should apply in the Multiuse Trail and Bicycle Facilities application category. All projects must relate to surface transportation. A facility may serve both a transportation purpose and a recreational purpose; a facility that connects people to recreational destinations may be considered to have a transportation purpose. Multiuse trail bridges or underpasses should apply in the Multiuse Trail and Bicycle Facilities application category instead of this application category given the nature of the users and the higher maximum awards. Routine maintenance activities on a pedestrian facility are not eligible for funding. As defined by the FHWA, examples of routine maintenance activities include shrub and brush removal or minor drainage improvements. In order to be eligible for funding, reconstruction projects must be replacing a facility at the end of its useful life or include improvements to the facility (e.g., ADA, safety, other deficiencies). Resurfacing of a facility is eligible only if other improvements to the facility are also included in the proposed project.

Examples of Pedestrian Facility Projects:

- Sidewalks
- Streetscaping
- Americans with Disabilities Act (ADA) improvements
- Making similar improvements in a concentrated geographic area, such as sidewalk gap closure throughout a defined neighborhood or downtown area

Scoring:

Criteria	and Measures	Points	% of Total Points
1.	Role in the Regional Transportation System and Economy	150	14%
	Measure A - Connection to Jobs and Educational Institutions	150	
2.	Potential Usage	150	14%
	Measure A - Existing population within ½ mile	150	
3.	Equity and <u>Affordable</u> Housing Performance	120	11%
	Measure A – Benefits and outreach to disadvantaged populations <u>Engagement</u>	70 <u>36</u>	
	Measure B – Equity population benefits and impacts	<u>48</u>	
	Measure C – Housing Performance Score/ aAffordable housing connectionaccess	50	
4.	Deficiencies and Safety	300	27%
	Measure A - Barriers overcome or gaps filled	120	

Criteria and Measures	Points	% of Total Points
Measure B - Deficiencies corrected or safety problems addressed	d 180	
5. Multimodal Facilities and Existing Connections	150	14%
Measure A - Transit or bicycle elements of the project and connections	150	
6. Risk Assessment/Public Engagement	130	12%
Measure A - Risk Assessment Form	130	
7. Cost Effectiveness	100	9%
Measure A – Cost effectiveness (total points awarded/total projectost)	et 100	
Total	1,100	

1. Role in the Regional Transportation System and Economy (150 Points)

This criterion measures the regional significance of the project, including the project's connections to jobs, Educational Institutions, and people.

A. **MEASURE**: Reference the "Regional Economy" map generated at the beginning of the application process. Report the existing employment and educational institution enrollment within 1/2 mile of the project. Existing employment will be measured by summing the employment located in the Census block groups that intersect the 1/2-mile buffer. Enrollment at public and private post-secondary institutions will also be measured.

RESPONSE: (Select all that apply, based on the "Regional Economy" map):

- Existing Employment Within One-Half Mile:
- Existing Post-Secondary Enrollment Within One-Half Mile:

Upload the "Regional Economy" map used for this measure.

SCORING GUIDANCE (150 Points)

The applicant with the highest combined total employment and post-secondary education enrollment will receive the full points for this measure. Remaining projects will receive a proportionate share of the full points. For example, if the application being scored had 1,000 workers/students within 1/2 mile and the top project had 1,500 workers/students, this applicant would receive (1,000/1,500)*150 points or 100 points.

Using the Metropolitan Council model, all Census block groups that are included within or intersect the buffer area around the project will be included in the analysis.

In the case of multiple project locations, the employment and post-secondary enrollments around each length or point will be added together.

2. Potential Usage (150 Points)

This criterion quantifies the project's potential usage based on the existing population adjacent to the project.

A. **MEASURE**: Reference the "Population Summary" map generated at the beginning of the application process. Report the existing population within 1/2-mile, as depicted on the "Population Summary" map.

RESPONSE: (Data from the "Population Summary" map):

Existing Population Within One-Half Mile:

Upload the "Population Summary" map used for this measure.

SCORING GUIDANCE (150 Points)

The applicant with the highest population will receive the full 150 points, as will the applicant with the highest number of jobs. Remaining projects will receive a proportional share of the full points. For example, if the application being scored had 1,000 people within 1/2 mile and the top project had 1,500 people, this applicant would receive (1,000/1,500)*150 points or 100 points.

Using the Metropolitan Council model, all Census block groups that are included within or intersect the buffer area around the project will be included in the analysis.

In the case of multiple project locations, population around each length or point will be added together.

3. Equity and Affordable Housing Performance (120 Points)

This criterion addresses the <u>Council's role in advancing equity</u> by examining how a project directly <u>provides</u> benefits to, or impacts (<u>positivelypositive</u> and <u>negatively</u>) <u>Black, Indigenous, and People of Color (BIPOC) populations, negative</u>) low-income populations, people of color, people with disabilities, youth, <u>older adults, and residents of affordable housing and the elderly</u>. The criterion evaluates whether the applicant engaged these populations to identify transportation needs and potential solutions and how the project will address these identified needs. The criterion also evaluates a community's overall efforts to implement affordable housing and how the project improves multimodal access to affordable housing <u>residents</u>.

- A. MEASURE: Socio-Economic Equity
- A. Sub-measure: Equity Population Engagement (0 to <u>3630</u> points). This measure is a qualitative scoring measure.

): A successful project is one that is the result of active engagement of Black, Indigenous, and People of Color populations, low-income populations, people of color, persons with disabilities, youth, older adults, and residents in affordable housing, and the elderly. Engagement should occur prior to and during projecta project's development, with the intent to provide direct benefits to, or solve, an expressed transportation issue, while also limiting and mitigating any negative impacts.

- i. _-Describe and map the location of any Black, Indigenous, and People of Color populations, low-income populations, people of color, disabled populations, youth, or older adults the elderly within a ½ mile of the proposed project. -Describe how these populations relate to regional context. Location of affordable housing will be addressed in Measure C.
- ii. Describe how Black, Indigenous, and People of Color populations, low-income populations, persons with disabilities, youth, older adults, and residents in affordable housing specific

populations were engaged and provided outreach to, whether through community planning efforts, project needs identification, or during the project development process.

- <u>iii.</u> Describe the progression of engagement activities in this project. A full response should <u>answer these questions:</u>
 - 1. What Describe what engagement methods and tools were used?
 - 2. How did you engage and how the input is reflected in the projects' purpose and need and design. Elements of quality engagement include: outreach and engagement to specific communities and populations that are likely to be directly impacted by the project?
 - 3. What; techniques did you use to reach out to populations traditionally not involved in community engagement related to transportation projects?
 - 4. How were the project's purpose and need identified?
 - 5. How was the community engaged as the project was developed and designed?
 - 6. How did you provide multiple opportunities for of Black, Indigenous,; feedback from these populations identifying potential positive and People of Color populations, low-income populations, persons with disabilities, youth, older adults, and residents in affordable housing to engage at different points of project development?
 - 7. How did engagement influence the project plans or negative elements of the proposed project through engagement, study recommendations? How did you share back findings with community and re-engage to assess responsiveness of these changes?
 - 1.8. , or plans that provide feedback from populations that may be impacted by the proposed project. If applicable, relevant, describe how will NEPA or Title VI regulations will guide engagement activities?

(Limit <u>2,800</u> 1,400 characters; approximately <u>400</u> 200 words):	

SCORING GUIDANCE (0 to 36 points)

Each application will be qualitatively scored based on the available points and will receive the number of points awarded.

B. <u>MEASURESub-measure</u>: Equity Population Benefits and Impacts (0 to <u>48</u>40 points). This measure): A successful project is a qualitative scoring measure.

<u>Successful projects are one that has been</u> designed to provide direct benefits to <u>Black</u>, <u>Indigenous</u>, <u>and People of Color populations</u>, low-income populations, <u>people of color</u>, persons with disabilities, youth, <u>older adults</u>. <u>and the elderly</u>. All projects must mitigate potential negative benefits as required under federal law. Projects that are designed to provide benefits go beyond the mitigation requirement to proactively provide transportation benefits and solve transportation issues experienced by Equity populations. <u>Benefits to residents of affordable</u> housing are addressed in Measure C.

(0 to 40 points) Describe the project's benefits to Black, Indigenous, and People of Color populations, low-income populations, people of color, children, people with disabilities, youth, and older adults the elderly. Benefits could relate to:

- pedestrian and bicycle safety improvements;
- -public health benefits;
- -direct access improvements for residents or improved access to destinations such as
 jobs, school, health care, or other; or other; travel time improvements; gap closures; new
 transportation services or modal options, leveraging of other beneficial projects and
 investments; and/or community connection and cohesion improvements. Note that this is
 not an exhaustive list.

(Limit 2,800 characters; approximately 400 words):

- travel time improvements;
- gap closures;
- new transportation services or modal options;
- leveraging of other beneficial projects and investments;
- and/or community connection and cohesion improvements.

This is not an exhaustive list. A full response will support the benefits claimed, identify benefits specific 10 to Equity populations residing or engaged in activities near the project area, identify benefits addressing a transportation issue affecting Equity populations specifically identified through engagement, and substantiate benefits with data.

Acknowledge and describe 0 points) Describe any negative project impacts to Black, Indigenous, and People of Color populations, low-income populations, people of color, children, people with disabilities, youth, and older adults. Describe and the elderly created by the project, along with measures that will be taken to mitigate these them. Negative impacts. Unidentified or unmitigated negative impacts may that are not adequately mitigated can result in a reduction in points.

(Limit 2,800 characters; approximately 400 words):							

Below is a list of potential negative impacts. This Note that this is not an exhaustive list.

- Increased difficulty in street crossing caused by increased roadway width, increased traffic speed, wider turning radii, or other elements that negatively impact pedestrian access.
- Increased noise.
- Decreased pedestrian access through sidewalk removal / narrowing, placement of barriers along the walking path, increase in auto-oriented curb cuts, etc.
- Project elements that are detrimental to location-based air quality by increasing stop/start
 activity at intersections, creating vehicle idling areas, directing an increased number of
 vehicles to a particular point, etc.
- Increased speed and/or "cut-through" traffic.
- Removed or diminished safe bicycle access.
- Inclusion of some other barrier to access to jobs and other destinations.

(Limit 2,800 characters; approximately 400 words):	

SCORING GUIDANCE (0 to 48 points)

Each application will be qualitatively scored based on the available points and will receive the number of points awarded.

- B. MEASURE: Affordable Housing Access (0 to 36 points). Displacement of residents and businesses.
- C. Mitigation of temporary construction/implementation impacts such as dust; noise; reduced access for travelers and to businesses; disruption of utilities; and eliminated street crossings.
- D. Other
- C. Sub-measure: Bonus Points (0 to This measure is a qualitative scoring measure.

Describe any affordable housing developments—existing, under construction, or planned—within ½ mile of the proposed project. The applicant should note the number of existing subsidized units, which will be provided on the Socio-Economic Conditions map. Applicants can also describe other types of affordable housing (e.g., naturally-occurring affordable housing, manufactured housing) and under construction or planned affordable housing that is within a half mile of the project. If applicable, the applicant can provide self-generated PDF maps to support these additions. Applicants are encouraged to provide a self-generated PDF map describing how a project connects affordable housing residents to destinations (e.g., childcare, grocery stores, schools, places of worship).

Describe the project's benefits to current and future affordable housing residents within ½ mile of the project. Benefits must relate to affordable housing residents. Examples may include:

- specific direct access improvements for residents
- improved access to destinations such as jobs, school, health care or other;
- new transportation services or modal options;
- and/or community connection and cohesion improvements.

This is not an exhaustive list. A full response will support the benefits claimed, identify benefits specific to residents of affordable housing, identify benefits addressing a transportation issue affecting residents of affordable housing specifically identified through engagement, and substantiate benefits with data.

(Limit 2,800 characters; approximately 400 words):

SCORING GUIDANCE (36 points)

The project that best provides meaningful improvements to access to affordable housing units will receive the full 36 points. Multiple projects may receive the highest possible score of 36 points based on this assessment. Remaining projects will receive a share of the full points at the scorer's discretion.

E.D. BONUS POINTS (0 TO 25 POINTS ABOVE THE TOTAL CRITERION

<u>POINTS</u>):points) Those projects that score at least 80% of the maximum total points available through <u>Measures A, B,sub-measures 1</u> and <u>C2</u> will be awarded bonus points based on the geographic location of the project. These points will be assigned as follows, based on the highest-scoring geography the project contacts:

- 25 points to projects within an Area of Concentrated Poverty with 50% or more people of color
- 20 points to projects within an Area of Concentrated Poverty
- 15 points to projects within census tracts with the percent of population in poverty or population of color above the regional average percent
- 10 points for all other areas

Upload the "Socio-Economic Conditions" map used for this measure.

RESPONSE (Select one, based on the "Socio-Economic Conditions" map):

- Project is located in an Area of Concentrated Poverty where 50% or more of residents are people of color (ACP50): □
- Project is located in an Area of Concentrated Poverty: □
- Project's census tracts are above the regional average for population in poverty or population of color: □
- Project located in a census tract that is below the regional average for population in poverty or populations of color, or includes children, people with disabilities, or the elderly: □

SCORING GUIDANCE	(0 to 2570 Points)
-------------------------	--------------------

Each application will be qualitatively scored based on the available points for each measure and will receive the number of points awarded.—If the applicant receives at least 80% of the available points in Measures A, B, and C (, i.e.g., 96., 40 points for the Bicycle and Pedestrian Roadway applications), the project will receive Bonus points as described under sub-measure 3. If an applicant qualifies for Bonus points it may will result in an a Socio-Economic Equity and Affordable Housing score of more than the total points available.

F. **MEASURE**: Projects will be scored based on two housing measures: 1. the 2019 Housing Performance Score for the city or township in which the project is located (40 points) and 2. the project's connection to affordable housing (10 points) as described below.

Part 1 (40 points): Housing Performance Score

A city or township's housing performance score is calculated annually by the Metropolitan Council using data from four categories: new affordable or mixed-income housing completed in the last ten years; preservation projects completed in the last seven years and/or substantial

rehabilitation projects completed in the last three years; housing program participation and production, and housing policies and ordinances; and characteristics of the existing housing stock. Data for the housing performance scores are updated each year by the Council, and the city or township is provided with an opportunity to review and revise the information

Council staff will use the most current housing score for each city or township. If the project is located in more than one jurisdiction, the points will be awarded based on a weighted average using length or population of the project in each jurisdiction. If a project is located in a city or township with no allocation of affordable housing need (either there is no forecasted household growth or the area does not have land to support sewered development), the project will not be disadvantaged by this measure and the project's total score will be adjusted during scoring to remove this scoring measure.

RESPONSE: (NOTE: The below bullets vary slightly by funding category)

	City/Township:	
	Oity/ Township.	
_	Total project cost:	
•	Total project cost.	
_	Length of Segment within each City/Township.	
	Length of Deginent Within each Oity/Township.	
•	 Percent of total funds to be spent within City/Tox 	wnship:

Part 2 (10 points): Affordable Housing Access

This measure is a qualitative scoring measure. Describe and map any affordable housing developments—planned, under construction or existing, within ½ mile of the proposed project. The applicant should note the development stage, number of units, number of bedrooms per unit, and level of affordability using 2019 affordability limits. Also note whether the affordability is guaranteed through funding restrictions (i.e. LIHTC, 4d) or is unsubsidized, if housing choice vouchers are/will be accepted, and if there is a fair housing marketing plan required or in place.

Describe how the proposed project will improve or impact access for residents of the affordable housing locations within ½ mile of the project. This should include a description of improved access by all modes, automobiles, transit, bicycle and pedestrian access. Since residents of affordable housing are more likely not to own a private vehicle, higher points will be provided to roadway projects that include other multimodal access improvements.

RESPONSE:

(Limit 2,100 characters; approximately 300 words):

4. Deficiencies and Safety (300 Points)

This criterion addresses the project's ability to improve the overall safety of an existing or future pedestrian facility. This includes how the project will overcome physical barriers or system gaps, correct deficiencies, and/or fix a safety problem.

A. **MEASURE**: Discuss how the project will overcome barriers (i.e., bridge or tunnel), fill gaps, or connect system segments in the pedestrian network. The applicant should include a description of barriers and gap improvements for the project. If the project is crossing or circumventing a barrier (e.g., river, stream, railroad corridor, freeway, or multi-lane highway), the applicant should describe the magnitude of the barrier (number of lanes, average daily traffic, posted

speed, etc.) and how the proposed project will improve travel across or around that barrier. The description should include distance to and condition of the nearest parallel crossing of the barrier, including the presence or absence of pedestrian facilities, number of lanes, average daily traffic, and posted speed limit. The description should also include details of any project elements that advance needs prioritized in an ADA Transition Plan. (120 Points)

RESPONSE (Limit 2,800 characters; approximately 400 words):

SCORING GUIDANCE (120 Points)

The applicant will receive up to 120 points if the response shows that the project overcomes a physical barrier or system gap. The project that most meets the intent will receive the maximum points. Remaining projects will receive a portion of the maximum points based on the response. Projects that do not fulfill the intent of the measure will receive 0 points.

B. **MEASURE**: Discuss how the project will correct existing deficiencies or address an identified safety or security problem on the facility. The applicant should also include any available project site-related safety data (e.g. crash data, number of conflict points to be eliminated by the project by type of conflict (bicyclist/pedestrian, bicyclist/vehicle, pedestrian/vehicle, and vehicle/vehicle)) to demonstrate the magnitude of the existing safety problem. Where available, use of local crash data for the project length is highly encouraged. If the agency submitting the application has access to MnCMAT, crash data from that system can be used as part of the submittal. Crashes involving bicyclists and pedestrians should be reported for the latest available 10-year period. As part of the response, demonstrate that the project improvements will reduce the crash potential and provide a safer environment (by referencing crash reduction factors or safety studies) and/or correct a deficiency.

RESPONSE (Limit 2,800 characters; approximately 400 words):

PEDESTRIAN SCORING GUIDANCE (180 Points)

The applicant will receive the points shown below, based on the magnitude of the deficiencies or safety issues and the quality of the improvements, as addressed in the response. The scorer will first place each project into one of the two categories below based on whether crash data is cited as part of the response. The project with the most extensive improvements will receive the full points for each category. Remaining projects will receive a share of the full points as listed below.

For applicants that provide actual bicycle and pedestrian crash data to demonstrate the magnitude of the existing safety problem only. Project also demonstrates that the project will reduce the crash potential and provide a safer environment and/or correct a deficiency. The project that will reduce the most crashes will receive 180 points. The other projects in this category will receive a proportional share between 101 and 180 points (i.e., a project that reduces one-half of the crashes of the top project would receive 150 points): 101 to 180 Points

For applicants that do not provide actual bicycle and pedestrian crash data. However, the applicant demonstrates the project's ability to reduce the risk for bicycle and pedestrian crashes with the reduction of modal conflict points (bike/pedestrian, bike/vehicle, pedestrian/vehicle, and vehicle/vehicle), safety improvements that address these modal conflicts, or the project's ability to correct deficiencies. The top project will receive 120 points based on the quality of the project and response: 0 to 120 Points

5. Multimodal Elements and Connections (150 Points)

This criterion measures how the project improves the travel experience, safety, and security for other modes of transportation, provides strong connections, and addresses the safe integration of these modes.

A. **MEASURE**: Discuss any transit or bicycle elements that are included as part of the project and how they improve the travel experience, safety, and security for users of these modes. Applicants should make sure that new multimodal elements described in the response are accounted for as part of the cost estimate form earlier in the application. Also, describe the existing transit and bicycle connections. Furthermore, address how the proposed pedestrian facility project safely integrates all modes of transportation (i.e., pedestrians, transit, bicyclists, and vehicles). Applicants should note if there is no transit service in the project area and identify supporting studies or plans that address why mode may not be incorporated into the project.

RESPONSE: (Limit 2,800 characters; approximately 400 words):

SCORING GUIDANCE (150 Points)

The project with the most comprehensive enhancements to the travel experience and safe integration of other modes, as addressed in the required response, will receive the full points. Remaining projects will receive a share of the full points at the scorer's discretion. The project score will be based on the quality of the improvements, as opposed to being based solely on the number of modes addressed. Projects that include the transit or bicycle elements as part of the project should receive slightly more points than existing or planned multimodal facilities on parallel routes, consistent with the supporting plans and studies.

6. Risk Assessment (130 Points)

This criterion measures the number of risks associated with the project. High-risk applications increase the likelihood that projects will withdraw at a later date. If this happens, the region is forced to reallocate the federal funds in a short amount of time or return them to the US Department of Transportation. These risks are outlined in the checklist in the required Risk Assessment.

A. **MEASURE**: Applications involving construction must complete the Risk Assessment. This checklist includes activities completed to-date, as well as an assessment of risks (e.g., right-of-way acquisition, proximity to historic properties, etc.).

RESPONSE: (Complete Risk Assessment):

Please check those that apply and fill in anticipated completion dates for all projects, except for nNew/expanded transit service projects will receive full credit for items 2-5 but must fill out item 1. or tTransit vehicle purchases will receive full credit.

1. Public Involvement (20 Percent of Points)

Projects that have been through a public process with residents and other interested public entities are more likely than others to be successful. The project applicant must indicate that events and/or targeted outreach (e.g., surveys and other web-based input) were held to help identify the transportation problem, how the potential solution was selected instead of other options, and the public involvement completed to date on the project. The focus of this section is on the opportunity for public input as opposed to the quality of input. NOTE: A written response is required and failure to respond will result in zero points.

List Dates of most recent meetings and outreach specific to this project:

Meeting with general public:
Meeting with partner agencies:
Targeted online/mail outreach:
Number of respondents:
100% Multiple types of targeted outreach efforts (such as meetings or online/mail outreach) Meetings specific to this project with the general public and partner agencies have been used to help identify the project need.
75% Targeted outreach specific to this project with the general public and partner
agencies have been used to help identify the project need.

	50% LAt least one meeting specific to this project with the general public has been used to help identify the project need.
	50% At least one meeting online/mail outreach effort specific to this project with the general public key partner agencies has been used to help identify the project need.
	25% No meeting or outreach specific to the project was conducted, but the project was identified through meetings and/or outreach related to a larger planning effort.
	0% ☐ No outreach has led to the selection of this project.
selected f method(s	SE (Limit 2,800 characters; approximately 400 words). Describe the type(s) of outreach or this project (i.e., online or in-person meetings, surveys, demonstration projects), the used to announce outreach opportunities, and how many people participated. Include any obsite links to outreach opportunities.
2.	Layout (25 Percent of Points) Layout should-includes proposed geometrics and existing and proposed right-of-way boundaries. A basic layout should include a base map (north arrow; scale; legend;* city and/or county limits; existing ROW, labeled; existing signals;* and bridge numbers*) and design data (proposed alignments; bike and/or roadway lane widths; shoulder width;* proposed signals;* and proposed ROW). An aerial photograph with a line showing the project's termini does not suffice and will be awarded zero points.
	*If applicable
	100% Layout approved by the applicant and all impacted jurisdictions (i.e., cities/counties/MnDOT-that the project goes through or agencies that maintain the roadway(s)). If a MnDOT trunk highway is impacted, approval by MnDOT must have occurred to receive full points. A PDF of the layout must be attached along with letters from each jurisdiction to receive points.
	100% A layout does not apply (signal replacement/signal timing, stand-alone streetscaping, minor intersection improvements). Applicants that are not certain whether a layout is required should contact Colleen Brown at MnDOT Metro State Aid – colleen.brown@state.mn.us.
	75% For projects where MnDOT trunk highways are impacted and a MnDOT Staff Approved layout is required. Layout approved by the applicant and all impacted local jurisdictions (i.e., cities/counties), and layout review and approval by MnDOT is pending. A PDF of the layout must be attached along with letters from each jurisdiction to receive points.
	50% Layout completed but not approved by all jurisdictions. A PDF of the layout must be attached to receive points.
	25% Layout has been started but is not complete. A PDF of the layout must be attached to receive points.
	0% ☐ Layout has not been started

3. Anticipated date or date of completion:					
4. <u>3.</u>	Rev	iew of Section 106 Historic Resources (15 Percent of Points)			
100%		No known historic properties eligible for or listed in the National Register of Historic Places are located in the project area, and project is not located on an identified historic bridge			
100%		There are historical/archeological properties present but determination of "no historic properties affected" is anticipated.			
80%		Historic/archeological property impacted; determination of "no adverse effect" anticipated			
40%		Historic/archeological property impacted; determination of "adverse effect" anticipated			
0%		Unsure if there are any historic/archaeological properties in the project area.			
Projec	t is lo	cated on an identified historic bridge:			
)% [nt-of-Way (25 Percent of Points) Right-of-way, permanent or temporary easements, and MnDOT agreement/limitedent either not required or all have been acquired			
		Right-of-way, permanent or temporary easements, <u>and/or MnDOT</u> ent/limited-use permit required, <u>-</u> plat, legal descriptions, or official map complete			
	25% Right-of-way, permanent or temporary easements, and/or MnDOT agreement/limited-use permit required, - parcels identified				
0% Right-of-way, permanent or temporary easements, and/or MnDOT agreement/limited-use permit required, parcels not all identified					
Anticipated date or date of acquisition					
6. <u>5.</u>	Rail	road Involvement (15 Percent of Points)			
100%		No railroad involvement on project or railroad Right-of-Way agreement is executed (include signature page, if applicable)			
50%		Railroad Right-of-Way Agreement required; negotiations have begun			
0%		Railroad Right-of-Way Agreement required; negotiations have not begun.			
Anticip	ated	date or date of executed Agreement			

SCORING GUIDANCE (130 Points)

The applicant with the most points on the Risk Assessment (more points equate to less project risk) will receive the full points for the measure. Remaining projects will receive a proportional share of the full points. For example, if the application being scored had 40 points and the top project had 70 points, this applicant would receive (40/70)*50 points or 29 points.

7. Cost Effectiveness (100 Points)

This criterion will assess the project's cost effectiveness based on the total TAB-eligible project cost and total points awarded in the previous criteria.

- A. **MEASURE**: This measure will calculate the cost effectiveness of the project. Metropolitan Council staff will divide the number of points awarded in the previous criteria by the TAB-eligible project cost (not including noise walls).
 - Cost effectiveness = total number of points awarded in previous criteria/total TAB-eligible project cost (not including noise walls)

RESPONSE: (This measure will be calculated after the scores for the other measures are tabulated by the Scoring Committee):

•	Total Project Cost (entered in Project Cost Form): (automatically
	calculated)
•	Enter amount of Noise Walls:
•	Points Awarded in Previous Criteria: (entered by Metropolitan Council staff)

SCORING GUIDANCE (100 Points)

The applicant with the most points (i.e., the benefits) per dollar will receive the full points for the measure. Remaining projects will receive a proportional share of the full points. For example, if the top project received .0005 points per dollar and the application being scored received .00025 points per dollar, this applicant would receive (.00025/.0005)*100 points or 50 points.

The scorer for this measure will also complete a reasonableness check of the total project cost that is used for this measure. The scorer may follow up with the applicant to clarify any questions. Up to 50 percent of points awarded for this measure can be deducted if the scorer does not believe that the cost estimate is reasonable.

TOTAL: 1,100 POINTS

Safe Routes to School Infrastructure

Prioritizing Criteria and Measures

September 15, 2021

<u>Purpose:</u> To fund Safe Route to School infrastructure projects that focus on improving safety around school sites.

Definition: An infrastructure project that is within a two-mile radius and directly benefiting a primary, middle, or high school site.

Examples of Safe Routes to School Infrastructure Projects:

- Sidewalks benefiting people going to the school
- Multiuse trails benefiting people going to the school
- Improved crossings benefiting people going to the school
- Multiple improvements

Scoring:

Criteri	a and Measures	Points	% of Total Points
1.	Relationship between Safe Routes to School Program Elements	250	23%
	Measure A - Describe how project addresses <u>5-6</u> Es* of SRTS program		
	Measure B – Completion of Safe Routes to School Plan or local plan	250	
2.	Potential Usage	250	23%
	Measure A - Average share of student population that bikes or walks	170	
	Measure B - Student population within school's walkshed	80	
3.	Equity and Affordable Housing Performance	120	11%
	Measure A – Benefits and outreach to disadvantaged populations Engagement	70 36	
	Measure B – Equity population benefits and impacts	<u>48</u>	
	Measure C – Housing Performance Score/Affordable housing connectionaccess	50	
4.	Deficiencies and Safety	250	23%
	Measure A - Barriers overcome or gaps filled	100	
	Measure B - Deficiencies corrected or safety problems addressed	150	
5.	Risk Assessment/Public Engagement	130	12%
	Measure A - Public engagement process	45	
	Measure B - Risk Assessment Form	85	
6.	Cost Effectiveness	100	9%
	Measure A – Cost effectiveness (total points awarded/total project cost)	100	
Total		1,100	

- * The 5 Es of Safe Routes to School include Evaluation, Engineering, Education, Encouragement, and Enforcement.
- 1. Relationship between Safe Routes to School Program Elements (250 Points) This criterion assesses the program's ability to integrate the Safe Routes to School Program Elements: Evaluation, Education, Encouragement, Equity, Engagement, and Engineering Engineering, Education, Enforcement, Encouragement, and Evaluation (the 65 Es).
 - A. **MEASURE**: Describe how the SRTS program associated with the project addresses or integrates the <u>5-6</u>Es. The response should include examples, collaborations or partnerships, and planned activities in the near-term (within five years) to further illustrate the incorporation of the <u>56</u>Es into the SRTS program associated with the project.

MnDOT Safe Routes to School guidance defines these elements as follows:

- Evaluation Evaluation helps understand the underlying issues that need to be addressed and understand how the projects and programs of each of the other five "E's" can be most effective.
- Education Teaching children about the broad range of transportation choices, instructing
 them in important lifelong bicycling and walking safety skills, and launching driver safety
 campaigns in the vicinity of schools. Classes and activities that teach children (and their
 parents) bicycle, pedestrian and traffic safety skills, the benefits of bicycling and walking, the
 best routes to get to school, and the positive impacts these activities have on personal
 health and the environment.
- Enforcement Partnering with local law enforcement to ensure traffic laws are obeyed in the vicinity of the schools (this includes enforcement of speeds, yielding to pedestrians, and proper walking and bicycling behaviors) and initiating community enforcements such as a crossing guard program.
- **Encouragement** Using events and activities to promote walking and bicycling.
- Evaluation Equity Monitoring and documenting outcomes and trends through the collection of data before and after the project(s). Assurance that SRTS initiatives benefits all demographic groups, with additional attention toward addressing barriers and ensuring safe and healthy outcomes for lower-income students, students of color, and others that face significant disparities.
- Engagement All Safe Routes to School initiatives should begin by listening to students, families, teachers, and school leaders and working with existing community organizations, and build intentional, ongoing engagement opportunities into the program structure.
- **Engineering** Creating operational and physical improvements to the infrastructure surrounding schools that reduce speeds and potential conflicts with motor vehicle traffic, and establish safer and fully accessible crossings, walkways, trails, and bikeways.

RESPONSE (Limit 2,800 characters; approximately 400 words):

SCORING GUIDANCE (150 Points)

The applicant will receive up to 30 points for each of the five sub-measures based on the program's ability to demonstrate the incorporation of each of the 5 Es through activities completed or to be implemented in the near-term (within five years). Applicants will receive up to the full points for each element at the scorer's discretion. The project that most meets the intent of each of the sub-measure will receive the maximum points (e.g., 30 points for the project that best meets the engineering

element). Remaining projects will receive a portion of the maximum points based on the response. Projects that do not check the box or whose description does not fulfill the intent of the criteria, will receive 0 points.

- Evaluation: 0-30 Points
- Engineering: 0-30 Points
- Education: 0-30 Points
- Enforcement: 0-30 Points
- Encouragement: 0-30 Points
- Engagement: 0-30 Points
- Engineering: 0-30 Points Evaluation: 0-30 Points

The highest-scoring application for this measure will be adjusted to receive the full 150 points. Remaining projects will receive a proportionate share of the full points relative to the proportion of the full points assigned to the highest-scoring project. For example, if the application being scored had 100 points and the top project had 200 points, this applicant would receive (100/200)*150 points or 75 points.

B. **MEASURE**: Confirm that the project is consistent with an adopted Safe Routes to School Plan.

RESPONSE:

- The project, or the issue/barrier being addressed by the project, is specifically named in an adopted Safe Routes to School plan* (100 Points):
- The project, while not specifically named, is consistent with an adopted Safe Routes to School plan highlighting at least one of the school(s) to which it is meant to provide access (75 Points):
- The project is identified in a locally adopted transportation/mobility plan or study and would make a safety improvement, reduce traffic or improve air quality at or near a school (50 points):
- The school(s) in question do not have Safe Routes to School plan(s) (0 Points):

SCORING GUIDANCE (100 Points)

The applicant will receive 100 points if the project is named in a Safe Routes to School plan and 75 points if it is consistent with an adopted Safe Routes to School plan highlighting at least one of the school(s) to which it is meant to provide access. It will receive 50 points if it is discussed as a school-based project in a locally adopted transportation/mobility plan or study.

2. Potential Usage (250 Points)

This criterion quantifies the project's potential impact to existing population.

A. **MEASURE**: Average percent of student population that currently bikes, walks, or takes public transit to school, as identified on the Safe Routes to School student travel tally worksheet. Public transit usage does not refer to school buses. Public transit usage should only be considered when the bus route does not have a stop at the school (since these students must walk or bike to get to the school grounds). (170 Points)

^{*}The Minnesota Department of Transportation has a grant award program for <u>Safe Routes to School Planning</u>.

RES	SPC	NS	BE:
-----	-----	----	-----

Average percent of student population:

SCORING GUIDANCE (170 Points)

The applicant with the highest average share of student population that currently bikes, walks, or takes public transportation to school will receive the full points. Remaining projects will receive a proportionate share of the full points. For example, if the application being scored had 15 percent of the students and the top project had 30 points, this applicant would receive (0.15/0.30)*170 points or 85 points.

B. **MEASURE**: Population of enrolled students within one mile of the elementary school, middle school, or high school served by the project. Enrollment data from the impacted school(s) must be used in this response.

RESPONSE:

Student population within one mile of the school:

SCORING GUIDANCE (80 Points)

The applicant with the highest student population within one mile of the school will receive the full points. Remaining projects will receive a proportionate share of the full points. For example, if the application being scored had 150 students and the top project had 300 points, this applicant would receive (150/300)*80 points or 40 points.

3. Equity and Affordable Housing Performance (120 Points)

This criterion addresses the <u>Council's role in advancing equity</u> by examining how a project directly provides benefits to, or impacts (<u>positivelypositive</u> and <u>negatively</u>) <u>Black, Indigenous, and People of Color (BIPOC) populations, negative</u>) low-income populations, people of color, people with disabilities, youth, <u>older adults, and residents of affordable housing and the elderly</u>. The criterion evaluates whether the applicant engaged these populations to identify transportation needs and potential solutions and how the project will address these identified needs. The criterion also evaluates a community's overall efforts to implement affordable housing and how the project improves multimodal access to affordable housing <u>residents</u>.

- A. MEASURE: Socio-Economic Equity
- A. Sub-measure: Equity Population Engagement (0 to 3630 points). This measure is a qualitative scoring measure.

): A successful project is one that is the result of active engagement of Black, Indigenous, and People of Color populations, low-income populations, people of color, persons with disabilities, youth, older adults, and residents in affordable housing, and the elderly. Engagement should occur prior to and during projecta project's development, with the intent to provide direct benefits to, or solve, an expressed transportation issue, while also limiting and mitigating any negative impacts.

i. _-Describe and map the location of any <u>Black</u>, <u>Indigenous</u>, and <u>People of Color populations</u>, low-income populations, <u>people of color</u>, disabled populations, youth, or <u>older adults</u>the

- elderly within a ½ mile of the proposed project. -Describe how these <u>populations relate to</u> regional context. Location of affordable housing will be addressed in Measure C.
- <u>ii.</u> Describe how Black, Indigenous, and People of Color populations, low-income populations, persons with disabilities, youth, older adults, and residents in affordable housing specific populations were engaged and provided outreach to, whether through community planning efforts, project needs identification, or during the project development process.
- iii. Describe the progression of engagement activities in this project. A full response should answer these questions:
 - 1. What Describe what engagement methods and tools were used?
 - 2. How did you engage and how the input is reflected in the projects' purpose and need and design. Elements of quality engagement include: outreach and engagement to specific communities and populations that are likely to be directly impacted by the project?
 - 3. What; techniques did you use to reach out to populations traditionally not involved in community engagement related to transportation projects?
 - 4. How were the project's purpose and need identified?
 - 5. How was the community engaged as the project was developed and designed?
 - 6. How did you provide multiple opportunities for of Black, Indigenous,; feedback from these populations identifying potential positive and People of Color populations, low-income populations, persons with disabilities, youth, older adults, and residents in affordable housing to engage at different points of project development?
 - 7. How did engagement influence the project plans or negative elements of the proposed project through engagement, study recommendations? How did you share back findings with community and re-engage to assess responsiveness of these changes?
 - 1.8. , or plans that provide feedback from populations that may be impacted by the proposed project. If applicable relevant, describe how will NEPA or Title VI regulations will guide engagement activities?

(Limit <u>2,800</u> 1,400 characters; approximately <u>400</u> 200 words):	

SCORING GUIDANCE (0 to 36 points)

Each application will be qualitatively scored based on the available points and will receive the number of points awarded.

B. <u>MEASURESub-measure</u>: Equity Population Benefits and Impacts (0 to <u>48</u>40 points). This <u>measure</u>: A successful project is <u>a qualitative scoring measure</u>.

<u>Successful projects are one that has been</u> designed to provide direct benefits to <u>Black, Indigenous, and People of Color populations, low-income populations, people of color, persons with disabilities, youth, <u>older adults.</u> and the elderly. All projects must mitigate potential negative benefits as required under federal law.- Projects that are designed to provide benefits go beyond the mitigation requirement to proactively provide transportation benefits and solve</u>

transportation issues experienced by Equity populations. <u>Benefits to residents of affordable housing are addressed in Measure C.</u>

(0 to 40 points) Describe the project's benefits to Black, Indigenous, and People of Color populations, low-income populations, people of color, children, people with disabilities, youth, and older adults the elderly. Benefits could relate to:

- pedestrian and bicycle safety improvements;
- -public health benefits;
- -direct access improvements for residents or improved access to destinations such as
 jobs, school, health care, or other; or other; travel time improvements; gap closures; new
 transportation services or modal options, leveraging of other beneficial projects and
 investments; and/or community connection and cohesion improvements. Note that this is
 not an exhaustive list.
- travel time improvements;
- gap closures;
- new transportation services or modal options;
- leveraging of other beneficial projects and investments;
- and/or community connection and cohesion improvements.

This is not an exhaustive list. A full response will support the benefits claimed, identify benefits specific 10 to Equity populations residing or engaged in activities near the project area, identify benefits addressing a transportation issue affecting Equity populations specifically identified through engagement, and substantiate benefits with data.

Acknowledge and describe <u>0 points</u>) <u>Describe</u> any negative <u>project</u> impacts to <u>Black</u>, <u>Indigenous</u>, and <u>People of Color populations</u>, low-income populations, <u>people of color</u>, children, people with disabilities, <u>youth</u>, <u>and older adults</u>. <u>Describe and the elderly created by the project</u>, <u>along with</u> measures <u>that will be taken</u> to mitigate <u>thesethem</u>. <u>Negative</u> impacts <u>Unidentified or unmitigated negative impacts may</u> <u>that are not adequately mitigated can</u> result in a reduction in points.

(Limit 2,800 characters; approximately 400 words):	

Below is a list of potential negative impacts. This Note that this is not an exhaustive list.

- Increased difficulty in street crossing caused by increased roadway width, increased traffic speed, wider turning radii, or other elements that negatively impact pedestrian access.
- Increased noise.
- Decreased pedestrian access through sidewalk removal / narrowing, placement of barriers along the walking path, increase in auto-oriented curb cuts, etc.
- Project elements that are detrimental to location-based air quality by increasing stop/start
 activity at intersections, creating vehicle idling areas, directing an increased number of
 vehicles to a particular point, etc.
- Increased speed and/or "cut-through" traffic.
- Removed or diminished safe bicycle access.

Inclusion of some other barrier to access to jobs and other destinations.

(Limit 2,800 characters; approximately 400 words):	

SCORING GUIDANCE (0 to 48 points)

Each application will be qualitatively scored based on the available points and will receive the number of points awarded.

- B. MEASURE: Affordable Housing Access (0 to 36 points). Displacement of residents and businesses.
- C. Mitigation of temporary construction/implementation impacts such as dust; noise; reduced access for travelers and to businesses; disruption of utilities; and eliminated street crossings.
- D. Other
- C. Sub-measure: Bonus Points (0 to This measure is a qualitative scoring measure.

Describe any affordable housing developments—existing, under construction, or planned—within ½ mile of the proposed project. The applicant should note the number of existing subsidized units, which will be provided on the Socio-Economic Conditions map. Applicants can also describe other types of affordable housing (e.g., naturally-occurring affordable housing, manufactured housing) and under construction or planned affordable housing that is within a half mile of the project. If applicable, the applicant can provide self-generated PDF maps to support these additions. Applicants are encouraged to provide a self-generated PDF map describing how a project connects affordable housing residents to destinations (e.g., childcare, grocery stores, schools, places of worship).

Describe the project's benefits to current and future affordable housing residents within ½ mile of the project. Benefits must relate to affordable housing residents. Examples may include:

- specific direct access improvements for residents
- improved access to destinations such as jobs, school, health care or other;
- new transportation services or modal options;
- and/or community connection and cohesion improvements.

This is not an exhaustive list. A full response will support the benefits claimed, identify benefits specific to residents of affordable housing, identify benefits addressing a transportation issue affecting residents of affordable housing specifically identified through engagement, and substantiate benefits with data.

(Limit 2,800 characters; approximately 400 words):
SCORING GUIDANCE (36 points)
The project that best provides meaningful improvements to access to affordable housing units will receive the full 36 points. Multiple projects may receive the highest possible score of 36 points based on this assessment. Remaining projects will receive a share of the full points at the scorer's discretion.
E.D. BONUS POINTS (0 TO 25 POINTS ABOVE THE TOTAL CRITERION
POINTS):points) Those projects that score at least 80% of the maximum total points available through Measures measures A, and B, and C will be awarded bonus points based on the geographic location of the project. These points will be assigned as follows, based on the highest-scoring geography the project contacts:
25 points to projects within an Area of Concentrated Poverty with 50% or more people of color
 20 points to projects within an Area of Concentrated Poverty 15 points to projects within census tracts with the percent of population in poverty or population of color above the regional average percent 10 points for all other areas
Upload the "Socio-Economic Conditions" map used for this measure.
RESPONSE (Select one, based on the "Socio-Economic Conditions" map):
 Project is located in an Area of Concentrated Poverty where 50% or more of residents are people of color (ACP50): □
Project is located in an Area of Concentrated Poverty: □
 Project's census tracts are above the regional average for population in poverty or population of color: □
 Project located in a census tract that is below the regional average for population in poverty or populations of color, or includes children, people with disabilities, or the elderly:
SCORING GUIDANCE (0 to 2570 Points)
sh application will be qualitatively scored based on the available points for each measure and will

Each application will be qualitatively scored based on the available points for each measure and will receive the number of points awarded. If the applicant receives at least 80% of the available points in Measures A, B, and C (, i.e.g., 96., 40 points for the Bicycle and Pedestrian Roadway applications), the project will receive Bonus points as described. under Measure C. If an applicant qualifies for Bonus points it maywill result in an a Socio-Economic Equity and Affordable Housing score of more than the total points available.

F. **MEASURE**: Projects will be scored based on two housing measures: 1. the 2019 Housing Performance Score for the city or township in which the project is located (40 points) and 2. the project's connection to affordable housing (10 points) as described below.

Part 1 (40 points): Housing Performance Score

A city or township's housing performance score is calculated annually by the Metropolitan Council using data from four categories: new affordable or mixed-income housing completed in the last ten years; preservation projects completed in the last seven years and/or substantial rehabilitation projects completed in the last three years; housing program participation and production, and housing policies and ordinances; and characteristics of the existing housing stock. Data for the housing performance scores are updated each year by the Council, and the city or township is provided with an opportunity to review and revise the information

Council staff will use the most current housing score for each city or township. If the project is located in more than one jurisdiction, the points will be awarded based on a weighted average using length or population of the project in each jurisdiction. If a project is located in a city or township with no allocation of affordable housing need (either there is no forecasted household growth or the area does not have land to support sewered development), the project will not be disadvantaged by this measure and the project's total score will be adjusted during scoring to remove this scoring measure.

		The helow hullete				
NEOI ONOE.	(1401E:	THE BEIOW BUILDES	vary ongrit	y by	Turiung	oategory /

	City/Township:
	• -
•	- Total project cost:
	· • • —————————————————————————————————
•	Length of Segment within each City/Township:
	· · · · · · · · · · · · · · · · · · ·
•	Percent of total funds to be spent within City/Township:

Part 2 (10 points): Affordable Housing Access

This measure is a qualitative scoring measure. Describe and map any affordable housing developments—planned, under construction or existing, within ½ mile of the proposed project. The applicant should note the development stage, number of units, number of bedrooms per unit, and level of affordability using 2019 affordability limits. Also note whether the affordability is guaranteed through funding restrictions (i.e. LIHTC, 4d) or is unsubsidized, if housing choice vouchers are/will be accepted, and if there is a fair housing marketing plan required or in place.

Describe how the proposed project will improve or impact access for residents of the affordable housing locations within ½ mile of the project. This should include a description of improved access by all modes, automobiles, transit, bicycle and pedestrian access. Since residents of affordable housing are more likely not to own a private vehicle, higher points will be provided to roadway projects that include other multimodal access improvements.

RESPONSE:

(Limit 2,100 characters; approximately 300 words):

4. Deficiencies and Safety (250 Points)

This criterion addresses the project's ability to improve the overall safety of the proposed project area. This includes how the project will overcome physical barriers or system gaps, correct deficiencies, and/or fix a safety problem.

A. **MEASURE**: Reference the "Project to RBTN Orientation" map generated at the beginning of the application process. Discuss how the project will overcome barriers (i.e., bridge or tunnel), fill gaps, or connects system segments in the pedestrian/bicycle network serving a K-12 school. The applicant should include a description of barriers and gap improvements for the project in context with the existing bicycle or pedestrian network serving the school(s). If the project is crossing or circumventing a barrier (e.g., river, stream, railroad corridor, freeway, or multi-lane highway), the applicant should describe the magnitude of the barrier (number of lanes, average daily traffic, posted speed, etc.) and how the proposed project will improve travel across or around that barrier. The description should include distance to and condition of the nearest parallel crossing of the barrier, including the presence or absence of bicycle and pedestrian facilities, number of lanes, average daily traffic, and posted speed limit. (100 Points)

RESPONSE (Limit 2,800 characters; approximately 400 words):

Upload the "Project to RBTN Orientation" map.

SCORING GUIDANCE (100 Points)

The applicant will receive up to 100 points if the response shows that the project overcomes a physical barrier or system gap. The project that most meets the intent will receive the maximum points. Remaining projects will receive a portion of the maximum points based on the response. Projects that do not check the box or whose descriptions do not fulfill the intent of the criteria, will receive 0 points.

B. MEASURE: Discuss how the project will correct existing deficiencies or address an identified safety or security problem on the facility or within the project site. Address how these improvements will make bicycling and walking to the school a safer and appealing transportation alternative. Include any available project site-related safety data (e.g. crash data, number of conflict points to be eliminated by the project by type of conflict (bicyclist/pedestrian, bicyclist/vehicle, pedestrian/vehicle, and vehicle/vehicle)) to demonstrate the magnitude of the existing safety problem. Where available, use of local crash data for the project length is highly encouraged. If the agency submitting the application has access to MnCMAT, crash data from that system can be used as part of the submittal. Crashes involving bicyclists and pedestrians should be reported for the latest available10-year period. As part of the response, demonstrate that the project improvements will reduce the crash potential and provide a safer environment (by referencing crash reduction factors or safety studies) and/or correct a deficiency. Qualitative data from parent surveys, other internal survey data, or stakeholder engagement supporting the safety/security improvements or deficiencies should also be addressed.

RESPONSE: (Limit 2,800 characters; approximately 400 words):

SCORING GUIDANCE (150 Points)

The applicant will receive points as demonstrated below, based on the magnitude of the deficiencies or safety issues and the quality of the improvements, as addressed in the response. The scorer will first place each project into one of the two categories below based on whether or not crash data or other qualitative data is cited as part of the response. Improvements that are supported by crash reduction factors, safety studies, survey data, and/or stakeholder engagement will be scored highest. The project with the most extensive improvements will receive the full points for each category below. Remaining projects will receive a share of the full points at the scorer's discretion.

• For applicants that provide actual bicycle and pedestrian crash data to demonstrate the

magnitude of the existing safety problem only. Applicant also demonstrates that the project will reduce the crash potential and provide a safer environment and/or correct a deficiency, supported by crash reduction factors, safety studies, survey data, and/or stakeholder engagement. The project that will reduce the most crashes will receive 150 points. The other projects in this category will receive a proportionate share between 76 and 150 points (i.e., a project that reduces one-half of the crashes of the top project would receive 113 points): 76 to 150 Points

For applicants that do not provide actual bicycle and pedestrian crash data. Note, the applicant must still demonstrate the project's ability to reduce the risk for bicycle and pedestrian crashes with the reduction of modal conflict points (bike/pedestrian, bike/car, pedestrian/car, and vehicle/vehicle), safety improvements that address these modal conflicts, or the project's ability to correct deficiencies. The top project will receive 75 points while other projects will receive a portion of the 75 points based on the quality of the project and response: 0 to 75 Points.

5. Public Engagement/Risk Assessment (130 Points)

This criterion measures the planned public engagement, the number of risks associated with the project, and the steps already completed in the project development process. These steps are outlined in the checklist in the required Risk Assessment.

A. MEASURE: Describe the public engagement process that will be used to include partners and stakeholders (e.g., schools, parents, law enforcement, road authorities, and other impacted community members) and build consensus during the development of the proposed project. The number and types of meetings to be held, notices or other notification distributed, stakeholder contacts, and any additional descriptive information should be included in the discussion of the engagement process. As part of the required attachments, copies of all <u>parent survey results</u> must also be attached to the application. The applicant should note if parent surveys were not collected as part of the SRTS planning process.

RESPONSE (Limit 2,800 characters; approximately 400 words):

SCORING GUIDANCE (45 Points)

The applicant will be scored on the comprehensiveness and quality of the planned public engagement activities. Additionally, applicants with a project selected through a public engagement process should score higher than projects without this engagement step. Community support, as displayed through parent surveys and stakeholder contacts, should also be considered in the scoring. Note: parent surveys are attached for MnDOT informational purposes only.

The project with the most extensive near-term engagement process (current year through project construction year), including any completed engagement activities for the proposed project, will receive the full points. Remaining projects will receive a share of the full points at the scorer's discretion.

B.A. MEASURE: Applications involving construction must complete the Risk Assessment. This checklist includes activities completed to-date, as well as an assessment of risks (e.g., right-of-way acquisition, proximity to historic properties, etc.).

RESPONSE (Complete Risk Assessment):

Please check those that apply and fill in anticipated completion dates for all projects, except for nNew/expanded transit service projects will receive full credit for items 2-5 but must fill out item 1. or tTransit vehicle purchases will receive full credit.

1. Public Involvement (20 48 Percent of Points)

Projects that have been through a public process with residents and other interested public entities are more likely than others to be successful. The project applicant must indicate that events and/or targeted outreach (e.g., surveys and other web-based input) were held to help identify the transportation problem, how the potential solution was selected instead of other options, and the public involvement completed to date on the project. The focus of this section is on the opportunity for public input as opposed to the quality of input. NOTE: A written response is required and failure to respond will result in zero points.

List Dates of most recent meetings and outreach specific to this project:

•	— Meeting with general public:
•	Meeting with partner agencies:
•	Targeted online/mail outreach:
	O Number of respondents:
<u>O</u>	00% Multiple types of targeted outreach efforts (such as meetings or online/mail outreach) Meetings specific to this project with the general public and partner agencies have been used to help identify the project need.
	75% Targeted outreach specific to this project with the general public and partner agencies have been used to help identify the project need.
	50% \square At least one meeting specific to this project with the general public has been used to help identify the project need.
	60% At least one meeting online/mail outreach effort specific to this project with the length
	25% No meeting or outreach specific to the project was conducted, but the project was dentified through meetings and/or outreach related to a larger planning effort.
0	% ☐ No outreach has led to the selection of this project.
selected for	E (Limit 2,800 characters; approximately 400 words). Describe the type(s) of outreach this project (i.e., online or in-person meetings, surveys, demonstration projects), the sed to announce outreach opportunities, and how many people participated. Include any

2. Layout (25-16 Percent of Points)

public website links to outreach opportunities.:

Layout should-includes proposed geometrics and existing and proposed right-of-way boundaries. A basic layout should include a base map (north arrow; scale; legend;* city and/or county limits; existing ROW, labeled; existing signals;* and bridge numbers*) and design data (proposed alignments; bike and/or roadway lane widths; shoulder width;* proposed signals;* and proposed ROW). An aerial photograph with a line showing the project's termini does not suffice and will be awarded zero points.

<u>*If a</u>	applic	<u>cable</u>
citie roa occ	es/cor dway currec	Layout approved by the applicant and all impacted jurisdictions (i.e., unties/MnDOT-that the project goes through or agencies that maintain the (s)). If a MnDOT trunk highway is impacted, approval by MnDOT must have to receive full points. A PDF of the layout must be attached along with letters ch jurisdiction to receive points.
stre laye	etsca out is	A layout does not apply (signal replacement/signal timing, stand-alone aping, minor intersection improvements). Applicants that are not certain whether a required should contact Colleen Brown at MnDOT Metro State Aid — brown@state.mn.us.
Apr juri: PD	orove sdiction F of t	For projects where MnDOT trunk highways are impacted and a MnDOT Staff and layout is required. Layout approved by the applicant and all impacted local ons (i.e., cities/counties), and layout review and approval by MnDOT is pending. A the layout must be attached along with letters from each jurisdiction to receive
	nts.	
		Layout completed but not approved by all jurisdictions. A PDF of the layout must thed to receive points.
	_	Layout has been started but is not complete. A PDF of the layout must be d to receive points.
0%		ayout has not been started
3. Ant	icipat	ted date or date of completion:
4. <u>3.</u>	Revi	ew of Section 106 Historic Resources (15 - <u>10</u> Percent of Points)
100%		No known historic properties eligible for or listed in the National Register of Historic Places are located in the project area, and project is not located on an identified historic bridge
100%		There are historical/archeological properties present but determination of "no historic properties affected" is anticipated.
80%		Historic/archeological property impacted; determination of "no adverse effect" anticipated
40%		Historic/archeological property impacted; determination of "adverse effect" anticipated
0%		Unsure if there are any historic/archaeological properties in the project area.
Project	is lo	cated on an identified historic bridge:
)% 🗀	nt-of-Way (25 - <u>16</u> Percent of Points) Right-of-way, permanent or temporary easements, and MnDOT agreement/limited- nit either not required or all have been acquired

50% Right-of-way, permanent or temporary easements, and/or MnDOT agreement/limited-use permit required, - plat, legal descriptions, or official map complete 25% Right-of-way, permanent or temporary easements, and/or MnDOT agreement/limited-use permit required, - parcels identified 0% Right-of-way, permanent or temporary easements, and/or MnDOT agreement/limited use permit required, - parcels not all identified Anticipated date or date of acquisition	Ξ
100% No railroad involvement on project or railroad Right-of-Way agreement is executed (include signature page, if applicable)	
50% Railroad Right-of-Way Agreement required; negotiations have begun	
0% Railroad Right-of-Way Agreement required; negotiations have not begun.	
Anticipated date or date of executed Agreement	
SCORING GUIDANCE (85 Points)	
The applicant with the most points on the Risk Assessment (more points equate to less project risk) will receive the full points for the measure. Remaining projects will receive a proportionate share of the full points. For example, if the application being scored had 40 points and the top project had 70 points, this applicant would receive (40/70)*85 points or 49 points.	
7.6. Cost Effectiveness (100 Points) This criterion will assess the project's cost effectiveness based on the total TAB-eligible project cost and total points awarded in the previous five criteria.	
A. MEASURE: This measure will calculate the cost effectiveness of the project. Metropolitan Council staff will divide the number of points awarded in the previous criteria by the TAB-eligible project cost (not including noise walls).	ļ
 Cost effectiveness = total number of points awarded in previous criteria/total TAB-eligible project cost (not including noise walls) 	
RESPONSE : (This measure will be calculated after the scores for the other measures are tabulated by the Scoring Committee):	
Total Project Cost (entered in Project Cost Form): (automatically calculated)	
 Enter amount of Noise Walls: Points Awarded in Previous Criteria: (entered by Metropolitan Council staff) 	
SCORING GUIDANCE (100 Points)	
The applicant with the most points (i.e., the benefits) per dollar will receive the full points for the measure. Remaining projects will receive a proportionate share of the full points. For example, if the top project received .0005 points per dollar and the application being scored received .00025 points per)

dollar, this applicant would receive (.00025/.0005)*X 100 points or 50 points.

The scorer for this measure will also complete a reasonableness check of the total project cost that is used for this measure. The scorer may follow up with the applicant to clarify any questions. Up to 50 percent of points awarded for this measure can be deducted if the scorer does not believe that the cost estimate is reasonable.

TOTAL: 1,100 POINTS

UNIQUE PROJECTS FUNDING CATEGORY

Unique Projects is a separate application category in the 2022 Regional Solicitation.

Funding Availability, Minimums, and Maximums

Approximately \$4 million is available for Unique Projects after funding for the Travel Behavior Inventory/Regional Travel Model. TAB may elect to fund Unique Projects at an amount lower than \$4 million, depending on the amount of funding requested and quality of the submittals.

The table below shows the minimum and maximum federal award for the Unique Projects application category that applicants can apply for as part of the Regional Solicitation. The values do not account for the required minimum 20 percent local match that applicants must contribute to the project.

Modal Application Categories	Minimum Federal Award	Maximum Federal Award
Unique Projects	\$500,000	\$4,000,000

General Process and Rules

The following rules are specific to the Unique Projects application process:

1. Unique Project applicants may submit an application of interest as part of a two-step application process. This first step is optional for applicants. Materials submitted will be kept confidential among staff reviewing the submittals. The second step is to fill out the actual application. The timeline for the Unique Projects application of interest is as follows:

Unique Projects Application of Interest	Timeframe
Release Application of Interest Form	October 1, 2021
Application of Interest Form Due	November 19, 2021
Consultation with Applicants	Nov. 19, 2021 - January 31, 2022

- 2. The Unique Projects application category is primarily focused on projects that would not otherwise be eligible in other funding categories. However, any project can apply in the Unique Projects category if the applicant believes the project is truly unique and would receive a positive evaluation based on the category criteria. This is up to the applicant's discretion to determine. The Transportation Advisory Board reserves the right to disqualify projects that it does not believe fit the intent of Unique Projects. All projects must be eligible for federal funding under the Surface Transportation Block Grant Program or Congestion Mitigation and Air Quality Program.
- 3. Unique Projects must agree to all of the qualifying requirements of the Regional Solicitation unless stated otherwise in the qualifying requirements.

Application: Regional Solicitation for Transportation Projects

Unique Projects should select program year(s) 2024 and/or 2025.

Unique Projects applicants should submit the following materials as appropriate for their proposals:

- Supporting technical documentation (up to six pages) for metrics or data referenced in their criteria evaluation responses.
- A letter of commitment from any private service, vendor, or non-profit proposed to be included in the project. If letters of commitment are not included, please attach a description of how private services, vendors, or non-profits will be selected as part of the project delivery process.
- Upload project budget (budget should include applicable costs, such as salary, fringe benefits, overhead expenses, marketing, materials, etc.).
- If a project application includes any information that is considered confidential for competitive reasons, please indicate which sections are confidential on the attached materials.

Unique Projects – Application of Interest Form

PROJECT INFORMATION

- 1. PROJECT TITLE:
- 2. PROJECT LOCATION (limit 100 words):
- 3. BRIEF PROJECT DESCRIPTION (Include types of improvements limit to 300 words):
- 4. PROJECT BUDGET AND SOURCES (Provide a general budget for the project and budget description; at a minimum, include anticipated total budget and federal request figures limit to 100 words):

EVALUATION CRITERIA

1. Describe how the project will be innovative by using new approaches to existing or emerging challenges.

RESPONSE: (Limit 1,400 characters; approximately 200 words)

2. Describe how the project will reduce the adverse environmental impacts of transportation.

RESPONSE: (Limit 1,400 characters; approximately 200 words)

3. Describe how the project will directly improve racial equity, particularly for black, indigenous, and people of color.

RESPONSE: (Limit 1,400 characters; approximately 200 words)

4. Describe how the project supports multimodal communities.

RESPONSE: (Limit 1,400 characters; approximately 200 words)

5. Describe how the project will have a regional impact or how it could be expanded to more of the region.

RESPONSE: (Limit 1,400 characters; approximately 200 words)

6. Describe how the project will build partnerships or collaboration.

RESPONSE: (Limit 1,400 characters; approximately 200 words)

UNIQUE PROJECTS

Prioritizing Criteria and Measures

September 15, 2021

Definition: An innovative project that would not be eligible or competitive in other application categories and that reduces adverse environmental impacts, improves racial equity, and supports multimodal communities.

Scoring:

Projects will be evaluated on a five-point scale for each of the six criteria listed below. Each measure will be given equal weight within the criteria and averaged to get the criteria value. Criteria values will be calculated to 1 decimal points (e.g., 4.2 or 3.1). The total score will be a weighted average of the criteria values. If projects are deemed to have not addressed a specific criteria or measure at all, zero points can be awarded.

Cri	teria and Measures	% of Total	Excell- ent (5 pts)	Very Good (4 pts)	Good (3 pts)	Fair (2 pts)	Poor (1 pt)
1.	Innovation	28%					
	Measure A – New approach to existing and/or emerging challenge(s)						
2.	Environmental Impacts	21%					
	Measure A – Improve air quality Measure B – Contribution to climate change improvement Measure C – Improve surface or ground water quality and management Measure D – Other environmental improvements						
3.	Racial Equity	18%					
	Measure A – Improve connectivity and access to places and opportunity for BIPOC communities Measure B – Removing barriers Measure C – Contributions to quality-of-life improvements						
4.	Multimodal Communities	13%					
	Measure A – Improve multiple non- single-occupant vehicle (SOV) modes within the system (e.g., transit, biking, walking) Measure B – Land use and development strategies that support walkable, bikeable, transit-friendly communities						

	Measure C – Support first- and last- mile solutions for people connecting to places they need to go		
5.	Regional Impact/Scalability	11%	
	Measure A – Regional impact		
	Measure B – Expandability		
6.	Partnerships	9%	
6.		9%	
6.	Partnerships Measure A – Stakeholder groups	9%	

1. Innovation (28% of Total)

This criterion measures how a project uses new approaches to address existing or emerging challenges in transportation for the region.

A. **MEASURE**: Describe the new approach of the project to address existing and/or emerging challenge(s). Identify the challenge(s) that the approach is trying to address and discuss how the approach was developed (e.g., replicated from another region, created a new technology/idea). Also briefly describe the risk assessment of the innovation, any mitigation strategies to manage risks, and who will mitigate the risk, if needed.

Examples of challenges include:

- Problems that have been a long-term issue where progress has been limited
- Lack of opportunity for an emerging technology or innovation to penetrate the Twin Cities market
- Leveraging connected and automated (CAV) vehicle technology and infrastructure
- Outdated function or effectiveness of existing infrastructure

RESPONSE: (Limit 4,200 characters; approximately 600 words):

SCORING GUIDANCE

The applicant will receive a score based on the quality of the response. Applicants that effectively describe how their project will address existing and/or emerging challenge(s) will receive high scores. Scorers will consider the level of innovation proposed, the clarity of the link between the innovation and the challenge(s) identified by the applicant, and the risk assessment of the innovation.

2. Environmental Impact (21% of Total)

This criterion estimates the reduction of adverse environmental impacts of transportation.

A. **MEASURE**: Describe how the project will improve regional air quality.

Applicants must describe their methodology for determining the project impact. Also, provide a description of the people/groups that will receive either direct or indirect benefits from the project. Examples of benefits include:

- Reduction of single-occupant vehicle (SOV) trips
- Access to electric vehicle charging stations
- Reduction of peak-hour auto trips
- Increase in non-motorized trips
- Increase in multiple-occupant vehicle trips

RESPONSE: (Limit 2,800 characters; approximately 400 words):

SCORING GUIDANCE

The applicant will receive a score based on the quality of the response. Applicants that most effectively describes how their project will improve air quality, along with provision of the most effective benefits, will receive high scores.

Applicants that provide an unclear or unreasonable methodology will receive a score of zero.

The applicants will receive higher scores if elements of their response are quantitative using proven methodologies. Applicants should provide appropriate justification of their quantitative methodologies.

B. **MEASURE**: Describe how the project will contribute to climate change improvement. Explain how the project will reduce greenhouse gas emissions.

RESPONSE: (Limit 2,800 characters; approximately 400 words):

SCORING GUIDANCE

The applicant will receive a score based on the quality of the response. Applicants that most effectively describe how their project will contribute to climate change improvement, along with provision of the most effective benefits, will receive high scores.

Applicants that provide an unclear or unreasonable methodology will receive a score of zero.

The applicants will receive higher scores if elements of their response are quantitative using proven methodologies. Applicants should provide appropriate justification of their quantitative methodologies.

C. **MEASURE**: Describe how the project will improve surface or ground water quality and management. Examples of improvements include:

- Reduction of stormwater runoff and improvements to on-site stormwater management
- Improvements to the resiliency of infrastructure in response to stormwater events

RESPONSE: (Limit 2,800 characters; approximately 400 words):

SCORING GUIDANCE

The applicant will receive a score based on the quality of the response. Applicants that most effectively describe how their project will contribute to improved surface or ground water quality and management, along with provision of the most effective benefits, will receive high scores.

Applicants that provide an unclear or unreasonable methodology will receive a score of zero.

The applicants will receive higher scores if elements of their response are quantitative using proven methodologies. Applicants should provide appropriate justification of their quantitative methodologies.

- D. **MEASURE**: Describe how the project will make other environmental improvements. Examples of other environmental elements include:
 - Protection of or enhancement to wildlife habitat or movement
 - Protection of or enhancement to natural vegetation, particularly native vegetation
 - Reductions in or mitigation of noise or light pollution

RESPONSE: (Limit 2,800 characters; approximately 400 words):

SCORING GUIDANCE

The applicant will receive a score based on the quality of the response. Applicants that most effectively describe how their project will contribute to environmental improvements, along with the most provision of the most effective benefits, will receive high scores.

Applicants that provide an unclear or unreasonable methodology will receive a score of zero.

3. Racial Equity (18% of Total)

This criterion addresses the <u>Council's role in advancing equity</u> by examining how a project directly improves racial equity.

- A. MEASURE: Describe how the project will improve connectivity and access to places and opportunity for black, indigenous, and people of color (BIPOC) communities. Examples of improvements include:
 - Better connecting people to places, but also demonstrating an understanding of the places people want to go
 - Connecting communities where known gaps exist (document why connection is needed and where that documentation was sourced from)
 - Outreach to, and involvement from, BIPOC communities in project selection, development, or delivery

RESPONSE: (Limit 2,800 characters; approximately 400 words):

SCORING GUIDANCE

The applicant will receive a score based on the quality of the response. Applicants that most effectively describe how their project will contribute to improve connectivity and access to places and opportunity for BIPOC communities will receive high scores.

The applicants will receive higher scores if elements of their response are quantitative using proven methodologies. Applicants should provide appropriate justification of their quantitative methodologies.

- B. **MEASURE**: Describe how the project will remove or lessen barriers to movement, participation, or cultural recognition. Examples of improvements include:
 - Physical barriers being addressed (directly or indirectly)
 - Cultural barriers being addressed (language, etc.)
 - Engagement barrier being addressed (improving systemic outreach issues)

RESPONSE: (Limit 2,800 characters; approximately 400 words):

SCORING GUIDANCE

The applicant will receive a score based on the quality of the response. Applicants that most effectively describe how their project will remove or lessen barriers, along with provision of the most effective benefits, will receive high scores.

- C. **MEASURE**: Describe how the project will contribute to quality-of-life improvements for BIPOC communities. Examples of improvements include:
 - Placemaking or strengthening a sense of place
 - A sense of safety or security
 - Job creation, increased economic development
 - Access to green space and recreation
 - Improved public health (excluding environmental impacts discussed in criterion two)

RESPONSE: (Limit 2,800 characters; approximately 400 words):

SCORING GUIDANCE

The applicant will receive a score based on the quality of the response. Applicants that most effectively describe how their project will contribute to quality-of-life benefits will receive high scores.

4. Multimodal Communities (13% of Total)

This criterion measures how the project supports multimodal communities.

- A. **MEASURE**: Describe how the project improves multiple non-single-occupant vehicle (SOV) modes within the system (e.g., transit, biking, walking, carpooling). Examples of improvements include:
 - Creating interconnectivity between modes
 - Creating structures or facilities that serve multiple modes
 - Improvements to multimodal trip planning or ease of use

RESPONSE: (Limit 2,800 characters; approximately 400 words):

SCORING GUIDANCE

The applicant will receive a score based on the quality of the response. Applicants that most effectively describe how their project improve non-SOV modes within the system will receive high scores.

The applicants will receive higher scores if elements of their response are quantitative using proven methodologies. Applicants should provide appropriate justification of their quantitative methodologies.

- B. **MEASURE**: Describe the land use and development strategies that the project directly influences or supports that help create walkable, bikeable, and transit-friendly communities. Examples of strategies include:
 - Contributing to the growth of dense, mixed-use communities or neighborhoods
 - Addressing the outcomes and goals in Thrive MSP 2040 and the 2040 TPP
 - Reducing demand or need for automobile parking infrastructure (e.g., shared parking arrangements, parking management techniques)

RESPONSE: (Limit 2,800 characters; approximately 400 words):

SCORING GUIDANCE

The applicant will receive a score based on the quality of the response. Applicants that most effectively describe how their project will support walkable, bikeable, and transit-friendly communities will receive high scores.

The applicants will receive higher scores if elements of their response are quantitative using proven methodologies. Applicants should provide appropriate justification of their quantitative methodologies.

- C. **MEASURE**: Describe how the project supports first- and last-mile solutions for people connecting to places they need to go. Describe the destinations the project will connect and their level of demand. Examples of strategies include.
 - Mobility hubs and centralized connections for multiple modes
 - Increasing shared trips/shared mobility
 - Access to job centers not located on fixed transit routes

RESPONSE: (Limit 2,800 characters; approximately 400 words):

SCORING GUIDANCE

The applicant will receive a score based on the quality of the response. Applicants that most effectively describe how their project will support first- and last-mile solutions will receive high scores.

5. Regional Impact/Scalability (11% of Total)

This criterion measures the regional impact of the project or how it could be expanded to more of the region.

- A. **MEASURE**: Describe the regional impact of the project. In the response, consider the following:
 - How many people does the project directly impact?
 - What percent of the people (in a given community/area) are directly impacted?
 - What is the project's geographic reach?

RESPONSE (Limit 2,800 characters; approximately 400 words):

SCORING GUIDANCE

The applicant will receive a score based on the quality of the response. Applicants that most effectively describe the largest extent of regional impact will receive high scores.

The applicants will receive higher scores if elements of their response are quantitative using proven methodologies. Applicants should provide appropriate justification of their quantitative methodologies.

- B. **MEASURE**: Describe the expandability of the project. If the project requires an adequate private market response, describe the characteristics of the market it could serve beyond the initial project. In the response, consider the following:
 - How can the idea be used regionwide?
 - If not regionwide, is it a replicable project (i.e., could it be adapted elsewhere)? Describe the extent of the potential locations.

RESPONSE (Limit 2,800 characters; approximately 400 words):

SCORING GUIDANCE

The applicant will receive a score based on the quality of the response. Any project that that covers the whole region will receive the highest score. Remaining projects will receive a share of the full score relative to the highest score.

6. Partnerships (9% of Total)

This criterion measures how the project builds partnerships or collaboration.

- A. **MEASURE**: Describe the number of stakeholder groups that have helped or will help develop the project and their role in the project's delivery. In the response, consider the following:
 - How many partners will be involved in the project?
 - Will there be public/private partnerships (or 4P; Public, Private, Philanthropic, and People)
 - What percent or number of partners are small or minority-owned businesses (e.g., disadvantaged business enterprise [DBE], targeted group business [TGB], Met Council underutilized business [MCUB])
 - Are businesses or partners locally owned or run?

RESPONSE: (Limit 2,800 characters; approximately 400 words):

SCORING GUIDANCE

The applicant will receive a score based on the quality of the response. Applicants that most effectively describe their collaboration will receive high scores.

The applicants will receive higher scores if elements of their response are quantitative using proven methodologies. Applicants should provide appropriate justification of their quantitative methodologies.

B. **MEASURE**: Identify the funding partners and amounts of local match provided.

RESPONSE: (Limit 2,800 characters; approximately 400 words):

SCORING GUIDANCE

The applicant will receive a score based on the percentage of local match provided for the project by the applicant and its funding partners. The project(s) providing the highest local match percentage will be awarded the highest score. The remaining scores will be awarded proportionally to the highest score.