



Application

13863 - 2020 Roadway System Management

14361 - Minneapolis Traffic Signal Retiming

Regional Solicitation - Roadways Including Multimodal Elements

Status: Submitted

Submitted Date: 05/15/2020 9:44 AM

Primary Contact

Name:* Ryan Anderson
Salutation First Name Middle Name Last Name

Title: Engineer

Department:

Email: ryan.anderson@minneapolismn.gov

Address: 300 Border Ave N

***** Minneapolis Minnesota 55405
City State/Province Postal Code/Zip

Phone:* 612-673-3986
Phone Ext.

Fax:

What Grant Programs are you most interested in? Regional Solicitation - Roadways Including Multimodal Elements

Organization Information

Name: MINNEAPOLIS,CITY OF

Jurisdictional Agency (if different):

Organization Type:

City

Organization Website:

http://www.ci.minneapolis.mn.us/

Address:

DEPT OF PUBLIC WORKS
309 2ND AVE S #300

*

MINNEAPOLIS Minnesota 55401
City State/Province Postal Code/Zip

County:

Hennepin

Phone:*

612-673-3884
Ext.

Fax:

PeopleSoft Vendor Number

0000020971A2

Project Information

Project Name

Minneapolis City-Wide Signal Retiming

Primary County where the Project is Located

Hennepin

Cities or Townships where the Project is Located:

Minneapolis

Jurisdictional Agency (If Different than the Applicant):

City of Minneapolis

Brief Project Description (Include location, road name/functional class, type of improvement, etc.)

The Minneapolis City-wide Signal Retiming project will optimize all traffic signal timing throughout the City, including and not limited to vehicle signals, pedestrian signals, and emergency response infrastructure. Lake Street from West River Parkway to France Avenue South, including Lagoon Avenue from Dupont Avenue South to East Lake Calhous Parkway was selected as the focus corridor to illustrate the project benefit resulting throughout the City. Lake Street and Lagoon Avenue are A-minor Augmentors. The retiming will be completed utilizing the City's existing signal system; obsolete equipment (e.g., controller, cabinet) will be upgraded where it inhibits the signal timing upgrades.

(Limit 2,800 characters; approximately 400 words)

TRANSPORTATION IMPROVEMENT PROGRAM (TIP) DESCRIPTION - will be used in TIP if the project is selected for funding. [See MnDOT's TIP description guidance.](#)

Optimize signal timing for all traffic signals within Minneapolis city limits. Upgrade equipment where obsolete equipment inhibits signal timing upgrades.

Project Length (Miles) 6.15

to the nearest one-tenth of a mile

Project Funding

Are you applying for competitive funds from another source(s) to implement this project? No

If yes, please identify the source(s)

Federal Amount \$2,500,000.00

Match Amount \$625,000.00

Minimum of 20% of project total

Project Total \$3,125,000.00

For transit projects, the total cost for the application is total cost minus fare revenues.

Match Percentage 20.0%

Minimum of 20%

Compute the match percentage by dividing the match amount by the project total

Source of Match Funds City of Minneapolis

A minimum of 20% of the total project cost must come from non-federal sources; additional match funds over the 20% minimum can come from other federal sources

Preferred Program Year

Select one: 2025

Select 2022 or 2023 for TDM projects only. For all other applications, select 2024 or 2025.

Additional Program Years: 2021, 2022, 2023

Select all years that are feasible if funding in an earlier year becomes available.

Project Information: Roadway Projects

County, City, or Lead Agency City of Minneapolis

Functional Class of Road A-Minor Augmentor

Road System CSAH

TH, CSAH, MSAS, CO. RD., TWP. RD., CITY STREET

Road/Route No. 3

i.e., 53 for CSAH 53

Name of Road Lake Street, Lagoon Avenue

Example; 1st ST., MAIN AVE

Zip Code where Majority of Work is Being Performed 55407

(Approximate) Begin Construction Date 01/01/2025

(Approximate) End Construction Date 12/31/2025

TERMINI:(Termini listed must be within 0.3 miles of any work)

From:
(Intersection or Address)

To:
(Intersection or Address)

DO NOT INCLUDE LEGAL DESCRIPTION

Or At Various locations throughout Minneapolis

Miles of Sidewalk (nearest 0.1 miles) 0

Miles of Trail (nearest 0.1 miles) 0

Miles of Trail on the Regional Bicycle Transportation Network (nearest 0.1 miles) 0

Primary Types of Work SIGNAL TIMING

Examples: GRADE, AGG BASE, BIT BASE, BIT SURF, SIDEWALK, CURB AND GUTTER, STORM SEWER, SIGNALS, LIGHTING, GUARDRAIL, BIKE PATH, PED RAMPS, BRIDGE, PARK AND RIDE, ETC.

BRIDGE/CULVERT PROJECTS (IF APPLICABLE)

Old Bridge/Culvert No.:

New Bridge/Culvert No.:

Structure is Over/Under
(Bridge or culvert name):

Requirements - All Projects

All Projects

1. The project must be consistent with the goals and policies in these adopted regional plans: Thrive MSP 2040 (2014), the 2040 Transportation Policy Plan (2018), the 2040 Regional Parks Policy Plan (2018), and the 2040 Water Resources Policy Plan (2015).

Check the box to indicate that the project meets this requirement. Yes

2. The project must be consistent with the 2040 Transportation Policy Plan. Reference the 2040 Transportation Plan goals, objectives, and strategies that relate to the project.

Briefly list the goals, objectives, strategies, and associated pages:

Goal A: (Page 2.2)

Objective A. Efficiently preserve and maintain the regional transportation system in a state of good repair. (Page 2.2)

Objective B. Operate the regional transportation system to efficiently and cost-effectively move people and freight. (Page 2.2)

o Strategy A1: Regional transportation partners will place the highest priority for transportation investments on strategically preserving, maintaining, and operating the transportation system. (Page 2.2)

o Strategy A2: Regional transportation partners should regularly review planned maintenance preservation and reconstruction projects to identify cost-effective opportunities to incorporate improvements for safety. (Page 2.3)

Goal B: (Page 2.5)

Objective A: Reduce fatal and serious injury crashes and improve safety and security for all modes of passenger travel and freight transport. (Page 2.5)

o Strategy B1: Regional transportation partners will incorporate safety and security considerations for all modes and users. (Page 2.5)

Goal C: (Page 2.10)

Objective B: Increase travel time reliability and predictability for travel on highway and transit systems. (Page 2.10)

- o Strategy C7: Regional transportation partners will manage and optimize the performance of the Principal Arterial system as measured by person throughput. (Page 2.16)

- o Strategy C9: The Metropolitan Council will support investments in A-minor arterials that build, manage, or improve the system's ability to supplement the capacity of the Principal Arterial system and support access to the region's job, activity, and industrial and manufacturing concentrations. (Page 2.17)

- o Strategy C17: Regional transportation partners will provide or encourage reliable, cost-effective, and accessible transportation choices. (Page 2.24)

Goal D: (Page 2.26)

Objective A: Improve multimodal access to regional job concentrations identified in Thrive MSP 2040. (Page 2.26)

Objective B: Invest in a multimodal transportation system to attract and retain businesses and residents. (Page 2.26)

Objective C: Support the region's economic competitiveness through the efficient movement of freight. (Page 2.26)

- o Strategy D1: The Metropolitan Council and its transportation partners will identify and pursue the level of increased funding needed to create a multimodal transportation system that is safe, well maintained, offers modal choices, manages and eases congestion. (Page 2.26)

- o Strategy D4: The Metropolitan Council, MnDOT, and local governments will invest in a transportation

system that provides travel conditions that compete well with peer metropolitan areas. (Page 2.28)

Limit 2,800 characters, approximately 400 words

3. The project or the transportation problem/need that the project addresses must be in a local planning or programming document. Reference the name of the appropriate comprehensive plan, regional/statewide plan, capital improvement program, corridor study document [studies on trunk highway must be approved by the Minnesota Department of Transportation and the Metropolitan Council], or other official plan or program of the applicant agency [includes Safe Routes to School Plans] that the project is included in and/or a transportation problem/need that the project addresses.

Minneapolis 2040 pages 137, 140, 148, 153, 234

Page 137 identifies the need to create all transportation networks equitable throughout the City.

Page 140 demonstrates the prioritization of pedestrians to improve the safety of residents.

Page 148 discusses providing "thoughtful multimodal transportation planning" to continue the success of the City's Downtown area.

List the applicable documents and pages:

Page 152 references the city's Vision 0 program, aiming to eliminate fatalities and severe injuries resulting from crashes.

Page 234 demonstrates the need for improved infrastructure to enhance public safety. Also, City of Minneapolis Transportation Action Plan (Draft March 2020. Complement to Minneapolis 2040 Comprehensive Plan adopted 2019). Transportation Strategies: Invite new Technology to advance transportation options, Manage Increased freight needs while preserving the street, improve street operations and address competing demands. Page 9

Limit 2,800 characters, approximately 400 words

4. The project must exclude costs for studies, preliminary engineering, design, or construction engineering. Right-of-way costs are only eligible as part of transit stations/stops, transit terminals, park-and-ride facilities, or pool-and-ride lots. Noise barriers, drainage projects, fences, landscaping, etc., are not eligible for funding as a standalone project, but can be included as part of the larger submitted project, which is otherwise eligible.

Check the box to indicate that the project meets this requirement. Yes

5. Applicants that are not State Aid cities or counties in the seven-county metro area with populations over 5,000 must contact the MnDOT Metro State Aid Office prior to submitting their application to determine if a public agency sponsor is required.

Check the box to indicate that the project meets this requirement. Yes

6. Applicants must not submit an application for the same project elements in more than one funding application category.

Check the box to indicate that the project meets this requirement. Yes

7. The requested funding amount must be more than or equal to the minimum award and less than or equal to the maximum award. The cost of preparing a project for funding authorization can be substantial. For that reason, minimum federal amounts apply. Other federal funds may be combined with the requested funds for projects exceeding the maximum award, but the source(s) must be identified in the application. Funding amounts by application category are listed below.

Strategic Capacity (Roadway Expansion): \$1,000,000 to \$10,000,000

Roadway Reconstruction/Modernization: \$1,000,000 to \$7,000,000

Traffic Management Technologies (Roadway System Management): \$250,000 to \$3,500,000

Spot Mobility and Safety: \$1,000,000 to \$3,500,000

Bridges Rehabilitation/Replacement: \$1,000,000 to \$7,000,000

Check the box to indicate that the project meets this requirement. Yes

8. The project must comply with the Americans with Disabilities Act (ADA).

Check the box to indicate that the project meets this requirement. Yes

9. In order for a selected project to be included in the Transportation Improvement Program (TIP) and approved by USDOT, the public agency sponsor must either have a current Americans with Disabilities Act (ADA) self-evaluation or transition plan that covers the public right of way/transportation, as required under Title II of the ADA. The plan must be completed by the local agency before the Regional Solicitation application deadline. For the 2022 Regional Solicitation funding cycle, this requirement may include that the plan is updated within the past five years.

The applicant is a public agency that employs 50 or more people and has a completed ADA transition plan that covers the public right of way/transportation. Yes

Date plan completed: 01/01/2020

Link to plan: <http://www.minneapolis.gov/publicworks/ADATransition/ADATransition>

The applicant is a public agency that employs fewer than 50 people and has a completed ADA self-evaluation that covers the public right of way/transportation.

Date self-evaluation completed:

Link to plan:

Upload plan or self-evaluation if there is no link

Upload as PDF

10. The project must be accessible and open to the general public.

Check the box to indicate that the project meets this requirement. Yes

11. The owner/operator of the facility must operate and maintain the project year-round for the useful life of the improvement, per FHWA direction established 8/27/2008 and updated 6/27/2017.

Check the box to indicate that the project meets this requirement. Yes

12. The project must represent a permanent improvement with independent utility. The term independent utility means the project provides benefits described in the application by itself and does not depend on any construction elements of the project being funded from other sources outside the regional solicitation, excluding the required non-federal match. Projects that include traffic management or transit operating funds as part of a construction project are exempt from this policy.

Check the box to indicate that the project meets this requirement. Yes

13. The project must not be a temporary construction project. A temporary construction project is defined as work that must be replaced within five years and is ineligible for funding. The project must also not be staged construction where the project will be replaced as part of future stages. Staged construction is eligible for funding as long as future stages build on, rather than replace, previous work.

Check the box to indicate that the project meets this requirement. Yes

14. The project applicant must send written notification regarding the proposed project to all affected state and local units of government prior to submitting the application.

Check the box to indicate that the project meets this requirement. Yes

Roadways Including Multimodal Elements

1. All roadway and bridge projects must be identified as a principal arterial (non-freeway facilities only) or A-minor arterial as shown on the latest TAB approved roadway functional classification map.

Check the box to indicate that the project meets this requirement. Yes

Roadway Expansion and Reconstruction/Modernization and Spot Mobility projects only:

2. The project must be designed to meet 10-ton load limit standards.

Check the box to indicate that the project meets this requirement.

Bridge Rehabilitation/Replacement and Strategic Capacity projects only:

3. Projects requiring a grade-separated crossing of a principal arterial freeway must be limited to the federal share of those project costs identified as local (non-MnDOT) cost responsibility using MnDOT's Cost Participation for Cooperative Construction Projects and Maintenance Responsibilities manual. In the case of a federally funded trunk highway project, the policy guidelines should be read as if the funded trunk highway route is under local jurisdiction.

Check the box to indicate that the project meets this requirement.

4. The bridge must carry vehicular traffic. Bridges can carry traffic from multiple modes. However, bridges that are exclusively for bicycle or pedestrian traffic must apply under one of the Bicycle and Pedestrian Facilities application categories. Rail-only bridges are ineligible for funding.

Check the box to indicate that the project meets this requirement.

Bridge Rehabilitation/Replacement projects only:

5. The length of the bridge must equal or exceed 20 feet.

Check the box to indicate that the project meets this requirement.

6. The bridge must have a National Bridge Inventory Rating of 6 or less for rehabilitation projects and 4 or less for replacement projects.

Check the box to indicate that the project meets this requirement.

Roadway Expansion, Reconstruction/Modernization, and Bridge Rehabilitation/Replacement projects only:

7. All roadway projects that involve the construction of a new/expanded interchange or new interchange ramps must have approval by the Metropolitan Council/MnDOT Interchange Planning Review Committee prior to application submittal. Please contact Michael Corbett at MnDOT (Michael.J.Corbett@state.mn.us or 651-234-7793) to determine whether your project needs to go through this process as described in Appendix F of the 2040 Transportation Policy Plan.

Check the box to indicate that the project meets this requirement.

Requirements - Roadways Including Multimodal Elements

Specific Roadway Elements

CONSTRUCTION PROJECT ELEMENTS/COST ESTIMATES	Cost
Mobilization (approx. 5% of total cost)	\$0.00
Removals (approx. 5% of total cost)	\$0.00
Roadway (grading, borrow, etc.)	\$0.00
Roadway (aggregates and paving)	\$0.00
Subgrade Correction (muck)	\$0.00
Storm Sewer	\$0.00
Ponds	\$0.00
Concrete Items (curb & gutter, sidewalks, median barriers)	\$0.00
Traffic Control	\$0.00
Striping	\$0.00
Signing	\$0.00
Lighting	\$0.00
Turf - Erosion & Landscaping	\$0.00
Bridge	\$0.00
Retaining Walls	\$0.00
Noise Wall (not calculated in cost effectiveness measure)	\$0.00
Traffic Signals	\$3,125,000.00
Wetland Mitigation	\$0.00
Other Natural and Cultural Resource Protection	\$0.00
RR Crossing	\$0.00
Roadway Contingencies	\$0.00
Other Roadway Elements	\$0.00
Totals	\$3,125,000.00

Specific Bicycle and Pedestrian Elements

CONSTRUCTION PROJECT ELEMENTS/COST ESTIMATES	Cost
Path/Trail Construction	\$0.00
Sidewalk Construction	\$0.00
On-Street Bicycle Facility Construction	\$0.00
Right-of-Way	\$0.00

Pedestrian Curb Ramps (ADA)	\$0.00
Crossing Aids (e.g., Audible Pedestrian Signals, HAWK)	\$0.00
Pedestrian-scale Lighting	\$0.00
Streetscaping	\$0.00
Wayfinding	\$0.00
Bicycle and Pedestrian Contingencies	\$0.00
Other Bicycle and Pedestrian Elements	\$0.00
Totals	\$0.00

Specific Transit and TDM Elements

CONSTRUCTION PROJECT ELEMENTS/COST ESTIMATES	Cost
Fixed Guideway Elements	\$0.00
Stations, Stops, and Terminals	\$0.00
Support Facilities	\$0.00
Transit Systems (e.g. communications, signals, controls, fare collection, etc.)	\$0.00
Vehicles	\$0.00
Contingencies	\$0.00
Right-of-Way	\$0.00
Other Transit and TDM Elements	\$0.00
Totals	\$0.00

Transit Operating Costs

Number of Platform hours	0
Cost Per Platform hour (full loaded Cost)	\$0.00
Subtotal	\$0.00
Other Costs - Administration, Overhead,etc.	\$0.00

Totals

Total Cost	\$3,125,000.00
Construction Cost Total	\$3,125,000.00
Transit Operating Cost Total	\$0.00

Measure A: Functional Classification of Project

The majority of the project funds will be invested on the principal arterial system:

(50 points)

The majority of the project funds will be invested on the A-minor arterial system: Yes

(25 points)

The majority of the project funds will be invested on the collector or local system with some investment either on the principal arterial or A-minor arterial system:

(0 points)

Measure 1B: Regional Truck Corridor Tiers

RESPONSE (Select one for your project, based on the Regional Truck Corridor Study):

The majority of the project funds will be invested on either a Tier 1, Tier 2, or Tier 3 corridor:

(50 Points)

Miles (to the nearest 0.1 miles): 0

If box above is checked, fill in length.

A majority of the project funds will NOT be invested on a Tier 1, Tier 2, or Tier 3 corridor, but at least 10 percent of the funds will be invested on these corridors: Yes

(25 Points)

Miles (to the nearest 0.1 miles): 45.0

If box above is checked, fill in length.

No project funds will be invested on a Tier 1, Tier 2, or Tier 3 corridor:

(0 Points)

Measure C: Integration within existing traffic management systems

The City of Minneapolis currently operates and maintains 820 traffic signals. The Minneapolis City wide Traffic Retiming project will allow the City, County, and MnDOT to continue to leverage this existing multijurisdictional traffic signal system and its communication network. The project will reflect the recently lowered speed limits on City streets, while continuing to provide signal coordination to support transit and freight mobility. The project will also upgrade obsolete equipment (e.g., controller, cabinet) where existing equipment conditions inhibit the signal timing upgrades.

Response:

For example, the Project focus corridors, Lake Street and Lagoon Avenue, include approximately 54 traffic lights. The project will maintain signal coordination while improving timings to reflect cross-street traffic and meet the needs of the residents traveling on and crossing these roads. Maintaining an interconnected and coordination network throughout the City will preserve its ability to monitor signal outages, change signal sequences quickly in specific corridors, and manage traffic patterns throughout the City.

(Limit 2,800 characters; approximately 400 words)

Measure D: Coordination with other agencies

This Project will improve the safety and efficiency of the City's traffic signals and support the City in continuing to coordinate effectively with its partner agencies that own and operate other elements in the City's transportation systems. The improvements from a singular, coordinated signal system benefits safety, mobility, and communication between the City, County, MnDOT, and neighboring communities that own and operate the roadway, bicycle, pedestrian, transit, freight, and emergency response networks.

Response:

(Limit 2,800 characters; approximately 400 words)

Measure A: Current Daily Person Throughput

Location	W Lake St east of W Bde Maka Ska Pkwy
Current AADT Volume	33500.0
Existing transit routes at the location noted above	4, 5, 6, 7, 9, 11, 14, 17, 18, 21, 22, 23, 27, 460, 477, 535, 553, 578, 597, 612, 901-METRO Blue Line
<i>Select all transit routes that apply.</i>	
Upload "Transit Connections" map	1589399220759_Transit_Connections.pdf
<i>Please upload attachment in PDF form.</i>	

Response - Daily Person Throughput

Average Annual Daily Transit Ridership	0
Current Daily Person Throughput	43550.0

Measure B: 2040 Forecast ADT

Use Metropolitan Council model to determine forecast (2040) ADT volume Yes

If checked, METC Staff will provide Forecast (2040) ADT volume

OR

Identify the approved county or city travel demand model to determine forecast (2040) ADT volume

Forecast (2040) ADT volume

Measure A: Connection to disadvantaged populations and projects benefits, impacts, and mitigation

1. Sub-measure: Equity Population Engagement: A successful project is one that is the result of active engagement of low-income populations, people of color, persons with disabilities, youth and the elderly. Engagement should occur prior to and during a projects development, with the intent to provide direct benefits to, or solve, an expressed transportation issue, while also limiting and mitigating any negative impacts. Describe and map the location of any low-income populations, people of color, disabled populations, youth or the elderly within a ½ mile of the proposed project. Describe how these specific populations were engaged and provided outreach to, whether through community planning efforts, project needs identification, or during the project development process. Describe what engagement methods and tools were used and how the input is reflected in the projects purpose and need and design. Elements of quality engagement include: outreach and engagement to specific communities and populations that are likely to be directly impacted by the project; techniques to reach out to populations traditionally not involved in community engagement related to transportation projects; feedback from these populations identifying potential positive and negative elements of the proposed project through engagement, study recommendations, or plans that provide feedback from populations that may be impacted by the proposed project. If relevant, describe how NEPA or Title VI regulations will guide engagement activities.

Populations are shown in the Socio-economic map. Minneapolis has a richly diverse population within ½-mile of this city-wide project.

This project reflects engagement done as part of the Minneapolis 2040 comprehensive plan, Transportation Action Plan (TAP), and Vision Zero Action Plan (VZAP) which engaged thousands of people. The TAP and VZAP processes leveraged 68 events, online survey, website, and social media over more than 1 year. More than half of the events and activities focused on engaging with traditionally underrepresented communities, including dialogues in-language with members from 7 communities and 30 direct engagement activities in partnership with community-based organizations reaching residents in public housing, African American, East African, Latino, Southeast Asian, and Native community members, college and high school students, people with disabilities, and residents of traditionally underrepresented neighborhoods.

Response:

More than 100 comments addressed traffic signals. Key themes focused on improving signals for pedestrians, especially from people who live in public housing or with disabilities, to slow speeds, and improve safety, especially given higher number of crashes in lower-income neighborhoods. Comments show strong support for prioritizing transit, biking, and walking, reducing environmental impacts, addressing inequities, and improving safety for all.

(Limit 2,800 characters; approximately 400 words)

2. Sub-measure: *Equity Population Benefits and Impacts: A successful project is one that has been designed to provide direct benefits to low-income populations, people of color, persons with disabilities, youth and the elderly. All projects must mitigate potential negative benefits as required under federal law. Projects that are designed to provide benefits go beyond the mitigation requirement to proactively provide transportation benefits and solve transportation issues experienced by Equity populations.*

a. Describe the projects benefits to low-income populations, people of color, children, people with disabilities, and the elderly. Benefits could relate to pedestrian and bicycle safety improvements; public health benefits; direct access improvements for residents or improved access to destinations such as jobs, school, health care or other; travel time improvements; gap closures; new transportation services or modal options, leveraging of other beneficial projects and investments; and/or community connection and cohesion improvements. Note that this is not an exhaustive list.

The project improves mobility on and accessibility along transportation corridors throughout Minneapolis, benefitting people with low-incomes, of color, children, persons with disabilities, the elderly, and the general public. Signal retiming in the focus corridors, Lake Street and Lagoon Avenue, directly benefit areas of concentrated poverty (ACPs) and ACPs where 50 percent or more of the population are people of color (ACP50s). The Lake/Lagoon corridor was identified in the 2017 City of Minneapolis Pedestrian Crash Study as part of the High Injury Network, or part of the five percent of Minneapolis streets that contain nearly 75 percent of all severe injury and fatal pedestrian crashes. It is also a major regional transit corridor.

Response:

Emissions, traffic congestion affecting transit, and infrastructure reinvestment priorities affecting safe travel have historically disproportionately negatively affected residents in these and other ACP and ACP50 areas within the City. These proposed improvements reduce transit travel delays, which disproportionately affect people who rely on transit in and traveling through Minneapolis. Providing better and more safe traffic flow results in more reliable arrival times and transit connections, enhancing the strength of the regional transit system. Reducing congestion also reduces the risk of transit and general traffic crashes resulting from stop-and-go traffic.

Improved inter-agency coordination also benefits residents across the city. Better collaboration between traffic management staff and emergency responders means faster response times. It also means the city is better able to handle large volumes of event traffic that congest local streets and are a burden to local residents and workers.

b. Describe any negative impacts to low-income populations, people of color, children, people with disabilities, and the elderly created by the project, along with measures that will be taken to mitigate them. Negative impacts that are not adequately mitigated can result in a reduction in points.

Below is a list of negative impacts. Note that this is not an exhaustive list.

Increased difficulty in street crossing caused by increased roadway width, increased traffic speed, wider turning radii, or other elements that negatively impact pedestrian access.

Increased noise.

Decreased pedestrian access through sidewalk removal / narrowing, placement of barriers along the walking path, increase in auto-oriented curb cuts, etc.

Project elements that are detrimental to location-based air quality by increasing stop/start activity at intersections, creating vehicle idling areas, directing an increased number of vehicles to a particular point, etc.

Increased speed and/or cut-through traffic.

Removed or diminished safe bicycle access.

Inclusion of some other barrier to access to jobs and other destinations.

Displacement of residents and businesses.

Mitigation of temporary construction/implementation impacts such as dust; noise; reduced access for travelers and to businesses; disruption of utilities; and eliminated street crossings.

Other

Response:

There will be minimal or no impacts to low income populations and any anticipated negative externalities with these improvements are temporary inconveniences related to implementation. While the signals are being retimed, the City and partners will ensure full and safe access for residents connecting to local and regional destinations. Staff will monitor traffic operations and make signal timing adjustments as needed to avoid or minimize impacts on travelers.

(Limit 2,800 characters; approximately 400 words)

Select one:

3.Sub-measure: Bonus Points Those projects that score at least 80% of the maximum total points available through sub-measures 1 and 2 will be awarded bonus points based on the geographic location of the project. These points will be assigned as follows, based on the highest-scoring geography the project contacts:

a.25 points to projects within an Area of Concentrated Poverty with 50% or more people of color

b.20 points to projects within an Area of Concentrated Poverty

c.15 points to projects within census tracts with the percent of population in poverty or population of color above the regional average percent

d.10 points for all other areas

Project is located in an Area of Concentrated Poverty where 50% or more of residents are people of color (ACP50): Yes

Project located in Area of Concentrated Poverty:

Projects census tracts are above the regional average for population in poverty or population of color:

Project located in a census tract that is below the regional average for population in poverty or populations of color or includes children, people with disabilities, or the elderly:

(up to 40% of maximum score)

Upload the "Socio-Economic Conditions" map used for this measure. The second map created for sub measure A1 can be uploaded on the Other Attachments Form, or can be combined with the "Socio-Economic Conditions" map into a single PDF and uploaded here.

Measure B: Part 1: Housing Performance Score

City	Funds to be spent within each City	Score	Funds/Total Funds	Percent of total funds to be spent within City
Minneapolis	3125000.0	100.0	1.0	100.0
	3125000			100

Housing Performance Score

Total Project Cost	\$3,125,000.00
<i>From the total project cost on the Project Information form.</i>	
Total funds to be spent	\$3,125,000.00
<i>Verify that this amount is the same as the total project cost on the Project Information form.</i>	
Total Housing Score	100.0

Part 2: Affordable Housing Access

Reference Access to Affordable Housing Guidance located under Regional Solicitation Resources for information on how to respond to this measure and create the map.

If text box is not showing, click Edit or "Add" in top right of page.

Numerous subsidized affordable housing developments exist near the Lake/Lagoon project focus corridor. These are shown and summarized in the "Lake-SignalRe-AffordableHsg_wtable.pdf" attachment and include a reference table showing number of units, AMI, and affordability guarantee. Altogether, there are 52 addresses that have affordable housing developments within ½ mile of the project area, totaling over 2,500 units. The project area also includes portions of several census tracts that have a median income at or below 30% AMI, in addition to passing through a number of other census tracts that are at or below 50% AMI. While it is challenging to know precisely how many unsubsidized, naturally-occurring affordable housing developments are within the project area, these census tracts are more likely to have lower-cost housing available to residents at lower income levels.

Response

Emissions, crashes and traffic congestion affecting transit and transit riders, and infrastructure reinvestment priorities affecting safe travel have historically disproportionately negatively affected residents in low-income areas within the City. The proposed improvements improve safety and reduce transit travel delays, which disproportionately affect people who rely on transit in and traveling through Minneapolis. Providing better traffic flow results in more reliable arrival times and transit connections, enhancing the strength of the regional transit system. Actively managing congestion also reduces the risk of transit and general traffic crashes resulting from stop-and-go traffic. Improved traffic flow also improves access and safety for bicyclists and pedestrians which will positively impact low-income households which are less likely to own a personal vehicle.

(Limit 2,100 characters; approximately 300 words)

Upload map:

1589400607198_Lake-SignalRe-AffordableHsg_wtable.pdf

Measure A: Upgrades to obsolete equipment

RESPONSE:

Minneapolis last completed a city-wide traffic signal retiming project in 2012-2013. To achieve the goals of this Project, the City will inspect existing traffic signal controllers and cabinets to affirm that all equipment is functional and has the capacity to deliver the project vision. In addition, the City will retime all existing traffic signals, and improve phasing where needed and appropriate.

(Limit 2,800 characters; approximately 400 words)

Measure A: Congested Roadway

RESPONSE:

Corridor:	Lake Street/Lagoon Avenue
Corridor Start and End Points:	
Start Point:	France Avenue South
End Point:	West River Parkway
Free-Flow Travel Speed:	34
<i>Free-Flow Travel Speed is black number.</i>	
Peak Hour Travel Speed:	10.0
<i>Peak Hour Travel Speed is red number.</i>	
Percentage Decrease in Travel Speed in Peak Hour Compared to Free-Flow (online calculation):	70.59%
Upload the "Level of Congestion" map used for this measure.	1589400875609_Level_of_Congestion.pdf

Measure 5B: Emissions and congestion benefits of project

Response:

Improved traffic signal timing plans will reduce congestion and related emissions (CO, NOX, and VOC). The project will improve safety and yield more fuel-efficient travel speeds and more efficient use of existing street capacity, including stresses on the roadway system, such as those created by large one-time events and crashes or other incidents. Improvements to traffic progression result in better travel time and travel time reliability data for local residents, regional commuters, transit, and freight. Better travel time and reliability data allows local travelers and commuters to make more informed decisions about route and mode choice. Reduced congestion means fewer idling vehicles stuck in traffic, as well as regional economic benefits resulting from improved freight travel time and increased access to industrial, commercial, and employment centers. The signal retiming will improve considerations for pedestrians, bicycles, and transit which are critical to meeting the city's mode shift and climate change goals.

This project will provide alternate routes and relief to several principal arterials: I-35W (1 to >7 hours of congestion in Minneapolis), I-94 (zero to >7 hours), I-394 (2->7 hours), TH 55 (not a freeway), and TH 62 (zero to 6 hours).

(Limit 2,800 characters; approximately 400 words)

Measure A: Benefit of Crash Reduction

Crash Modification Factor Used:

CMF ID_4212 - Increase All Red Clearance Interval

(Limit 700 Characters; approximately 100 words)

Rationale for Crash Modification Selected:

Increasing the amount of time that vehicles have to clear the intersection will reduce the potential for conflict between all modes.

(Limit 1400 Characters; approximately 200 words)

Project Benefit (\$) from B/C Ratio

\$27,578,963.00

Total Fatal (K) Crashes:

0

Total Serious Injury (A) Crashes:	17
Total Non-Motorized Fatal and Serious Injury Crashes:	10
Total Crashes:	973
Total Fatal (K) Crashes Reduced by Project:	0
Total Serious Injury (A) Crashes Reduced by Project:	2
Total Non-Motorized Fatal and Serious Injury Crashes Reduced by Project:	1
Total Crashes Reduced by Project:	172
Worksheet Attachment	1589408873103_Benefit of Crash Reduction.pdf

Upload Crash Modification Factors and B/C Worksheet in PDF form.

Measure 6B: Safety issues in project area

Lake Street and its one-way pair Lagoon Avenue carry from 8,500 to 39,000 vehicles per day. With these traffic volumes and four lanes of traffic for most of its extent, this corridor has one of the highest crash incidences in the City of Minneapolis. The City's Vision Zero Crash Study (2018) and Vision Zero Action Plan (2019) identified Lake Street as a High Injury Street where fatal and severe crashes are more prevalent. High Injury Streets make up nine percent of streets in Minneapolis, but are responsible for 70 percent of severe and fatal crashes (measured between 2007 and 2016).

Response:

Retiming signals on corridors such as Lake Street that make up the High Injury Network is part of a citywide plan to reduce traffic related deaths and severe injuries to zero by 2027. Retiming signals will help to reduce speeds across the City by encouraging drivers to travel at the posted speed limit and disincentivizing drivers from speeding between traffic lights. A citywide signal retiming is needed based on the lowering of speed limits on city streets, which is occurring in 2020. Reducing speeds across the city while maintaining efficient traffic flow on signalized corridors will benefit street users of all modes, as slower speeds reduce the likelihood of a crash, because users have more time to react and avoid the crash, and also reduce the severity of crashes, because the impacts are lessened at slower speeds.

(Limit 2,800 characters; approximately 400 words)

Measure A: Multimodal Elements and Existing Connections

Existing bicycle, pedestrian, and transit connections within Minneapolis and at Minneapolis-controlled traffic signals are too extensive to list comprehensively here. The project will significantly improve several bicycle, pedestrian, and transit elements and related traveler experience, safety, and security. For example, in reference to the Lake/Lagoon focus corridors, the project will:

- Improve pedestrian and bicycle safety through evaluation of signal phasing and measures such as leading pedestrian/bicycle intervals.

Response:

- Pedestrian and bicycle travel will be made more efficient by optimizing signal patterns, cycle lengths, and coordination to better accommodate pedestrian and bicycle movements. This is important to meet the city's goals for mode shift and reductions in green house gases.

- Improve public transit through the optimization of the signal timing along transit routes, including the High Frequency Route 21 and Limited Stop Route 53. Additionally, the connected, city-wide system allows for changes for new transit routes, such as the future B Line BRT.

(Limit 2,800 characters; approximately 400 words)

Transit Projects Not Requiring Construction

If the applicant is completing a transit application that is operations only, check the box and do not complete the remainder of the form. These projects will receive full points for the Risk Assessment.

Park-and-Ride and other transit construction projects require completion of the Risk Assessment below.

Check Here if Your Transit Project Does Not Require Construction

Measure A: Risk Assessment - Construction Projects

1)Layout (25 Percent of Points)

Layout should include proposed geometrics and existing and proposed right-of-way boundaries.

Layout approved by the applicant and all impacted jurisdictions (i.e., cities/counties that the project goes through or agencies that maintain the roadway(s)). A PDF of the layout must be attached along with letters from each jurisdiction to receive points.

Yes

100%

Attach Layout

1589402529737_Layout.pdf

Please upload attachment in PDF form.

Layout completed but not approved by all jurisdictions. A PDF of the layout must be attached to receive points.

50%

Attach Layout

Please upload attachment in PDF form.

Layout has not been started

0%

Anticipated date or date of completion

2)Review of Section 106 Historic Resources (15 Percent of Points)

No known historic properties eligible for or listed in the National Register of Historic Places are located in the project area, and project is not located on an identified historic bridge

100%

There are historical/archeological properties present but determination of no historic properties affected is anticipated.

Yes

100%

Historic/archeological property impacted; determination of no adverse effect anticipated

80%

Historic/archeological property impacted; determination of adverse effect anticipated

40%

Unsure if there are any historic/archaeological properties in the project area.

0%

Project is located on an identified historic bridge

3)Right-of-Way (25 Percent of Points)

Right-of-way, permanent or temporary easements either not required or all have been acquired

Yes

100%

Right-of-way, permanent or temporary easements required, plat, legal descriptions, or official map complete

50%

Right-of-way, permanent or temporary easements required, parcels identified

25%

Right-of-way, permanent or temporary easements required, parcels not all identified

0%

Anticipated date or date of acquisition

4)Railroad Involvement (15 Percent of Points)

No railroad involvement on project or railroad Right-of-Way agreement is executed (include signature page, if applicable)

Yes

100%

Signature Page

Please upload attachment in PDF form.

Railroad Right-of-Way Agreement required; negotiations have begun

50%

Railroad Right-of-Way Agreement required; negotiations have not begun.

0%

Anticipated date or date of executed Agreement

5) Public Involvement (20 percent of points)

Projects that have been through a public process with residents and other interested public entities are more likely than others to be successful. The project applicant must indicate that events and/or targeted outreach (e.g., surveys and other web-based input) were held to help identify the transportation problem, how the potential solution was selected instead of other options, and the public involvement completed to date on the project. List Dates of most recent meetings and outreach specific to this project:

Meeting with general public: 04/29/2019

Meeting with partner agencies: 04/16/2020

Targeted online/mail outreach: 10/01/2019

Number of respondents: 400

Meetings specific to this project with the general public and partner agencies have been used to help identify the project need.

100%

Targeted outreach to this project with the general public and partner agencies have been used to help identify the project need.

75%

At least one meeting specific to this project with the general public has been used to help identify the project need.

50%

At least one meeting specific to this project with key partner agencies has been used to help identify the project need.

Yes

50%

No meeting or outreach specific to this project was conducted, but the project was identified through meetings and/or outreach related to a larger planning effort.

25%

No outreach has led to the selection of this project.

0%

Response (Limit 2,800 characters; approximately 400 words):

Measure A: Cost Effectiveness

Total Project Cost (entered in Project Cost Form):	\$3,125,000.00
Enter Amount of the Noise Walls:	\$0.00
Total Project Cost subtract the amount of the noise walls:	\$3,125,000.00
Enter amount of any outside, competitive funding:	\$0.00
Attach documentation of award:	
Points Awarded in Previous Criteria	
Cost Effectiveness	\$0.00

Other Attachments

File Name	Description	File Size
3_SIGNED - 26 -2020.04.30.pdf	Letter of Support - Hennepin County	98 KB
BenefitCost_2020_05_10.pdf	B/C Worksheet	49 KB
Crash Modification Factor.pdf	Crash Modification Factor	128 KB
Mpls Signal Retiming support letter.pdf	Letter of Support - Metro Transit	139 KB
MPLS_SignalRetiming_Crashes_FORAPPLICATION.pdf	Crash Listings - PDF	1.9 MB
MPLS_SignalRetiming_Crashes_FORAPPLICATION.xlsx	Crash Listings - Excel	473 KB
Robin Application Letter.pdf	Letter of Support - Facility Owner/Operator	5.6 MB
SignalTimingFocusAreaImprovements.pdf	Project Summary Map	722 KB
SignalTimingSummary5-14-20AM.pdf	One-Page Project Summary and Existing Conditions Photos	957 KB

Transit Connections

Results

Transit with a Direct Connection to project:

11 14 17 18 21 22 23 27 4 460 477
5 535 553 578 597 6 612 7 9 901

- *Hennepin Avenue
- *Lake Street/Marshall Avenue
- *Chicago/Emerson-Fremont
- *Midtown
- *Nicollet-Central
- *Green Line Extension
- *Orange Line
- *Blue Line
- *Nicollet Ave

**indicates Planned Alignments*

Transit Market areas: 1, 2



-  Project Points
-  Project
-  Project Area



Created: 5/5/2020
LandscapeRSA3



For complete disclaimer of accuracy, please visit
<https://giswebsite.metc.state.mn.us/gis/site/notice.aspx>



NCompass Technologies

Results

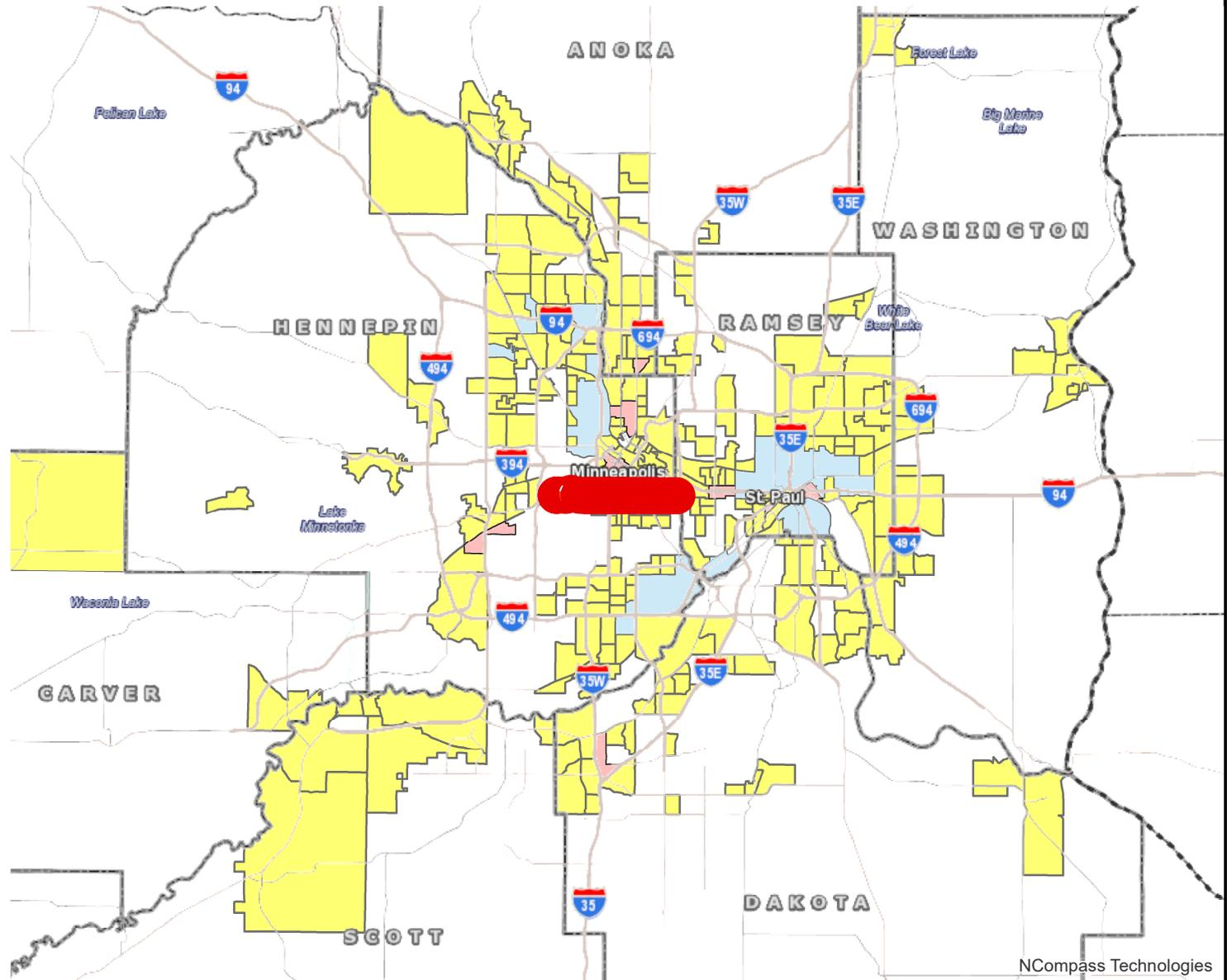
Socio-Economic Conditions

Roadway System Management Project: Minneapolis Citywide Signal Retiming | Map ID: 1588692266237

Project located IN
Area of Concentrated Poverty
with 50% or more of residents
are people of color (ACP50):
(0 to 30 Points)

Tracts within half-mile:

- 7700 7801 8100
- 8200 8300 8400
- 8500 9500 22801
- 22802 22901 43000
- 106500 106600 106700
- 106900 107000 107400
- 107500 107600 108000
- 108600 108700 108800
- 108900 109000 109100
- 109200 109300 109400
- 125600 125800 125900
- 126000



- Points
- Lines
- Area of Concentrated Poverty > 50% residents of color

- Area of Concentrated Poverty
- Above reg'l avg conc of race/poverty



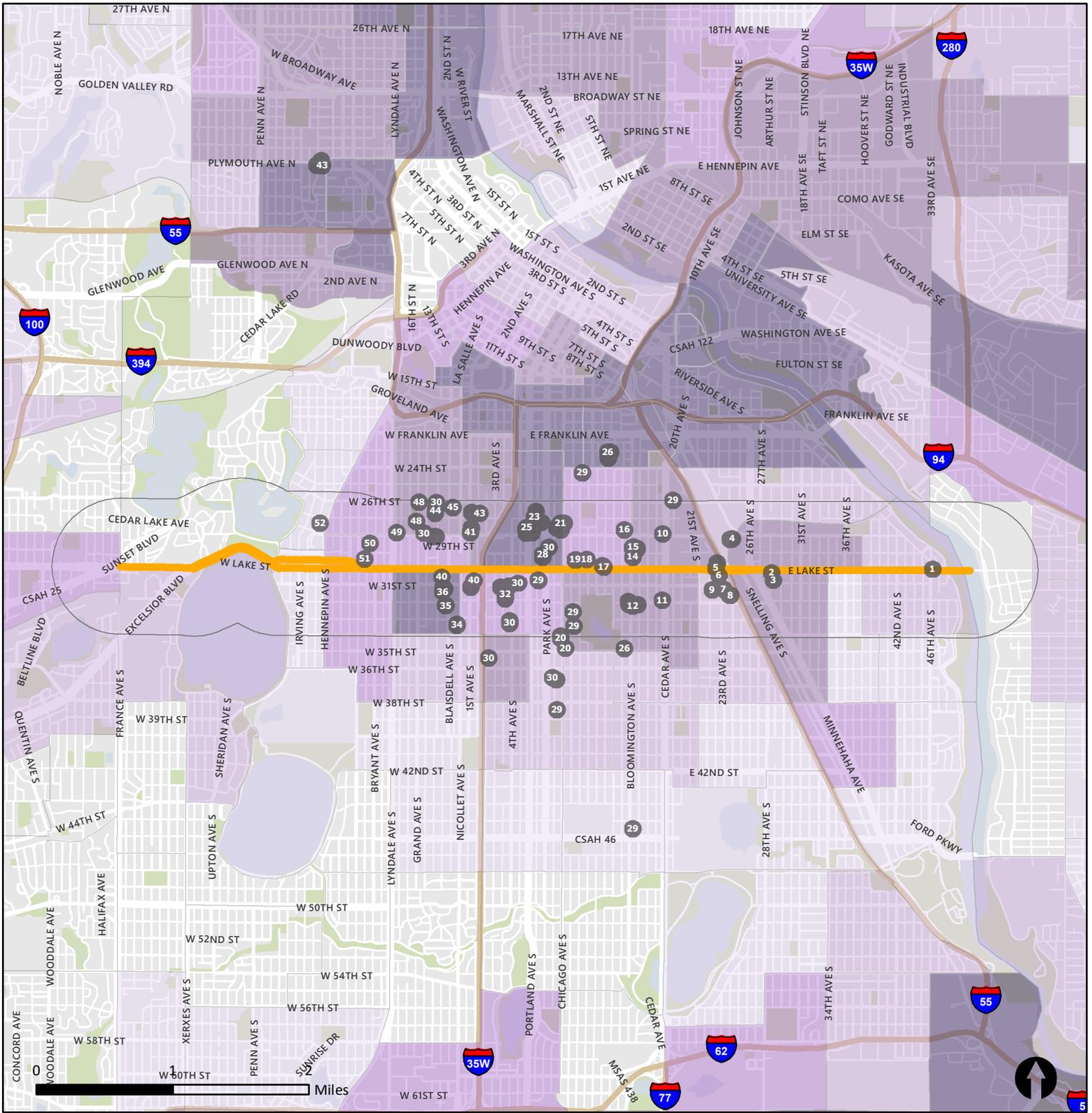
Created: 5/5/2020
LandscapeRSA2



For complete disclaimer of accuracy, please visit
<http://giswebsite.metc.state.mn.us/gisite/notice.aspx>



NCompass Technologies



● Affordable Housing Developments **Median Household Income**

— Project Area

○ 1/2 Mile Radius

■ <30% AMI

■ 30-50% AMI

■ 50-60% AMI

■ 60-80% AMI

■ 80-100% AMI

■ >100% AMI

Ref #	Property Name	Address	Development Stage	# affordable units	0 BR	1 BR	2BR	3BR	4BR	Total units	# Units 30% AMI	# Units 50% AMI	# Units 60% AMI	# Units 80% AMI	% affordable	Funding category
1	West River Commons	4610 E Lake St	Complete	12	0	11	1	0	0	53	12	0	0	0	23%	Tax Credit; Subsidized-Other; LIHTC 4%
2	Trinity Lake Apartments	2805 E Lake St	Complete	16	0	14	2	0	0	24	0	16	0	0	67%	Tax Credit; Subsidized-Other; LIHTC 9%
3	Trinity Apts	2800 E 31st St	Complete	120	0	105	15	0	0	120	120	0	0	0	100%	Project-Based Subsidy
4	Hiawatha Commons	2740 Minnehaha Ave; 2744 Minnehaha Ave	Complete	64	32	25	7	0	0	80	8	17	39	0	80%	Tax Credit; Subsidized-Other; LIHTC 9%
5	Lake Street Station	2220 E Lake St; 2230 E Lake St	Complete	64	0	53	11	0	0	64	0	0	64	0	100%	Tax Credit; Subsidized-Other; LIHTC 4%
6	L & H Station (phase I)	2225 E Lake St	Complete	123	36	69	18	0	0	123	0	0	0	123	100%	Subsidized-Other
7	Clare Midtown	3105 23rd Ave S	Complete	45	18	27	0	0	0	45	8	37	0	0	100%	Tax Credit; Subsidized-Other; LIHTC 9%
8	Blue Line Flats (fka Corcoran Triangle)	2340 E 32nd St; 3120 24th Ave S	Complete	135	0	60	53	22	0	135	9	37	89	0	100%	Tax Credit; Subsidized-Other; LIHTC 4%
9	Eastgate Apartments	3113 22nd Ave S; 1201 Eastgate Dr SE	Complete	135	6	76	53	0	0	135	0	0	135	0	100%	LIHTC 4%
10	Cedar28	2750 Cedar Ave S	Complete	5	0	2	3	0	0	15	0	3	1	1	33%	Subsidized-Other
11	Anpa Waste Apartments	3146 Cedar Ave S	Complete	10	UNK	UNK	UNK	UNK	UNK	10	0	10	0	0	100%	Subsidized-Other
12	Linden Place Cooperative	3205 Bloomington Ave; 3200 Bloomington Ave; 3201 Bloomington Ave; 3200 16th Ave S	Complete	8	0	0	4	4	0	8	0	0	8	0	100%	Tax Credit; Subsidized-Other; LIHTC 9%
13	Ford House	3154 Bloomington Ave	Complete	11	0	11	0	0	0	11	0	11	0	0	100%	Project-Based Subsidy
14	East Phillips Commons	2909 Bloomington Ave	Complete	34	0	6	19	9	0	34	0	0	34	0	100%	Tax Credit; Subsidized-Other; LIHTC 4%
15	Greenway	2839 Bloomington Ave; 2845 Bloomington Ave; 2840 16th Ave S; 2843 Bloomington Ave; 2844 16th Ave S	Complete	42	0	0	16	22	4	42	0	42	0	0	100%	Tax Credit; Subsidized-Other; LIHTC 4%
16	St. Paul's Home	2735 S 15th Ave	Complete	53	17	36	0	0	0	53	53	0	0	0	100%	Project-Based Subsidy
17	Spirit On Lake	1238 E Lake St; 2930 13th Ave S	Complete	46	0	29	17	0	0	46	0	46	0	0	100%	Tax Credit; Subsidized-Other; LIHTC 4%

Address not located within 1/2 mile of project route but part of the larger development

Ref #	Property Name	Address	Development Stage	# affordable units	0 BR	1 BR	2BR	3BR	4BR	Total units	# Units 30% AMI	# Units 50% AMI	# Units 60% AMI	# Units 80% AMI	% affordable	Funding category
18	Midtown Exchange Condos On The Greenway	2900 11th Ave S	Complete	16	0	13	3	0	0	57	0	12	2	2	28%	Subsidized-Other
19	Midtown Exchange Apartments	2929 Chicago Ave; 2843 Elliot Ave	Complete	178	4	128	43	3	0	178	0	62	116	0	100%	Tax Credit; Subsidized-Other; LIHTC 4%
20	Chicago Corridor (fka Dovetail Coop)	3406 Chicago Ave; 3451 Chicago Ave; 3400 Chicago Ave	Complete	10	UNK	UNK	UNK	UNK	UNK	10	0	0	10	0	100%	Tax Credit; LIHTC 9%
21	Phillips Family Housing	2714 Chicago Ave	Complete	89	UNK	UNK	UNK	UNK	UNK	89	0	0	89	0	100%	LIHTC 9%
22		2729 Columbus Ave S	Complete	4	UNK	UNK	UNK	UNK	UNK	4	0	0	4	0	100%	Subsidized-Other
23	Oakland Square	610 E 27th St; 2628 Oakland Ave	Complete	31	0	1	19	10	1	31	31	0	0	0	100%	Project-Based Subsidy; Tax Credit; Subsidized-Other; LIHTC 4%; LIHTC 9%
24	Ebenezer Park Apartments	2700 Park Ave	Complete	200	0	190	10	0	0	200	0	200	0	0	100%	Project-Based Subsidy; Subsidized-Other
25		2728 Portland Ave	Complete	16	UNK	UNK	UNK	UNK	UNK	16	0	0	16	0	100%	Subsidized-Other
26	Prg Portfolio II	2730 Portland Ave; 3439 S 15th Ave; 1304 E 23rd St; 1301 E 22nd St; 1317 E 22nd St; 2205 13th Ave S; 2211 13th Ave S; 516 E 28th St	Complete	49	0	2	18	22	7	49	0	35	14	0	100%	Tax Credit; Subsidized-Other; LIHTC 9%
27	Joe Selvaggio Initiative	2729 Portland Ave; 2732 Chicago Ave; 2723 Chicago Ave; 2745 Portland Ave; 2736 Chicago Ave; 615 E 27th St; 2733 Portland Ave	Complete	30	0	2	24	2	2	30	0	30	0	0	100%	Tax Credit; Subsidized-Other; LIHTC 9%
28	Zinsmaster Apartments	2900 Park Ave; 2916 Park Ave	Complete	36	0	5	18	13	0	36	0	0	36	0	100%	Subsidized-Other; LIHTC 4%

Address not located within 1/2 mile of project route but part of the larger development

Ref #	Property Name	Address	Development Stage	# affordable units	0 BR	1 BR	2BR	3BR	4BR	Total units	# Units 30% AMI	# Units 50% AMI	# Units 60% AMI	# Units 80% AMI	% affordable	Funding category
29	Alliance Scattered Housing akak: Alliance Housing Stabilization Project	3231 Elliot Ave; 3327 Elliot Ave; 2413 10th Ave S; 3035 Oakland Ave; 3825 Columbus Ave S; 1844 E 26th St; 3033 Oakland Ave; 3037 Oakland Ave; 3823 Columbus Ave S; 4523 Bloomington Ave; 942 St Clair Ave	Complete	21	11	0	4	6	0	21	11	10	0	0	100%	Subsidized-Other
30	Southside Community	205 W 26th St; 3521 2nd Ave S; 3044 S 5th Ave; 3312 4th Ave S; 2835 Park Ave; 2746 Pleasant Ave; 3048 S 5th Ave; 3628 Columbus Ave	Complete	48	2	1	33	12	0	48	4	44	0	0	100%	Tax Credit; Subsidized-Other; LIHTC 9%
31	Thirtyone Hund Fourth Avenue	3100 4th Ave S	Complete	4	UNK	UNK	UNK	UNK	UNK	10	0	0	4	0	40%	Subsidized-Other
32	3100 Clinton	3129 Clinton Ave; 3120 Clinton Ave; 3104 Clinton Ave; 3137 Clinton Ave; 3145 Clinton Ave	Complete	12	0	0	6	6	0	12	0	0	12	0	100%	Subsidized-Other; LIHTC 4%
33	Central Neighborhood Apts	3637 Columbus Ave S; 3320 4th Ave S; 3308 4th Ave S; 3316 4th Ave S; 3144 Columbus Ave S	Complete	12	0	2	4	6	0	12	0	12	0	0	100%	Subsidized-Other
34	3310 Nicollet Condominiums	3310 Nicollet Ave; 3314 Nicollet Ave	Complete	35	0	5	30	0	0	35	0	9	0	26	100%	Subsidized-Other
35	Zoom House	3206 Blaisdell Ave; 3204 Blaisdell Ave	Complete	22	6	16	0	0	0	22	16	6	0	0	100%	Subsidized-Other
36	Horn - 3121 Pillsbury	3121 Pillsbury Ave S	Complete	163	0	162	1	0	0	163	163	0	0	0	100%	Public Housing
37	Horn - 3110 Blaisdell Ave S	3110 Blaisdell Ave	Complete	165	0	164	1	0	0	165	165	0	0	0	100%	Public Housing

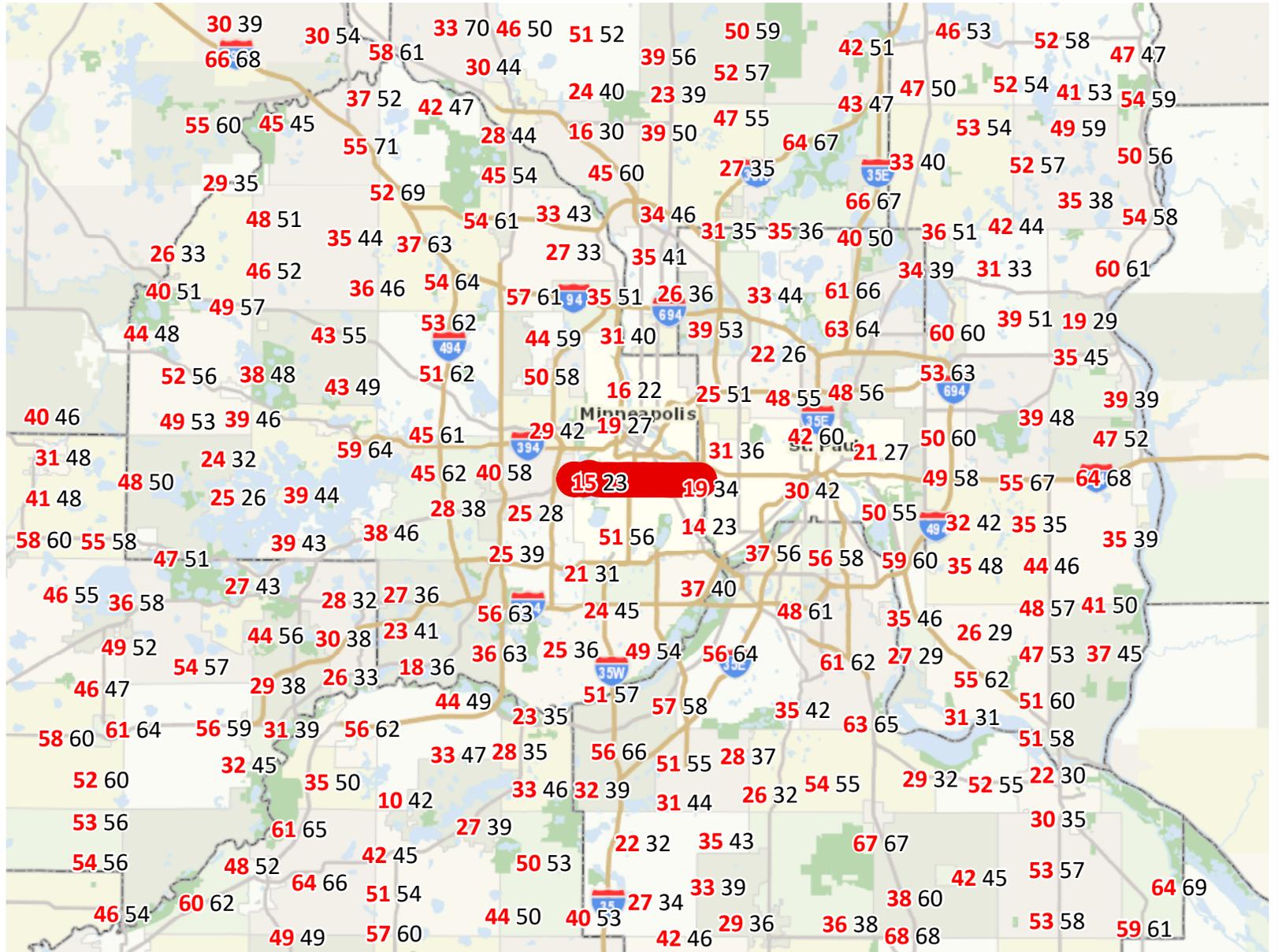
Address not located within 1/2 mile of project route but part of the larger development

Ref #	Property Name	Address	Development Stage	# affordable units	0 BR	1 BR	2BR	3BR	4BR	Total units	# Units 30% AMI	# Units 50% AMI	# Units 60% AMI	# Units 80% AMI	% affordable	Funding category
38	Horn - 115 W 31st	115 W 31st St	Complete	163	0	162	1	0	0	163	163	0	0	0	100%	Public Housing
39	Harriet Tubman Center	3111 1st Ave S	Complete	43	UNK	UNK	UNK	UNK	UNK	43	0	43	0	0	100%	Public Housing; Subsidized-Other
40	Albright Townhomes	3051 Pillsbury Ave S; 110 E 31st ST	Complete	89	0	10	79	0	0	89	0	68	21	0	100%	Project-Based Subsidy; Tax Credit; Subsidized-Other; LIHTC 4%
41	Armadillo Flats II	2743 1st Ave S	Complete	19	UNK	UNK	UNK	UNK	UNK	19	0	0	19	0	100%	Subsidized-Other
42	Armadillo Flats I	2727 1st Ave S	Complete	19	UNK	UNK	UNK	UNK	UNK	19	0	0	0	19	100%	Subsidized-Other
43	Plymouth Stevens House	1405 Plymouth Ave N; 2625 Stevens Ave; 1414 Plymouth Ave N; 1501 Plymouth Ave N	Complete	207	9	60	109	29	0	207	11	81	115	0	100%	Tax Credit; Subsidized-Other; LIHTC 4%; LIHTC 9%
44	City Flats Apartments akak B Flats & Calypso Flats	2633 1st Ave S; 2620 Pillsbury Ave S; 2626 Pillsbury Ave S	Complete	27	0	0	0	27	0	27	0	0	27	0	100%	Project-Based Subsidy; Tax Credit; Subsidized-Other; LIHTC 9%
45	Whittier Community Housing	2609 Blaisdell Ave	Complete	45	2	7	26	10	0	45	45	0	0	0	100%	Project-Based Subsidy; Subsidized-Other
46	2800 Pillsbury Ave	2800 Pillsbury Ave S	Complete	5	UNK	UNK	UNK	UNK	UNK	5	0	0	5	0	100%	Tax Credit
47	Double Flats	211 W 28th St	Complete	11	0	1	1	9	0	11	0	11	0	0	100%	Tax Credit; Subsidized-Other
48	Morrison Village Apts (fka Jack Frost Flats)	2708 Grand Ave S; 2636 Pillsbury Ave S; 2636 Grand Ave S	Complete	55	7	3	25	20	0	57	21	27	3	4	96%	Tax Credit; Subsidized-Other; LIHTC 4%; LIHTC 9%
49	Lyndale Green	2743 Lyndale Ave S; Salem Lutheran Church	Complete	63	0	33	30	0	0	63	0	14	49	0	100%	Tax Credit; Subsidized-Other; LIHTC 4%
50	Urban Village (phase I - Midtown Lofts)	2824 Bryant Ave S	Complete	12	0	12	0	0	0	72	0	0	4	8	17%	Tax Credit; Subsidized-Other
51	Buzza Historic Lofts	1006 W Lake St	Complete	136	1	100	35	0	0	136	0	0	136	0	100%	Tax Credit; LIHTC 4%
52	27XX Humbolt Avenue South	2715 Humboldt Ave S	Complete	11	0	10	1	0	0	11	0	0	11	0	100%	Tax Credit
Totals				2969	151	1613	740	232	14	3153	840	883	1063	183		

Address not located within 1/2 mile of project route but part of the larger development

Level of Congestion

Roadway System Management Project: Minneapolis Citywide Signal Retiming | Map ID: 1588692266237



○ Project Points

— Project



Created: 5/5/2020
LandscapeRSA1

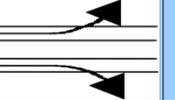


For complete disclaimer of accuracy, please visit
<https://giswebsite.metc.state.mn.us/gis/notice.aspx>



HSIP worksheet

Control Section	T.H. / Roadway	Location	Beginning Ref. Pt.	Ending Pt.	Ref.	State, County, City or Township	Study Period Begins	Study Period Ends
	CSAH 25/ CSAH 3/ CSAH 43	Lake Street (CSAH 25, CSAH 3) from Western City Limit to Eastern City Limit, Lagoon Avenue (CSAH 43) from Bde Maka Ska Parkway to Dupont Avenue South	25 001+00.051 3 010+00.349 43 000+00.000	25 000+00.000 3 015+00.937 43 000+00.625		Hennepin Co.	1/1/2016	12/31/2018
Description of Proposed Work		Citywide signal re-timing - Lake Street/Lagoon Avenue focus area						

Accident Diagram Codes	1 Rear End	2 Sideswipe Same Direction	3 Left Turn Main Line	5 Right Angle	4,7 Ran off Road	8, 9 Head On/ Sideswipe -Opposite Direction	Pedestrian	Other	Total
									

Study Period: Number of Crashes	Fatal	F	0	0	0	0	0	0	0	0	
	Personal Injury (PI)	A	1	0	1	3	0	2	7	3	17
		B	28	3	19	16	3	14	25	18	126
		C	60	12	16	27	3	17	33	15	183
	Property Damage	PD	233	151	47	99	28	51	8	30	647

% Change in Crashes	Fatal	F					0%			
	PI	A	-20%		-20%	-20%	0%	0%	-20%	
		B	-20%	-20%	-20%	-20%	0%	0%	-20%	-20%
		C	-20%	-20%	-20%	-20%	0%	0%	-20%	-20%
	Property Damage	PD	-20%	-20%	-20%	-20%	0%	0%	-20%	-20%

Change in Crashes = No. of crashes X % change in crashes	Fatal	F									
	PI	A	-0.20		-0.20	-0.61		0.00	-1.41	0.00	-2.42
		B	-5.66	-0.61	-3.84	-3.23	0.00	0.00	-5.05	-3.64	-22.02
		C	-12.12	-2.42	-3.23	-5.45	0.00	0.00	-6.67	-3.03	-32.93
	Property Damage	PD	-47.07	-30.50	-9.49	-20.00	0.00	0.00	-1.62	-6.06	-114.74

Year (Safety Improvement Construction) **2024**

Project Cost (exclude Right of Way)	\$ 2,000,000	Type of Crash	Study Period: Change in Crashes	Annual Change in Crashes	Cost per Crash	Annual Benefit
Right of Way Costs (optional)	\$ -	F			\$ 1,180,000	
Traffic Growth Factor	0.3%	A	-2.42	-0.81	\$ 590,000	\$ 476,720
Capital Recovery		B	-22.02	-7.34	\$ 170,000	\$ 1,247,687
1. Discount Rate	2%	C	-32.93	-10.98	\$ 87,000	\$ 954,854
2. Project Service Life (n)	10	PD	-114.74	-38.25	\$ 7,800	\$ 298,314
Total					\$ 2,977,574	

B/C= 13.79

Using present worth values,
B= \$ 27,578,963
C= \$ 2,000,000
 See "Calculations" sheet for amortization.



CMF / CRF Details

CMF ID: 4212

Increase all red clearance interval

Description: The average increase in the all red time was 1.1 seconds (minimum of 1.0 second and maximum of 2.0 seconds).

Prior Condition: Signalized intersection with yellow interval and most sites did not have an all red interval. The average increase in the all red time was 1.1 seconds (minimum of 1.0 second and maximum of 2.0 seconds).

Category: Intersection traffic control

Study: [Evaluation of Safety Strategies at Signalized Intersections, Srinivasan, et al., 2011](#)

Star Quality Rating:



[\[View score details\]](#)

Crash Modification Factor (CMF)

Value: 0.863

Adjusted Standard Error:

Unadjusted Standard Error: 0.114

Crash Reduction Factor (CRF)

Value: 13.7 (This value indicates a **decrease** in crashes)

Adjusted Standard Error:	
Unadjusted Standard Error:	11.4

Applicability	
Crash Type:	All
Crash Severity:	K (fatal),A (serious injury),B (minor injury),C (possible injury)
Roadway Types:	Not Specified
Number of Lanes:	
Road Division Type:	
Speed Limit:	
Area Type:	Urban
Traffic Volume:	
Time of Day:	All

<i>If countermeasure is intersection-based</i>	
Intersection Type:	Roadway/roadway (not interchange related)
Intersection Geometry:	3-leg,4-leg
Traffic Control:	Signalized
Major Road Traffic Volume:	5950 to 31600 Annual Average Daily Traffic (AADT)
Minor Road Traffic Volume:	2650 to 20225 Annual Average Daily Traffic (AADT)

Development Details	
Date Range of Data Used:	1992 to 2002
Municipality:	San Diego, San Francisco, Howard County, and Montgomery County

State:	CA, MD
Country:	USA
Type of Methodology Used:	Before/after using empirical Bayes or full Bayes
Sample Size Used:	Sites
Before Sample Size Used:	14 Sites
After Sample Size Used:	14 Sites

Other Details	
Included in Highway Safety Manual?	No
Date Added to Clearinghouse:	Dec-06-2012
Comments:	Assumed 2 crashes per site for both the before and after periods to estimate sample size.

This site is funded by the U.S. Department of Transportation Federal Highway Administration and maintained by the University of North Carolina Highway Safety Research Center

The information contained in the Crash Modification Factors (CMF) Clearinghouse is disseminated under the sponsorship of the U.S. Department of Transportation in the interest of information exchange. The U.S. Government assumes no liability for the use of the information contained in the CMF Clearinghouse. The information contained in the CMF Clearinghouse does not constitute a standard, specification, or regulation, nor is it a substitute for sound engineering judgment.

345628	4/29/2016, 7:05 PM	2016	19	Property Damage Only Crash	County State Aid Highway - CSAH	E LAKE ST	Angle	Motor Vehicle in Transport	Motor Vehicle in Transport	No Clear Contributing Action	Moving Forward	Motor Vehicle in Transport	Improper Turn/Merge	Turning Left	LAKE ST AT	-93.2678	44.94833	0	0			
340385	4/5/2016, 9:00 PM	2016	21	Property Damage Only Crash	County State Aid Highway - CSAH	E LAKE ST	Front to Rear	Motor Vehicle in Transport	Hit-And-Run Vehicle or Unknown Dri	No Clear Contributing Action	Moving Forward	Motor Vehicle in Transport	No Clear Contributing Action	Moving Forward	LAKE ST AT	-93.2524	44.94838	0	0			
340676	4/7/2016, 12:50 PM	2016	12	Property Damage Only Crash	County State Aid Highway - CSAH	E LAKE ST	Front to Rear	Motor Vehicle in Transport	Hit-And-Run Vehicle or Unknown Dri	No Clear Contributing Action	Moving Forward	Motor Vehicle in Transport	No Clear Contributing Action	Vehicle Stopped or Stalled in Roadway	LAKE ST AT	-93.2527	44.94836	0	0			
340768	4/7/2016, 8:16 PM	2016	20	Property Damage Only Crash	County State Aid Highway - CSAH	W LAKE ST	Front to Rear	Motor Vehicle in Transport	Motor Vehicle in Transport	Unknown	Moving Forward	Hit-And-Run Vehicle or Unknown Dri	Unknown	Moving Forward	LAKE ST AT	-93.2879	44.9484	0	0			
341028	4/8/2016, 1:00 PM	2016	13	Property Damage Only Crash	County State Aid Street - MSAS	BLAISELL AVE S	Front to Rear	Motor Vehicle in Transport	Hit-And-Run Vehicle or Unknown Dri	Unknown	Moving Forward	Motor Vehicle in Transport	No Clear Contributing Action	Moving Forward	LAKE ST AT	-93.2797	44.94836	0	0			
346044	5/2/2016, 8:45 PM	2016	20	Possible Injury Crash	County State Aid Highway - CSAH	E LAKE ST	Rear to Rear	Motor Vehicle in Transport	Motor Vehicle in Transport	No Clear Contributing Action	Unknown	Motor Vehicle in Transport	No Clear Contributing Action	Unknown	LAKE ST AT	-93.253	44.94836	0	0			
348023	5/10/2016, 7:52 AM	2016	7	Property Damage Only Crash	County State Aid Highway - CSAH	W LAKE ST	Sideways - Same Direction	Motor Vehicle in Transport	Motor Vehicle in Transport	No Clear Contributing Action	Moving Forward	Motor Vehicle in Transport	Failure to Yield Right-of-Way	Changing Lanes	LAKE ST AT	-93.2796	44.94834	0	0			
348024	5/10/2016, 8:05 AM	2016	8	Possible Injury Crash	County State Aid Highway - CSAH	W LAKE ST	Front to Rear	Motor Vehicle in Transport	Motor Vehicle in Transport	Following Too Closely	Moving Forward	Motor Vehicle in Transport	No Clear Contributing Action	Slowing	LAKE ST AT	-93.2797	44.94835	0	0			
348496	5/11/2016, 10:30 PM	2016	22	Property Damage Only Crash	County State Aid Highway - CSAH	E LAKE ST	Sideways - Opposing	Motor Vehicle in Transport	Motor Vehicle in Transport	Unknown	Moving Forward	Motor Vehicle in Transport	Unknown	Turning Left	LAKE ST AT	-93.2474	44.94839	0	0			
348643	5/12/2016, 2:00 PM	2016	14	Property Damage Only Crash	County State Aid Highway - CSAH	E LAKE ST	Sideways - Same Direction	Motor Vehicle in Transport	Hit-And-Run Vehicle or Unknown Dri	No Clear Contributing Action	Changing Lanes	Motor Vehicle in Transport	No Clear Contributing Action	Moving Forward	LAKE ST AT	-93.266	44.94844	0	0			
348964	5/13/2016, 10:35 PM	2016	22	Minor Injury Crash	County State Aid Highway - CSAH	E LAKE ST	Front to Rear	Motor Vehicle in Transport	Hit-And-Run Vehicle or Unknown Dri	Other Contributing Action	Turning Right	Motor Vehicle in Transport	Unknown	Moving Forward	LAKE ST AT	-93.2741	44.94833	1	0			
349188	5/15/2016, 11:49 AM	2016	11	Property Damage Only Crash	County State Aid Highway - CSAH	E LAKE ST	Front to Rear	Motor Vehicle in Transport	Motor Vehicle in Transport	Driver Distracted	Moving Forward	Motor Vehicle in Transport	No Clear Contributing Action	Vehicle Stopped or Stalled in Roadway	LAKE ST AT	-93.2124	44.94832	0	0			
349405	5/16/2016, 11:35 AM	2016	11	Possible Injury Crash	Ramp or Connector	RAMP#48	Other	Motor Vehicle in Transport	Motor Vehicle in Transport	No Clear Contributing Action	Turning Right	Bicycle	Failure to Obey Traffic Signs, Signals, o	Turning Left	LAKE ST	-93.2387	44.94823	0	1			
349370	5/16/2016, 8:30 AM	2016	8	Property Damage Only Crash	State Trunk Highway - MNTH	HAWATHA AVE	Front to Rear	Motor Vehicle in Transport	Motor Vehicle in Transport	No Clear Contributing Action	Moving Forward	Motor Vehicle in Transport	No Clear Contributing Action	Moving Forward	LAKE ST AT	-93.244	44.94839	0	0			
349751	5/17/2016, 8:48 PM	2016	15	Property Damage Only Crash	Local (or City) Street - MUN	3RD AVE S	Front to Front	Motor Vehicle in Transport	Motor Vehicle in Transport	No Clear Contributing Action	Moving Forward	Motor Vehicle in Transport	No Clear Contributing Action	Moving Forward	LAKE ST AT	-93.2729	44.9484	0	0			
349767	5/17/2016, 6:15 PM	2016	18	Property Damage Only Crash	County State Aid Highway - CSAH	PORTLAND AVE S	Angle	Motor Vehicle in Transport	Hit-And-Run Vehicle or Unknown Dri	Unknown	Turning Right	Bicycle	No Improper Action	Moving Forward	LAKE ST AT	-93.2679	44.94847	0	1			
349896	5/18/2016, 1:43 PM	2016	13	Property Damage Only Crash	County State Aid Highway - CSAH	E LAKE ST	Sideways - Same Direction	Motor Vehicle in Transport	Motor Vehicle in Transport	Failure to Yield Right-of-Way	Changing Lanes	Motor Vehicle in Transport	No Clear Contributing Action	Moving Forward	LAKE ST AT	-93.2607	44.94841	0	0			
346215	5/2/2016, 4:25 PM	2016	16	Property Damage Only Crash	County State Aid Highway - CSAH	E LAKE ST	Front to Rear	Motor Vehicle in Transport	Motor Vehicle in Transport	Unknown	Moving Forward	Motor Vehicle in Transport	No Clear Contributing Action	Unknown	LAKE ST AT	-93.2656	44.94826	0	0			
350410	5/20/2016, 3:03 PM	2016	15	Property Damage Only Crash	Local (or City) Street - MUN	DEAN BLVD	Front to Front	Motor Vehicle in Transport	Motor Vehicle in Transport	No Clear Contributing Action	Moving Forward	Motor Vehicle in Transport	Failure to Yield Right-of-Way	Turning Left	EXCELSIOR	-93.3167	44.94915	0	0			
350882	5/22/2016, 7:45 PM	2016	19	Property Damage Only Crash	Municipal State Aid Street - MSAS	1ST AVE S	Sideways - Same Direction	Motor Vehicle in Transport	Motor Vehicle in Transport	No Clear Contributing Action	Vehicle Stopped or Stalled in Roadway	Motor Vehicle in Transport	Operated Motor Vehicle in Careless, Neg	Moving Forward	LAKE ST AT	-93.2765	44.94852	0	0			
351023	5/23/2016, 12:21 PM	2016	12	Minor Injury Crash	County State Aid Highway - CSAH	E LAKE ST	Angle	Motor Vehicle in Transport	Motor Vehicle in Transport	No Clear Contributing Action	Moving Forward	Bicycle	Failure to Obey Traffic Signs, Signals, o	Turning Left	LAKE ST AT	-93.2524	44.94843	0	1			
351071	5/23/2016, 3:49 PM	2016	15	Minor Injury Crash	County State Aid Highway - CSAH	W LAKE ST	Angle	Motor Vehicle in Transport	Motor Vehicle in Transport	Ran Red Light	Moving Forward	Motor Vehicle in Transport	No Clear Contributing Action	Turning Left	LAKE ST AT	-93.2983	44.94838	0	0			
351352	5/24/2016, 3:30 PM	2016	15	Property Damage Only Crash	Local (or City) Street - MUN	22ND AVE S	Angle	Motor Vehicle in Transport	Motor Vehicle in Transport	Failure to Yield Right-of-Way	Turning Right	Motor Vehicle in Transport	No Clear Contributing Action	Turning Left	LAKE ST AT	-93.2403	44.94842	0	0			
351679	5/25/2016, 1:15 PM	2016	19	Property Damage Only Crash	County State Aid Highway - CSAH	W LAKE ST	Angle	Motor Vehicle in Transport	Motor Vehicle in Transport	No Clear Contributing Action	Moving Forward	Motor Vehicle in Transport	Failure to Yield Right-of-Way	Turning Left	LAKE ST AT	-93.2797	44.94836	0	0			
352196	5/27/2016, 2:30 PM	2016	14	Property Damage Only Crash	County State Aid Highway - CSAH	W LAKE ST	Sideways - Same Direction	Motor Vehicle in Transport	Hit-And-Run Vehicle or Unknown Dri	Unknown	Moving Forward	Motor Vehicle in Transport	No Clear Contributing Action	Parked or Entering or Leaving a Parked Positi	LAKE ST AT	-93.2798	44.94829	0	0			
353033	5/28/2016, 4:56 PM	2016	16	Possible Injury Crash	Local (or City) Street - MUN	DEAN BLVD	Angle	Motor Vehicle in Transport	Motor Vehicle in Transport	Failure to Yield Right-of-Way	Turning Left	Motor Vehicle in Transport	No Clear Contributing Action	Moving Forward	LAKE ST AT	-93.3166	44.94917	0	0			
352581	5/29/2016, 3:15 PM	2016	15	Property Damage Only Crash	Local (or City) Street - MUN	GIRARD AVE S	Front to Rear	Motor Vehicle in Transport	Motor Vehicle in Transport	Following Too Closely	Moving Forward	Motor Vehicle in Transport	No Clear Contributing Action	Moving Forward	EXCELSIOR	-93.3297	44.94848	0	0			
352607	5/29/2016, 5:12 PM	2016	17	Possible Injury Crash	Local (or City) Street - MUN	DEAN BLVD	Angle	Motor Vehicle in Transport	Motor Vehicle in Transport	Failure to Yield Right-of-Way	Turning Left	Motor Vehicle in Transport	No Clear Contributing Action	Moving Forward	EXCELSIOR	-93.3165	44.94909	0	0			
352780	5/30/2016, 3:27 PM	2016	15	Property Damage Only Crash	County State Aid Highway - CSAH	EXCELSIOR BLVD	Angle	Motor Vehicle in Transport	Motor Vehicle in Transport	No Clear Contributing Action	Moving Forward	Motor Vehicle in Transport	Failure to Yield Right-of-Way	Turning Left	EXCELSIOR	-93.3165	44.94909	0	0			
346772	5/4/2016, 11:05 PM	2016	23	Minor Injury Crash	County State Aid Highway - CSAH	W LAKE ST	Sideways - Opposing	Motor Vehicle in Transport	Motor Vehicle in Transport	Ran Red Light	Moving Forward	Motor Vehicle in Transport	No Clear Contributing Action	Moving Forward	EXCELSIOR	-93.3182	44.94837	0	0			
346597	5/4/2016, 7:50 AM	2016	7	Property Damage Only Crash	County State Aid Highway - CSAH	W LAKE ST	Other	Motor Vehicle in Transport	Motor Vehicle in Transport	Sweeved or Avoided Due to Wind, Slippe	Sweeved or Attempt to Avoid	Motor Vehicle in Transport	No Clear Contributing Action	Moving Forward	EXCELSIOR	-93.3142	44.94978	0	0			
346771	5/4/2016, 9:35 PM	2016	21	Property Damage Only Crash	Local (or City) Street - MUN	PILLSBURY AVE S	Front to Front	Motor Vehicle in Transport	Motor Vehicle in Transport	Failure to Yield Right-of-Way	Turning Left	Motor Vehicle in Transport	No Clear Contributing Action	Moving Forward	LAKE ST AT	-93.2813	44.94847	0	0			
346518	5/4/2016, 9:50 AM	2016	9	Possible Injury Crash	County State Aid Highway - CSAH	W LAKE ST	Front to Rear	Motor Vehicle in Transport	Motor Vehicle in Transport	No Clear Contributing Action	Moving Forward	Motor Vehicle in Transport	No Clear Contributing Action	Vehicle Stopped or Stalled in Roadway	Motor Vehicle in Transport	No Clear Contributing Action	Vehicle St	LAKE ST AT	-93.3022	44.94861	0	0
347339	5/7/2016, 11:50 AM	2016	11	Minor Injury Crash	County State Aid Highway - CSAH	W LAKE ST	Angle	Motor Vehicle in Transport	Motor Vehicle in Transport	No Clear Contributing Action	Moving Forward	Motor Vehicle in Transport	Failure to Yield Right-of-Way	Turning Left	LAKE ST AT	-93.2881	44.94838	0	0			
347281	5/7/2016, 2:15 AM	2016	2	Minor Injury Crash	Municipal State Aid Street - MSAS	HENNEPIN AVE S	Angle	Motor Vehicle in Transport	Motor Vehicle in Transport	Unknown	Moving Forward	Motor Vehicle in Transport	Failure to Obey Traffic Signs, Signals, o	Turning Left	LAKE ST AT	-93.2983	44.94845	1	0			
347986	5/8/2016, 11:00 PM	2016	23	Property Damage Only Crash	Municipal State Aid Street - MSAS	4TH AVE S	Front to Front	Motor Vehicle in Transport	Hit-And-Run Vehicle or Unknown Dri	Unknown	Turning Left	Motor Vehicle in Transport	No Clear Contributing Action	Moving Forward	LAKE ST AT	-93.2702	44.94842	0	0			
353367	6/1/2016, 8:50 PM	2016	20	Property Damage Only Crash	County State Aid Highway - CSAH	W LAKE ST	Front to Rear	Motor Vehicle in Transport	Motor Vehicle in Transport	Improper Turn/Merge	Turning Right	Motor Vehicle in Transport	No Clear Contributing Action	Moving Forward	LAKE ST AT	-93.2796	44.94834	0	0			
353375	6/1/2016, 9:08 PM	2016	21	Property Damage Only Crash	County State Aid Highway - CSAH	E LAKE ST	Front to Rear	Motor Vehicle in Transport	Hit-And-Run Vehicle or Unknown Dri	Unknown	Unknown	Motor Vehicle in Transport	Unknown	Vehicle Stopped or Stalled in Roadway	LAKE ST AT	-93.2565	44.94838	0	0			
353925	6/10/2016, 9:45 PM	2016	21	Property Damage Only Crash	County State Aid Highway - CSAH	W LAKE ST	Sideways - Same Direction	Motor Vehicle in Transport	Motor Vehicle in Transport	No Clear Contributing Action	Moving Forward	Motor Vehicle in Transport	Unknown	Changing Lanes	LAKE ST AT	-93.2949	44.94838	0	0			
356019	6/12/2016, 10:19 AM	2016	10	Property Damage Only Crash	County State Aid Highway - CSAH	E LAKE ST	Angle	Motor Vehicle in Transport	Hit-And-Run Vehicle or Unknown Dri	No Clear Contributing Action	Making a U Turn	Motor Vehicle in Transport	No Clear Contributing Action	Moving Forward	LAKE ST AT	-93.2277	44.94837	0	0			
356220	6/13/2016, 2:40 AM	2016	2	Property Damage Only Crash	Local (or City) Street - MUN	BRYANT AVE S	Angle	Motor Vehicle in Transport	Motor Vehicle in Transport	Unknown	Turning Left	Motor Vehicle in Transport	No Improper Action	Moving Forward	LAKE ST AT	-93.2907	44.94837	1	0			
356249	6/13/2016, 8:10 AM	2016	8	Property Damage Only Crash	Municipal State Aid Street - MSAS	BLAISELL AVE S	Angle	Motor Vehicle in Transport	Motor Vehicle in Transport	Ran Red Light	Moving Forward	Motor Vehicle in Transport	No Clear Contributing Action	Moving Forward	Motor Vehicle in Transport	No Clear Contributing Action	Vehicle St	LAKE ST AT	-93.2797	44.94841	0	0
356769	6/15/2016, 11:20 AM	2016	15	Possible Injury Crash	County State Aid Highway - CSAH	W LAKE ST	Angle	Motor Vehicle in Transport	Motor Vehicle in Transport	Ran Red Light	Moving Forward	Motor Vehicle in Transport	No Clear Contributing Action	Moving Forward	LAKE ST AT	-93.2753	44.94835	0	0			
355586	6/2/2016, 6:14 PM	2016	18	Property Damage Only Crash	County State Aid Highway - CSAH	W LAKE ST	Front to Rear	Motor Vehicle in Transport	Motor Vehicle in Transport	No Clear Contributing Action	Moving Forward	Motor Vehicle in Transport	No Clear Contributing Action	Vehicle Stopped or Stalled in Roadway	Motor Vehicle in Transport	No Clear Contributing Action	Vehicle St	LAKE ST AT	-93.2897	44.94833	0	0
358087	6/20/2016, 5:54 PM	2016	17	Property Damage Only Crash	Municipal State Aid Street - MSAS	NICOLLET AVE S	Front to Rear	Motor Vehicle in Transport	Hit-And-Run Vehicle or Unknown Dri	Unknown	Moving Forward	Motor Vehicle in Transport	No Clear Contributing Action	Vehicle Stopped or Stalled in Roadway	LAKE ST AT	-93.2779	44.94832	0	0			
358364	6/21/2016, 5:10 PM	2016	17	Property Damage Only Crash	County State Aid Highway - CSAH	E LAKE ST	Front to Rear	Motor Vehicle in Transport	Motor Vehicle in Transport	Unknown	Moving Forward	Motor Vehicle in Transport	No Clear Contributing Action	Turning Right	LAKE ST AT	-93.2625	44.94846	0	0			
358284	6/21/2016, 5:12 PM	2016	17	Possible Injury Crash	County State Aid Highway - CSAH	E LAKE ST	Angle	Motor Vehicle in Transport	Motor Vehicle in Transport	No Clear Contributing Action	Moving Forward	Motor Vehicle in Transport	No Clear Contributing Action	Moving Forward	Motor Vehicle in Transport	No Clear Contributing Action	Moving Fo	LAKE ST AT	-93.2766	44.94833	0	0
359766	6/27/2016, 2:45 PM	2016	14	Property Damage Only Crash	County State Aid Highway - CSAH	EXCELSIOR BLVD	Sideways - Same Direction	Motor Vehicle in Transport	Motor Vehicle in Transport	No Clear Contributing Action	Moving Forward	Motor Vehicle in Transport	Failure to Yield Right-of-Way	Changing Lanes	LAKE ST AT	-93.3169	44.94885	0	0			
359785	6/27/2016, 5:20 PM	2016	17	Property Damage Only Crash	County State Aid Highway - CSAH	E LAKE ST	Front to Rear	Motor Vehicle in Transport	Motor Vehicle in Transport	No Clear Contributing Action	Moving Forward	Motor Vehicle in Transport	No Clear Contributing Action	Moving Forward	LAKE ST	-93.2376	44.94844	0	0			
360348	6/29/2016, 1:33 PM	2016	13	Property Damage Only Crash	County State Aid Highway - CSAH	EXCELSIOR BLVD	Front to Rear	Motor Vehicle in Transport	Motor Vehicle in Transport	Unknown	Changing Lanes	Motor Vehicle in Transport	No Clear Contributing Action	Vehicle Stopped or Stalled in Roadway	LAKE ST AT	-93.3173	44.94877	0	0			
360461	6/29/2016, 3:53 PM	2016	15	Property Damage Only Crash	County State Aid Highway - CSAH	E LAKE ST	Sideways - Opposing	Motor Vehicle in Transport	Motor Vehicle in Transport	Improper Turn/Merge	Turning Left	Motor Vehicle in Transport	No Clear Contributing Action	Moving Forward	LAKE ST AT	-93.2474	44.94842	0	0			
360399	6/29/2016, 6:56 PM	2016	19	Possible Injury Crash	County State Aid Highway - CSAH	E LAKE ST	Front to Rear	Motor Vehicle in Transport	Motor Vehicle in Transport	Unknown	Moving Forward	Motor Vehicle in Transport	No Clear Contributing Action	Moving Forward	Motor Vehicle in Transport	No Clear Contributing Action	Moving Fo	LAKE ST AT	-93.2768	44.9483	0	0
354149	6/5/2016, 3:05 AM	2016	3	Property Damage Only Crash	County State Aid Highway - CSAH	W LAKE ST	Front to Rear	Motor Vehicle in Transport	Motor Vehicle in Transport	Driver Distracted	Moving Forward	Motor Vehicle in Transport	No Clear Contributing Action	Vehicle Stopped or Stalled in Roadway	Motor Vehicle in Transport	No Clear Contributing Action	Moving Fo	LAKE ST AT	-93.2881	44.94835	0	0
354307	6/5/2016, 4:20 AM	2016	16	Property Damage Only Crash	County State Aid Highway - CSAH	W LAKE ST	Front to Rear	Motor Vehicle in Transport	Motor Vehicle in Transport	Unknown	Moving Forward	Motor Vehicle in Transport	Unknown	Vehicle Stopped or Stalled in Roadway	LAKE ST AT	-93.2906	44.94836	0	0			
354383	6/6/2016, 12:00 AM	2016	0	Property Damage Only Crash	Municipal State Aid Street - MSAS	MSAS 318	Sideways - Same Direction	Motor Vehicle in Transport	Motor Vehicle in Transport	No Clear Contributing Action	Moving Forward	Hit-And-Run Vehicle or Unknown Dri	Unknown	Moving Forward	LAKE ST AT	-93.236	44.94842	0	0			
354524	6/6/2016, 3:17 PM	2016	15	Possible Injury Crash	County State Aid Highway - CSAH																	

381920	9/26/2016, 10:22 AM	2016	10	Property Damage Only Crash	County State Aid Highway - CSAH	E LAKE ST	Angle	Motor Vehicle in Transport	Motor Vehicle in Transport	Ran Red Light	Unknown	Moving Forward	Motor Vehicle in Transport	No Clear Contributing Action	Turning Left	LAKE ST AT	-93.227	44.94835	0	0
381932	9/26/2016, 11:37 AM	2016	11	Possible Injury Crash	Local (or City) Street - MUN	E LAKE CALHOUN PKWY	Front to Rear	Motor Vehicle in Transport	Motor Vehicle in Transport	Unknown	Unknown	Moving Forward	Motor Vehicle in Transport	Unknown	Moving Forward	LAKE ST AT	-93.3055	44.94847	0	0
376308	9/3/2016, 4:59 AM	2016	4	Minor Injury Crash	County State Aid Highway - CSAH	E LAKE ST	Other	Motor Vehicle in Transport	Motor Vehicle in Transport	Unknown	Unknown	Unknown	Motor Vehicle in Transport	No Clear Contributing Action	Moving Forward	LAKE ST AT	-93.259	44.94834	0	0
376482	9/3/2016, 8:18 PM	2016	20	Property Damage Only Crash	County State Aid Highway - CSAH	W LAKE ST	Sideways - Same Direction	Motor Vehicle in Transport	Hit-And-Run Vehicle or Unknown Dri	Unknown	Unknown	Moving Forward	Motor Vehicle in Transport	No Clear Contributing Action	Moving Forward	LAKE ST AT	-93.2877	44.94829	0	0
376597	9/4/2016, 3:40 PM	2016	15	Property Damage Only Crash	Local (or City) Street - MUN	STEVENS AVE S	Angle	Motor Vehicle in Transport	Motor Vehicle in Transport	Unknown	Unknown	Moving Forward	Motor Vehicle in Transport	No Clear Contributing Action	Moving Forward	LAKE ST AT	-93.2754	44.94836	0	0
377128	9/6/2016, 10:15 PM	2016	22	Minor Injury Crash	Municipal State Aid Street - MSAS	BLOOMINGTON AVE S	Other	Motor Vehicle in Transport	Motor Vehicle in Transport	Unknown	Unknown	Turning Left	Motor Vehicle in Transport	No Clear Contributing Action	Moving Forward	LAKE ST AT	-93.2526	44.94822	1	0
377115	9/6/2016, 8:15 PM	2016	20	Property Damage Only Crash	County State Aid Highway - CSAH	W LAKE ST	Other	Motor Vehicle in Transport	Motor Vehicle in Transport	Unknown	Unknown	Turning Left	Motor Vehicle in Transport	No Clear Contributing Action	Moving Forward	LAKE ST AT	-93.2814	44.94839	1	0
377487	9/8/2016, 7:35 AM	2016	7	Property Damage Only Crash	Local (or City) Street - MUN	GRAND AVE S	Angle	Motor Vehicle in Transport	Motor Vehicle in Transport	Ran Red Light	Unknown	Moving Forward	Motor Vehicle in Transport	No Clear Contributing Action	Moving Forward	LAKE ST AT	-93.2843	44.9484	0	0
413108	1/10/2017, 8:20 AM	2017	8	Minor Injury Crash	County State Aid Highway - CSAH	PARK AVE S	Front to Rear	Motor Vehicle in Transport	Motor Vehicle in Transport	Unknown	Unknown	Turning Left	Motor Vehicle in Transport	No Clear Contributing Action	Turning Right	LAKE ST AT	-93.2652	44.94836	0	0
414054	1/11/2017, 6:40 PM	2017	18	Property Damage Only Crash	County State Aid Highway - CSAH	W LAKE ST	Front to Rear	Motor Vehicle in Transport	Motor Vehicle in Transport	Unknown	Unknown	Moving Forward	Motor Vehicle in Transport	No Clear Contributing Action	Moving Forward	LAKE ST AT	-93.2886	44.94848	0	0
414652	1/12/2017, 4:40 PM	2017	16	Possible Injury Crash	County State Aid Highway - CSAH	LYNDALE AVE S	Front to Rear	Motor Vehicle in Transport	Motor Vehicle in Transport	No Clear Contributing Action	Unknown	Moving Forward	Motor Vehicle in Transport	No Clear Contributing Action	Vehicle Stopped or Stalled in Roadway	LAKE ST AT	-93.2881	44.94851	0	0
414874	1/13/2017, 2:49 PM	2017	14	Property Damage Only Crash	County State Aid Highway - CSAH	E LAKE ST	Front to Rear	Motor Vehicle in Transport	Motor Vehicle in Transport	No Clear Contributing Action	Unknown	Moving Forward	Motor Vehicle in Transport	No Clear Contributing Action	Parked or Entering or Leaving a Parked Position	LAKE ST AT	-93.2414	44.94839	0	0
415200	1/14/2017, 5:00 PM	2017	17	Property Damage Only Crash	County State Aid Highway - CSAH	E LAKE ST	Front to Rear	Motor Vehicle in Transport	Hit-And-Run Vehicle or Unknown Dri	Unknown	Unknown	Turning Left	Motor Vehicle in Transport	No Clear Contributing Action	Turning Left	LAKE ST AT	-93.2615	44.94836	0	0
415396	1/15/2017, 1:40 PM	2017	13	Property Damage Only Crash	Municipal State Aid Street - MSAS	DURONT AVE S	Angle	Motor Vehicle in Transport	Motor Vehicle in Transport	No Clear Contributing Action	Unknown	Moving Forward	Motor Vehicle in Transport	No Clear Contributing Action	Moving Forward	LAKE ST AT	-93.2931	44.94845	0	0
415343	1/15/2017, 10:30 AM	2017	10	Possible Injury Crash	County State Aid Highway - CSAH	E LAKE ST	Front to Rear	Motor Vehicle in Transport	Motor Vehicle in Transport	Unknown	Unknown	Moving Forward	Motor Vehicle in Transport	No Clear Contributing Action	Moving Forward	LAKE ST AT	-93.2342	44.94836	0	0
416564	1/18/2017, 10:22 PM	2017	22	Property Damage Only Crash	Local (or City) Street - MUN	13TH AVE S	Unknown	Motor Vehicle in Transport	Motor Vehicle in Transport	Unknown	Unknown	Moving Forward	Hit-And-Run Vehicle or Unknown Dri	No Clear Contributing Action	Moving Forward	LAKE ST AT	-93.2564	44.94835	0	0
416568	1/18/2017, 7:10 PM	2017	19	Property Damage Only Crash	Municipal State Aid Street - MSAS	31ST AVE S	Sideways - Opposing	Motor Vehicle in Transport	Hit-And-Run Vehicle or Unknown Dri	Unknown	Unknown	Turning Left	Motor Vehicle in Transport	No Clear Contributing Action	Moving Forward	LAKE ST AT	-93.2272	44.94849	0	0
416329	1/18/2017, 7:50 AM	2017	7	Possible Injury Crash	County State Aid Highway - CSAH	CEDAR AVE S	Angle	Motor Vehicle in Transport	Hit-And-Run Vehicle or Unknown Dri	Unknown	Unknown	Moving Forward	Motor Vehicle in Transport	No Clear Contributing Action	Moving Forward	LAKE ST AT	-93.2473	44.94839	1	0
416756	1/19/2017, 1:10 PM	2017	13	Minor Injury Crash	County State Aid Highway - CSAH	PORTLAND AVE S	Front to Rear	Motor Vehicle in Transport	Motor Vehicle in Transport	Unknown	Unknown	Moving Forward	Motor Vehicle in Transport	No Clear Contributing Action	Moving Forward	LAKE ST AT	-93.2678	44.9485	0	0
416794	1/19/2017, 2:50 PM	2017	14	Property Damage Only Crash	Municipal State Aid Street - MSAS	4TH AVE S	Front to Rear	Motor Vehicle in Transport	Hit-And-Run Vehicle or Unknown Dri	Unknown	Unknown	Moving Forward	Motor Vehicle in Transport	No Clear Contributing Action	Turning Right	LAKE ST AT	-93.2702	44.94834	0	0
417406	1/21/2017, 10:00 PM	2017	22	Property Damage Only Crash	County State Aid Highway - CSAH	W LAKE ST	Front to Rear	Motor Vehicle in Transport	Motor Vehicle in Transport	Unknown	Unknown	Moving Forward	Motor Vehicle in Transport	No Clear Contributing Action	Vehicle Stopped or Stalled in Roadway	LAKE ST AT	-93.288	44.94839	0	0
417247	1/21/2017, 5:47 AM	2017	5	Property Damage Only Crash	County State Aid Highway - CSAH	PARK AVE S	Angle	Motor Vehicle in Transport	Motor Vehicle in Transport	Ran Red Light	Unknown	Moving Forward	Motor Vehicle in Transport	No Clear Contributing Action	Moving Forward	LAKE ST AT	-93.2653	44.94832	0	0
417573	1/22/2017, 10:15 PM	2017	22	Property Damage Only Crash	Local (or City) Street - MUN	STEVENS AVE S	Angle	Motor Vehicle in Transport	Motor Vehicle in Transport	No Clear Contributing Action	Unknown	Moving Forward	Motor Vehicle in Transport	Failure to Yield Right-of-Way	Turning Left	LAKE ST AT	-93.2754	44.94836	0	0
418095	1/25/2017, 9:11 PM	2017	11	Property Damage Only Crash	County State Aid Highway - CSAH	31ST AVE S	Angle	Motor Vehicle in Transport	Hit-And-Run Vehicle or Unknown Dri	Unknown	Unknown	Turning Left	Motor Vehicle in Transport	No Clear Contributing Action	Moving Forward	LAKE ST AT	-93.2754	44.94836	0	0
418683	1/26/2017, 9:35 PM	2017	21	Property Damage Only Crash	County State Aid Highway - CSAH	E LAKE ST	Angle	Motor Vehicle in Transport	Motor Vehicle in Transport	Unknown	Unknown	Slowing	Bicycle	No Clear Contributing Action	Moving Forward	LAKE ST AT	-93.2524	44.94838	0	1
418881	1/27/2017, 6:10 PM	2017	18	Property Damage Only Crash	Local (or City) Street - MUN	DEAN BLVD	Front to Rear	Motor Vehicle in Transport	Motor Vehicle in Transport	No Clear Contributing Action	Unknown	Moving Forward	Hit-And-Run Vehicle or Unknown Dri	No Clear Contributing Action	Turning Left	LAKE ST AT	-93.3166	44.94923	0	0
419078	1/28/2017, 7:13 PM	2017	19	Possible Injury Crash	Municipal State Aid Street - MSAS	31ST AVE S	Angle	Motor Vehicle in Transport	Motor Vehicle in Transport	No Clear Contributing Action	Unknown	Turning Left	Motor Vehicle in Transport	No Clear Contributing Action	Moving Forward	LAKE ST AT	-93.2271	44.94843	1	0
419140	1/29/2017, 12:16 PM	2017	12	Property Damage Only Crash	County State Aid Highway - CSAH	W LAKE ST	Angle	Motor Vehicle in Transport	Motor Vehicle in Transport	Unknown	Unknown	Moving Forward	Motor Vehicle in Transport	No Clear Contributing Action	Moving Forward	LAKE ST AT	-93.2935	44.94831	0	0
410899	1/3/2017, 10:05 AM	2017	10	Possible Injury Crash	County State Aid Highway - CSAH	W LAKE ST	Sideways - Same Direction	Motor Vehicle in Transport	Motor Vehicle in Transport	Unknown	Unknown	Moving Forward	Motor Vehicle in Transport	No Clear Contributing Action	Moving Forward	LAKE ST AT	-93.3023	44.94837	0	0
410937	1/3/2017, 12:37 PM	2017	12	Property Damage Only Crash	Local (or City) Street - MUN	BRYANT AVE S	Sideways - Same Direction	Motor Vehicle in Transport	Motor Vehicle in Transport	Other Contributing Action	Unknown	Vehicle Stopped or Stalled in Roadway	Motor Vehicle in Transport	No Clear Contributing Action	Moving Forward	LAKE ST AT	-93.2907	44.9484	0	0
410822	1/3/2017, 9:40 AM	2017	9	Serious Injury Crash	County State Aid Highway - CSAH	E LAKE ST	Angle	Motor Vehicle in Transport	Motor Vehicle in Transport	Unknown	Unknown	Turning Left	Motor Vehicle in Transport	No Clear Contributing Action	Moving Forward	LAKE ST AT	-93.2318	44.94836	1	0
411610	1/3/2017, 9:20 AM	2017	9	Property Damage Only Crash	County State Aid Highway - CSAH	E LAKE ST	Angle	Motor Vehicle in Transport	Motor Vehicle in Transport	Unknown	Unknown	Turning Left	Motor Vehicle in Transport	No Clear Contributing Action	Moving Forward	LAKE ST AT	-93.2704	44.94825	0	0
412099	1/6/2017, 9:15 PM	2017	21	Serious Injury Crash	County State Aid Highway - CSAH	E LAKE ST	Front to Front	Motor Vehicle in Transport	Hit-And-Run Vehicle or Unknown Dri	Operated Motor Vehicle in Careless, Neg	Unknown	Moving Forward	Motor Vehicle in Transport	No Clear Contributing Action	Vehicle Stopped or Stalled in Roadway	LAKE ST AT	-93.2676	44.94834	0	0
412296	1/7/2017, 5:31 PM	2017	17	Property Damage Only Crash	County State Aid Highway - CSAH	E LAKE ST	Front to Rear	Motor Vehicle in Transport	Motor Vehicle in Transport	Unknown	Unknown	Moving Forward	Motor Vehicle in Transport	No Clear Contributing Action	Vehicle Stopped or Stalled in Roadway	LAKE ST AT	-93.227	44.94838	0	0
412481	1/8/2017, 5:40 PM	2017	17	Property Damage Only Crash	Municipal State Aid Street - MSAS	EMERSON AVE S	Front to Rear	Motor Vehicle in Transport	Motor Vehicle in Transport	Unknown	Unknown	Moving Forward	Hit-And-Run Vehicle or Unknown Dri	No Clear Contributing Action	Moving Forward	LAKE ST AT	-93.2945	44.94841	0	0
508242	10/12/2017, 4:40 PM	2017	16	Property Damage Only Crash	Local (or City) Street - MUN	3RD AVE S	Front to Rear	Motor Vehicle in Transport	Motor Vehicle in Transport	No Clear Contributing Action	Unknown	Moving Forward	Motor Vehicle in Transport	No Clear Contributing Action	Moving Forward	LAKE ST AT	-93.2728	44.94883	0	0
508599	10/14/2017, 12:07 AM	2017	0	Possible Injury Crash	County State Aid Highway - CSAH	E LAKE ST	Front to Rear	Motor Vehicle in Transport	Motor Vehicle in Transport	Operated Motor Vehicle in Careless, Neg	Unknown	Moving Forward	Motor Vehicle in Transport	No Clear Contributing Action	Vehicle Stopped or Stalled in Roadway	LAKE ST AT	-93.2619	44.94837	0	0
508851	10/14/2017, 6:46 PM	2017	18	Property Damage Only Crash	County State Aid Highway - CSAH	E LAKE ST	Front to Rear	Motor Vehicle in Transport	Motor Vehicle in Transport	Unknown	Unknown	Slowing	Motor Vehicle in Transport	No Clear Contributing Action	Slowing	LAKE ST AT	-93.258	44.9484	0	0
509218	10/16/2017, 7:36 PM	2017	19	Minor Injury Crash	Municipal State Aid Street - MSAS	4TH AVE S	Front to Rear	Motor Vehicle in Transport	Motor Vehicle in Transport	Unknown	Unknown	Turning Left	Bicycle	No Clear Contributing Action	Moving Forward	LAKE ST AT	-93.2703	44.94829	0	1
509492	10/17/2017, 7:00 PM	2017	19	Property Damage Only Crash	Local (or City) Street - MUN	STEVENS AVE S	Front to Rear	Motor Vehicle in Transport	Motor Vehicle in Transport	No Clear Contributing Action	Unknown	Moving Forward	Motor Vehicle in Transport	No Clear Contributing Action	Slowing	LAKE ST AT	-93.2754	44.94837	0	0
509355	10/17/2017, 9:00 AM	2017	9	Property Damage Only Crash	County State Aid Highway - CSAH	E LAKE ST	Sideways - Same Direction	Motor Vehicle in Transport	Motor Vehicle in Transport	Operated Motor Vehicle in Reckless or A	Unknown	Moving Forward	Motor Vehicle in Transport	No Clear Contributing Action	Moving Forward	LAKE ST AT	-93.2385	44.94844	0	0
510795	10/18/2017, 11:00 AM	2017	11	Property Damage Only Crash	County State Aid Highway - CSAH	E LAKE ST	Front to Rear	Motor Vehicle in Transport	Motor Vehicle in Transport	No Clear Contributing Action	Unknown	Moving Forward	Motor Vehicle in Transport	No Clear Contributing Action	Vehicle Stopped or Stalled in Roadway	LAKE ST AT	-93.2389	44.94828	0	0
509754	10/27/2017, 9:11 PM	2017	18	Property Damage Only Crash	Municipal State Aid Street - MSAS	31ST AVE S	Sideways - Opposing	Motor Vehicle in Transport	Motor Vehicle in Transport	Unknown	Unknown	Moving Forward	Hit-And-Run Vehicle or Unknown Dri	No Clear Contributing Action	Moving Forward	LAKE ST AT	-93.2754	44.94831	0	0
505518	10/2/2017, 7:45 AM	2017	7	Property Damage Only Crash	Municipal State Aid Street - MSAS	21ST AVE S	Rear to Side	Motor Vehicle in Transport	Motor Vehicle in Transport	No Clear Contributing Action	Unknown	Turning Left	Hit-And-Run Vehicle or Unknown Dri	No Clear Contributing Action	Moving Forward	LAKE ST AT	-93.2422	44.94856	0	0
512982	10/20/2017, 10:55 PM	2017	22	Minor Injury Crash	County State Aid Highway - CSAH	E LAKE ST	Angle	Motor Vehicle in Transport	Motor Vehicle in Transport	Unknown	Unknown	Turning Left	Motor Vehicle in Transport	No Clear Contributing Action	Moving Forward	LAKE ST AT	-93.2343	44.94836	0	0
510113	10/20/2017, 6:30 AM	2017	6	Minor Injury Crash	County State Aid Highway - CSAH	W LAKE ST	Angle	Motor Vehicle in Transport	Motor Vehicle in Transport	Unknown	Unknown	Moving Forward	Motor Vehicle in Transport	No Clear Contributing Action	Moving Forward	LAKE ST AT	-93.2883	44.94837	0	0
510424	10/21/2017, 11:30 AM	2017	11	Property Damage Only Crash	County State Aid Highway - CSAH	E LAKE ST	Sideways - Same Direction	Motor Vehicle in Transport	Hit-And-Run Vehicle or Unknown Dri	Unknown	Unknown	Entering Traffic Lane	Motor Vehicle in Transport	No Clear Contributing Action	Moving Forward	LAKE ST AT	-93.2412	44.94837	0	0
510438	10/21/2017, 3:15 PM	2017	15	Possible Injury Crash	Local (or City) Street - MUN	ELLIOT AVE S	Front to Front	Motor Vehicle in Transport	Motor Vehicle in Transport	Unknown	Unknown	Turning Left	Motor Vehicle in Transport	No Clear Contributing Action	Moving Forward	LAKE ST AT	-93.2614	44.94838	0	0
510590	10/22/2017, 10:30 AM	2017	10	Property Damage Only Crash	County State Aid Highway - CSAH	W LAKE ST	Angle	Motor Vehicle in Transport	Hit-And-Run Vehicle or Unknown Dri	Failure to Yield Right-of-Way	Unknown	Entering Traffic Lane	Motor Vehicle in Transport	No Clear Contributing Action	Moving Forward	LAKE ST AT	-93.282	44.94832	0	0
510945	10/23/2017, 3:30 PM	2017	15	Property Damage Only Crash	Municipal State Aid Street - MSAS	36TH AVE S	Front to Front	Motor Vehicle in Transport	Motor Vehicle in Transport	Wrong Turn/Merge	Unknown	Turning Right	Motor Vehicle in Transport	No Clear Contributing Action	Moving Forward	LAKE ST AT	-93.2204	44.9484	0	0
510884	10/23/2017, 4:16 PM	2017	16	Possible Injury Crash	Local (or City) Street - MUN	STEVENS AVE S	Front to Front	Motor Vehicle in Transport	Motor Vehicle in Transport	Improper Turn or Wrong Way	Unknown	Moving Forward	Motor Vehicle in Transport	No Clear Contributing Action	Moving Forward	LAKE ST AT	-93.2754	44.94859	0	0
511438	10/25/2017, 4:40 PM	2017	16	Possible Injury Crash	County State Aid Highway - CSAH	E LAKE ST	Front to Front	Motor Vehicle in Transport	Motor Vehicle in Transport	No Clear Contributing Action	Unknown	Turning Left	Motor Vehicle in Transport	No Clear Contributing Action	Moving Forward	LAKE ST AT	-93.2361	44.94849	1	0
511294	10/25/2017, 8:00 AM	2017	8	Property Damage Only Crash	County State Aid Highway - CSAH	E LAKE ST	Front to Front	Motor Vehicle in Transport	Motor Vehicle in Transport	Improper Turn/Merge	Unknown	Moving Forward	Motor Vehicle in Transport	No Clear Contributing Action	Moving Forward	LAKE ST AT	-93.2423	44.9484	0	0
511303	10/25/2017, 8:00 AM	2017	8	Property Damage Only Crash	County State Aid Highway - CSAH	E LAKE ST	Front to Front	Motor Vehicle in Transport	Motor Vehicle in Transport	Improper Turn/Merge	Unknown	Moving Forward	Motor Vehicle in Transport	No Clear Contributing Action	Moving Forward	LAKE ST AT	-93.2422	44.94845	0	0
511779	10/26/2017, 8:24 PM	2017	20	Minor Injury Crash	County State Aid Highway - CSAH	E LAKE ST	Angle	Motor Vehicle in Transport	Motor Vehicle in Transport	No Clear Contributing Action	Unknown	Moving Forward								

490784	7/31/2017, 3:40 PM	2017	15	Property Damage Only Crash	County State Aid Highway - CSAH	E LAKE ST	Front to Rear	Motor Vehicle in Transport	Hit-And-Run Vehicle or Unknown Dri	Motor Vehicle in Transport	No Clear Contributing Action	Unknown	Motor Vehicle in Transport	No Clear Contributing Action	Vehicle Stopped or Stalled in Roadway	LAKE ST A	-93.2205	44.94833	0	0			
474413	7/4/2017, 11:30 AM	2017	11	Property Damage Only Crash	County State Aid Highway - CSAH	E LAKE ST	Angle	Motor Vehicle in Transport	Motor Vehicle in Transport	Motor Vehicle in Transport	No Clear Contributing Action	Unknown	Hit-And-Run Vehicle or Unknown Dri	Motor Vehicle in Transport	Moving Forward	LAKE ST A	-93.2753	44.94835	0	0			
475024	7/6/2017, 7:55 PM	2017	19	Possible Injury Crash	County State Aid Highway - CSAH	E LAKE ST	Front to Front	Motor Vehicle in Transport	Motor Vehicle in Transport	Motor Vehicle in Transport	Failure to Yield Right-of-Way	Turning Left	Motor Vehicle in Transport	No Clear Contributing Action	Moving Forward	LAKE ST A	-93.2754	44.94836	0	0			
475172	7/7/2017, 10:15 AM	2017	10	Property Damage Only Crash	County State Aid Highway - CSAH	E LAKE ST	Angle	Fence, Not Barrier	Motor Vehicle in Transport	Motor Vehicle in Transport	Operated Motor Vehicle in Reckless or A	Moving Forward	Motor Vehicle in Transport	No Clear Contributing Action	Moving Forward	LAKE ST A	-93.2675	44.94834	0	0			
475187	7/7/2017, 10:30 AM	2017	10	Property Damage Only Crash	County State Aid Highway - CSAH	W LAKE ST	Front to Rear	Motor Vehicle in Transport	Motor Vehicle in Transport	Motor Vehicle in Transport	Entering Traffic Lane	Turning Left	Motor Vehicle in Transport	No Clear Contributing Action	Moving Forward	LAKE ST A	-93.2891	44.94836	0	0			
493105	8/10/2017, 3:20 PM	2017	15	Property Damage Only Crash	County State Aid Highway - CSAH	E LAKE ST	Front to Rear	Motor Vehicle in Transport	Hit-And-Run Vehicle or Unknown Dri	Motor Vehicle in Transport	Unknown	Moving Forward	Motor Vehicle in Transport	No Clear Contributing Action	Vehicle Stopped or Stalled in Roadway	LAKE ST A	-93.2773	44.94836	0	0			
493215	8/10/2017, 9:18 PM	2017	21	Property Damage Only Crash	County State Aid Highway - CSAH	E LAKE ST	Unknown	Motor Vehicle in Transport	Motor Vehicle in Transport	Motor Vehicle in Transport	No Clear Contributing Action	Turning Left	Hit-And-Run Vehicle or Unknown Dri	Motor Vehicle in Transport	Vehicle Stopped or Stalled in Roadway	LAKE ST A	-93.2526	44.94846	0	0			
494812	8/13/2017, 1:30 AM	2017	1	Property Damage Only Crash	County State Aid Highway - CSAH	W LAKE ST	Front to Rear	Motor Vehicle in Transport	Hit-And-Run Vehicle or Unknown Dri	Motor Vehicle in Transport	Operated Motor Vehicle in Careless, Neg	Moving Forward	Motor Vehicle in Transport	No Clear Contributing Action	Moving Forward	LAKE ST A	-93.2947	44.94838	0	0			
494480	8/13/2017, 1:30 AM	2017	1	Minor Injury Crash	County State Aid Highway - CSAH	W LAKE ST	Front to Rear	Motor Vehicle in Transport	Hit-And-Run Vehicle or Unknown Dri	Motor Vehicle in Transport	Operated Motor Vehicle in Careless, Neg	Moving Forward	Motor Vehicle in Transport	No Clear Contributing Action	Moving Forward	LAKE ST A	-93.2945	44.94837	0	0			
493738	8/13/2017, 3:15 PM	2017	15	Property Damage Only Crash	County State Aid Highway - CSAH	E LAKE ST	Front to Rear	Motor Vehicle in Transport	Motor Vehicle in Transport	Motor Vehicle in Transport	Failure to Yield Right-of-Way	Turning Right	Bicycle	Unknown	0	0	1	0					
494005	8/14/2017, 2:45 PM	2017	14	Property Damage Only Crash	Municipal State Aid Street - MSAS	CHICAGO AVE S	Front to Rear	Motor Vehicle in Transport	Hit-And-Run Vehicle or Unknown Dri	Motor Vehicle in Transport	Motor Vehicle in Transport	Moving Forward	Motor Vehicle in Transport	No Clear Contributing Action	Vehicle Stopped or Stalled in Roadway	LAKE ST A	-93.2627	44.94827	0	0			
494224	8/15/2017, 6:45 PM	2017	18	Property Damage Only Crash	County State Aid Highway - CSAH	E LAKE ST	Sidewipe - Same Direction	Motor Vehicle in Transport	Hit-And-Run Vehicle or Unknown Dri	Motor Vehicle in Transport	Motor Vehicle in Transport	Moving Forward	Motor Vehicle in Transport	Unknown	Entering Traffic Lane	Motor Vehicle in Transport	No Clear Contributing Action	Vehicle Stopped or Stalled in Roadway	LAKE ST A	-93.2779	44.94834	0	0
494784	8/17/2017, 5:05 PM	2017	17	Property Damage Only Crash	County State Aid Highway - CSAH	17TH AVE S	Angle	Motor Vehicle in Transport	Hit-And-Run Vehicle or Unknown Dri	Motor Vehicle in Transport	No Clear Contributing Action	Moving Forward	Hit-And-Run Vehicle or Unknown Dri	Motor Vehicle in Transport	Moving Forward	LAKE ST A	-93.2498	44.94847	0	0			
491311	8/22/2017, 9:05 PM	2017	20	Property Damage Only Crash	County State Aid Highway - CSAH	LYNDALE AVE S	Sidewipe - Same Direction	Motor Vehicle in Transport	Hit-And-Run Vehicle or Unknown Dri	Motor Vehicle in Transport	Improper Turn/Merge	Other	Motor Vehicle in Transport	No Clear Contributing Action	Moving Forward	Motor Vehicle in Transport	No Clear Contributing Action	Vehicle Stopped or Stalled in Roadway	LAKE ST A	-93.2881	44.94834	0	0
491157	8/22/2017, 9:00 AM	2017	9	Property Damage Only Crash	Municipal State Aid Street - MSAS	CHICAGO AVE S	Sidewipe - Same Direction	Motor Vehicle in Transport	Motor Vehicle in Transport	Motor Vehicle in Transport	Motor Vehicle in Transport	Motor Vehicle in Transport	Motor Vehicle in Transport	No Clear Contributing Action	Vehicle Stopped or Stalled in Roadway	LAKE ST A	-93.2634	44.94835	0	0			
495759	8/22/2017, 11:05 AM	2017	11	Property Damage Only Crash	County State Aid Highway - CSAH	W LAKE ST	Front to Rear	Motor Vehicle in Transport	Motor Vehicle in Transport	Motor Vehicle in Transport	Driver Distracted	Moving Forward	Motor Vehicle in Transport	No Clear Contributing Action	Vehicle Stopped or Stalled in Roadway	LAKE ST A	-93.2781	44.94831	0	0			
496170	8/23/2017, 5:57 PM	2017	17	Possible Injury Crash	County State Aid Highway - CSAH	E LAKE ST	Sidewipe - Opposing	Motor Vehicle in Transport	Motor Vehicle in Transport	Motor Vehicle in Transport	Driver Distracted	Turning Left	Motor Vehicle in Transport	Unknown	Moving Forward	LAKE ST A	-93.2756	44.94847	0	0			
496225	8/23/2017, 6:45 PM	2017	18	Property Damage Only Crash	Local (or City) Street - MUN	DEAN BLVD	Front to Rear	Motor Vehicle in Transport	Motor Vehicle in Transport	Motor Vehicle in Transport	Driver Speeding	Moving Forward	Motor Vehicle in Transport	No Clear Contributing Action	Moving Forward	EXCELSIOR	-93.3165	44.94913	0	0			
497008	8/27/2017, 12:00 AM	2017	0	Possible Injury Crash	Municipal State Aid Street - MSAS	2ND AVE S	Sidewipe - Same Direction	Motor Vehicle in Transport	Motor Vehicle in Transport	Motor Vehicle in Transport	No Clear Contributing Action	Turning Left	Motor Vehicle in Transport	No Clear Contributing Action	Moving Forward	LAKE ST A	-93.2741	44.94847	0	0			
497300	8/28/2017, 2:15 PM	2017	14	Property Damage Only Crash	County State Aid Highway - CSAH	E LAKE ST	Sidewipe - Same Direction	Motor Vehicle in Transport	Motor Vehicle in Transport	Motor Vehicle in Transport	Operated Motor Vehicle in Careless, Neg	Moving Forward	Motor Vehicle in Transport	Unknown	Moving Forward	LAKE ST A	-93.2403	44.94828	0	0			
497328	8/28/2017, 5:15 PM	2017	17	Property Damage Only Crash	County State Aid Highway - CSAH	E LAKE ST	Sidewipe - Same Direction	Motor Vehicle in Transport	Motor Vehicle in Transport	Motor Vehicle in Transport	No Clear Contributing Action	Vehicle Stopped or Stalled in Roadway	Motor Vehicle in Transport	Improper Passing	Overtaking/Passing	LAKE ST A	-93.2328	44.94839	0	0			
497525	8/29/2017, 3:30 PM	2017	13	Property Damage Only Crash	County State Aid Highway - CSAH	W LAKE ST	Sidewipe - Same Direction	Motor Vehicle in Transport	Motor Vehicle in Transport	Motor Vehicle in Transport	Other Contributing Action	Turning Left	Motor Vehicle in Transport	No Clear Contributing Action	Turning Left	LAKE ST A	-93.3055	44.94851	0	0			
497582	8/29/2017, 4:00 PM	2017	16	Property Damage Only Crash	Municipal State Aid Street - MSAS	BLAISDELL AVE S	Angle	Motor Vehicle in Transport	Motor Vehicle in Transport	Motor Vehicle in Transport	Disregard Other Traffic Signs	Moving Forward	Motor Vehicle in Transport	No Clear Contributing Action	Moving Forward	LAKE ST A	-93.2796	44.94849	0	0			
497457	8/29/2017, 4:45 AM	2017	11	Property Damage Only Crash	Local (or City) Street - MUN	10TH AVE S	Sidewipe - Same Direction	Motor Vehicle in Transport	Hit-And-Run Vehicle or Unknown Dri	Motor Vehicle in Transport	Wrong Side or Wrong Way	Moving Forward	Motor Vehicle in Transport	No Clear Contributing Action	Turning Left	LAKE ST A	-93.2779	44.94833	1	0			
491374	8/3/2017, 8:15 AM	2017	8	Property Damage Only Crash	Local (or City) Street - MUN	10TH AVE S	Front to Front	Motor Vehicle in Transport	Hit-And-Run Vehicle or Unknown Dri	Motor Vehicle in Transport	Motor Vehicle in Transport	Moving Forward	Motor Vehicle in Transport	Unknown	Moving Forward	LAKE ST A	-93.2601	44.94984	1	0			
497840	8/30/2017, 6:52 PM	2017	18	Possible Injury Crash	County State Aid Highway - CSAH	W LAKE ST	Angle	Motor Vehicle in Transport	Motor Vehicle in Transport	Motor Vehicle in Transport	No Clear Contributing Action	Moving Forward	Motor Vehicle in Transport	Failure to Yield Right-of-Way	Turning Left	LAKE ST A	-93.2819	44.94835	0	0			
491886	8/5/2017, 1:05 PM	2017	13	Property Damage Only Crash	County State Aid Highway - CSAH	E LAKE ST	Front to Rear	Motor Vehicle in Transport	Motor Vehicle in Transport	Motor Vehicle in Transport	No Clear Contributing Action	Vehicle Stopped or Stalled in Roadway	Motor Vehicle in Transport	No Clear Contributing Action	Moving Forward	LAKE ST A	-93.2768	44.94848	0	0			
491804	8/5/2017, 12:00 AM	2017	0	Possible Injury Crash	County State Aid Highway - CSAH	W LAKE ST	Sidewipe - Same Direction	Motor Vehicle in Transport	Motor Vehicle in Transport	Motor Vehicle in Transport	Failure to Yield Right-of-Way	Making a U Turn	Motor Vehicle in Transport	No Clear Contributing Action	Moving Forward	LAKE ST A	-93.2877	44.94831	0	0			
491982	8/6/2017, 1:55 AM	2017	1	Property Damage Only Crash	County State Aid Highway - CSAH	W LAKE ST	Sidewipe - Same Direction	Motor Vehicle in Transport	Hit-And-Run Vehicle or Unknown Dri	Motor Vehicle in Transport	Unknown	Changing Lanes	Motor Vehicle in Transport	No Clear Contributing Action	Moving Forward	LAKE ST A	-93.2975	44.94841	0	0			
492381	8/7/2017, 3:05 PM	2017	15	Property Damage Only Crash	County State Aid Highway - CSAH	E LAKE ST	Angle	Motor Vehicle in Transport	Motor Vehicle in Transport	Motor Vehicle in Transport	No Clear Contributing Action	Moving Forward	Motor Vehicle in Transport	No Clear Contributing Action	Moving Forward	LAKE ST A	-93.2742	44.94834	0	0			
492174	8/7/2017, 3:06 AM	2017	3	Property Damage Only Crash	County State Aid Highway - CSAH	W LAKE ST	Sidewipe - Opposing	Motor Vehicle in Transport	Motor Vehicle in Transport	Motor Vehicle in Transport	Operated Motor Vehicle in Careless, Neg	Moving Forward	Motor Vehicle in Transport	No Clear Contributing Action	Moving Forward	LAKE ST A	-93.2913	44.94836	0	0			
492945	8/9/2017, 8:50 PM	2017	20	Property Damage Only Crash	County State Aid Highway - CSAH	W LAKE ST	Sidewipe - Same Direction	Motor Vehicle in Transport	Hit-And-Run Vehicle or Unknown Dri	Motor Vehicle in Transport	Motor Vehicle in Transport	Turning Left	Motor Vehicle in Transport	No Clear Contributing Action	Moving Forward	LAKE ST A	-93.2798	44.94834	0	0			
500383	9/10/2017, 11:35 AM	2017	11	Minor Injury Crash	Municipal State Aid Street - MSAS	NICOLLET AVE S	Other	Motor Vehicle in Transport	Hit-And-Run Vehicle or Unknown Dri	Motor Vehicle in Transport	Unknown	Turning Right	Motor Vehicle in Transport	No Clear Contributing Action	Vehicle Stopped or Stalled in Roadway	LAKE ST A	-93.2779	44.94833	1	0			
500236	9/10/2017, 3:20 PM	2017	15	Property Damage Only Crash	County State Aid Highway - CSAH	E LAKE ST	Front to Rear	Motor Vehicle in Transport	Motor Vehicle in Transport	Motor Vehicle in Transport	Unknown	Swerved or Attempt to Avoid	Motor Vehicle in Transport	No Clear Contributing Action	Vehicle Stopped or Stalled in Roadway	LAKE ST A	-93.2756	44.94839	0	0			
500370	9/11/2017, 7:30 AM	2017	7	Property Damage Only Crash	Municipal State Aid Street - MSAS	BLOOMINGTON AVE S	Front to Rear	Motor Vehicle in Transport	Hit-And-Run Vehicle or Unknown Dri	Motor Vehicle in Transport	Motor Vehicle in Transport	Moving Forward	Motor Vehicle in Transport	No Clear Contributing Action	Vehicle Stopped or Stalled in Roadway	LAKE ST A	-93.2525	44.94821	0	0			
500457	9/11/2017, 9:56 AM	2017	9	Property Damage Only Crash	Municipal State Aid Street - MSAS	27TH AVE S	Other Post, Pole or Support	Motor Vehicle in Transport	Motor Vehicle in Transport	Motor Vehicle in Transport	No Clear Contributing Action	Moving Forward	Motor Vehicle in Transport	Unknown	Moving Forward	LAKE ST A	-93.2331	44.94983	0	0			
502034	9/12/2017, 1:15 PM	2017	13	Possible Injury Crash	County State Aid Highway - CSAH	E LAKE ST	Front to Rear	Motor Vehicle in Transport	Motor Vehicle in Transport	Motor Vehicle in Transport	No Clear Contributing Action	Moving Forward	Motor Vehicle in Transport	No Clear Contributing Action	Vehicle Stopped or Stalled in Roadway	LAKE ST A	-93.2616	44.94839	0	0			
501004	9/13/2017, 6:18 PM	2017	18	Serious Injury Crash	Municipal State Aid Street - MSAS	2ND AVE S	Other	Motor Vehicle in Transport	Motor Vehicle in Transport	Motor Vehicle in Transport	Operated Motor Vehicle in Careless, Neg	Moving Forward	Motor Vehicle in Transport	No Clear Contributing Action	Moving Forward	LAKE ST A	-93.2741	44.94884	0	0			
501296	9/14/2017, 6:00 PM	2017	18	Property Damage Only Crash	Local (or City) Street - MUN	22ND AVE S	Other	Motor Vehicle in Transport	Motor Vehicle in Transport	Motor Vehicle in Transport	Unknown	Turning Left	Motor Vehicle in Transport	Unknown	Moving Forward	LAKE ST A	-93.2404	44.94824	0	0			
501601	9/16/2017, 12:43 AM	2017	0	Property Damage Only Crash	County State Aid Highway - CSAH	E LAKE ST	Sidewipe - Same Direction	Motor Vehicle in Transport	Hit-And-Run Vehicle or Unknown Dri	Motor Vehicle in Transport	Motor Vehicle in Transport	Moving Forward	Motor Vehicle in Transport	No Clear Contributing Action	Moving Forward	LAKE ST A	-93.2498	44.9484	0	0			
502044	9/18/2017, 8:00 AM	2017	8	Property Damage Only Crash	County State Aid Highway - CSAH	E LAKE ST	Other	Motor Vehicle in Transport	Hit-And-Run Vehicle or Unknown Dri	Motor Vehicle in Transport	Motor Vehicle in Transport	Turning Right	Motor Vehicle in Transport	No Clear Contributing Action	Moving Forward	LAKE ST A	-93.2525	44.94839	0	0			
502954	9/21/2017, 5:40 PM	2017	17	Possible Injury Crash	County State Aid Highway - CSAH	26TH AVE S	Sidewipe - Opposing	Motor Vehicle in Transport	Hit-And-Run Vehicle or Unknown Dri	Motor Vehicle in Transport	Unknown	Turning Right	Motor Vehicle in Transport	No Clear Contributing Action	Moving Forward	LAKE ST A	-93.2343	44.94845	0	0			
503029	9/22/2017, 9:36 PM	2017	21	Property Damage Only Crash	County State Aid Highway - CSAH	E LAKE ST	Other	Motor Vehicle in Transport	Motor Vehicle in Transport	Motor Vehicle in Transport	Unknown	Turning Left	Motor Vehicle in Transport	Unknown	Moving Forward	LAKE ST A	-93.2779	44.94833	0	0			
503289	9/22/2017, 10:09 PM	2017	22	Minor Injury Crash	County State Aid Highway - CSAH	E LAKE ST	Other	Fixed Object	Other Contributing Action	Motor Vehicle in Transport	Unknown	Turning Left	Motor Vehicle in Transport	Unknown	Moving Forward	LAKE ST A	-93.233	44.94836	0	0			
503317	9/23/2017, 12:33 AM	2017	0	Property Damage Only Crash	County State Aid Highway - CSAH	W LAKE ST	Front to Rear	Motor Vehicle in Transport	Motor Vehicle in Transport	Motor Vehicle in Transport	Other	Moving Forward	Motor Vehicle in Transport	Unknown	Vehicle Stopped or Stalled in Roadway	LAKE ST A	-93.3056	44.94852	0	0			
503749	9/23/2017, 5:18 AM	2017	5	Property Damage Only Crash	County State Aid Highway - CSAH	W LAKE ST	Curb	Motor Vehicle in Transport	Motor Vehicle in Transport	Motor Vehicle in Transport	Driver Speeding	Changing Lanes	Motor Vehicle in Transport	Unknown	Moving Forward	LAKE ST A	-93.2935	44.94835	0	0			
503527	9/24/2017, 12:30 AM	2017	0	Property Damage Only Crash	County State Aid Highway - CSAH	W LAKE ST	Sidewipe - Same Direction	Motor Vehicle in Transport	Hit-And-Run Vehicle or Unknown Dri	Motor Vehicle in Transport	Motor Vehicle in Transport	Moving Forward	Motor Vehicle in Transport	Other Contributing Action	Vehicle Stopped or Stalled in Roadway	LAKE ST A	-93.3048	44.94844	0	0			
504306	9/27/2017, 10:20 AM	2017	10	Possible Injury Crash	County State Aid Highway - CSAH	E LAKE ST	Angle	Motor Vehicle in Transport	Motor Vehicle in Transport	Motor Vehicle in Transport	No Clear Contributing Action	Turning Left	Motor Vehicle in Transport	No Clear Contributing Action	Moving Forward	LAKE ST A	-93.2654	44.94834	0	0			
504653	9/28/2017, 4:00 PM	2017	16	Property Damage Only Crash	Local (or City) Street - MUN	17TH AVE S	Sidewipe - Same Direction	Motor Vehicle in Transport	Motor Vehicle in Transport	Motor Vehicle in Transport	Failed to Keep in Proper Lane	Slowing	Motor Vehicle in Transport	No Clear Contributing Action	Vehicle Stopped or Stalled in Roadway	LAKE ST A	-93.2498	44.94842	0	0			
504671	9/28/2017, 5:05 PM	2017	17	Property Damage Only Crash	County State Aid Highway - CSAH	E LAKE ST	Angle	Motor Vehicle in Transport	Hit-And-Run Vehicle or Unknown Dri	Motor Vehicle in Transport	Motor Vehicle in Transport	Moving Forward	Motor Vehicle in Transport	No Clear Contributing Action	Moving Forward	LAKE ST A	-93.2317	44.94836	0	0			
504716	9/28/2017, 8:00 PM	2017	20	Possible Injury Crash	County State Aid Highway - CSAH	E LAKE ST	Other	Motor Vehicle in Transport	Motor Vehicle in Transport	Motor Vehicle in Transport	No Clear Contributing Action	Moving Forward	Pedestrian	Dart/Dash	Moving Forward	LAKE ST A	-93.2524	44.94884	1	0			
504909	9/29/2017, 7:50 PM	2017	15	Property Damage Only Crash	County State Aid Highway - CSAH	W LAKE ST	Other	Motor Vehicle in Transport	Motor Vehicle in Transport	Motor Vehicle in Transport	No Clear Contributing Action	Motor Vehicle in Transport	Motor Vehicle in Transport	No Clear Contributing Action	Moving Forward	LAKE ST A	-93.2798	44.94841	0	0			
505121	9/30/2017, 1:23 PM	2017	13	Possible Injury Crash	County State Aid Highway - CSAH	W LAKE ST	Front to Rear	Motor Vehicle in Transport	Motor Vehicle in Transport	Motor Vehicle in Transport	No Clear Contributing Action	Moving Forward	Motor Vehicle in Transport	No Clear Contributing Action	Moving Forward	LAKE ST A	-93.2941	44.94884	0				

600872	5/30/2018, 9:35 PM	2018	21	Property Damage Only Crash	Municipal State Aid Street - MSAS	HENNEPIN AVE S	Sideswipe - Same Direction	Motor Vehicle in Transport	Motor Vehicle in Transport	No Clear Contributing Action	Turning Left	Hit-And-Run Vehicle or Unknown Dri	Turning Left	LAKE ST AF	-93.2983	44.94839	0	0				
597804	5/4/2018, 3:55 PM	2018	15	Property Damage Only Crash	Municipal State Aid Street - MSAS	CHICAGO AVE S	Sideswipe - Same Direction	Motor Vehicle in Transport	Motor Vehicle in Transport	No Clear Contributing Action	Moving Forward	Motor Vehicle in Transport	Vehicle Stopped or Stalled in Roadway	LAKE ST AF	-93.2626	44.94824	0	0				
598262	5/4/2018, 6:20 PM	2018	18	Possible Injury Crash	County State Aid Highway - CSAH	W LAKE ST	Angle	Motor Vehicle in Transport	Motor Vehicle in Transport	No Clear Contributing Action	Turning Left	Motor Vehicle in Transport	Moving Forward		-93.2887	44.94844	0	0				
599273	5/4/2018, 7:15 PM	2018	19	Property Damage Only Crash	County State Aid Highway - CSAH	W LAKE ST	Sideswipe - Same Direction	Motor Vehicle in Transport	Motor Vehicle in Transport	No Clear Contributing Action	Moving Forward	Motor Vehicle in Transport	Moving Forward		-93.3202	44.94844	0	0				
595448	5/2/2018, 8:15 PM	2018	20	Property Damage Only Crash	County State Aid Highway - CSAH	W LAKE ST	Front to Rear	Motor Vehicle in Transport	Motor Vehicle in Transport	No Clear Contributing Action	Moving Forward	Motor Vehicle in Transport	Moving Forward	LAKE ST AF	-93.2754	44.94836	0	0				
595746	5/7/2018, 1:22 PM	2018	13	Minor Injury Crash	County State Aid Highway - CSAH	E LAKE ST	Front to Rear	Motor Vehicle in Transport	Motor Vehicle in Transport	No Clear Contributing Action	Moving Forward	Motor Vehicle in Transport	Moving Forward	LAKE ST AF	-93.2126	44.94837	0	1				
595856	5/7/2018, 8:51 PM	2018	20	Property Damage Only Crash	County State Aid Highway - CSAH	E LAKE ST	Front to Rear	Motor Vehicle in Transport	Motor Vehicle in Transport	No Clear Contributing Action	Slowing	Hit-And-Run Vehicle or Unknown Dri	Moving Forward	LAKE ST AF	-93.2741	44.94834	0	0				
596053	5/8/2018, 4:40 PM	2018	16	Possible Injury Crash	County State Aid Highway - CSAH	E LAKE ST	Other	Motor Vehicle in Transport	Motor Vehicle in Transport	Improper Turn/Merge	Turning Left	Motor Vehicle in Transport	Moving Forward	Motor Vehicle in Transport	Motor Vehicle in Transport	No Clear Contributing Action	Vehicle Stopped or Stalled in Roadway	LAKE ST AF	-93.236	44.94841	0	0
596095	5/8/2018, 9:05 PM	2018	21	Property Damage Only Crash	County State Aid Highway - CSAH	E LAKE ST	Angle	Motor Vehicle in Transport	Motor Vehicle in Transport	No Clear Contributing Action	Moving Forward	Motor Vehicle in Transport	Moving Forward	LAKE ST AF	-93.2728	44.94835	0	0				
596178	5/9/2018, 12:30 PM	2018	12	Possible Injury Crash	Municipal State Aid Street - MSAS	BLAISDELL AVE S	Front to Rear	Motor Vehicle in Transport	Motor Vehicle in Transport	No Clear Contributing Action	Turning Right	Motor Vehicle in Transport	Moving Forward	LAKE ST AF	-93.2798	44.94843	1	0				
606604	6/11/2018, 6:30 AM	2018	6	Property Damage Only Crash	County State Aid Highway - CSAH	E LAKE ST	Front to Rear	Motor Vehicle in Transport	Motor Vehicle in Transport	Unknown	Moving Forward	Motor Vehicle in Transport	Moving Forward	LAKE ST AF	-93.2653	44.94831	0	0				
603874	6/12/2018, 9:47 PM	2018	21	Minor Injury Crash	County State Aid Highway - CSAH	W LAKE ST	Front to Rear	Motor Vehicle in Transport	Motor Vehicle in Transport	Unknown	Turning Left	Motor Vehicle in Transport	Moving Forward	LAKE ST AF	-93.2881	44.94836	0	1				
605583	6/13/2018, 11:45 PM	2018	23	Possible Injury Crash	County State Aid Highway - CSAH	W LAKE ST	Front to Rear	Motor Vehicle in Transport	Motor Vehicle in Transport	Unknown	Moving Forward	Motor Vehicle in Transport	Moving Forward	LAKE ST AF	-93.2875	44.94834	0	1				
604270	6/14/2018, 3:10 PM	2018	15	Property Damage Only Crash	County State Aid Highway - CSAH	E LAKE ST	Front to Rear	Motor Vehicle in Transport	Motor Vehicle in Transport	Other Contributing Action	Moving Forward	Motor Vehicle in Transport	Moving Forward	LAKE ST AF	-93.2768	44.94835	0	0				
604507	6/14/2018, 6:23 PM	2018	18	Property Damage Only Crash	County State Aid Highway - CSAH	E LAKE ST	Angle	Motor Vehicle in Transport	Motor Vehicle in Transport	No Clear Contributing Action	Moving Forward	Motor Vehicle in Transport	Moving Forward	LAKE ST AF	-93.2626	44.94837	0	0				
604562	6/15/2018, 5:00 PM	2018	17	Property Damage Only Crash	County State Aid Highway - CSAH	E LAKE ST	Angle	Motor Vehicle in Transport	Motor Vehicle in Transport	No Clear Contributing Action	Moving Forward	Hit-And-Run Vehicle or Unknown Dri	Moving Forward	LAKE ST AF	-93.274	44.94834	0	0				
605706	6/16/2018, 7:02 PM	2018	19	Possible Injury Crash	County State Aid Highway - CSAH	W LAKE ST	Angle	Motor Vehicle in Transport	Motor Vehicle in Transport	No Clear Contributing Action	Moving Forward	Motor Vehicle in Transport	Turning Left	Motor Vehicle in Transport	Motor Vehicle in Transport	No Clear Contributing Action	Slowing	EXCELSIOR	-93.3165	44.94901	0	0
605004	6/17/2018, 8:45 PM	2018	16	Possible Injury Crash	Municipal State Aid Street - MSAS	BLOOMINGTON AVE S	Sideswipe - Same Direction	Motor Vehicle in Transport	Motor Vehicle in Transport	Failure to Yield Right-of-Way	Parkeed or Entering or Leavin	Motor Vehicle in Transport	Moving Forward	LAKE ST AF	-93.2524	44.94856	0	0				
605851	6/18/2018, 1:30 PM	2018	13	Possible Injury Crash	County State Aid Highway - CSAH	E LAKE ST	Front to Rear	Motor Vehicle in Transport	Motor Vehicle in Transport	No Clear Contributing Action	Moving Forward	Motor Vehicle in Transport	Vehicle Stopped or Stalled in Roadway	LAKE ST AF	-93.2679	44.94833	0	0				
601553	6/27/2018, 4:49 PM	2018	16	Property Damage Only Crash	Municipal State Aid Street - MSAS	COLLETT AVE S	Front to Rear	Motor Vehicle in Transport	Motor Vehicle in Transport	No Clear Contributing Action	Moving Forward	Motor Vehicle in Transport	Moving Forward	LAKE ST AF	-93.2779	44.94833	0	0				
605852	6/20/2018, 3:50 PM	2018	15	Possible Injury Crash	County State Aid Highway - CSAH	E LAKE ST	Front to Rear	Motor Vehicle in Transport	Motor Vehicle in Transport	No Clear Contributing Action	Turning Right	Motor Vehicle in Transport	Moving Forward	LAKE ST AF	-93.2416	44.9484	1	0				
606023	6/21/2018, 3:55 PM	2018	15	Possible Injury Crash	Local (or City) Street - MUN	10TH AVE S	Front to Rear	Motor Vehicle in Transport	Motor Vehicle in Transport	Operated Motor Vehicle in Careless, Neg	Moving Forward	Motor Vehicle in Transport	Vehicle Stopped or Stalled in Roadway	Motor Vehicle in Transport	Motor Vehicle in Transport	No Clear Contributing Action	Vehicle Stopped or Stalled in Roadway	LAKE ST AF	-93.2601	44.94838	0	0
606376	6/25/2018, 11:10 AM	2018	1	Property Damage Only Crash	Local (or City) Street - MUN	3RD AVE S	Angle	Motor Vehicle in Transport	Motor Vehicle in Transport	No Clear Contributing Action	Moving Forward	Hit-And-Run Vehicle or Unknown Dri	Moving Forward	LAKE ST AF	-93.2729	44.94833	0	0				
606963	6/26/2018, 4:25 PM	2018	16	Property Damage Only Crash	County State Aid Highway - CSAH	E LAKE ST	Front to Rear	Motor Vehicle in Transport	Motor Vehicle in Transport	Following Too Closely	Moving Forward	Motor Vehicle in Transport	Slowing	LAKE ST AF	-93.2652	44.94845	0	0				
607331	6/28/2018, 8:05 AM	2018	8	Minor Injury Crash	Local (or City) Street - MUN	STEVENS AVE S	Angle	Motor Vehicle in Transport	Motor Vehicle in Transport	No Clear Contributing Action	Moving Forward	Motor Vehicle in Transport	Moving Forward	LAKE ST AF	-93.2754	44.94843	0	0				
607682	6/29/2018, 2:55 PM	2018	14	Property Damage Only Crash	Local (or City) Street - MUN	W LAKE ST	Sideswipe - Same Direction	Motor Vehicle in Transport	Motor Vehicle in Transport	Hit-And-Run Vehicle or Unknown Dri	Changing Lanes	Motor Vehicle in Transport	Moving Forward	LAKE ST AF	-93.284	44.94836	0	0				
607774	6/30/2018, 2:52 AM	2018	2	Minor Injury Crash	County State Aid Highway - CSAH	E LAKE ST	Unknown	Motor Vehicle in Transport	Motor Vehicle in Transport	Unknown	Moving Forward	Motor Vehicle in Transport	Turning Left	LAKE ST AF	-93.2525	44.94837	0	0				
602638	6/7/2018, 1:15 PM	2018	13	Possible Injury Crash	County State Aid Highway - CSAH	E LAKE ST	Front to Rear	Motor Vehicle in Transport	Motor Vehicle in Transport	No Clear Contributing Action	Moving Forward	Hit-And-Run Vehicle or Unknown Dri	Moving Forward	Motor Vehicle in Transport	Parked/Stalled Motor Vehicle	Unknown	LAKE ST AF	-93.2728	44.94835	0	0	
602525	6/7/2018, 12:35 AM	2018	0	Property Damage Only Crash	Municipal State Aid Street - MSAS	1ST AVE S	Angle	Motor Vehicle in Transport	Motor Vehicle in Transport	Unknown	Moving Forward	Motor Vehicle in Transport	Moving Forward	LAKE ST AF	-93.2766	44.94833	0	0				
603082	6/9/2018, 12:01 PM	2018	12	Property Damage Only Crash	County State Aid Highway - CSAH	W LAKE ST	Sideswipe - Same Direction	Motor Vehicle in Transport	Motor Vehicle in Transport	Improper Turn/Merge	Turning Right	Motor Vehicle in Transport	Moving Forward	LAKE ST AF	-93.2814	44.94833	0	0				
609830	7/10/2018, 10:15 AM	2018	10	Property Damage Only Crash	County State Aid Highway - CSAH	E LAKE ST	Front to Rear	Motor Vehicle in Transport	Motor Vehicle in Transport	No Clear Contributing Action	Vehicle Stopped or Stalled in Roadway	Motor Vehicle in Transport	Moving Forward	LAKE ST AF	-93.2388	44.94829	0	0				
602218	7/11/2018, 9:19 PM	2018	21	Minor Injury Crash	Municipal State Aid Street - MSAS	CHICAGO AVE S	Angle	Motor Vehicle in Transport	Motor Vehicle in Transport	Hit-And-Run Vehicle or Unknown Dri	Turning Left	Motor Vehicle in Transport	Moving Forward	LAKE ST AF	-93.2627	44.94828	0	0				
620655	7/13/2018, 2:51 PM	2018	15	Minor Injury Crash	County State Aid Highway - CSAH	E LAKE ST	Front to Rear	Motor Vehicle in Transport	Motor Vehicle in Transport	No Clear Contributing Action	Moving Forward	Motor Vehicle in Transport	Vehicle Stopped or Stalled in Roadway	LAKE ST AF	-93.2524	44.94839	0	0				
620508	8/13/2018, 9:20 AM	2018	8	Property Damage Only Crash	County State Aid Highway - CSAH	EXCELSIOR BLVD	Front to Front	Motor Vehicle in Transport	Motor Vehicle in Transport	Failure to Yield Right-of-Way	Backing	Motor Vehicle in Transport	Moving Forward	EXCELSIOR	-93.3181	44.94844	0	0				
620803	7/14/2018, 2:00 PM	2018	14	Property Damage Only Crash	County State Aid Highway - CSAH	E LAKE ST	Front to Rear	Motor Vehicle in Transport	Motor Vehicle in Transport	Unknown	Backing	Motor Vehicle in Transport	Moving Forward	LAKE ST AF	-93.2729	44.94834	0	0				
620839	7/14/2018, 5:30 PM	2018	17	Property Damage Only Crash	County State Aid Highway - CSAH	E LAKE ST	Front to Rear	Motor Vehicle in Transport	Motor Vehicle in Transport	Other Contributing Action	Other	Motor Vehicle in Transport	Moving Forward	LAKE ST AF	-93.2358	44.94832	0	0				
620883	7/14/2018, 8:30 PM	2018	20	Property Damage Only Crash	County State Aid Highway - CSAH	W LAKE ST	Sideswipe - Same Direction	Motor Vehicle in Transport	Motor Vehicle in Transport	Operated Motor Vehicle in Careless, Neg	Moving Forward	Motor Vehicle in Transport	Moving Forward	Motor Vehicle in Transport	Parked/Stalled Motor Vehicle	Unknown	LAKE ST AF	-93.3002	44.94836	0	0	
620904	7/14/2018, 8:47 PM	2018	20	Possible Injury Crash	County State Aid Highway - CSAH	PORTLAND AVE S	Front to Rear	Motor Vehicle in Transport	Motor Vehicle in Transport	No Clear Contributing Action	Moving Forward	Motor Vehicle in Transport	Moving Forward	LAKE ST AF	-93.2678	44.94829	0	0				
621088	7/15/2018, 6:08 PM	2018	18	Property Damage Only Crash	County State Aid Highway - CSAH	E LAKE ST	Front to Rear	Motor Vehicle in Transport	Motor Vehicle in Transport	Hit-And-Run Vehicle or Unknown Dri	Moving Forward	Motor Vehicle in Transport	Moving Forward	LAKE ST AF	-93.2741	44.94833	0	0				
621381	7/17/2018, 9:45 AM	2018	9	Minor Injury Crash	County State Aid Highway - CSAH	E LAKE ST	Angle	Motor Vehicle in Transport	Motor Vehicle in Transport	No Clear Contributing Action	Moving Forward	Motor Vehicle in Transport	Turning Left	LAKE ST AF	-93.2204	44.94837	0	0				
622328	7/21/2018, 2:02 AM	2018	2	Property Damage Only Crash	County State Aid Highway - CSAH	W LAKE ST	Front to Rear	Motor Vehicle in Transport	Motor Vehicle in Transport	Hit-And-Run Vehicle or Unknown Dri	Moving Forward	Hit-And-Run Vehicle or Unknown Dri	Moving Forward	Motor Vehicle in Transport	Motor Vehicle in Transport	No Clear Contributing Action	Vehicle Stopped or Stalled in Roadway	LAKE ST AF	-93.2881	44.94836	0	0
622436	7/21/2018, 3:15 PM	2018	15	Property Damage Only Crash	County State Aid Highway - CSAH	E LAKE ST	Front to Rear	Motor Vehicle in Transport	Motor Vehicle in Transport	Improper Turn/Merge	Moving Forward	Motor Vehicle in Transport	Moving Forward	LAKE ST AF	-93.2524	44.94839	0	1				
622339	7/21/2018, 3:25 PM	2018	17	Property Damage Only Crash	Local (or City) Street - MUN	17TH AVE S	Angle	Motor Vehicle in Transport	Motor Vehicle in Transport	Following Too Closely	Moving Forward	Motor Vehicle in Transport	Vehicle Stopped or Stalled in Roadway	LAKE ST AF	-93.288	44.94851	0	0				
622482	7/21/2018, 8:01 PM	2018	20	Possible Injury Crash	County State Aid Highway - CSAH	E LAKE ST	Angle	Motor Vehicle in Transport	Motor Vehicle in Transport	Improper Passing	Moving Forward	Motor Vehicle in Transport	Turning Left	LAKE ST AF	-93.2729	44.94832	0	0				
623193	7/24/2018, 4:35 PM	2018	16	Possible Injury Crash	Municipal State Aid Street - MSAS	BLAISDELL AVE S	Front to Rear	Motor Vehicle in Transport	Motor Vehicle in Transport	Hit-And-Run Vehicle or Unknown Dri	Moving Forward	Motor Vehicle in Transport	Moving Forward	LAKE ST AF	-93.2797	44.94836	1	0				
623938	7/28/2018, 11:00 AM	2018	11	Property Damage Only Crash	County State Aid Highway - CSAH	W LAKE ST	Angle	Motor Vehicle in Transport	Motor Vehicle in Transport	Unknown	Moving Forward	Motor Vehicle in Transport	Turning Left	LAKE ST AF	-93.2882	44.94834	0	0				
624023	7/28/2018, 6:15 PM	2018	18	Property Damage Only Crash	Local (or City) Street - MUN	PILLSBURY AVE S	Front to Rear	Motor Vehicle in Transport	Motor Vehicle in Transport	No Clear Contributing Action	Turning Left	Hit-And-Run Vehicle or Unknown Dri	Turning Left	LAKE ST AF	-93.2814	44.94832	0	0				
624020	7/28/2018, 8:25 PM	2018	20	Property Damage Only Crash	County State Aid Highway - CSAH	CEDAR AVE S	Angle	Motor Vehicle in Transport	Motor Vehicle in Transport	No Clear Contributing Action	Moving Forward	Motor Vehicle in Transport	Turning Left	LAKE ST AF	-93.2474	44.94842	0	0				
608763	7/3/2018, 3:15 PM	2018	15	Property Damage Only Crash	Local (or City) Street - MUN	W RIVER PKWY	Angle	Motor Vehicle in Transport	Motor Vehicle in Transport	Disregard Other Traffic Signs	Moving Forward	Motor Vehicle in Transport	Moving Forward	LAKE ST AF	-93.2056	44.94846	0	0				
625455	7/31/2018, 3:15 PM	2018	15	Property Damage Only Crash	County State Aid Highway - CSAH	PORTLAND AVE S	Sideswipe - Same Direction	Motor Vehicle in Transport	Motor Vehicle in Transport	Wrong Side or Wrong Way	Moving Forward	Motor Vehicle in Transport	Moving Forward	LAKE ST AF	-93.2678	44.94837	0	0				
608772	7/4/2018, 5:50 PM	2018	17	Possible Injury Crash	County State Aid Highway - CSAH	E LAKE ST	Sideswipe - Opposing	Motor Vehicle in Transport	Motor Vehicle in Transport	Moving Forward	Moving Forward	Motor Vehicle in Transport	Moving Forward	LAKE ST AF	-93.2765	44.94836	0	0				
605132	7/6/2018, 2:16 PM	2018	14	Property Damage Only Crash	County State Aid Highway - CSAH	LYNDALE AVE S	Sideswipe - Same Direction	Motor Vehicle in Transport	Motor Vehicle in Transport	Hit-And-Run Vehicle or Unknown Dri	Moving Forward	Motor Vehicle in Transport	Moving Forward	LAKE ST AF	-93.288	44.94851	0	0				
609671	7/9/2018, 4:25 PM	2018	16	Property Damage Only Crash	County State Aid Highway - CSAH	E LAKE ST	Front to Rear	Motor Vehicle in Transport	Motor Vehicle in Transport	No Clear Contributing Action	Moving Forward	Hit-And-Run Vehicle or Unknown Dri	Moving Forward	LAKE ST AF	-93.2331	44.94837	0	0				
626915	8/10/2018, 8:55 PM	2018	20	Possible Injury Crash	County State Aid Highway - CSAH	E LAKE ST	Front to Rear	Motor Vehicle in Transport	Motor Vehicle in Transport	Unknown	Turning Left	Motor Vehicle in Transport	Moving Forward	LAKE ST AF	-93.2404	44.94883	0	1				
627518	8/13/2018, 6:50 PM	2018	18	Minor Injury Crash	County State Aid Highway - CSAH	W LAKE ST	Angle	Motor Vehicle in Transport	Motor Vehicle in Transport	Hit-And-Run Vehicle or Unknown Dri	Turning Left	Motor Vehicle in Transport	Moving Forward	LAKE ST AF	-93.2881	44.94836	1	0				
627612	8/14/2018, 12:00 PM	2018	12	Minor Injury Crash	Municipal State Aid Street - MSAS	BLOOMINGTON AVE S	Angle	Motor Vehicle in Transport	Motor Vehicle in Transport	Unknown	Turning Left	Motor Vehicle in Transport	Moving Forward	LAKE ST AF	-93.2524	44.94836	0	0				
628276	8/16/2018, 4:30 PM	2018	16	Possible Injury Crash	County State Aid Highway - CSAH	E LAKE ST	Front to Rear	Motor Vehicle in Transport	Motor Vehicle in Transport	Following Too Closely	Moving Forward	Motor Vehicle in Transport	Vehicle Stopped or Stalled in Roadway	LAKE ST AF	-93.2364	44.94842	0	0				
628293	8/16/2018, 7:05 PM	2018	19	Minor Injury Crash	County State Aid Highway - CSAH	W LAKE ST	Front to Rear	Motor Vehicle in Transport	Motor Vehicle in Transport	Failure to Yield Right-of-Way	Turning Left	Motor Vehicle in Transport	Moving Forward	LAKE ST AF	-93.29							

Layout does not apply for traffic signal timing projects.

HENNEPIN COUNTY
MINNESOTA

May 11, 2020

Elaine Koutsoukos - TAB Coordinator
Metropolitan Council
390 North Robert Street
St. Paul, MN 55101

Re: Support for 2020 Regional Solicitation Application
City of Minneapolis Traffic Management Technologies Project
Along CSAH 3 (Lake Street) from CSAH 25 (W Lake Street) to the East City Limit
Along CSAH 25 (W Lake Street) from France Avenue to CSAH 3 (Excelsior Boulevard)
Along CSAH 43 (Lagoon Avenue) from E Bde Maka Ska Parkway to Dupont Avenue

Dear Ms. Koutsoukos,

Hennepin County has been notified that the City of Minneapolis is submitting an application for funding in Metropolitan Council's 2020 Regional Solicitation. The proposed project aims to improve mobility along the CSAH 3 (Lake Street), CSAH 25 (W Lake Street), and CSAH 43 (Lagoon Avenue) corridors throughout South Minneapolis. It is anticipated that this project will upgrade various traffic signal components, signal communications, and video monitoring systems. These improvements will assist in reducing emissions and delay; especially during the morning and afternoon peak periods. Furthermore, this project will complement Metro Transit's potential B-Line Bus Rapid Transit (BRT) service that's being considered for Route 21.

Hennepin County supports this funding application and agrees to operate and maintain the roadway facilities along CSAH 3 (Lake Street), CSAH 25 (W Lake Street), and CSAH 43 (Lagoon Avenue) for the useful life of these improvements. At this time, Hennepin County has no funding programmed in its 2020-2024 Transportation Capital Improvement Program (CIP) for this project. Therefore, county staff is currently unable to commit county cost participation in the project. However, we request that the City of Minneapolis includes county staff as part of the design process to ensure project success. Hennepin County looks forward to working with the City of Minneapolis to improve mobility along the CSAH 3 (Lake Street), CSAH 25 (W Lake Street), and CSAH 43 (Lagoon Avenue) corridors.

Sincerely,



Carla Stueve, P.E., P.T.O.E.
Transportation Project Delivery Director and County Engineer

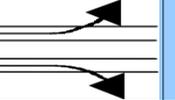
cc: Chad Ellos, P.E. – Transportation Planning Division Manager

Hennepin County Transportation Project Delivery
7009 York Avenue South, MN 55435 (Temporary)
612-596-0241 | hennepin.us



HSIP worksheet

Control Section	T.H. / Roadway	Location	Beginning Ref. Pt.	Ending Pt.	Ref.	State, County, City or Township	Study Period Begins	Study Period Ends
	CSAH 25/ CSAH 3/ CSAH 43	Lake Street (CSAH 25, CSAH 3) from Western City Limit to Eastern City Limit, Lagoon Avenue (CSAH 43) from Bde Maka Ska Parkway to Dupont Avenue South	25 001+00.051 3 010+00.349 43 000+00.000	25 000+00.000 3 015+00.937 43 000+00.625		Hennepin Co.	1/1/2016	12/31/2018
Description of Proposed Work		Citywide signal re-timing - Lake Street/Lagoon Avenue focus area						

Accident Diagram Codes	1 Rear End	2 Sideswipe Same Direction	3 Left Turn Main Line	5 Right Angle	4,7 Ran off Road	8, 9 Head On/ Sideswipe -Opposite Direction	Pedestrian	Other	Total
									

Study Period: Number of Crashes	Fatal	F	0	0	0	0	0	0	0	0	
	Personal Injury (PI)	A	1	0	1	3	0	2	7	3	17
		B	28	3	19	16	3	14	25	18	126
		C	60	12	16	27	3	17	33	15	183
	Property Damage	PD	233	151	47	99	28	51	8	30	647

% Change in Crashes	Fatal	F					0%				
	PI	A	-20%		-20%	-20%	0%	0%	-20%		
		B	-20%	-20%	-20%	-20%	0%	0%	-20%	-20%	
		C	-20%	-20%	-20%	-20%	0%	0%	-20%	-20%	
	Property Damage	PD	-20%	-20%	-20%	-20%	0%	0%	-20%	-20%	

Change in Crashes <small>= No. of crashes X % change in crashes</small>	Fatal	F									
	PI	A	-0.20		-0.20	-0.61		0.00	-1.41	0.00	-2.42
		B	-5.66	-0.61	-3.84	-3.23	0.00	0.00	-5.05	-3.64	-22.02
		C	-12.12	-2.42	-3.23	-5.45	0.00	0.00	-6.67	-3.03	-32.93
	Property Damage	PD	-47.07	-30.50	-9.49	-20.00	0.00	0.00	-1.62	-6.06	-114.74

Year (Safety Improvement Construction) **2024**

Project Cost (exclude Right of Way)	\$ 2,000,000	Type of Crash	Study Period: Change in Crashes	Annual Change in Crashes	Cost per Crash	Annual Benefit
Right of Way Costs (optional)	\$ -	F			\$ 1,180,000	
Traffic Growth Factor	0.3%	A	-2.42	-0.81	\$ 590,000	\$ 476,720
Capital Recovery		B	-22.02	-7.34	\$ 170,000	\$ 1,247,687
1. Discount Rate	2%	C	-32.93	-10.98	\$ 87,000	\$ 954,854
2. Project Service Life (n)	10	PD	-114.74	-38.25	\$ 7,800	\$ 298,314
Total					\$ 2,977,574	

B/C= 13.79

Using present worth values,
B= \$ 27,578,963
C= \$ 2,000,000
 See "Calculations" sheet for amortization.



CMF / CRF Details

CMF ID: 4212

Increase all red clearance interval

Description: The average increase in the all red time was 1.1 seconds (minimum of 1.0 second and maximum of 2.0 seconds).

Prior Condition: Signalized intersection with yellow interval and most sites did not have an all red interval. The average increase in the all red time was 1.1 seconds (minimum of 1.0 second and maximum of 2.0 seconds).

Category: Intersection traffic control

Study: [Evaluation of Safety Strategies at Signalized Intersections, Srinivasan, et al., 2011](#)

Star Quality Rating:



[\[View score details\]](#)

Crash Modification Factor (CMF)

Value: 0.863

Adjusted Standard Error:

Unadjusted Standard Error: 0.114

Crash Reduction Factor (CRF)

Value: 13.7 (This value indicates a **decrease** in crashes)

Adjusted Standard Error:	
Unadjusted Standard Error:	11.4

Applicability	
Crash Type:	All
Crash Severity:	K (fatal),A (serious injury),B (minor injury),C (possible injury)
Roadway Types:	Not Specified
Number of Lanes:	
Road Division Type:	
Speed Limit:	
Area Type:	Urban
Traffic Volume:	
Time of Day:	All

<i>If countermeasure is intersection-based</i>	
Intersection Type:	Roadway/roadway (not interchange related)
Intersection Geometry:	3-leg,4-leg
Traffic Control:	Signalized
Major Road Traffic Volume:	5950 to 31600 Annual Average Daily Traffic (AADT)
Minor Road Traffic Volume:	2650 to 20225 Annual Average Daily Traffic (AADT)

Development Details	
Date Range of Data Used:	1992 to 2002
Municipality:	San Diego, San Francisco, Howard County, and Montgomery County

State:	CA, MD
Country:	USA
Type of Methodology Used:	Before/after using empirical Bayes or full Bayes
Sample Size Used:	Sites
Before Sample Size Used:	14 Sites
After Sample Size Used:	14 Sites

Other Details	
Included in Highway Safety Manual?	No
Date Added to Clearinghouse:	Dec-06-2012
Comments:	Assumed 2 crashes per site for both the before and after periods to estimate sample size.

This site is funded by the U.S. Department of Transportation Federal Highway Administration and maintained by the University of North Carolina Highway Safety Research Center

The information contained in the Crash Modification Factors (CMF) Clearinghouse is disseminated under the sponsorship of the U.S. Department of Transportation in the interest of information exchange. The U.S. Government assumes no liability for the use of the information contained in the CMF Clearinghouse. The information contained in the CMF Clearinghouse does not constitute a standard, specification, or regulation, nor is it a substitute for sound engineering judgment.



May 13, 2020

Elaine Koutsoukos - TAB Coordinator
Metropolitan Council
390 North Robert Street
St. Paul, MN 55101

Re: Support for 2020 Regional Solicitation Application
City of Minneapolis Traffic Management Technologies Project: City Wide Signal Retiming

Dear Ms. Koutsoukos,

Metro Transit supports the City of Minneapolis' 2020 Regional Solicitation application for signal retiming. The proposed project aims to improve mobility throughout the city via signal retiming and upgrades to various traffic signal system components.

If implemented, these changes will facilitate improvements in on-time performance and schedule reliability along arterial bus rapid transit routes and other major transit corridors. Improved efficiency will benefit Metro Transit through potential resources savings and our riders through faster, more reliable service. These cooperative efforts with the city match our ongoing commitment to enhancing speed and reliability system wide.

Metro Transit currently works in partnership with the City of Minneapolis to monitor and improve transit operations through signal timing plans that provide preferential transit signal timing. Metro Transit supports this funding application as it will further improve the city's ability to improve signal timing and reduce delays for all modes with a special emphasis on transit system performance.

Sincerely,

A handwritten signature in blue ink that reads 'Adam E. Harrington'.

Adam Harrington
Director, Service Development

A service of the Metropolitan Council

345628	4/29/2016, 7:05 PM	2016	19	Property Damage Only Crash	County State Aid Highway - CSAH	E LAKE ST	Angle	Motor Vehicle in Transport	Motor Vehicle in Transport	No Clear Contributing Action	Moving Forward	Motor Vehicle in Transport	Improper Turn/Merge	Turning Left	LAKE ST AT	-93.2678	44.94833	0	0			
340385	4/5/2016, 9:00 PM	2016	21	Property Damage Only Crash	County State Aid Highway - CSAH	E LAKE ST	Front to Rear	Motor Vehicle in Transport	Hit-And-Run Vehicle or Unknown Dri	No Clear Contributing Action	Moving Forward	Motor Vehicle in Transport	No Clear Contributing Action	Moving Forward	LAKE ST AT	-93.2524	44.94838	0	0			
340676	4/7/2016, 12:50 PM	2016	12	Property Damage Only Crash	County State Aid Highway - CSAH	E LAKE ST	Front to Rear	Motor Vehicle in Transport	Hit-And-Run Vehicle or Unknown Dri	No Clear Contributing Action	Moving Forward	Motor Vehicle in Transport	No Clear Contributing Action	Vehicle Stopped or Stalled in Roadway	LAKE ST AT	-93.2527	44.94836	0	0			
340768	4/7/2016, 8:16 PM	2016	20	Property Damage Only Crash	County State Aid Highway - CSAH	W LAKE ST	Front to Rear	Motor Vehicle in Transport	Motor Vehicle in Transport	Unknown	Moving Forward	Hit-And-Run Vehicle or Unknown Dri	Unknown	Moving Forward	LAKE ST AT	-93.2879	44.9484	0	0			
341028	4/8/2016, 1:00 PM	2016	13	Property Damage Only Crash	County State Aid Street - MSAS	BLADESELL AVE S	Front to Rear	Motor Vehicle in Transport	Hit-And-Run Vehicle or Unknown Dri	Unknown	Moving Forward	Motor Vehicle in Transport	No Clear Contributing Action	Moving Forward	LAKE ST AT	-93.2797	44.94836	0	0			
346044	5/2/2016, 8:45 PM	2016	20	Possible Injury Crash	County State Aid Highway - CSAH	E LAKE ST	Rear to Rear	Motor Vehicle in Transport	Motor Vehicle in Transport	No Clear Contributing Action	Unknown	Motor Vehicle in Transport	No Clear Contributing Action	Unknown	LAKE ST AT	-93.253	44.94836	0	0			
348023	5/10/2016, 7:52 AM	2016	7	Property Damage Only Crash	County State Aid Highway - CSAH	W LAKE ST	Sideways - Same Direction	Motor Vehicle in Transport	Motor Vehicle in Transport	No Clear Contributing Action	Moving Forward	Motor Vehicle in Transport	Failure to Yield Right-of-Way	Changing Lanes	LAKE ST AT	-93.2796	44.94834	0	0			
348024	5/10/2016, 8:05 AM	2016	8	Possible Injury Crash	County State Aid Highway - CSAH	W LAKE ST	Front to Rear	Motor Vehicle in Transport	Motor Vehicle in Transport	Following Too Closely	Moving Forward	Motor Vehicle in Transport	No Clear Contributing Action	Slowing	LAKE ST AT	-93.2797	44.94835	0	0			
348496	5/11/2016, 10:30 PM	2016	22	Property Damage Only Crash	County State Aid Highway - CSAH	E LAKE ST	Sideways - Opposing	Motor Vehicle in Transport	Motor Vehicle in Transport	Unknown	Moving Forward	Motor Vehicle in Transport	Unknown	Turning Left	LAKE ST AT	-93.2474	44.94839	0	0			
348643	5/12/2016, 2:00 PM	2016	14	Property Damage Only Crash	County State Aid Highway - CSAH	E LAKE ST	Sideways - Same Direction	Motor Vehicle in Transport	Hit-And-Run Vehicle or Unknown Dri	No Clear Contributing Action	Changing Lanes	Motor Vehicle in Transport	No Clear Contributing Action	Moving Forward	LAKE ST AT	-93.266	44.94844	0	0			
348964	5/13/2016, 10:35 PM	2016	22	Minor Injury Crash	County State Aid Highway - CSAH	E LAKE ST	Front to Rear	Motor Vehicle in Transport	Hit-And-Run Vehicle or Unknown Dri	Other Contributing Action	Turning Right	Motor Vehicle in Transport	Unknown	Moving Forward	LAKE ST AT	-93.2741	44.94833	1	0			
349188	5/15/2016, 11:49 AM	2016	11	Property Damage Only Crash	County State Aid Highway - CSAH	E LAKE ST	Front to Rear	Motor Vehicle in Transport	Motor Vehicle in Transport	Driver Distracted	Moving Forward	Motor Vehicle in Transport	No Clear Contributing Action	Vehicle Stopped or Stalled in Roadway	LAKE ST AT	-93.2124	44.94832	0	0			
349405	5/16/2016, 11:35 AM	2016	11	Possible Injury Crash	Ramp or Connector	RAMP#48	Other	Motor Vehicle in Transport	Motor Vehicle in Transport	No Clear Contributing Action	Turning Right	Bicycle	Failure to Obey Traffic Signs, Signals, o	Turning Left	LAKE ST	-93.2387	44.94823	0	1			
349370	5/16/2016, 8:30 AM	2016	8	Property Damage Only Crash	State Trunk Highway - MNTH	HAWATHA AVE	Front to Rear	Motor Vehicle in Transport	Motor Vehicle in Transport	No Clear Contributing Action	Moving Forward	Motor Vehicle in Transport	No Clear Contributing Action	Moving Forward	LAKE ST AT	-93.244	44.94839	0	0			
349753	5/17/2016, 8:48 PM	2016	15	Property Damage Only Crash	Local (or City) Street - MUN	3RD AVE S	Front to Front	Motor Vehicle in Transport	Motor Vehicle in Transport	No Clear Contributing Action	Moving Forward	Motor Vehicle in Transport	No Clear Contributing Action	Moving Forward	LAKE ST AT	-93.2729	44.9484	0	0			
349767	5/17/2016, 6:15 PM	2016	18	Property Damage Only Crash	County State Aid Highway - CSAH	PORTLAND AVE S	Angle	Motor Vehicle in Transport	Hit-And-Run Vehicle or Unknown Dri	Unknown	Turning Right	Bicycle	No Improper Action	Moving Forward	LAKE ST AT	-93.2679	44.94847	0	1			
349896	5/18/2016, 1:43 PM	2016	13	Property Damage Only Crash	County State Aid Highway - CSAH	E LAKE ST	Sideways - Same Direction	Motor Vehicle in Transport	Motor Vehicle in Transport	Failure to Yield Right-of-Way	Changing Lanes	Motor Vehicle in Transport	No Clear Contributing Action	Moving Forward	LAKE ST AT	-93.2607	44.94841	0	0			
346215	5/2/2016, 4:25 PM	2016	16	Property Damage Only Crash	County State Aid Highway - CSAH	E LAKE ST	Front to Rear	Motor Vehicle in Transport	Motor Vehicle in Transport	Unknown	Moving Forward	Motor Vehicle in Transport	No Clear Contributing Action	Unknown	LAKE ST AT	-93.2656	44.94826	0	0			
350410	5/20/2016, 3:03 PM	2016	15	Property Damage Only Crash	Local (or City) Street - MUN	DEAN BLVD	Front to Front	Motor Vehicle in Transport	Motor Vehicle in Transport	No Clear Contributing Action	Moving Forward	Motor Vehicle in Transport	Failure to Yield Right-of-Way	Turning Left	EXCELSIOR	-93.3167	44.94915	0	0			
350882	5/22/2016, 7:45 PM	2016	19	Property Damage Only Crash	Municipal State Aid Street - MSAS	1ST AVE S	Sideways - Same Direction	Motor Vehicle in Transport	Motor Vehicle in Transport	No Clear Contributing Action	Vehicle Stopped or Stalled in Roadway	Motor Vehicle in Transport	Operated Motor Vehicle in Careless, Neg	Moving Forward	LAKE ST AT	-93.2765	44.94852	0	0			
351023	5/23/2016, 12:21 PM	2016	12	Minor Injury Crash	County State Aid Highway - CSAH	E LAKE ST	Angle	Motor Vehicle in Transport	Motor Vehicle in Transport	No Clear Contributing Action	Moving Forward	Bicycle	Failure to Obey Traffic Signs, Signals, o	Turning Left	LAKE ST AT	-93.2524	44.94843	0	1			
351071	5/23/2016, 3:49 PM	2016	15	Minor Injury Crash	County State Aid Highway - CSAH	W LAKE ST	Angle	Motor Vehicle in Transport	Motor Vehicle in Transport	Ran Red Light	Moving Forward	Motor Vehicle in Transport	No Clear Contributing Action	Turning Left	LAKE ST AT	-93.2983	44.94838	0	0			
351352	5/24/2016, 3:30 PM	2016	15	Property Damage Only Crash	Local (or City) Street - MUN	22ND AVE S	Angle	Motor Vehicle in Transport	Motor Vehicle in Transport	Failure to Yield Right-of-Way	Turning Right	Motor Vehicle in Transport	No Clear Contributing Action	Turning Left	LAKE ST AT	-93.2403	44.94842	0	0			
351670	5/25/2016, 1:15 PM	2016	19	Property Damage Only Crash	County State Aid Highway - CSAH	W LAKE ST	Angle	Motor Vehicle in Transport	Motor Vehicle in Transport	No Clear Contributing Action	Moving Forward	Motor Vehicle in Transport	No Clear Contributing Action	Turning Left	LAKE ST AT	-93.2797	44.94836	0	0			
352196	5/27/2016, 2:30 PM	2016	14	Property Damage Only Crash	County State Aid Highway - CSAH	W LAKE ST	Sideways - Same Direction	Motor Vehicle in Transport	Hit-And-Run Vehicle or Unknown Dri	Unknown	Moving Forward	Motor Vehicle in Transport	No Clear Contributing Action	Parked or Entering or Leaving a Parked Positi	LAKE ST AT	-93.2798	44.94829	0	0			
353033	5/28/2016, 4:56 PM	2016	16	Possible Injury Crash	Local (or City) Street - MUN	DEAN BLVD	Angle	Motor Vehicle in Transport	Motor Vehicle in Transport	Failure to Yield Right-of-Way	Turning Left	Motor Vehicle in Transport	No Clear Contributing Action	Moving Forward	EXCELSIOR	-93.3166	44.94917	0	0			
352581	5/29/2016, 3:15 PM	2016	15	Property Damage Only Crash	Local (or City) Street - MUN	GIRARD AVE S	Front to Rear	Motor Vehicle in Transport	Motor Vehicle in Transport	Following Too Closely	Moving Forward	Motor Vehicle in Transport	No Clear Contributing Action	Moving Forward	LAKE ST AT	-93.297	44.94848	0	0			
352607	5/29/2016, 5:12 PM	2016	17	Possible Injury Crash	Local (or City) Street - MUN	DEAN BLVD	Angle	Motor Vehicle in Transport	Motor Vehicle in Transport	Failure to Yield Right-of-Way	Turning Left	Motor Vehicle in Transport	No Clear Contributing Action	Moving Forward	EXCELSIOR	-93.3165	44.94909	0	0			
352780	5/30/2016, 3:27 PM	2016	15	Property Damage Only Crash	County State Aid Highway - CSAH	EXCELSIOR BLVD	Angle	Motor Vehicle in Transport	Motor Vehicle in Transport	No Clear Contributing Action	Moving Forward	Motor Vehicle in Transport	Failure to Yield Right-of-Way	Turning Left	EXCELSIOR	-93.3165	44.94909	0	0			
346772	5/4/2016, 11:05 PM	2016	23	Minor Injury Crash	County State Aid Highway - CSAH	W LAKE ST	Sideways - Opposing	Motor Vehicle in Transport	Motor Vehicle in Transport	Ran Red Light	Moving Forward	Motor Vehicle in Transport	No Clear Contributing Action	Moving Forward	EXCELSIOR	-93.3182	44.94837	0	0			
346597	5/4/2016, 7:50 AM	2016	7	Property Damage Only Crash	County State Aid Highway - CSAH	W LAKE ST	Other	Motor Vehicle in Transport	Motor Vehicle in Transport	Sweeved or Avoided Due to Wind, Slippe	Sweeved or Attempt to Avoid	Motor Vehicle in Transport	No Clear Contributing Action	Moving Forward	EXCELSIOR	-93.3142	44.94978	0	0			
346771	5/4/2016, 9:35 PM	2016	21	Property Damage Only Crash	Local (or City) Street - MUN	PILLSBURY AVE S	Front to Front	Motor Vehicle in Transport	Motor Vehicle in Transport	Failure to Yield Right-of-Way	Turning Left	Motor Vehicle in Transport	No Clear Contributing Action	Moving Forward	LAKE ST AT	-93.2813	44.94847	0	0			
346518	5/4/2016, 9:50 AM	2016	9	Possible Injury Crash	County State Aid Highway - CSAH	W LAKE ST	Front to Rear	Motor Vehicle in Transport	Motor Vehicle in Transport	No Clear Contributing Action	Moving Forward	Motor Vehicle in Transport	No Clear Contributing Action	Vehicle Stopped or Stalled in Roadway	Motor Vehicle in Transport	No Clear Contributing Action	Vehicle St	LAKE ST AT	-93.3022	44.94861	0	0
347339	5/7/2016, 11:50 AM	2016	11	Minor Injury Crash	County State Aid Highway - CSAH	W LAKE ST	Angle	Motor Vehicle in Transport	Motor Vehicle in Transport	No Clear Contributing Action	Moving Forward	Motor Vehicle in Transport	Failure to Yield Right-of-Way	Turning Left	LAKE ST AT	-93.2881	44.94838	0	0			
347281	5/7/2016, 2:15 AM	2016	2	Minor Injury Crash	Municipal State Aid Street - MSAS	HENNEPIN AVE S	Angle	Motor Vehicle in Transport	Motor Vehicle in Transport	Unknown	Moving Forward	Motor Vehicle in Transport	Failure to Obey Traffic Signs, Signals, o	Turning Left	LAKE ST AT	-93.2983	44.94845	1	0			
347986	5/8/2016, 11:00 PM	2016	23	Property Damage Only Crash	Municipal State Aid Street - MSAS	4TH AVE S	Front to Front	Motor Vehicle in Transport	Hit-And-Run Vehicle or Unknown Dri	Unknown	Turning Left	Motor Vehicle in Transport	No Clear Contributing Action	Moving Forward	LAKE ST AT	-93.2702	44.94842	0	0			
353367	6/1/2016, 8:50 PM	2016	20	Property Damage Only Crash	County State Aid Highway - CSAH	W LAKE ST	Front to Rear	Motor Vehicle in Transport	Motor Vehicle in Transport	Improper Turn/Merge	Turning Right	Motor Vehicle in Transport	No Clear Contributing Action	Moving Forward	LAKE ST AT	-93.2796	44.94834	0	0			
353375	6/1/2016, 9:08 PM	2016	21	Property Damage Only Crash	County State Aid Highway - CSAH	E LAKE ST	Front to Rear	Motor Vehicle in Transport	Hit-And-Run Vehicle or Unknown Dri	Unknown	Unknown	Motor Vehicle in Transport	Unknown	Vehicle Stopped or Stalled in Roadway	LAKE ST AT	-93.2565	44.94838	0	0			
353925	6/10/2016, 9:45 PM	2016	21	Property Damage Only Crash	County State Aid Highway - CSAH	W LAKE ST	Sideways - Same Direction	Motor Vehicle in Transport	Motor Vehicle in Transport	No Clear Contributing Action	Moving Forward	Motor Vehicle in Transport	Unknown	Changing Lanes	LAKE ST AT	-93.2949	44.94838	0	0			
356019	6/12/2016, 10:19 AM	2016	10	Property Damage Only Crash	County State Aid Highway - CSAH	E LAKE ST	Angle	Motor Vehicle in Transport	Hit-And-Run Vehicle or Unknown Dri	No Clear Contributing Action	Making a U Turn	Motor Vehicle in Transport	No Clear Contributing Action	Moving Forward	LAKE ST AT	-93.2277	44.94837	0	0			
356220	6/13/2016, 2:40 AM	2016	2	Property Damage Only Crash	Local (or City) Street - MUN	BRYANT AVE S	Angle	Motor Vehicle in Transport	Motor Vehicle in Transport	Unknown	Turning Left	Motor Vehicle in Transport	No Improper Action	Moving Forward	LAKE ST AT	-93.2907	44.94837	1	0			
356249	6/13/2016, 8:10 AM	2016	8	Property Damage Only Crash	Municipal State Aid Street - MSAS	BLADESELL AVE S	Angle	Motor Vehicle in Transport	Motor Vehicle in Transport	Ran Red Light	Moving Forward	Motor Vehicle in Transport	No Clear Contributing Action	Moving Forward	Motor Vehicle in Transport	No Clear Contributing Action	Vehicle St	LAKE ST AT	-93.2797	44.94841	0	0
356760	6/15/2016, 11:20 AM	2016	15	Possible Injury Crash	County State Aid Highway - CSAH	W LAKE ST	Angle	Motor Vehicle in Transport	Motor Vehicle in Transport	Ran Red Light	Moving Forward	Motor Vehicle in Transport	No Clear Contributing Action	Moving Forward	LAKE ST AT	-93.2753	44.94835	0	0			
355586	6/2/2016, 6:14 PM	2016	18	Property Damage Only Crash	County State Aid Highway - CSAH	W LAKE ST	Front to Rear	Motor Vehicle in Transport	Motor Vehicle in Transport	No Clear Contributing Action	Moving Forward	Motor Vehicle in Transport	No Clear Contributing Action	Vehicle Stopped or Stalled in Roadway	Motor Vehicle in Transport	No Clear Contributing Action	Vehicle St	LAKE ST AT	-93.2897	44.94833	0	0
358087	6/20/2016, 5:54 PM	2016	17	Property Damage Only Crash	Municipal State Aid Street - MSAS	NICOLLET AVE S	Front to Rear	Motor Vehicle in Transport	Hit-And-Run Vehicle or Unknown Dri	Unknown	Moving Forward	Motor Vehicle in Transport	No Clear Contributing Action	Vehicle Stopped or Stalled in Roadway	LAKE ST AT	-93.2779	44.94832	0	0			
358364	6/21/2016, 5:10 PM	2016	17	Property Damage Only Crash	County State Aid Highway - CSAH	E LAKE ST	Front to Rear	Motor Vehicle in Transport	Motor Vehicle in Transport	Unknown	Moving Forward	Motor Vehicle in Transport	No Clear Contributing Action	Turning Right	LAKE ST AT	-93.2625	44.94846	0	0			
358284	6/21/2016, 5:12 PM	2016	17	Possible Injury Crash	County State Aid Highway - CSAH	E LAKE ST	Angle	Motor Vehicle in Transport	Motor Vehicle in Transport	No Clear Contributing Action	Moving Forward	Motor Vehicle in Transport	No Clear Contributing Action	Moving Forward	Motor Vehicle in Transport	No Clear Contributing Action	Moving Fo	LAKE ST AT	-93.2766	44.94833	0	0
359766	6/27/2016, 2:45 PM	2016	14	Property Damage Only Crash	County State Aid Highway - CSAH	EXCELSIOR BLVD	Sideways - Same Direction	Motor Vehicle in Transport	Motor Vehicle in Transport	No Clear Contributing Action	Moving Forward	Motor Vehicle in Transport	Failure to Yield Right-of-Way	Changing Lanes	LAKE ST AT	-93.3169	44.94885	0	0			
359785	6/27/2016, 5:20 PM	2016	17	Property Damage Only Crash	County State Aid Highway - CSAH	E LAKE ST	Front to Rear	Motor Vehicle in Transport	Motor Vehicle in Transport	No Clear Contributing Action	Moving Forward	Motor Vehicle in Transport	No Clear Contributing Action	Moving Forward	LAKE ST	-93.2376	44.94844	0	0			
360348	6/29/2016, 1:33 PM	2016	13	Property Damage Only Crash	County State Aid Highway - CSAH	EXCELSIOR BLVD	Front to Rear	Motor Vehicle in Transport	Motor Vehicle in Transport	Unknown	Changing Lanes	Motor Vehicle in Transport	No Clear Contributing Action	Vehicle Stopped or Stalled in Roadway	LAKE ST AT	-93.3173	44.94877	0	0			
360461	6/29/2016, 3:53 PM	2016	15	Property Damage Only Crash	County State Aid Highway - CSAH	E LAKE ST	Sideways - Opposing	Motor Vehicle in Transport	Motor Vehicle in Transport	Improper Turn/Merge	Turning Left	Motor Vehicle in Transport	No Clear Contributing Action	Moving Forward	LAKE ST AT	-93.2474	44.94842	0	0			
360399	6/29/2016, 6:56 PM	2016	19	Possible Injury Crash	County State Aid Highway - CSAH	E LAKE ST	Front to Rear	Motor Vehicle in Transport	Motor Vehicle in Transport	Unknown	Moving Forward	Motor Vehicle in Transport	No Clear Contributing Action	Moving Forward	Motor Vehicle in Transport	No Clear Contributing Action	Moving Fo	LAKE ST AT	-93.2768	44.94883	0	0
354149	6/5/2016, 3:05 AM	2016	3	Property Damage Only Crash	County State Aid Highway - CSAH	W LAKE ST	Front to Rear	Motor Vehicle in Transport	Motor Vehicle in Transport	Driver Distracted	Moving Forward	Motor Vehicle in Transport	No Clear Contributing Action	Vehicle Stopped or Stalled in Roadway	Motor Vehicle in Transport	No Clear Contributing Action	Moving Fo	LAKE ST AT	-93.2881	44.94835	0	0
354307	6/5/2016, 4:20 AM	2016	16	Property Damage Only Crash	County State Aid Highway - CSAH	W LAKE ST	Front to Rear	Motor Vehicle in Transport	Motor Vehicle in Transport	Unknown	Moving Forward	Motor Vehicle in Transport	Unknown	Vehicle Stopped or Stalled in Roadway	LAKE ST AT	-93.2906	44.94836	0	0			
354383	6/6/2016, 12:00 AM	2016	0	Property Damage Only Crash	Municipal State Aid Street - MSAS	MSAS 318	Sideways - Same Direction	Motor Vehicle in Transport	Motor Vehicle in Transport	No Clear Contributing Action	Moving Forward	Hit-And-Run Vehicle or Unknown Dri	Unknown	Moving Forward	LAKE ST AT	-93.236	44.94842	0	0			
354524	6/6/2016, 3:17 PM	2016	15	Possible Injury Crash	County State Aid Highway - CSAH	E LA																

381920	9/26/2016, 10:22 AM	2016	10	Property Damage Only Crash	County State Aid Highway - CSAH	E LAKE ST	Angle	Motor Vehicle in Transport	Motor Vehicle in Transport	Ran Red Light	Unknown	Moving Forward	Motor Vehicle in Transport	No Clear Contributing Action	Turning Left	LAKE ST AT	-93.227	44.94835	0	0
381932	9/26/2016, 11:37 AM	2016	11	Possible Injury Crash	Local (or City) Street - MUN	E LAKE CALHOUN PKWY	Front to Rear	Motor Vehicle in Transport	Motor Vehicle in Transport	Unknown	Unknown	Moving Forward	Motor Vehicle in Transport	Unknown	Moving Forward	LAKE ST AT	-93.3055	44.94847	0	0
376308	9/3/2016, 4:59 AM	2016	4	Minor Injury Crash	County State Aid Highway - CSAH	E LAKE ST	Other	Motor Vehicle in Transport	Motor Vehicle in Transport	Unknown	Unknown	Unknown	Motor Vehicle in Transport	No Clear Contributing Action	Moving Forward	LAKE ST AT	-93.259	44.94834	0	0
376482	9/3/2016, 8:18 PM	2016	20	Property Damage Only Crash	County State Aid Highway - CSAH	W LAKE ST	Sideways - Same Direction	Motor Vehicle in Transport	Hit-And-Run Vehicle or Unknown Dri	Unknown	Unknown	Moving Forward	Motor Vehicle in Transport	No Clear Contributing Action	Moving Forward	LAKE ST AT	-93.2877	44.94829	0	0
376597	9/4/2016, 3:40 PM	2016	15	Property Damage Only Crash	Local (or City) Street - MUN	STEVENS AVE S	Angle	Motor Vehicle in Transport	Motor Vehicle in Transport	Unknown	Unknown	Moving Forward	Motor Vehicle in Transport	No Clear Contributing Action	Moving Forward	LAKE ST AT	-93.2754	44.94836	0	0
377128	9/6/2016, 10:15 PM	2016	22	Minor Injury Crash	Municipal State Aid Street - MSAS	BLOOMINGTON AVE S	Other	Motor Vehicle in Transport	Motor Vehicle in Transport	Unknown	Unknown	Turning Left	Motor Vehicle in Transport	No Clear Contributing Action	Moving Forward	LAKE ST AT	-93.2526	44.94822	1	0
377115	9/6/2016, 8:15 PM	2016	20	Property Damage Only Crash	County State Aid Highway - CSAH	W LAKE ST	Other	Motor Vehicle in Transport	Motor Vehicle in Transport	Unknown	Unknown	Turning Left	Motor Vehicle in Transport	No Clear Contributing Action	Moving Forward	LAKE ST AT	-93.2814	44.94839	1	0
377487	9/8/2016, 7:35 AM	2016	7	Property Damage Only Crash	Local (or City) Street - MUN	GRAND AVE S	Angle	Motor Vehicle in Transport	Motor Vehicle in Transport	Ran Red Light	Unknown	Moving Forward	Motor Vehicle in Transport	No Clear Contributing Action	Moving Forward	LAKE ST AT	-93.2843	44.9484	0	0
413108	1/10/2017, 8:20 AM	2017	8	Minor Injury Crash	County State Aid Highway - CSAH	PARK AVE S	Front to Rear	Motor Vehicle in Transport	Motor Vehicle in Transport	Unknown	Unknown	Turning Left	Motor Vehicle in Transport	No Clear Contributing Action	Turning Right	LAKE ST AT	-93.2652	44.94836	0	0
414054	1/11/2017, 6:40 PM	2017	18	Property Damage Only Crash	County State Aid Highway - CSAH	W LAKE ST	Front to Rear	Motor Vehicle in Transport	Motor Vehicle in Transport	Unknown	Unknown	Moving Forward	Motor Vehicle in Transport	No Clear Contributing Action	Moving Forward	LAKE ST AT	-93.2886	44.94848	0	0
414652	1/12/2017, 4:40 PM	2017	16	Possible Injury Crash	County State Aid Highway - CSAH	LYNDALE AVE S	Front to Rear	Motor Vehicle in Transport	Motor Vehicle in Transport	No Clear Contributing Action	Unknown	Moving Forward	Motor Vehicle in Transport	No Clear Contributing Action	Vehicle Stopped or Stalled in Roadway	LAKE ST AT	-93.2881	44.94851	0	0
414874	1/13/2017, 2:49 PM	2017	14	Property Damage Only Crash	County State Aid Highway - CSAH	E LAKE ST	Front to Rear	Motor Vehicle in Transport	Motor Vehicle in Transport	No Clear Contributing Action	Unknown	Moving Forward	Motor Vehicle in Transport	No Clear Contributing Action	Parked or Entering or Leaving a Parked Position	LAKE ST AT	-93.2414	44.94839	0	0
415200	1/14/2017, 5:00 PM	2017	17	Property Damage Only Crash	County State Aid Highway - CSAH	E LAKE ST	Front to Rear	Motor Vehicle in Transport	Hit-And-Run Vehicle or Unknown Dri	Unknown	Unknown	Turning Left	Motor Vehicle in Transport	No Clear Contributing Action	Turning Left	LAKE ST AT	-93.2615	44.94836	0	0
415396	1/15/2017, 1:40 PM	2017	13	Property Damage Only Crash	Municipal State Aid Street - MSAS	DURONT AVE S	Angle	Motor Vehicle in Transport	Motor Vehicle in Transport	No Clear Contributing Action	Unknown	Moving Forward	Motor Vehicle in Transport	No Clear Contributing Action	Moving Forward	LAKE ST AT	-93.2931	44.94845	0	0
415343	1/15/2017, 10:30 AM	2017	10	Possible Injury Crash	County State Aid Highway - CSAH	E LAKE ST	Front to Rear	Motor Vehicle in Transport	Motor Vehicle in Transport	Unknown	Unknown	Moving Forward	Motor Vehicle in Transport	No Clear Contributing Action	Moving Forward	LAKE ST AT	-93.2342	44.94836	0	0
416564	1/18/2017, 10:22 PM	2017	22	Property Damage Only Crash	Local (or City) Street - MUN	13TH AVE S	Unknown	Motor Vehicle in Transport	Motor Vehicle in Transport	Unknown	Unknown	Moving Forward	Hit-And-Run Vehicle or Unknown Dri	No Clear Contributing Action	Moving Forward	LAKE ST AT	-93.2564	44.94835	0	0
416568	1/18/2017, 7:10 PM	2017	19	Property Damage Only Crash	Municipal State Aid Street - MSAS	31ST AVE S	Sideways - Opposing	Motor Vehicle in Transport	Hit-And-Run Vehicle or Unknown Dri	Unknown	Unknown	Turning Left	Motor Vehicle in Transport	No Clear Contributing Action	Moving Forward	LAKE ST AT	-93.2272	44.94849	0	0
416329	1/18/2017, 7:50 AM	2017	7	Possible Injury Crash	County State Aid Highway - CSAH	CEDAR AVE S	Angle	Motor Vehicle in Transport	Hit-And-Run Vehicle or Unknown Dri	Unknown	Unknown	Moving Forward	Motor Vehicle in Transport	No Clear Contributing Action	Moving Forward	LAKE ST AT	-93.2473	44.94839	1	0
416756	1/19/2017, 1:10 PM	2017	13	Minor Injury Crash	County State Aid Highway - CSAH	PORTLAND AVE S	Front to Rear	Motor Vehicle in Transport	Motor Vehicle in Transport	Unknown	Unknown	Moving Forward	Motor Vehicle in Transport	No Clear Contributing Action	Moving Forward	LAKE ST AT	-93.2678	44.9485	0	0
416794	1/19/2017, 2:50 PM	2017	14	Property Damage Only Crash	Municipal State Aid Street - MSAS	4TH AVE S	Front to Rear	Motor Vehicle in Transport	Hit-And-Run Vehicle or Unknown Dri	Unknown	Unknown	Moving Forward	Motor Vehicle in Transport	No Clear Contributing Action	Turning Right	LAKE ST AT	-93.2702	44.94834	0	0
417406	1/21/2017, 10:00 PM	2017	22	Property Damage Only Crash	County State Aid Highway - CSAH	W LAKE ST	Front to Rear	Motor Vehicle in Transport	Motor Vehicle in Transport	Unknown	Unknown	Moving Forward	Motor Vehicle in Transport	No Clear Contributing Action	Vehicle Stopped or Stalled in Roadway	LAKE ST AT	-93.288	44.94839	0	0
417247	1/21/2017, 5:47 AM	2017	5	Property Damage Only Crash	County State Aid Highway - CSAH	PARK AVE S	Angle	Motor Vehicle in Transport	Motor Vehicle in Transport	Ran Red Light	Unknown	Moving Forward	Motor Vehicle in Transport	No Clear Contributing Action	Moving Forward	LAKE ST AT	-93.2653	44.94832	0	0
417573	1/22/2017, 10:15 PM	2017	22	Property Damage Only Crash	Local (or City) Street - MUN	STEVENS AVE S	Angle	Motor Vehicle in Transport	Motor Vehicle in Transport	No Clear Contributing Action	Unknown	Moving Forward	Motor Vehicle in Transport	Failure to Yield Right-of-Way	Turning Left	LAKE ST AT	-93.2754	44.94836	0	0
418095	1/25/2017, 9:11 PM	2017	11	Property Damage Only Crash	County State Aid Highway - CSAH	31ST AVE S	Angle	Motor Vehicle in Transport	Hit-And-Run Vehicle or Unknown Dri	Unknown	Unknown	Turning Left	Motor Vehicle in Transport	No Clear Contributing Action	Moving Forward	LAKE ST AT	-93.2754	44.94836	0	0
418683	1/26/2017, 9:35 PM	2017	21	Property Damage Only Crash	Municipal State Aid Highway - CSAH	E LAKE ST	Angle	Motor Vehicle in Transport	Motor Vehicle in Transport	Unknown	Unknown	Slowing	Bicycle	No Clear Contributing Action	Moving Forward	LAKE ST AT	-93.2524	44.94838	0	1
418881	1/27/2017, 6:10 PM	2017	18	Property Damage Only Crash	Local (or City) Street - MUN	DEAN BLVD	Front to Rear	Motor Vehicle in Transport	Motor Vehicle in Transport	No Clear Contributing Action	Unknown	Moving Forward	Hit-And-Run Vehicle or Unknown Dri	No Clear Contributing Action	Turning Left	LAKE ST AT	-93.3166	44.94923	0	0
419078	1/28/2017, 7:13 PM	2017	19	Possible Injury Crash	Municipal State Aid Street - MSAS	31ST AVE S	Angle	Motor Vehicle in Transport	Motor Vehicle in Transport	No Clear Contributing Action	Unknown	Turning Left	Motor Vehicle in Transport	No Clear Contributing Action	Moving Forward	LAKE ST AT	-93.2271	44.94843	1	0
419140	1/29/2017, 12:16 PM	2017	12	Property Damage Only Crash	County State Aid Highway - CSAH	W LAKE ST	Angle	Motor Vehicle in Transport	Motor Vehicle in Transport	Unknown	Unknown	Moving Forward	Motor Vehicle in Transport	No Clear Contributing Action	Moving Forward	LAKE ST AT	-93.2935	44.94831	0	0
410899	1/3/2017, 10:05 AM	2017	10	Possible Injury Crash	County State Aid Highway - CSAH	W LAKE ST	Sideways - Same Direction	Motor Vehicle in Transport	Motor Vehicle in Transport	Unknown	Unknown	Moving Forward	Motor Vehicle in Transport	No Clear Contributing Action	Moving Forward	LAKE ST AT	-93.3023	44.94837	0	0
410937	1/3/2017, 12:37 PM	2017	12	Property Damage Only Crash	Local (or City) Street - MUN	BRYANT AVE S	Sideways - Same Direction	Motor Vehicle in Transport	Motor Vehicle in Transport	Unknown	Unknown	Moving Forward	Motor Vehicle in Transport	No Clear Contributing Action	Moving Forward	LAKE ST AT	-93.2907	44.9484	0	0
410822	1/3/2017, 9:40 AM	2017	9	Serious Injury Crash	County State Aid Highway - CSAH	E LAKE ST	Angle	Motor Vehicle in Transport	Motor Vehicle in Transport	Unknown	Unknown	Turning Left	Motor Vehicle in Transport	No Clear Contributing Action	Moving Forward	LAKE ST AT	-93.2318	44.94836	1	0
411610	1/3/2017, 9:20 AM	2017	9	Property Damage Only Crash	County State Aid Highway - CSAH	E LAKE ST	Angle	Motor Vehicle in Transport	Motor Vehicle in Transport	Unknown	Unknown	Moving Forward	Motor Vehicle in Transport	No Clear Contributing Action	Moving Forward	LAKE ST AT	-93.2704	44.94825	0	0
412099	1/6/2017, 9:15 PM	2017	21	Serious Injury Crash	County State Aid Highway - CSAH	E LAKE ST	Front to Front	Motor Vehicle in Transport	Hit-And-Run Vehicle or Unknown Dri	Unknown	Unknown	Moving Forward	Motor Vehicle in Transport	No Clear Contributing Action	Vehicle Stopped or Stalled in Roadway	LAKE ST AT	-93.2676	44.94834	0	0
412296	1/7/2017, 5:31 PM	2017	17	Property Damage Only Crash	County State Aid Highway - CSAH	E LAKE ST	Front to Rear	Motor Vehicle in Transport	Motor Vehicle in Transport	Unknown	Unknown	Moving Forward	Motor Vehicle in Transport	No Clear Contributing Action	Vehicle Stopped or Stalled in Roadway	LAKE ST AT	-93.227	44.94838	0	0
412481	1/8/2017, 5:40 PM	2017	17	Property Damage Only Crash	Municipal State Aid Street - MSAS	EMERSON AVE S	Front to Rear	Motor Vehicle in Transport	Motor Vehicle in Transport	Unknown	Unknown	Moving Forward	Hit-And-Run Vehicle or Unknown Dri	No Clear Contributing Action	Moving Forward	LAKE ST AT	-93.2945	44.94841	0	0
508242	10/12/2017, 4:40 PM	2017	16	Property Damage Only Crash	Local (or City) Street - MUN	3RD AVE S	Front to Rear	Motor Vehicle in Transport	Motor Vehicle in Transport	No Clear Contributing Action	Unknown	Moving Forward	Motor Vehicle in Transport	No Clear Contributing Action	Moving Forward	LAKE ST AT	-93.2728	44.94883	0	0
508599	10/14/2017, 12:07 AM	2017	0	Possible Injury Crash	County State Aid Highway - CSAH	E LAKE ST	Front to Rear	Motor Vehicle in Transport	Motor Vehicle in Transport	Unknown	Unknown	Moving Forward	Motor Vehicle in Transport	No Clear Contributing Action	Vehicle Stopped or Stalled in Roadway	LAKE ST AT	-93.2619	44.94837	0	0
508851	10/14/2017, 6:46 PM	2017	18	Property Damage Only Crash	County State Aid Highway - CSAH	E LAKE ST	Front to Rear	Motor Vehicle in Transport	Motor Vehicle in Transport	Unknown	Unknown	Slowing	Motor Vehicle in Transport	No Clear Contributing Action	Slowing	LAKE ST AT	-93.258	44.9484	0	0
509218	10/16/2017, 7:36 PM	2017	19	Minor Injury Crash	Municipal State Aid Street - MSAS	4TH AVE S	Front to Rear	Motor Vehicle in Transport	Motor Vehicle in Transport	Unknown	Unknown	Turning Left	Bicycle	No Clear Contributing Action	Moving Forward	LAKE ST AT	-93.2703	44.94829	0	1
509492	10/17/2017, 7:00 PM	2017	19	Property Damage Only Crash	Local (or City) Street - MUN	STEVENS AVE S	Front to Rear	Motor Vehicle in Transport	Motor Vehicle in Transport	No Clear Contributing Action	Unknown	Moving Forward	Motor Vehicle in Transport	No Clear Contributing Action	Slowing	LAKE ST AT	-93.2754	44.94837	0	0
509355	10/17/2017, 9:00 AM	2017	9	Property Damage Only Crash	County State Aid Highway - CSAH	E LAKE ST	Sideways - Same Direction	Motor Vehicle in Transport	Motor Vehicle in Transport	Unknown	Unknown	Moving Forward	Motor Vehicle in Transport	No Clear Contributing Action	Moving Forward	LAKE ST AT	-93.2385	44.94844	0	0
510075	10/18/2017, 11:00 AM	2017	11	Property Damage Only Crash	County State Aid Highway - CSAH	E LAKE ST	Front to Rear	Motor Vehicle in Transport	Motor Vehicle in Transport	No Clear Contributing Action	Unknown	Moving Forward	Motor Vehicle in Transport	No Clear Contributing Action	Vehicle Stopped or Stalled in Roadway	LAKE ST AT	-93.2389	44.94828	0	0
509754	10/27/2017, 9:11 PM	2017	18	Property Damage Only Crash	Municipal State Aid Street - MSAS	31ST AVE S	Sideways - Opposing	Motor Vehicle in Transport	Motor Vehicle in Transport	Unknown	Unknown	Moving Forward	Motor Vehicle in Transport	No Clear Contributing Action	Moving Forward	LAKE ST AT	-93.2754	44.94831	0	0
505518	10/2/2017, 7:45 AM	2017	7	Property Damage Only Crash	Municipal State Aid Street - MSAS	21ST AVE S	Rear to Side	Motor Vehicle in Transport	Motor Vehicle in Transport	No Clear Contributing Action	Unknown	Turning Left	Hit-And-Run Vehicle or Unknown Dri	No Clear Contributing Action	Moving Forward	LAKE ST AT	-93.2422	44.94856	0	0
512982	10/20/2017, 10:55 PM	2017	22	Minor Injury Crash	County State Aid Highway - CSAH	E LAKE ST	Angle	Motor Vehicle in Transport	Motor Vehicle in Transport	Unknown	Unknown	Turning Left	Motor Vehicle in Transport	No Clear Contributing Action	Moving Forward	LAKE ST AT	-93.2343	44.94836	0	0
510113	10/20/2017, 6:30 AM	2017	6	Minor Injury Crash	County State Aid Highway - CSAH	W LAKE ST	Angle	Motor Vehicle in Transport	Motor Vehicle in Transport	Unknown	Unknown	Moving Forward	Motor Vehicle in Transport	No Clear Contributing Action	Moving Forward	LAKE ST AT	-93.2883	44.94837	0	0
510424	10/21/2017, 11:30 AM	2017	11	Property Damage Only Crash	County State Aid Highway - CSAH	E LAKE ST	Sideways - Same Direction	Motor Vehicle in Transport	Hit-And-Run Vehicle or Unknown Dri	Unknown	Unknown	Moving Forward	Motor Vehicle in Transport	No Clear Contributing Action	Moving Forward	LAKE ST AT	-93.2412	44.94837	0	0
510438	10/21/2017, 3:15 PM	2017	15	Possible Injury Crash	Local (or City) Street - MUN	ELLIOT AVE S	Front to Front	Motor Vehicle in Transport	Motor Vehicle in Transport	Unknown	Unknown	Moving Forward	Motor Vehicle in Transport	No Clear Contributing Action	Moving Forward	LAKE ST AT	-93.2614	44.94838	0	0
510590	10/22/2017, 10:30 AM	2017	10	Property Damage Only Crash	County State Aid Highway - CSAH	W LAKE ST	Angle	Motor Vehicle in Transport	Hit-And-Run Vehicle or Unknown Dri	Unknown	Unknown	Moving Forward	Motor Vehicle in Transport	No Clear Contributing Action	Moving Forward	LAKE ST AT	-93.282	44.94832	0	0
510945	10/23/2017, 3:30 PM	2017	15	Property Damage Only Crash	Municipal State Aid Street - MSAS	36TH AVE S	Front to Front	Motor Vehicle in Transport	Motor Vehicle in Transport	Unknown	Unknown	Turning Right	Motor Vehicle in Transport	No Clear Contributing Action	Moving Forward	LAKE ST AT	-93.2204	44.9484	0	0
510884	10/23/2017, 4:16 PM	2017	16	Possible Injury Crash	Local (or City) Street - MUN	STEVENS AVE S	Front to Front	Motor Vehicle in Transport	Motor Vehicle in Transport	Unknown	Unknown	Moving Forward	Motor Vehicle in Transport	No Clear Contributing Action	Moving Forward	LAKE ST AT	-93.2754	44.94859	0	0
511438	10/25/2017, 4:40 PM	2017	16	Possible Injury Crash	County State Aid Highway - CSAH	E LAKE ST	Front to Front	Motor Vehicle in Transport	Motor Vehicle in Transport	Unknown	Unknown	Moving Forward	Motor Vehicle in Transport	No Clear Contributing Action	Moving Forward	LAKE ST AT	-93.2361	44.94849	1	0
511294	10/25/2017, 8:00 AM	2017	8	Property Damage Only Crash	County State Aid Highway - CSAH	E LAKE ST	Front to Front	Motor Vehicle in Transport	Motor Vehicle in Transport	Unknown	Unknown	Moving Forward	Motor Vehicle in Transport	No Clear Contributing Action	Moving Forward	LAKE ST AT	-93.2423	44.9484	0	0
511303	10/25/2017, 8:00 AM	2017	8	Property Damage Only Crash	County State Aid Highway - CSAH	E LAKE ST	Front to Front	Motor Vehicle in Transport	Motor Vehicle in Transport	Unknown	Unknown	Moving Forward	Motor Vehicle in Transport	No Clear Contributing Action	Moving Forward	LAKE ST AT	-93.2422	44.94845	0	0
511779	10/26/2017, 8:24 PM	2017	20	Minor Injury Crash	County State Aid Highway - CSAH	E LAKE ST	Angle	Motor Vehicle in Transport	Motor Vehicle in Transport	Unknown	Unknown	Moving Forward	Motor Vehicle in Transport	No Clear Contributing Action	Moving Forward	LAKE ST AT	-93.2317	44.94837	1	

490784	7/31/2017, 3:40 PM	2017	15	Property Damage Only Crash	County State Aid Highway - CSAH	E LAKE ST	Front to Rear	Motor Vehicle in Transport	Hit-And-Run Vehicle or Unknown Dri	Motor Vehicle in Transport	No Clear Contributing Action	Unknown	Motor Vehicle in Transport	No Clear Contributing Action	Vehicle Stopped or Stalled in Roadway	LAKE ST A	-93.2205	44.94833	0	0
474413	7/4/2017, 11:30 AM	2017	11	Property Damage Only Crash	County State Aid Highway - CSAH	E LAKE ST	Angle	Motor Vehicle in Transport	Motor Vehicle in Transport	Motor Vehicle in Transport	No Clear Contributing Action	Unknown	Hit-And-Run Vehicle or Unknown Dri	Motor Vehicle in Transport	Moving Forward	LAKE ST A	-93.2753	44.94835	0	0
475024	7/6/2017, 7:55 PM	2017	19	Possible Injury Crash	County State Aid Highway - CSAH	E LAKE ST	Front to Front	Motor Vehicle in Transport	Motor Vehicle in Transport	Motor Vehicle in Transport	Failure to Yield Right-of-Way	Turning Left	Motor Vehicle in Transport	No Clear Contributing Action	Moving Forward	LAKE ST A	-93.2754	44.94836	0	0
475172	7/7/2017, 10:15 AM	2017	10	Property Damage Only Crash	County State Aid Highway - CSAH	E LAKE ST	Angle	Fence, Not Barrier	Motor Vehicle in Transport	Motor Vehicle in Transport	Operated Motor Vehicle in Reckless or A	Moving Forward	Motor Vehicle in Transport	No Clear Contributing Action	Moving Forward	LAKE ST A	-93.2675	44.94834	0	0
475187	7/7/2017, 10:30 AM	2017	10	Property Damage Only Crash	County State Aid Highway - CSAH	W LAKE ST	Front to Front	Motor Vehicle in Transport	Motor Vehicle in Transport	Motor Vehicle in Transport	Entering Traffic Lane	Motor Vehicle in Transport	No Clear Contributing Action	Moving Forward	LAKE ST A	-93.2891	44.94836	0	0	
493105	8/10/2017, 3:20 PM	2017	15	Property Damage Only Crash	County State Aid Highway - CSAH	E LAKE ST	Front to Rear	Motor Vehicle in Transport	Hit-And-Run Vehicle or Unknown Dri	Motor Vehicle in Transport	Unknown	Moving Forward	Motor Vehicle in Transport	No Clear Contributing Action	Vehicle Stopped or Stalled in Roadway	LAKE ST A	-93.2773	44.94836	0	0
493215	8/10/2017, 9:18 PM	2017	21	Property Damage Only Crash	County State Aid Highway - CSAH	E LAKE ST	Unknown	Motor Vehicle in Transport	Motor Vehicle in Transport	Motor Vehicle in Transport	No Clear Contributing Action	Turning Left	Hit-And-Run Vehicle or Unknown Dri	Motor Vehicle in Transport	Vehicle Stopped or Stalled in Roadway	LAKE ST A	-93.2526	44.94846	0	0
494812	8/13/2017, 1:30 AM	2017	1	Property Damage Only Crash	County State Aid Highway - CSAH	W LAKE ST	Front to Rear	Motor Vehicle in Transport	Hit-And-Run Vehicle or Unknown Dri	Motor Vehicle in Transport	Operated Motor Vehicle in Careless, Neg	Moving Forward	Motor Vehicle in Transport	No Clear Contributing Action	Moving Forward	LAKE ST A	-93.2947	44.94838	0	0
494480	8/13/2017, 1:30 AM	2017	1	Minor Injury Crash	County State Aid Highway - CSAH	W LAKE ST	Front to Rear	Motor Vehicle in Transport	Hit-And-Run Vehicle or Unknown Dri	Motor Vehicle in Transport	Operated Motor Vehicle in Careless, Neg	Moving Forward	Motor Vehicle in Transport	No Clear Contributing Action	Moving Forward	LAKE ST A	-93.2945	44.94837	0	0
493738	8/13/2017, 3:15 PM	2017	15	Property Damage Only Crash	County State Aid Highway - CSAH	E LAKE ST	Front to Rear	Motor Vehicle in Transport	Motor Vehicle in Transport	Motor Vehicle in Transport	Failure to Yield Right-of-Way	Turning Right	Bicycle	Unknown	0	1	0	0		
494005	8/14/2017, 2:45 PM	2017	14	Property Damage Only Crash	Municipal State Aid Street - MSAS	CHICAGO AVE S	Front to Rear	Motor Vehicle in Transport	Hit-And-Run Vehicle or Unknown Dri	Motor Vehicle in Transport	Motor Vehicle in Transport	Moving Forward	Motor Vehicle in Transport	No Clear Contributing Action	Vehicle Stopped or Stalled in Roadway	LAKE ST A	-93.2627	44.94827	0	0
494224	8/15/2017, 6:45 PM	2017	18	Property Damage Only Crash	County State Aid Highway - CSAH	E LAKE ST	Sidewipe - Same Direction	Motor Vehicle in Transport	Hit-And-Run Vehicle or Unknown Dri	Motor Vehicle in Transport	Unknown	Moving Forward	Motor Vehicle in Transport	No Clear Contributing Action	Entering Traffic Lane	LAKE ST A	-93.2779	44.94834	0	0
494784	8/17/2017, 5:05 PM	2017	17	Property Damage Only Crash	County State Aid Highway - CSAH	17TH AVE S	Angle	Motor Vehicle in Transport	Hit-And-Run Vehicle or Unknown Dri	Motor Vehicle in Transport	No Clear Contributing Action	Moving Forward	Hit-And-Run Vehicle or Unknown Dri	Motor Vehicle in Transport	Moving Forward	LAKE ST A	-93.2498	44.94847	0	0
491311	8/22/2017, 9:05 PM	2017	20	Property Damage Only Crash	County State Aid Highway - CSAH	LYNDALE AVE S	Sidewipe - Same Direction	Motor Vehicle in Transport	Hit-And-Run Vehicle or Unknown Dri	Motor Vehicle in Transport	Improper Turn/Merge	Other	Motor Vehicle in Transport	No Clear Contributing Action	Moving Forward	LAKE ST A	-93.2881	44.94834	0	0
491157	8/22/2017, 9:00 AM	2017	9	Property Damage Only Crash	Municipal State Aid Street - MSAS	CHICAGO AVE S	Sidewipe - Same Direction	Motor Vehicle in Transport	Motor Vehicle in Transport	Motor Vehicle in Transport	Motor Vehicle in Transport	Motor Vehicle in Transport	Motor Vehicle in Transport	No Clear Contributing Action	Changing Lanes	LAKE ST A	-93.2634	44.94835	0	0
495759	8/22/2017, 11:05 AM	2017	11	Property Damage Only Crash	County State Aid Highway - CSAH	W LAKE ST	Front to Rear	Motor Vehicle in Transport	Motor Vehicle in Transport	Motor Vehicle in Transport	Driver Distracted	Moving Forward	Motor Vehicle in Transport	No Clear Contributing Action	Vehicle Stopped or Stalled in Roadway	LAKE ST A	-93.2781	44.94831	0	0
496170	8/23/2017, 5:57 PM	2017	17	Possible Injury Crash	County State Aid Highway - CSAH	E LAKE ST	Sidewipe - Opposing	Motor Vehicle in Transport	Motor Vehicle in Transport	Motor Vehicle in Transport	Driver Distracted	Turning Left	Motor Vehicle in Transport	Unknown	Moving Forward	LAKE ST A	-93.2756	44.94847	0	0
496225	8/23/2017, 6:45 PM	2017	18	Property Damage Only Crash	Local (or City) Street - MUN	DEAN BLVD	Front to Rear	Motor Vehicle in Transport	Motor Vehicle in Transport	Motor Vehicle in Transport	Driver Speeding	Moving Forward	Motor Vehicle in Transport	No Clear Contributing Action	Moving Forward	EXCELSIOR	-93.3165	44.94913	0	0
497008	8/27/2017, 12:00 AM	2017	0	Possible Injury Crash	Municipal State Aid Street - MSAS	2ND AVE S	Sidewipe - Same Direction	Motor Vehicle in Transport	Motor Vehicle in Transport	Motor Vehicle in Transport	No Clear Contributing Action	Turning Left	Motor Vehicle in Transport	No Clear Contributing Action	Moving Forward	LAKE ST A	-93.2741	44.94847	0	0
497300	8/28/2017, 2:15 PM	2017	14	Property Damage Only Crash	County State Aid Highway - CSAH	E LAKE ST	Sidewipe - Same Direction	Motor Vehicle in Transport	Motor Vehicle in Transport	Motor Vehicle in Transport	Operated Motor Vehicle in Careless, Neg	Moving Forward	Motor Vehicle in Transport	Unknown	Moving Forward	LAKE ST A	-93.2403	44.94828	0	0
497328	8/28/2017, 5:15 PM	2017	17	Property Damage Only Crash	County State Aid Highway - CSAH	E LAKE ST	Sidewipe - Same Direction	Motor Vehicle in Transport	Motor Vehicle in Transport	Motor Vehicle in Transport	No Clear Contributing Action	Vehicle Stopped or Stalled in Roadway	Motor Vehicle in Transport	Improper Passing	Turning Right	LAKE ST A	-93.2328	44.94839	0	0
497525	8/29/2017, 3:30 PM	2017	13	Property Damage Only Crash	County State Aid Highway - CSAH	W LAKE ST	Sidewipe - Same Direction	Motor Vehicle in Transport	Motor Vehicle in Transport	Motor Vehicle in Transport	Other Contributing Action	Turning Left	Motor Vehicle in Transport	No Clear Contributing Action	Turning Left	LAKE ST A	-93.3055	44.94851	0	0
497582	8/29/2017, 4:00 PM	2017	16	Property Damage Only Crash	Municipal State Aid Street - MSAS	BLAISDELL AVE S	Angle	Motor Vehicle in Transport	Motor Vehicle in Transport	Motor Vehicle in Transport	Disregard Other Traffic Signs	Moving Forward	Motor Vehicle in Transport	No Clear Contributing Action	Moving Forward	LAKE ST A	-93.2796	44.94849	0	0
497457	8/29/2017, 4:45 AM	2017	11	Property Damage Only Crash	Local (or City) Street - MUN	10TH AVE S	Sidewipe - Same Direction	Motor Vehicle in Transport	Hit-And-Run Vehicle or Unknown Dri	Motor Vehicle in Transport	Wrong Side or Wrong Way	Moving Forward	Motor Vehicle in Transport	No Clear Contributing Action	Turning Left	LAKE ST A	-93.2779	44.94833	1	0
491374	8/3/2017, 8:15 AM	2017	8	Property Damage Only Crash	Local (or City) Street - MUN	10TH AVE S	Front to Front	Motor Vehicle in Transport	Hit-And-Run Vehicle or Unknown Dri	Motor Vehicle in Transport	Moving Forward	Motor Vehicle in Transport	Unknown	Unknown	LAKE ST A	-93.2601	44.94984	1	0	
497840	8/30/2017, 6:52 PM	2017	18	Possible Injury Crash	County State Aid Highway - CSAH	W LAKE ST	Angle	Motor Vehicle in Transport	Motor Vehicle in Transport	Motor Vehicle in Transport	No Clear Contributing Action	Moving Forward	Motor Vehicle in Transport	Failure to Yield Right-of-Way	Turning Left	LAKE ST A	-93.2819	44.94835	0	0
491886	8/5/2017, 1:05 PM	2017	13	Property Damage Only Crash	County State Aid Highway - CSAH	E LAKE ST	Front to Rear	Motor Vehicle in Transport	Motor Vehicle in Transport	Motor Vehicle in Transport	No Clear Contributing Action	Vehicle Stopped or Stalled in Roadway	Motor Vehicle in Transport	No Clear Contributing Action	Moving Forward	LAKE ST A	-93.2768	44.94848	0	0
491804	8/5/2017, 12:00 AM	2017	0	Possible Injury Crash	County State Aid Highway - CSAH	W LAKE ST	Sidewipe - Same Direction	Motor Vehicle in Transport	Motor Vehicle in Transport	Motor Vehicle in Transport	Failure to Yield Right-of-Way	Making a U Turn	Motor Vehicle in Transport	No Clear Contributing Action	Moving Forward	LAKE ST A	-93.2877	44.94831	0	0
491982	8/6/2017, 1:55 AM	2017	1	Property Damage Only Crash	County State Aid Highway - CSAH	W LAKE ST	Sidewipe - Same Direction	Motor Vehicle in Transport	Hit-And-Run Vehicle or Unknown Dri	Motor Vehicle in Transport	Unknown	Changing Lanes	Motor Vehicle in Transport	No Clear Contributing Action	Moving Forward	LAKE ST A	-93.2975	44.94841	0	0
492381	8/7/2017, 3:05 PM	2017	15	Property Damage Only Crash	County State Aid Highway - CSAH	E LAKE ST	Angle	Motor Vehicle in Transport	Motor Vehicle in Transport	Motor Vehicle in Transport	No Clear Contributing Action	Moving Forward	Motor Vehicle in Transport	No Clear Contributing Action	Moving Forward	LAKE ST A	-93.2742	44.94834	0	0
492174	8/7/2017, 3:06 AM	2017	3	Property Damage Only Crash	County State Aid Highway - CSAH	W LAKE ST	Sidewipe - Opposing	Motor Vehicle in Transport	Motor Vehicle in Transport	Motor Vehicle in Transport	Operated Motor Vehicle in Careless, Neg	Moving Forward	Motor Vehicle in Transport	No Clear Contributing Action	Moving Forward	LAKE ST A	-93.2913	44.94836	0	0
492945	8/9/2017, 8:50 PM	2017	20	Property Damage Only Crash	County State Aid Highway - CSAH	W LAKE ST	Sidewipe - Same Direction	Motor Vehicle in Transport	Hit-And-Run Vehicle or Unknown Dri	Motor Vehicle in Transport	Turning Left	Motor Vehicle in Transport	No Clear Contributing Action	Moving Forward	LAKE ST A	-93.2798	44.94834	0	0	
500383	9/10/2017, 11:35 AM	2017	11	Minor Injury Crash	Municipal State Aid Street - MSAS	NICOLLET AVE S	Angle	Motor Vehicle in Transport	Hit-And-Run Vehicle or Unknown Dri	Motor Vehicle in Transport	Turning Right	Motor Vehicle in Transport	No Clear Contributing Action	Moving Forward	LAKE ST A	-93.2779	44.94833	1	0	
500236	9/10/2017, 3:20 PM	2017	15	Property Damage Only Crash	County State Aid Highway - CSAH	E LAKE ST	Front to Rear	Motor Vehicle in Transport	Motor Vehicle in Transport	Motor Vehicle in Transport	Unknown	Swerved or Attempt to Avoid	Motor Vehicle in Transport	No Clear Contributing Action	Vehicle Stopped or Stalled in Roadway	LAKE ST A	-93.2756	44.94839	0	0
500370	9/11/2017, 7:30 AM	2017	7	Property Damage Only Crash	Municipal State Aid Street - MSAS	BLOOMINGTON AVE S	Front to Rear	Motor Vehicle in Transport	Hit-And-Run Vehicle or Unknown Dri	Motor Vehicle in Transport	No Clear Contributing Action	Moving Forward	Motor Vehicle in Transport	No Clear Contributing Action	Vehicle Stopped or Stalled in Roadway	LAKE ST A	-93.2525	44.94821	0	0
500457	9/11/2017, 9:56 AM	2017	9	Property Damage Only Crash	Municipal State Aid Street - MSAS	27TH AVE S	Other Post, Pole or Support	Motor Vehicle in Transport	Motor Vehicle in Transport	Motor Vehicle in Transport	No Clear Contributing Action	Moving Forward	Motor Vehicle in Transport	Unknown	LAKE ST A	-93.2331	44.94983	0	0	
502034	9/12/2017, 1:15 PM	2017	13	Possible Injury Crash	County State Aid Highway - CSAH	E LAKE ST	Front to Rear	Motor Vehicle in Transport	Motor Vehicle in Transport	Motor Vehicle in Transport	No Clear Contributing Action	Moving Forward	Motor Vehicle in Transport	No Clear Contributing Action	Vehicle Stopped or Stalled in Roadway	LAKE ST A	-93.2616	44.94839	0	0
501004	9/13/2017, 6:18 PM	2017	18	Serious Injury Crash	Municipal State Aid Street - MSAS	2ND AVE S	Other	Motor Vehicle in Transport	Motor Vehicle in Transport	Motor Vehicle in Transport	Operated Motor Vehicle in Careless, Neg	Moving Forward	Motor Vehicle in Transport	No Clear Contributing Action	Moving Forward	LAKE ST A	-93.2741	44.94884	0	0
501296	9/14/2017, 6:00 PM	2017	18	Property Damage Only Crash	Local (or City) Street - MUN	22ND AVE S	Other	Motor Vehicle in Transport	Motor Vehicle in Transport	Motor Vehicle in Transport	Unknown	Turning Left	Motor Vehicle in Transport	Unknown	Moving Forward	LAKE ST A	-93.2404	44.94824	0	0
501601	9/16/2017, 12:43 AM	2017	0	Property Damage Only Crash	County State Aid Highway - CSAH	E LAKE ST	Sidewipe - Same Direction	Motor Vehicle in Transport	Hit-And-Run Vehicle or Unknown Dri	Motor Vehicle in Transport	Unknown	Motor Vehicle in Transport	No Clear Contributing Action	Moving Forward	LAKE ST A	-93.2498	44.94874	0	0	
502044	9/18/2017, 8:00 AM	2017	8	Property Damage Only Crash	County State Aid Highway - CSAH	E LAKE ST	Other	Motor Vehicle in Transport	Hit-And-Run Vehicle or Unknown Dri	Motor Vehicle in Transport	Turning Right	Motor Vehicle in Transport	No Clear Contributing Action	Moving Forward	LAKE ST A	-93.2525	44.94839	0	0	
502954	9/21/2017, 5:40 PM	2017	17	Possible Injury Crash	County State Aid Highway - CSAH	26TH AVE S	Sidewipe - Opposing	Motor Vehicle in Transport	Hit-And-Run Vehicle or Unknown Dri	Motor Vehicle in Transport	Unknown	Motor Vehicle in Transport	No Clear Contributing Action	Moving Forward	LAKE ST A	-93.2343	44.94845	0	0	
503029	9/22/2017, 9:36 PM	2017	21	Property Damage Only Crash	County State Aid Highway - CSAH	E LAKE ST	Other	Motor Vehicle in Transport	Motor Vehicle in Transport	Motor Vehicle in Transport	Unknown	Turning Left	Motor Vehicle in Transport	Unknown	Moving Forward	LAKE ST A	-93.2779	44.94833	0	0
503289	9/22/2017, 10:09 PM	2017	22	Minor Injury Crash	County State Aid Highway - CSAH	E LAKE ST	Other	Fixed Object	Other Contributing Action	Motor Vehicle in Transport	Turning Left	Motor Vehicle in Transport	Unknown	Unknown	LAKE ST A	-93.233	44.94836	0	0	
503317	9/23/2017, 12:33 AM	2017	0	Property Damage Only Crash	County State Aid Highway - CSAH	W LAKE ST	Front to Rear	Motor Vehicle in Transport	Motor Vehicle in Transport	Motor Vehicle in Transport	Other	Moving Forward	Motor Vehicle in Transport	Unknown	Vehicle Stopped or Stalled in Roadway	LAKE ST A	-93.3056	44.94852	0	0
503749	9/23/2017, 5:18 AM	2017	5	Property Damage Only Crash	County State Aid Highway - CSAH	W LAKE ST	Curb	Motor Vehicle in Transport	Motor Vehicle in Transport	Motor Vehicle in Transport	Driver Speeding	Changing Lanes	Motor Vehicle in Transport	Unknown	Vehicle Stopped or Stalled in Roadway	LAKE ST A	-93.2935	44.94835	0	0
503527	9/24/2017, 12:30 AM	2017	0	Property Damage Only Crash	County State Aid Highway - CSAH	W LAKE ST	Sidewipe - Same Direction	Motor Vehicle in Transport	Hit-And-Run Vehicle or Unknown Dri	Motor Vehicle in Transport	Moving Forward	Motor Vehicle in Transport	Other Contributing Action	Vehicle Stopped or Stalled in Roadway	LAKE ST A	-93.3048	44.94844	0	0	
504306	9/27/2017, 10:20 AM	2017	10	Possible Injury Crash	County State Aid Highway - CSAH	E LAKE ST	Angle	Motor Vehicle in Transport	Motor Vehicle in Transport	Motor Vehicle in Transport	No Clear Contributing Action	Turning Left	Motor Vehicle in Transport	No Clear Contributing Action	Moving Forward	LAKE ST A	-93.2654	44.94834	0	0
504653	9/28/2017, 4:00 PM	2017	16	Property Damage Only Crash	Local (or City) Street - MUN	17TH AVE S	Sidewipe - Same Direction	Motor Vehicle in Transport	Motor Vehicle in Transport	Motor Vehicle in Transport	Failed to Keep in Proper Lane	Slowing	Motor Vehicle in Transport	No Clear Contributing Action	Vehicle Stopped or Stalled in Roadway	LAKE ST A	-93.2498	44.94842	0	0
504671	9/28/2017, 5:05 PM	2017	17	Property Damage Only Crash	County State Aid Highway - CSAH	E LAKE ST	Angle	Motor Vehicle in Transport	Hit-And-Run Vehicle or Unknown Dri	Motor Vehicle in Transport	No Clear Contributing Action	Moving Forward	Motor Vehicle in Transport	No Clear Contributing Action	Moving Forward	LAKE ST A	-93.2317	44.94836	0	0
504716	9/28/2017, 8:00 PM	2017	20	Possible Injury Crash	County State Aid Highway - CSAH	E LAKE ST	Other	Motor Vehicle in Transport	Motor Vehicle in Transport	Motor Vehicle in Transport	No Clear Contributing Action	Moving Forward	Motor Vehicle in Transport	No Clear Contributing Action	Moving Forward	LAKE ST A	-93.2524	44.94844	1	0
504909	9/29/2017, 7:50 PM	2017	15	Property Damage Only Crash	County State Aid Highway - CSAH	W LAKE ST	Other	Motor Vehicle in Transport	Motor Vehicle in Transport	Motor Vehicle in Transport	No Clear Contributing Action	Motor Vehicle in Transport	No Clear Contributing Action	Moving Forward	LAKE ST A	-93.2798	44.94841	0	0	
505121	9/30/2017, 1:23 PM	2017	13	Possible Injury Crash	County State Aid Highway - CSAH	W LAKE ST	Front to Rear	Motor Vehicle in Transport	Motor Vehicle in Transport	Motor Vehicle in Transport	No Clear Contributing Action	Moving Forward	Motor Vehicle in Transport	No Clear Contributing Action	Moving Forward	LAKE ST A	-93.2941	44.94884	0	0
498895	9/4/2017, 7:00 PM	2017	19	Property Damage Only Crash	County State Aid Highway - CSAH	W LAKE ST	Front to Rear	Motor Vehicle in Transport	Motor Vehicle in Transport	Motor Vehicle in Transport	No Clear Contributing Action	Vehicle Stopped or Stalled in Hit-And-Run Vehicle or Unknown Dri	Motor Vehicle in							

600872	5/30/2018, 9:35 PM	2018	21	Property Damage Only Crash	Municipal State Aid Street - MSAS	HENNEPIN AVE S	Sideswipe - Same Direction	Motor Vehicle in Transport	Motor Vehicle in Transport	No Clear Contributing Action	Turning Left	Hit-And-Run Vehicle or Unknown Dri	Turning Left	LAKE ST AF	-93.2983	44.94839	0	0				
597804	5/4/2018, 3:55 PM	2018	15	Property Damage Only Crash	Municipal State Aid Street - MSAS	CHICAGO AVE S	Sideswipe - Same Direction	Motor Vehicle in Transport	Motor Vehicle in Transport	No Clear Contributing Action	Moving Forward	Motor Vehicle in Transport	Vehicle Stopped or Stalled in Roadway	LAKE ST AF	-93.2626	44.94824	0	0				
598262	5/4/2018, 6:20 PM	2018	18	Possible Injury Crash	County State Aid Highway - CSAH	W LAKE ST	Angle	Motor Vehicle in Transport	Motor Vehicle in Transport	No Clear Contributing Action	Turning Left	Motor Vehicle in Transport	Moving Forward		-93.2887	44.94844	0	0				
595273	5/4/2018, 7:15 PM	2018	19	Property Damage Only Crash	County State Aid Highway - CSAH	W LAKE ST	Sideswipe - Same Direction	Motor Vehicle in Transport	Motor Vehicle in Transport	No Clear Contributing Action	Moving Forward	Motor Vehicle in Transport	Moving Forward		-93.3202	44.94844	0	0				
595448	5/2/2018, 8:15 PM	2018	20	Property Damage Only Crash	County State Aid Highway - CSAH	W LAKE ST	Front to Rear	Motor Vehicle in Transport	Motor Vehicle in Transport	No Clear Contributing Action	Moving Forward	Motor Vehicle in Transport	Moving Forward	LAKE ST AF	-93.2754	44.94836	0	0				
595746	5/7/2018, 1:22 PM	2018	13	Minor Injury Crash	County State Aid Highway - CSAH	E LAKE ST	Front to Rear	Motor Vehicle in Transport	Motor Vehicle in Transport	No Clear Contributing Action	Moving Forward	Motor Vehicle in Transport	Moving Forward	LAKE ST AF	-93.2126	44.94837	0	1				
595856	5/7/2018, 8:51 PM	2018	20	Property Damage Only Crash	County State Aid Highway - CSAH	E LAKE ST	Front to Rear	Motor Vehicle in Transport	Motor Vehicle in Transport	No Clear Contributing Action	Slowing	Hit-And-Run Vehicle or Unknown Dri	Moving Forward	LAKE ST AF	-93.2741	44.94834	0	0				
596053	5/8/2018, 4:40 PM	2018	16	Possible Injury Crash	County State Aid Highway - CSAH	E LAKE ST	Other	Motor Vehicle in Transport	Motor Vehicle in Transport	Improper Turn/Merge	Turning Left	Motor Vehicle in Transport	Moving Forward	Motor Vehicle in Transport	Motor Vehicle in Transport	No Clear Contributing Action	Vehicle Stopped or Stalled in Roadway	LAKE ST AF	-93.236	44.94841	0	0
596095	5/8/2018, 9:05 PM	2018	21	Property Damage Only Crash	County State Aid Highway - CSAH	E LAKE ST	Angle	Motor Vehicle in Transport	Motor Vehicle in Transport	No Clear Contributing Action	Moving Forward	Motor Vehicle in Transport	Moving Forward	LAKE ST AF	-93.2728	44.94835	0	0				
596178	5/9/2018, 12:30 PM	2018	12	Possible Injury Crash	Municipal State Aid Street - MSAS	BLAISDELL AVE S	Front to Rear	Motor Vehicle in Transport	Motor Vehicle in Transport	No Clear Contributing Action	Turning Right	Motor Vehicle in Transport	Moving Forward	LAKE ST AF	-93.2798	44.94843	1	0				
606604	6/11/2018, 6:30 AM	2018	6	Property Damage Only Crash	County State Aid Highway - CSAH	E LAKE ST	Front to Rear	Motor Vehicle in Transport	Motor Vehicle in Transport	Unknown	Moving Forward	Motor Vehicle in Transport	Moving Forward	LAKE ST AF	-93.2653	44.94831	0	0				
603874	6/12/2018, 9:47 PM	2018	21	Minor Injury Crash	County State Aid Highway - CSAH	W LAKE ST	Front to Rear	Motor Vehicle in Transport	Motor Vehicle in Transport	Unknown	Turning Left	Motor Vehicle in Transport	Moving Forward	LAKE ST AF	-93.2881	44.94836	0	1				
605583	6/13/2018, 11:45 PM	2018	23	Possible Injury Crash	County State Aid Highway - CSAH	W LAKE ST	Front to Rear	Motor Vehicle in Transport	Motor Vehicle in Transport	Unknown	Moving Forward	Motor Vehicle in Transport	Moving Forward	LAKE ST AF	-93.2875	44.94834	0	1				
604270	6/14/2018, 3:10 PM	2018	15	Property Damage Only Crash	County State Aid Highway - CSAH	E LAKE ST	Front to Rear	Motor Vehicle in Transport	Motor Vehicle in Transport	Other Contributing Action	Moving Forward	Motor Vehicle in Transport	Moving Forward	LAKE ST AF	-93.2768	44.94835	0	0				
604507	6/14/2018, 6:23 PM	2018	18	Property Damage Only Crash	County State Aid Highway - CSAH	E LAKE ST	Angle	Motor Vehicle in Transport	Motor Vehicle in Transport	No Clear Contributing Action	Moving Forward	Motor Vehicle in Transport	Moving Forward	LAKE ST AF	-93.2626	44.94837	0	0				
604562	6/15/2018, 5:00 PM	2018	17	Property Damage Only Crash	County State Aid Highway - CSAH	E LAKE ST	Angle	Motor Vehicle in Transport	Motor Vehicle in Transport	No Clear Contributing Action	Moving Forward	Hit-And-Run Vehicle or Unknown Dri	Moving Forward	LAKE ST AF	-93.274	44.94834	0	0				
605706	6/16/2018, 7:02 PM	2018	19	Possible Injury Crash	County State Aid Highway - CSAH	W LAKE ST	Angle	Motor Vehicle in Transport	Motor Vehicle in Transport	No Clear Contributing Action	Moving Forward	Motor Vehicle in Transport	Turning Left	Motor Vehicle in Transport	Motor Vehicle in Transport	No Clear Contributing Action	Slowing	EXCELSIOR	-93.3165	44.94901	0	0
605004	6/17/2018, 8:45 PM	2018	16	Possible Injury Crash	Municipal State Aid Street - MSAS	BLOOMINGTON AVE S	Sideswipe - Same Direction	Motor Vehicle in Transport	Motor Vehicle in Transport	Failure to Yield Right-of-Way	Parked or Entering or Leaving	Motor Vehicle in Transport	Moving Forward	LAKE ST AF	-93.2524	44.94856	0	0				
605851	6/18/2018, 1:30 PM	2018	13	Possible Injury Crash	County State Aid Highway - CSAH	E LAKE ST	Front to Rear	Motor Vehicle in Transport	Motor Vehicle in Transport	No Clear Contributing Action	Moving Forward	Motor Vehicle in Transport	Vehicle Stopped or Stalled in Roadway	LAKE ST AF	-93.2679	44.94833	0	0				
601553	6/2/2018, 4:49 PM	2018	16	Property Damage Only Crash	Municipal State Aid Street - MSAS	COLLETT AVE S	Front to Rear	Motor Vehicle in Transport	Motor Vehicle in Transport	No Clear Contributing Action	Moving Forward	Motor Vehicle in Transport	Moving Forward	LAKE ST AF	-93.2779	44.94833	0	0				
605852	6/20/2018, 3:50 PM	2018	15	Possible Injury Crash	County State Aid Highway - CSAH	E LAKE ST	Front to Rear	Motor Vehicle in Transport	Motor Vehicle in Transport	No Clear Contributing Action	Turning Right	Motor Vehicle in Transport	Moving Forward	LAKE ST AF	-93.2416	44.9484	1	0				
606023	6/21/2018, 3:55 PM	2018	15	Possible Injury Crash	Local (or City) Street - MUN	10TH AVE S	Front to Rear	Motor Vehicle in Transport	Motor Vehicle in Transport	Operated Motor Vehicle in Careless, Neg	Moving Forward	Motor Vehicle in Transport	Vehicle Stopped or Stalled in Roadway	Motor Vehicle in Transport	Motor Vehicle in Transport	No Clear Contributing Action	Vehicle Stopped or Stalled in Roadway	LAKE ST AF	-93.2601	44.94838	0	0
606376	6/25/2018, 11:10 AM	2018	1	Property Damage Only Crash	Local (or City) Street - MUN	3RD AVE S	Angle	Motor Vehicle in Transport	Motor Vehicle in Transport	No Clear Contributing Action	Moving Forward	Hit-And-Run Vehicle or Unknown Dri	Moving Forward	LAKE ST AF	-93.2729	44.94833	0	0				
606953	6/26/2018, 4:25 PM	2018	16	Property Damage Only Crash	County State Aid Highway - CSAH	E LAKE ST	Front to Rear	Motor Vehicle in Transport	Motor Vehicle in Transport	Following Too Closely	Moving Forward	Motor Vehicle in Transport	Slowing	LAKE ST AF	-93.2652	44.94845	0	0				
607331	6/28/2018, 8:05 AM	2018	8	Minor Injury Crash	Local (or City) Street - MUN	STEVENS AVE S	Angle	Motor Vehicle in Transport	Motor Vehicle in Transport	No Clear Contributing Action	Moving Forward	Motor Vehicle in Transport	Moving Forward	EXCELSIOR	-93.3181	44.94844	0	0				
607682	6/29/2018, 2:55 PM	2018	14	Property Damage Only Crash	Local (or City) Street - MUN	W LAKE ST	Sideswipe - Same Direction	Motor Vehicle in Transport	Motor Vehicle in Transport	Hit-And-Run Vehicle or Unknown Dri	Changing Lanes	Motor Vehicle in Transport	Moving Forward	LAKE ST AF	-93.284	44.94836	0	0				
607774	6/30/2018, 2:52 AM	2018	2	Minor Injury Crash	County State Aid Highway - CSAH	E LAKE ST	Unknown	Motor Vehicle in Transport	Motor Vehicle in Transport	Unknown	Moving Forward	Motor Vehicle in Transport	Turning Left	LAKE ST AF	-93.2525	44.94837	0	0				
602638	6/7/2018, 1:15 PM	2018	13	Possible Injury Crash	County State Aid Highway - CSAH	E LAKE ST	Front to Rear	Motor Vehicle in Transport	Motor Vehicle in Transport	No Clear Contributing Action	Moving Forward	Hit-And-Run Vehicle or Unknown Dri	Moving Forward	Motor Vehicle in Transport	Parked/Stalled Motor Vehicle	Unknown	LAKE ST AF	-93.2728	44.94835	0	0	
602525	6/7/2018, 12:35 AM	2018	0	Property Damage Only Crash	Municipal State Aid Street - MSAS	1ST AVE S	Angle	Motor Vehicle in Transport	Motor Vehicle in Transport	Unknown	Moving Forward	Motor Vehicle in Transport	Moving Forward	LAKE ST AF	-93.2766	44.94833	0	0				
603082	6/9/2018, 12:01 PM	2018	12	Property Damage Only Crash	County State Aid Highway - CSAH	W LAKE ST	Sideswipe - Same Direction	Motor Vehicle in Transport	Motor Vehicle in Transport	Improper Turn/Merge	Turning Right	Motor Vehicle in Transport	Moving Forward	LAKE ST AF	-93.2814	44.94833	0	0				
609830	7/10/2018, 10:15 AM	2018	10	Property Damage Only Crash	County State Aid Highway - CSAH	E LAKE ST	Front to Rear	Motor Vehicle in Transport	Motor Vehicle in Transport	No Clear Contributing Action	Vehicle Stopped or Stalled in Roadway	Motor Vehicle in Transport	Moving Forward	LAKE ST AF	-93.2388	44.94829	0	0				
602218	7/11/2018, 9:19 PM	2018	21	Minor Injury Crash	Municipal State Aid Street - MSAS	CHICAGO AVE S	Angle	Motor Vehicle in Transport	Motor Vehicle in Transport	Hit-And-Run Vehicle or Unknown Dri	Turning Left	Motor Vehicle in Transport	Moving Forward	LAKE ST AF	-93.2627	44.94828	0	0				
620655	7/13/2018, 2:51 PM	2018	15	Minor Injury Crash	County State Aid Highway - CSAH	E LAKE ST	Front to Rear	Motor Vehicle in Transport	Motor Vehicle in Transport	No Clear Contributing Action	Moving Forward	Motor Vehicle in Transport	Vehicle Stopped or Stalled in Roadway	LAKE ST AF	-93.2524	44.94839	0	0				
620508	8/13/2018, 9:00 AM	2018	8	Property Damage Only Crash	County State Aid Highway - CSAH	EXCELSIOR BLVD	Front to Front	Motor Vehicle in Transport	Motor Vehicle in Transport	Failure to Yield Right-of-Way	Backing	Motor Vehicle in Transport	Moving Forward	EXCELSIOR	-93.3181	44.94844	0	0				
620803	7/14/2018, 2:00 PM	2018	14	Property Damage Only Crash	County State Aid Highway - CSAH	E LAKE ST	Front to Rear	Motor Vehicle in Transport	Motor Vehicle in Transport	Unknown	Backing	Motor Vehicle in Transport	Moving Forward	LAKE ST AF	-93.2729	44.94834	0	0				
620839	7/14/2018, 5:30 PM	2018	17	Property Damage Only Crash	County State Aid Highway - CSAH	E LAKE ST	Front to Rear	Motor Vehicle in Transport	Motor Vehicle in Transport	Other Contributing Action	Other	Motor Vehicle in Transport	Moving Forward	LAKE ST AF	-93.2358	44.94832	0	0				
620883	7/14/2018, 8:30 PM	2018	20	Property Damage Only Crash	County State Aid Highway - CSAH	W LAKE ST	Sideswipe - Same Direction	Motor Vehicle in Transport	Motor Vehicle in Transport	Operated Motor Vehicle in Careless, Neg	Moving Forward	Motor Vehicle in Transport	Moving Forward	LAKE ST AF	-93.3002	44.94836	0	0				
620904	7/14/2018, 8:47 PM	2018	20	Possible Injury Crash	County State Aid Highway - CSAH	PORTLAND AVE S	Front to Rear	Motor Vehicle in Transport	Motor Vehicle in Transport	No Clear Contributing Action	Moving Forward	Motor Vehicle in Transport	Moving Forward	LAKE ST AF	-93.2678	44.94829	0	0				
621088	7/15/2018, 6:08 PM	2018	18	Property Damage Only Crash	County State Aid Highway - CSAH	E LAKE ST	Front to Rear	Motor Vehicle in Transport	Motor Vehicle in Transport	Hit-And-Run Vehicle or Unknown Dri	Moving Forward	Motor Vehicle in Transport	Moving Forward	LAKE ST AF	-93.2741	44.94833	0	0				
621381	7/17/2018, 9:45 AM	2018	9	Minor Injury Crash	County State Aid Highway - CSAH	E LAKE ST	Angle	Motor Vehicle in Transport	Motor Vehicle in Transport	No Clear Contributing Action	Moving Forward	Motor Vehicle in Transport	Turning Left	LAKE ST AF	-93.2204	44.94837	0	0				
622328	7/21/2018, 2:02 AM	2018	2	Property Damage Only Crash	County State Aid Highway - CSAH	W LAKE ST	Front to Rear	Motor Vehicle in Transport	Motor Vehicle in Transport	Hit-And-Run Vehicle or Unknown Dri	Moving Forward	Hit-And-Run Vehicle or Unknown Dri	Moving Forward	Motor Vehicle in Transport	Motor Vehicle in Transport	No Clear Contributing Action	Vehicle Stopped or Stalled in Roadway	LAKE ST AF	-93.2881	44.94836	0	0
622436	7/21/2018, 3:15 PM	2018	15	Property Damage Only Crash	County State Aid Highway - CSAH	E LAKE ST	Front to Rear	Motor Vehicle in Transport	Motor Vehicle in Transport	Improper Turn/Merge	Moving Forward	Motor Vehicle in Transport	Moving Forward	LAKE ST AF	-93.2524	44.94839	0	1				
622339	7/21/2018, 3:15 PM	2018	17	Property Damage Only Crash	Local (or City) Street - MUN	17TH AVE S	Angle	Motor Vehicle in Transport	Motor Vehicle in Transport	Following Too Closely	Moving Forward	Motor Vehicle in Transport	Vehicle Stopped or Stalled in Roadway	LAKE ST AF	-93.288	44.94851	0	0				
622482	7/21/2018, 8:01 PM	2018	20	Possible Injury Crash	County State Aid Highway - CSAH	E LAKE ST	Angle	Motor Vehicle in Transport	Motor Vehicle in Transport	Improper Passing	Moving Forward	Motor Vehicle in Transport	Turning Left	LAKE ST AF	-93.2729	44.94832	0	0				
623193	7/24/2018, 4:35 PM	2018	16	Possible Injury Crash	Municipal State Aid Street - MSAS	BLAISDELL AVE S	Front to Rear	Motor Vehicle in Transport	Motor Vehicle in Transport	Hit-And-Run Vehicle or Unknown Dri	Moving Forward	Motor Vehicle in Transport	Turning Left	LAKE ST AF	-93.2797	44.94836	1	0				
623938	7/28/2018, 11:00 AM	2018	11	Property Damage Only Crash	County State Aid Highway - CSAH	W LAKE ST	Angle	Motor Vehicle in Transport	Motor Vehicle in Transport	Unknown	Moving Forward	Motor Vehicle in Transport	Turning Left	LAKE ST AF	-93.2882	44.94834	0	0				
624023	7/28/2018, 6:15 PM	2018	18	Property Damage Only Crash	Local (or City) Street - MUN	PILLSBURY AVE S	Front to Rear	Motor Vehicle in Transport	Motor Vehicle in Transport	No Clear Contributing Action	Turning Left	Hit-And-Run Vehicle or Unknown Dri	Turning Left	LAKE ST AF	-93.2814	44.94832	0	0				
624020	7/28/2018, 8:25 PM	2018	20	Property Damage Only Crash	County State Aid Highway - CSAH	CEDAR AVE S	Angle	Motor Vehicle in Transport	Motor Vehicle in Transport	No Clear Contributing Action	Moving Forward	Motor Vehicle in Transport	Turning Left	LAKE ST AF	-93.2474	44.94842	0	0				
608763	7/3/2018, 3:15 PM	2018	15	Property Damage Only Crash	Local (or City) Street - MUN	W RIVER PKWY	Angle	Motor Vehicle in Transport	Motor Vehicle in Transport	Disregard Other Traffic Signs	Moving Forward	Motor Vehicle in Transport	Moving Forward	LAKE ST AF	-93.2056	44.94846	0	0				
625455	7/31/2018, 3:15 PM	2018	15	Property Damage Only Crash	County State Aid Highway - CSAH	PORTLAND AVE S	Sideswipe - Same Direction	Motor Vehicle in Transport	Motor Vehicle in Transport	Wrong Side or Wrong Way	Moving Forward	Motor Vehicle in Transport	Moving Forward	LAKE ST AF	-93.2678	44.94837	0	0				
608772	7/4/2018, 5:50 PM	2018	17	Possible Injury Crash	County State Aid Highway - CSAH	E LAKE ST	Sideswipe - Opposing	Motor Vehicle in Transport	Motor Vehicle in Transport	Moving Forward	Moving Forward	Motor Vehicle in Transport	Moving Forward	LAKE ST AF	-93.2765	44.94836	0	0				
605132	7/6/2018, 2:16 PM	2018	14	Property Damage Only Crash	County State Aid Highway - CSAH	LYNDALE AVE S	Sideswipe - Same Direction	Motor Vehicle in Transport	Motor Vehicle in Transport	Hit-And-Run Vehicle or Unknown Dri	Moving Forward	Motor Vehicle in Transport	Moving Forward	LAKE ST AF	-93.288	44.94851	0	0				
609671	7/9/2018, 4:25 PM	2018	16	Property Damage Only Crash	County State Aid Highway - CSAH	E LAKE ST	Front to Rear	Motor Vehicle in Transport	Motor Vehicle in Transport	No Clear Contributing Action	Moving Forward	Hit-And-Run Vehicle or Unknown Dri	Moving Forward	LAKE ST AF	-93.2331	44.94837	0	0				
626915	8/10/2018, 8:55 PM	2018	20	Possible Injury Crash	County State Aid Highway - CSAH	E LAKE ST	Front to Rear	Motor Vehicle in Transport	Motor Vehicle in Transport	Unknown	Turning Left	Motor Vehicle in Transport	Moving Forward	LAKE ST AF	-93.2404	44.9483	0	1				
627518	8/13/2018, 6:50 PM	2018	18	Minor Injury Crash	County State Aid Highway - CSAH	W LAKE ST	Angle	Motor Vehicle in Transport	Motor Vehicle in Transport	Hit-And-Run Vehicle or Unknown Dri	Turning Left	Motor Vehicle in Transport	Turning Left	LAKE ST AF	-93.2881	44.94836	1	0				
627612	8/14/2018, 12:00 PM	2018	12	Minor Injury Crash	Municipal State Aid Street - MSAS	BLOOMINGTON AVE S	Angle	Motor Vehicle in Transport	Motor Vehicle in Transport	Unknown	Turning Left	Motor Vehicle in Transport	Moving Forward	LAKE ST AF	-93.2524	44.94836	0	0				
628276	8/16/2018, 4:30 PM	2018	16	Possible Injury Crash	County State Aid Highway - CSAH	E LAKE ST	Front to Rear	Motor Vehicle in Transport	Motor Vehicle in Transport	Following Too Closely	Moving Forward	Motor Vehicle in Transport	Vehicle Stopped or Stalled in Roadway	LAKE ST AF	-93.2364	44.94842	0	0				
628293	8/16/2018, 7:05 PM	2018	19	Minor Injury Crash	County State Aid Highway - CSAH	W LAKE ST	Front to Rear	Motor Vehicle in Transport	Motor Vehicle in Transport	Failure to Yield Right-of-Way	Turning Left	Motor Vehicle in Transport	Moving Forward	LAKE ST AF	-93.2982	44.94833	1	0				

May 15, 2020

Ms. Elaine Koutsoukos
Metropolitan Council
390 North Robert Street
St. Paul, Minnesota 55101

Re: 2020 Regional Solicitation Applications

Dear Ms. Koutsoukos,

The City of Minneapolis Department of Public Works is submitting a series of applications for the 2020 Regional Solicitation for Federal Transportation Funds. The applications and the required matching funds have been authorized by the Minneapolis City Council as described in the Official Proceedings of the Council meetings on February 28, 2020 and May 8, 2020. The City is submitting applications for 10 projects, as listed in the table below, and commits to operate and maintain these facilities through their design life.

Project Name	Met Council Category
Nicollet Avenue – Minnehaha Parkway to 61st Street East	Roadway Reconstruction/ Modernization
42nd Street East – Nicollet Avenue to Cedar Avenue	Roadway Reconstruction/ Modernization
Johnson Street Northeast/I-35W Ramps	Spot Mobility
Intelligent Transportation System Upgrades and Enhancements	Traffic Management Technologies
Hennepin Avenue & Dunwoody Boulevard Bikeway	Multiuse Trails and Bicycle Facilities
Augsburg Bridge over I-94	Multiuse Trails and Bicycle Facilities
Phillips Neighborhood Pedestrian Safety Improvements	Pedestrian Facilities
Green Central - Safe Routes to School	Safe Routes to School
Citywide Signal Retiming Project	Traffic Management Technologies
Nicollet Avenue Bridge over Minnehaha Creek	Bridge Rehabilitation/ Replacement

The specific applications are described in the attached "Request for City Council Committee Action." Thank you for the opportunity to submit these applications.

Sincerely,



Robin Hutcheson
Director of Public Works



Council Action No. 2020A-0177

City of Minneapolis

File No. 2020-00225

Committee: TPW, WM

Public Hearing: None

Passage: Feb 28, 2020

Publication: MAR 07 2020

RECORD OF COUNCIL VOTE				
COUNCIL MEMBER	AYE	NAY	ABSTAIN	ABSENT
Bender	X			
Jenkins	X			
Johnson	X			
Gordon	X			
Reich	X			
Fletcher	X			
Cunningham				X
Ellison	X			
Warsame	X			
Goodman				X
Cano	X			
Schroeder	X			
Palmisano	X			

MAYOR ACTION

APPROVED

VETOED


MAYOR

MAR 02 2020

DATE

Certified an official action of the City Council

ATTEST:


CITY CLERK

Presented to Mayor: FEB 28 2020

Received from Mayor: MAR 03 2020

The Minneapolis City Council hereby:

1. Approves the submission of a series of applications for federal transportation funds through Metropolitan Council's 2020 Regional Solicitation Program.
2. Authorizes the commitment of local funds to provide the required local match for the federal funding.

Grant applications for 2020 Metropolitan Council Regional Solicitation for federal transportation funds (RCA-2020-00136)

ORIGINATING DEPARTMENT

Public Works Department

To Committee(s)

#	Committee Name	Meeting Date
1	Transportation & Public Works Committee	Feb 18, 2020
2	Ways & Means Committee	Feb 25, 2020

LEAD Mike Samuelson,
STAFF: Transportation Planner,
 Transportation Planning &
 Programming

PRESENTED Mike Samuelson,
BY: Transportation Planner,
 Transportation Planning &
 Programming

Action Item(s)

#	File Type	Subcategory	Item Description
1	Action	Grant	Approving the submission of a series of applications for federal transportation funds through Metropolitan Council's 2020 Regional Solicitation Program.
2	Action	Grant	Authorizing the commitment of local funds to provide the required local match for the federal funding.

Ward / Neighborhood / Address

#	Ward	Neighborhood	Address
1.	All Wards		

Background Analysis

The City will prepare a series of applications for the 2020 Regional Solicitation for Federal Transportation Funds in response to the current Metropolitan Council solicitation. This request includes a summary of the eligible project areas, a brief description of city projects, estimate of requested amounts, and the minimum local match. Each project requires a minimum 20% local match for construction in addition to the costs for design, engineering, administration, and right-of-way acquisition, and any additional construction costs to fully fund the project. These applications will maximize the use of federal funding. The funding is for projects to be constructed in federal fiscal years 2024 and 2025.

Public Works identifies projects that meet the eligibility requirements for federal funding and closely evaluates which applications to submit in a manner that is consistent with the equity-based approach used to select and prioritize projects as a part of the Capital Improvement Program (CIP). Additional consideration is given to the criteria used in application scoring, such as: role in the regional transportation system and economy, equity, affordable housing, asset condition, safety, connectivity, cost-benefit, operational benefits, number of users and multimodal elements. Public Works also considers project readiness, cost, deliverability, and alignment with adopted plans, policies and initiatives (e.g., *Minneapolis 2040*, *20 Year Street Funding Plan*, *Complete Streets Policy* and *Vision Zero*).

The 2020 Regional Solicitation for federal transportation funding is part of Metropolitan Council's federally-required continuing, comprehensive, and cooperative transportation planning process for the Twin Cities Metropolitan Area. The funding program and related rules and requirements are established by the U.S. Department of Transportation and administered locally through collaboration with the Federal Highway Administration, the Federal Transit Administration, and the Minnesota Department of Transportation.

Applications are grouped into three primary modal evaluation categories as provided by the Metropolitan Council; each category includes several sub-categories as detailed below.

1. Roadways Including Multimodal Elements

- Strategic Capacity (Roadway Expansion)
- Roadway Reconstruction/Modernization

- Traffic Management Technologies (Roadway System Management)
 - Bridges Rehabilitation/Replacement
 - Spot Mobility and Safety
2. Transit and Travel Demand Management (TDM) Projects
- Arterial Bus Rapid Transit Project
 - Transit Expansion
 - Transit System Modernization
 - Travel Demand Management
3. Bicycle and Pedestrian Facilities
- Multiuse Trails and Bicycle Facilities
 - Pedestrian Facilities
 - Safe Routes to School (Infrastructure Projects)

The City is recommending the submittal of up to eight applications, which are summarized below. See attachment for specific project locations. The City is not planning to submit in categories that don't align with our goals (Road Expansion), where we do not have competitive applications (Bridges Rehabilitation/Replacement), or where partner agencies will be submitting (Transit and TDM).

Project Name	Met Council Category	Maximum Federal Amount	Minimum Local Match Required (20%)
Nicollet Avenue – Minnehaha Parkway to 61st Street East	Roadway Reconstruction/ Modernization	\$7,000,000	\$1,400,000
42nd Street East – Nicollet Avenue to Cedar Avenue	Roadway Reconstruction/ Modernization	\$7,000,000	\$1,400,000
Johnson Street Northeast/I-35W Ramps	Spot Mobility	\$3,500,000	\$700,000
Intelligent Transportation System Upgrades and Enhancements	Traffic Management Technologies	\$3,500,000	\$700,000
Hennepin Avenue & Dunwoody Boulevard Bikeway	Multiuse Trails and Bicycle Facilities	\$5,500,000	\$1,100,000
Augsburg Bridge over I-94	Multiuse Trails and Bicycle Facilities	\$5,500,000	\$1,100,000
Phillips Neighborhood Pedestrian Safety Improvements	Pedestrian Facilities	\$1,000,000	\$200,000
Green Central - Safe Routes to School	Safe Routes to School	\$1,000,000	\$200,000
Totals		\$34,000,000	\$6,800,000

Details of the proposed applications are described below.

Nicollet Avenue – Minnehaha Parkway to 61st Street East

The proposed project is a complete reconstruction of Nicollet Avenue from Minnehaha Parkway to 61st Street East, approximately 1.0 mile. Nicollet Avenue has been identified as a future reconstruction candidate, driven primarily by deteriorating and aging infrastructure conditions. This segment will be programmed in the City's Capital Improvement Program (CIP) for reconstruction in 2025. The proposed project will reconstruct the pavement surface, curb and gutter, signage, storm drains, driveway approaches, traffic signals,

striping, lighting, street trees, sidewalks, and ADA ramps. The project will also provide an opportunity for pedestrian and transit enhancements along the street, as well as upgrading the existing bicycle facility to provide separation between vehicles and bicycles.

Program Category: Roadway Reconstruction/Modernization

42nd Street – Nicollet Avenue to Cedar Avenue

The proposed project is a complete reconstruction of 42nd Street East from Nicollet Avenue to Cedar Avenue, approximately 1.5 miles. 42nd Street East has been identified as a future reconstruction candidate, driven primarily by deteriorating and aging infrastructure conditions. This section of 42nd Street East is also identified as a High Injury Street in the City's Vision Zero Action Plan, meaning it is a corridor that experiences a disproportionate share of citywide crashes. The proposed project will reconstruct the pavement surface, curb and gutter, traffic signals, lighting, ADA ramps, some sidewalks, as well as construct a bicycle facility. Further, the reconstruction of this section of 42nd Street East will provide an opportunity for the creation of comprehensive safety improvements for all modes of travel to address the disproportionately high number of crashes which occur on this street. This segment will be programmed in the City's Capital Improvement Program (CIP) for reconstruction in 2024.

Program Category: Roadway Reconstruction/Modernization

Johnson Street Northeast/I-35W Ramps

This project proposes a major renovation of the intersection between Johnson Street Northeast and the I-35W ramps. This section of Johnson Street Northeast is also identified as a High Injury Street in the City's Vision Zero Action Plan, meaning it is a corridor that experiences a disproportionate share of citywide crashes. The existing intersection, which also serves as a driveway for the adjacent Quarry shopping center, currently features slip lanes on all four approaches, and does not have sidewalks or pedestrian ramps on two corners. Johnson Street Northeast between 18th Street Northeast and Broadway Street Northeast is planned to be a low-stress bikeway, and the renovation of the intersection will allow for safe bikeway facilities for users of all ages and abilities. The project would work with MnDOT to improve safety for all modes of travel and create a dedicated bike facility. The project will be programmed into the City's CIP in 2024.

Program Category: Spot mobility.

Intelligent Transportation System Upgrades & Enhancements

The purpose of the project is to upgrade the City's traffic management systems. Key features of the project include installing fiber optic cable to create a higher bandwidth and

more reliable traffic communication network, deploying additional cameras to monitor congestion, upgrading detection systems, and installing infrastructure for advancements in connected vehicle to infrastructure technology in locations throughout the city. The City is collaborating with Hennepin County on the project.

Program Category: Traffic Management Technologies

Hennepin Avenue & Dunwoody Boulevard Bikeway

The proposed project would fill a gap in the protected bikeway network between 12th Street South and the new light rail station on the METRO Green Line Extension at Van White Memorial Boulevard west of I-394 (currently under construction). This project would improve the existing bikeway on Hennepin Avenue west of 12th Street South and create a new bikeway facility on Dunwoody Boulevard. The result would be a 0.9 mile protected bikeway that connects to the new protected bikeway being built during the Hennepin Avenue reconstruction. This bikeway would connect to two regional education destinations, Dunwoody College of Technology and Minneapolis Community and Technical College. Together, these two institutions have approximately 12,000 students and hundreds of additional staff and faculty. The project would also provide an opportunity to improve safety for all modes of travel, make ADA upgrades, improve transit stops, and upgrade traffic signals. The project will be programmed into the City's CIP in 2024.

Program Category: Multiuse Trails and Bicycle Facilities

Augsburg Bridge over I-94

The City is partnering with MnDOT to submit an application that would replace the non-motorized bridge over I-94 near Augsburg University connecting the Riverside and Seward neighborhoods. MnDOT is leading the development of the application and the City will be the local sponsor with financial participation following the adopted cost participation policy. The scope of the project will include a multimodal bridge in the general vicinity of 21st/22nd/23rd Ave, with full ADA accommodations. Engagement and preliminary engineering will help further guide the design when project financing is finalized.

Program Category: Multiuse Trails and Bicycle Facilities

Phillips Neighborhood Pedestrian Safety Improvements

The proposed project would include the implementation of pedestrian focused safety improvements at select intersections along 24th Street, 26th Street, and 28th Street in the broader Phillips Neighborhood. All three of these streets have been identified as High Injury Streets in the City's Vision Zero Action Plan. The prioritization of this project supports the

City's commitment to Vision Zero to eliminate serious and fatal crashes within 10 years. Intersection improvements may include signal upgrades, ADA-compliant curb ramps, bump outs, medians, signage, traffic control devices, and pavement markings at select locations.

Program Category: Pedestrian Facilities

Green Central - Safe Routes to School

The proposed project would include pedestrian and bicycle-related improvements along two connected corridors:

- 34th Street East from 3rd Avenue South to 10th Avenue South
- 10th and/or 11th Avenues South from 34th Street East to the Midtown Greenway

The project will connect to Green Central Elementary School, Wellstone High School, and Andersen United Community School. Pedestrian and bicycle improvements may include ADA-compliant curb ramps, traffic circles, speed bumps, speed tables, bump outs, medians, diverters, signage, traffic control devices, and pavement markings at select locations.

Program Category: Safe Routes to School

The proposed projects were presented to the Pedestrian Advisory Committee on February 5th, 2020, and to the Bicycle Advisory Committee on January 22nd, 2020. The Bicycle Advisory Committee passed a resolution in support of submitting for all projects described above.

FISCAL NOTE

- No fiscal impact anticipated

Attachments

2020 Regional Solicitation Project Submissions Map



Council Action No. 2020A-0413

City of Minneapolis

File No. 2020-00532

Committee: POGO

Public Hearing: None

Passage: May 8, 2020

Publication: **MAY 13 2020**

RECORD OF COUNCIL VOTE				
COUNCIL MEMBER	AYE	NAY	ABSTAIN	ABSENT
Bender	X			
Jenkins	X			
Johnson	X			
Gordon	X			
Reich	X			
Fletcher	X			
Cunningham	X			
Ellison	X			
Goodman	X			
Cano	X			
Schroeder	X			
Palmisano	X			

MAYOR ACTION

APPROVED

VETOED


MAYOR

MAY 11 2020

DATE

Certified an official action of the City Council

ATTEST:


CITY CLERK

Presented to Mayor: **MAY 08 2020**

Received from Mayor: **MAY 11 2020**

The Minneapolis City Council hereby:

1. Authorizes the submittal of up to two additional grant applications to the Metropolitan Council for federal transportation funds through Metropolitan Council's 2020 Regional Solicitation Program.
2. Authorizes the commitment of local funds to provide the required local match for the federal funding.

Grant applications for 2020 Metropolitan Council Regional Solicitation for federal transportation funds (RCA-2020-00447)

ORIGINATING DEPARTMENT

Public Works Department

To Committee(s)

#	Committee Name	Meeting Date
1	Policy & Government Oversight Committee	May 6, 2020

LEAD STAFF: Mike Samuelson, Transportation Planner,
Transportation Planning & Programming

PRESENTED BY: Mike Samuelson, Transportation Planner,
Transportation Planning & Programming

Action Item(s)

#	File Type	Subcategory	Item Description
1	Action	Grant	Authorizing the submittal of up to two additional grant applications to the Metropolitan Council for federal transportation funds through Metropolitan Council's 2020 Regional Solicitation Program.
2	Action	Grant	Authorizing the commitment of local funds to provide the required local match for the federal funding.

Previous Actions

2020-00225 - Grant applications for 2020 Metropolitan Council Regional Solicitation for federal transportation funds

Ward / Neighborhood / Address

#	Ward	Neighborhood	Address
1.	All Wards		

Background Analysis

The City will prepare a series of applications for the 2020 Regional Solicitation for Federal Transportation Funds in response to the current Metropolitan Council solicitation. Council previously approved the submission of eight grant applications for the 2020 cycle (RCA 2020-00225), which will still be submitted, along with grant applications for up to two additional projects as outlined below.

This request includes a summary of the eligible project areas, a brief description of city projects, estimate of requested amounts, and the minimum local match. Each project requires a minimum 20% local match for construction in addition to the costs for design, engineering, administration, and right-of-way acquisition, and any additional construction costs to fully fund the project. These applications will maximize the use of federal funding. The funding is for projects to be constructed in federal fiscal years 2024 and 2025.

Public Works identifies projects that meet the eligibility requirements for federal funding and closely evaluates which applications to submit in a manner that is consistent with the equity-based approach used to select and prioritize projects as a part of the Capital Improvement Program (CIP). Additional consideration is given to the criteria used in application scoring, such as: role in the regional transportation system and economy, equity, affordable housing, asset condition, safety, connectivity, cost-benefit, operational benefits, number of users and multimodal elements. Public Works also considers project readiness, cost, deliverability, and alignment with adopted plans, policies and initiatives (e.g., *Minneapolis 2040*, *20 Year Street Funding Plan*, *Complete Streets Policy* and *Vision Zero*).

The 2020 Regional Solicitation for federal transportation funding is part of Metropolitan Council's federally-required continuing, comprehensive, and cooperative transportation planning process for the Twin Cities Metropolitan Area. The funding program and related rules and requirements are established by the U.S. Department of Transportation and administered locally through collaboration with the Federal Highway Administration, the Federal Transit Administration, and the Minnesota Department of Transportation.

Applications are grouped into three primary modal evaluation categories; each category includes several sub-categories as detailed below.

1. Roadways Including Multimodal Elements
 - o Strategic Capacity (Roadway Expansion)
 - o Roadway Reconstruction/Modernization
 - o Traffic Management Technologies (Roadway System Management)
 - o Bridges Rehabilitation/Replacement
 - o Spot Mobility and Safety
2. Transit and Travel Demand Management (TDM) Projects
 - o Arterial Bus Rapid Transit Project
 - o Transit Expansion
 - o Transit System Modernization
 - o Travel Demand Management
3. Bicycle and Pedestrian Facilities
 - o Multiuse Trails and Bicycle Facilities
 - o Pedestrian Facilities
 - o Safe Routes to School (Infrastructure Projects)

The City is recommending the submittal of up to 10 applications. Eight of these applications were included in a previous RCA (RCA 2020-00225). The additional two applications are summarized below, along with the total federal funding requested and the total minimum local match for all 10 applications. See attachment for specific project locations. The City is not planning to submit in categories that don't align with our goals (Road Expansion) or where partner agencies will be submitting (Transit and TDM).

Project Name	Category	Maximum Federal Amount	Minimum Local Match Required (20%)
Citywide Signal Retiming Project	Traffic Management Technologies	\$3,500,000	\$700,000
Nicollet Avenue Bridge over Minnehaha Creek	Bridge Rehabilitation/Replacement	\$7,000,000	\$1,400,000
Totals		\$10,500,000	\$2,100,000
Total Approved by Council in February		\$34,000,000	\$6,800,000
Grand Total		\$44,500,000	\$8,900,000

Details of the proposed applications are described below.

Citywide Signal Retiming Project

The purpose of this project is to install traffic management equipment to support the operation of our traffic signals and to retime all 820 signals in the City of Minneapolis. The new timing patterns will change the paradigm of auto-centric signal timing that has historically been used in major cities throughout the United States to one that is guided by recent City of Minneapolis policies and initiatives such as Minneapolis 2040, Complete Streets, Vision Zero and the draft Transportation Action Plan. The reframed timing plans will incorporate strategies to improve transit efficiency and reliability, to better manage speeds on the city network and to enhance bike and pedestrian comfort and safety. The new signal timings will also reflect the recent change to speed limits on city-controlled streets.

Program Category: Traffic Management Technologies

Nicollet Avenue Bridge over Minnehaha Creek

This project proposes the major repair and renovation of the Nicollet Avenue Bridge over Minnehaha Parkway and Minnehaha Creek and is programmed in the City's Capital Improvement Program (CIP) for major rehabilitation in 2025. The existing bridge is a 16-span open-spandrel concrete arch bridge, 818 feet long and 63 feet wide. The original bridge was built in 1923 and renovated in 1974. Numerous bridge components are significantly deteriorated, in poor condition and should be repaired or replaced in order to extend the useful life of the structure.

Program Category: Bridge Rehabilitation/Replacement

FISCAL NOTE

- No fiscal impact anticipated

Attachments

2020 Metropolitan Council Regional Solicitation Project Map

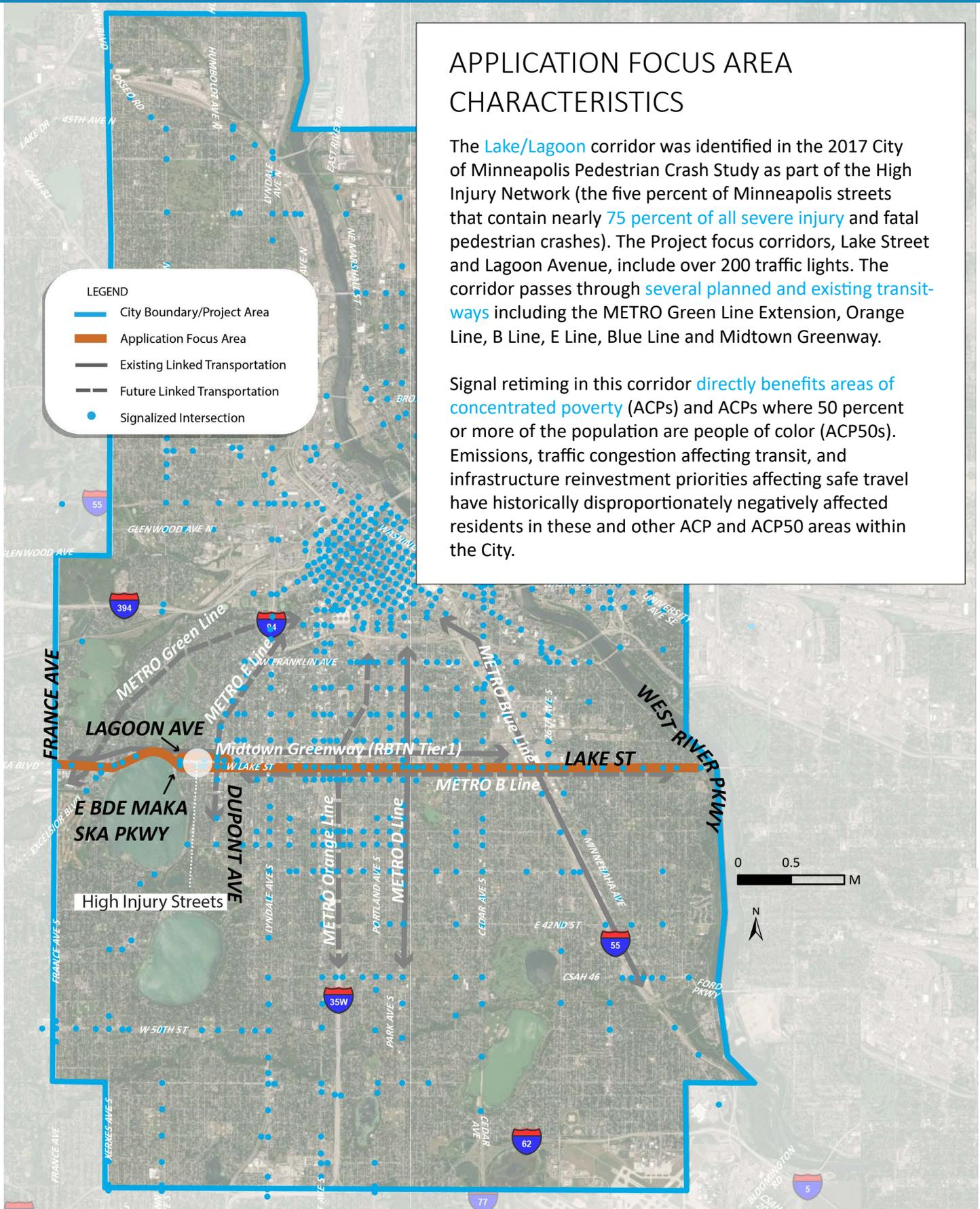
Minneapolis City-Wide Signal Retiming Project

2020 TAB Regional Solicitation for Federal Funding in FFYs 2024 and 2025

APPLICATION FOCUS AREA CHARACTERISTICS

The Lake/Lagoon corridor was identified in the 2017 City of Minneapolis Pedestrian Crash Study as part of the High Injury Network (the five percent of Minneapolis streets that contain nearly 75 percent of all severe injury and fatal pedestrian crashes). The Project focus corridors, Lake Street and Lagoon Avenue, include over 200 traffic lights. The corridor passes through several planned and existing transit ways including the METRO Green Line Extension, Orange Line, B Line, E Line, Blue Line and Midtown Greenway.

Signal retiming in this corridor directly benefits areas of concentrated poverty (ACPs) and ACPs where 50 percent or more of the population are people of color (ACP50s). Emissions, traffic congestion affecting transit, and infrastructure reinvestment priorities affecting safe travel have historically disproportionately negatively affected residents in these and other ACP and ACP50 areas within the City.



Project Overview

The Minneapolis City-wide Signal Retiming project will optimize all traffic signal timing throughout the City, including and not limited to vehicle signals, pedestrian signals, and emergency response infrastructure. Lake Street from West River Parkway to France Avenue South, including Lagoon Avenue from Dupont Avenue South of East Bde Maka Ska Parkway was selected as the focus corridor to illustrate the project benefit resulting throughout the City. Lake Street and Lagoon Avenue are A-minor Augmenters. The retiming will be completed utilizing the City's existing signal system; obsolete equipment (e.g., controller, cabinet) will be upgraded where it inhibits the signal timing upgrades. The project improvements will include:

- Optimization of all traffic signal timing throughout the City, including and not limited to vehicle signals, pedestrian signals, and emergency response infrastructure
- Construction of a protected one-way, on-street curb-protected bicycle lanes on Hennepin Avenue from between 17th and 16th Street to 12th Street.
- Replacement of existing painted on-street lanes and elevation of the lanes to the level of the sidewalk at intersections.
- Updates to traffic signal and pedestrian crossing throughout the corridor.

Benefits

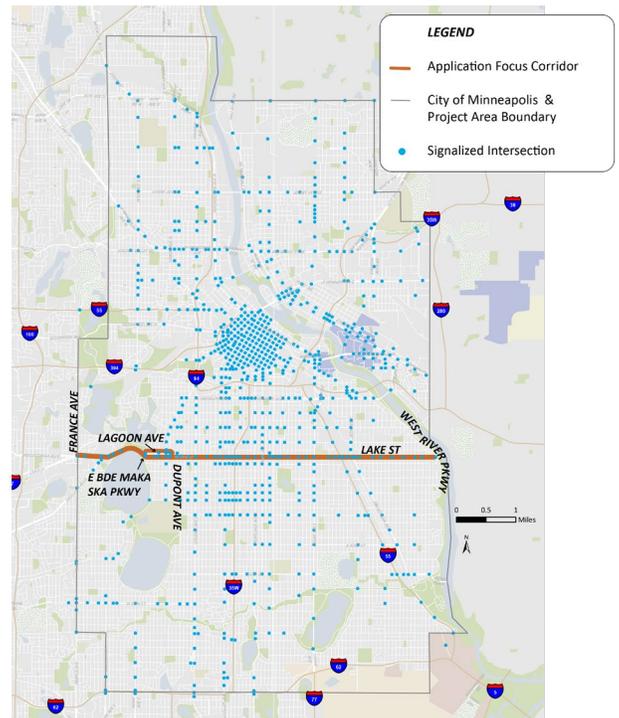
Maintaining an interconnected and coordination network throughout the City will preserve its ability to monitor signal outages, change signal sequences quickly in specific corridors, and manage traffic patterns throughout the City. This improves safety, mobility, and communication between the City, County, MnDOT, and neighboring communities that own and operate the roadway, bicycle, pedestrian, transit, freight, and emergency response networks.

Requested federal amount: \$2,500,000

City of Minneapolis match: \$625,000

Total project cost: \$3,125,000

Project Schedule



Project Area



Before Photo

Contact: Allan Klugman

Principal Professional Engineer
Minneapolis Public Works
612-673-2743

Allan.Klugman@minneapolismn.gov



Minneapolis City-Wide Signal Retiming Project

2020 TAB Regional Solicitation for Federal Funding in FFYs 2024 and 2025

Before Photos

