

## **Today's Topics**

- Environmental Update
- Design Update
- Schedule Update
- Engagement Update





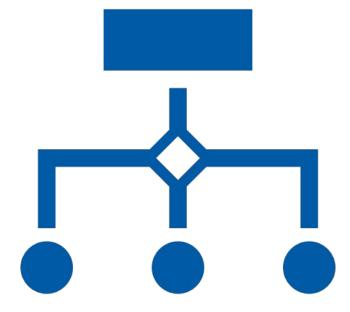
## Staffing Updates - Welcome



Alicia Vap – Project Director



 Anna Beth Gunderson – Station and Facilities Design Lead





## **Environmental Update**



## **Environmental Update**

- Continuing development of Supplemental Final EIS
  - Monitoring Federal policy updates and undergoing reviews by FTA
  - Updated SFEIS structure and language to align with new Executive Orders
- Coordinating with project partners to ensure project success for community, region, and state
- SFEIS anticipated publication June 2025
- Amended Record of Decision August 2025



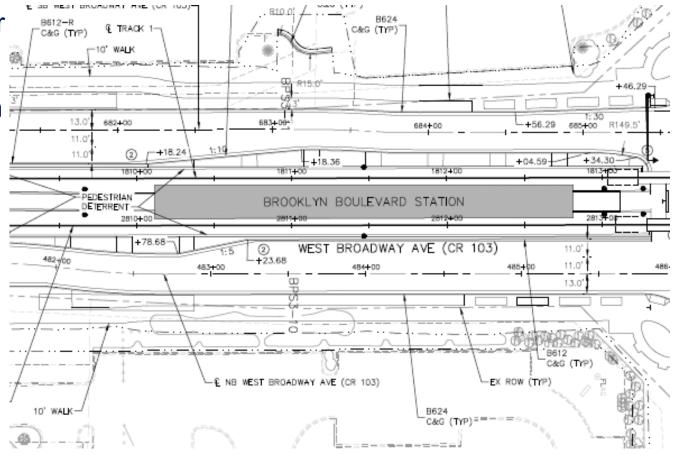
## Design Update

# 60% Civil Plans Brooklyn Park & Crystal



## 60% Design Plans

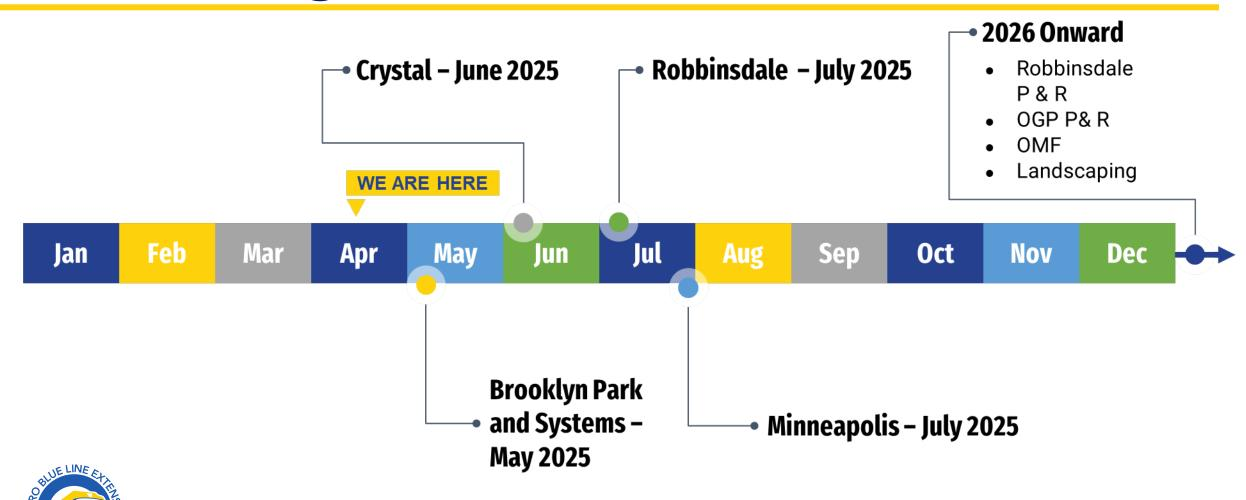
- Drawing package of 11x17 sheets created for each city and Lowry Station area
- Significantly more information and detail than 30%
- 13 disciplines represented in each package
- Roll plots will be developed for public meetings
- Details added post 60% via Cultural Placekeeping and continued work with project partners



Example of 60% design level plan sheet.



## 60% Design Release



Approximate dates for 60% completion and sent to cities. Comments will be incorporated in the 90% design plans.

# Brooklyn Park Oak Grove Pkwy Station and Park & Ride





Site View

## Oak Grove Pkwy Station and Park & Ride





Site Plan

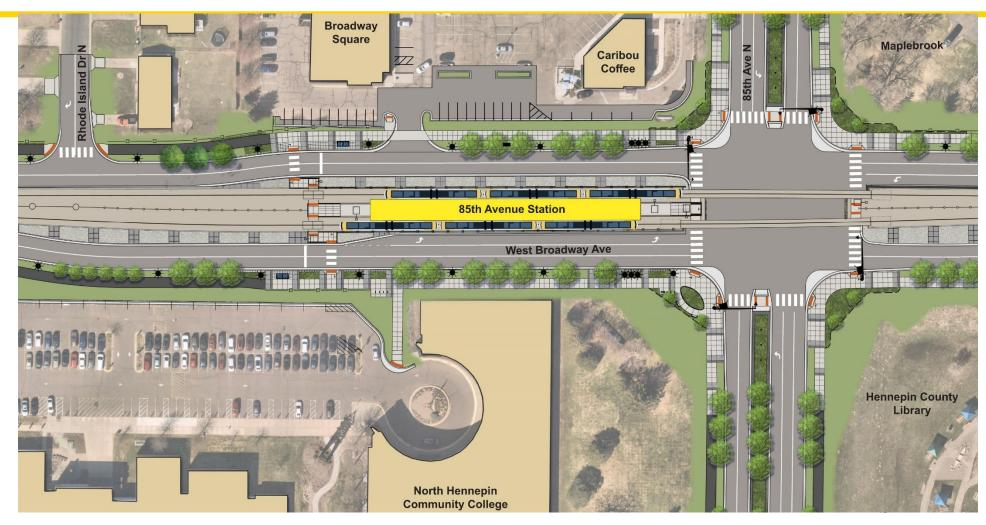
## Oak Grove Pkwy Station and Park & Ride...





View from Station

## 85<sup>th</sup> Ave Station





Site Plan

## 85<sup>th</sup> Ave Station cont.





Site View

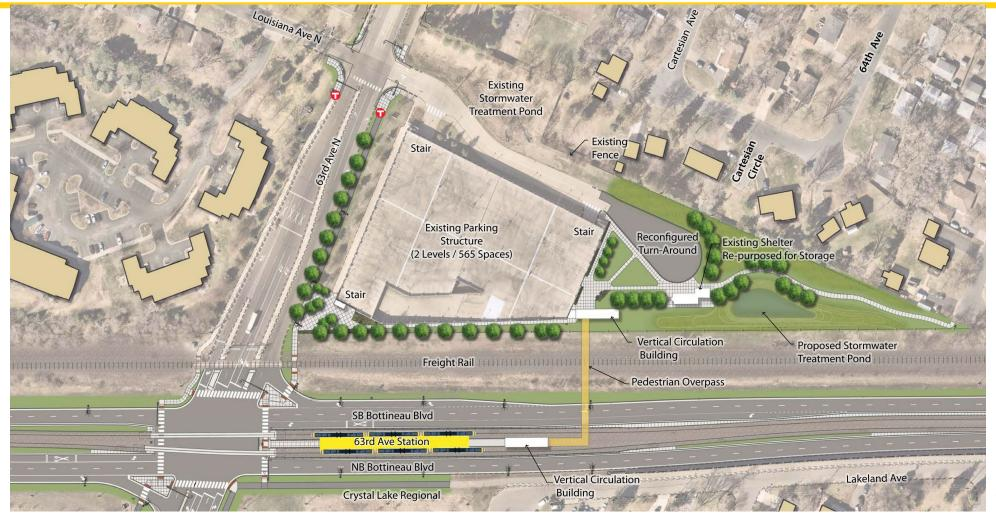
## 85<sup>th</sup> Ave Station ...





**Street View** 

## 63<sup>rd</sup> Ave Station and Park & Ride





Site Plan

## 63rd Ave Station and Park & Ride cont.





Site View

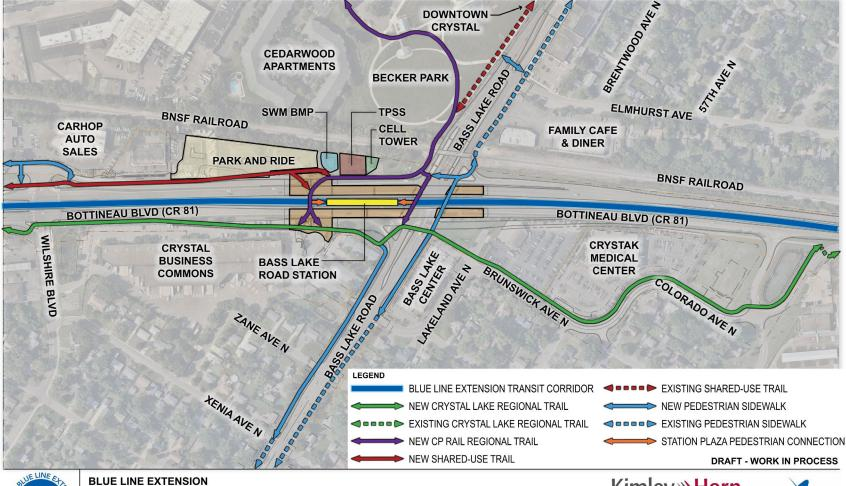
## 63rd Ave Station and Park & Ride...





**Street View** 

# **Crystal Bass Lake Rd Station**









**Circulation Diagram** 

#### **Bass Lake Rd Station**

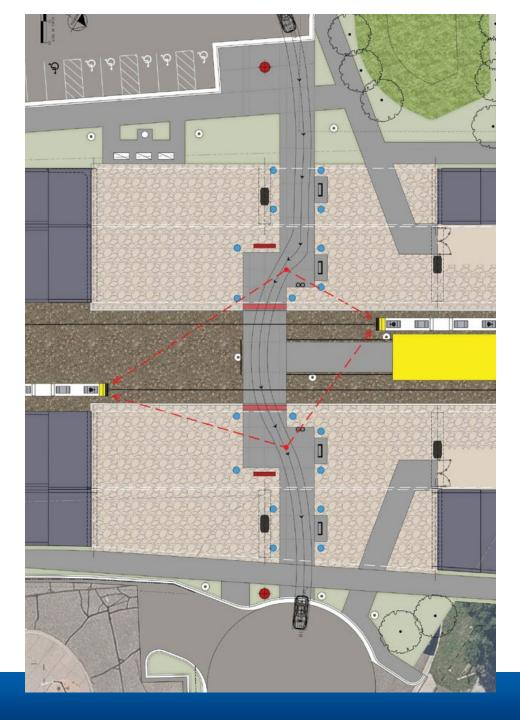




#### **Bass Lake Rd Station**

- 60% plans show basic bridges and retaining walls, ordinations of paths and spatial relationships around the station
- Details added post 60% via Cultural Placekeeping and continued work with project partners
- Areas of development post 60%:
  - Station colors, patterns, etc.
  - Bridge and wall color and textures
  - Ground treatments
  - Lighting





## **Bass Lake Rd Station – Animation**





#### **Bass Lake Rd Station cont.**





## **Bass Lake Rd Station...**





## **Bass Lake Rd Station....**





## **Bass Lake Rd Station....**





DRAFT - WORK IN PROCESS

## Bass Lake Rd Station.....





## **Next Steps**

- Presenting 60% designs for Robbinsdale and Minneapolis at future CMC
- Details added post 60% via Cultural Placekeeping and continued work with project partners



# Schedule Update







	Jan	Feb	Mar	Apr	May	Jun	Jul	Aug	Sep	Oct	Nov	Dec
Key Topics		60% Design Updates		Design & SFEIS Update			NEPA, Cost & Schedule Update			Design Progress Update	Project Delivery Lookahead	
Environmental				SFEIS								
Supplemental Environmental Impact Statement & 4(f) Evaluation		Fede	ral Transi	t Administ	ration Re	view						
Design			60% De	sign Deve	lopment	& Review				90% E	Design	
FTA Rating			Project Ra	ating Mate	rial Devel	opment						
Cost & Ridership		6	<mark>0% Cost E</mark>	st. & Ride	rship					90% C	ost Est.	
Anti-Displacement	Envir	onmental &	Cultural F	Placekeepi	ng Coord	lination	Inc	orporate	Recomme	endations	into Desig	n
Public Engagement						Consult	and Involve					
2												

All schedules are subject to change

# **Engagement Update**



## **Engagement Metrics: Aug 2020-Mar 2025**

- 933 events resulting in nearly 41,685 points of contact with the public
- 80,000 reach on social media and 10 million+ reach through newsletters and paid ads on community and cultural media

Approximately 7,170 survey responses, written comments, and comments on the interactive

map

- Approximately 250,000 postcards mailed to corridor properties
- Over 7,000 emails and phone calls





## **Business & Property Owner Engagement**

- Business and residential canvassing underway
  - Property Impact Mailer sent week of 2/10
  - Received +350 responses to date
- Reviewing design changes with community prior to publishing 60% design
- Meeting with impacted property owners
- North Loop design coordination
- Design workshops



Robbinsdale Lowry Workshop, December 2024



## **Engagement Events**

Recent Events	Location	Day
North Loop Community Meeting	North Loop Garage	Thu, Mar 13
Lowry Ave Station Design Workshop	Sanctuary Church, Minneapolis	Mon, Mar 24
Quarter 1 Community Update	Brooklyn Park Library	Tue, Mar 25
North Loop Neighborhood Association	Itasca Event Center, Minneapolis	Wed, Mar 26
Lowry Ave Station Design Workshop	Elim Church, Robbinsdale	Thu, Mar 27

Upcoming Events	Location	Day
Crystal City Council Update	Crystal	Tue, June 3
Quarter 2 Community Update Meeting	Sanctuary Church, Minneapolis	Thu, June 5
Crystal Open House	Crystal Community Center	Tue, Jun 24
Quarter 3 Community Update Meeting	Elim Church, Robbinsdale	Tue, Sept 16
Quarter 4 Community Update Meeting	Crystal Community	Thu, Nov 20



## Stay connected

- Engagement email:
  - BLEoutreach@metrotransit.org
- BlueLineExt.org
  - For the latest project updates and to sign up for our newsletter
  - Connect with staff for your questions or schedule a presentation
- Follow us:
  - Instagram: Blue\_Line\_Extension
  - BlueSky: @BlueLineExt.bsky.social
  - Facebook: MetroBlueLineExtension
  - X/Twitter: @BlueLineExt

