Community Advisory Committee

April 9, 2025



BROOKLYN PARK | CRYSTAL | ROBBINSDALE | MINNEAPOLIS

Metro Transit

13A

.

113A



## **Today's Topics**

- Environmental Update
- Design Update
- Schedule Update
- Engagement Update





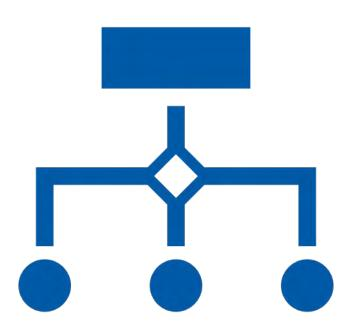
# **Staffing Updates - Welcome**



Alicia Vap – Project Director



 Anna Beth Gunderson – Station and Facilities Design Lead





## **Environmental Update**




## **Environmental Update**

- Continuing development of Supplemental Final EIS
  - Monitoring Federal policy updates and undergoing reviews by FTA
  - Updated SFEIS structure and language to align with new Executive Orders
- Coordinating with project partners to ensure project success for community, region, and state
- SFEIS anticipated publication June 2025
- Amended Record of Decision August 2025



## **Design Update**

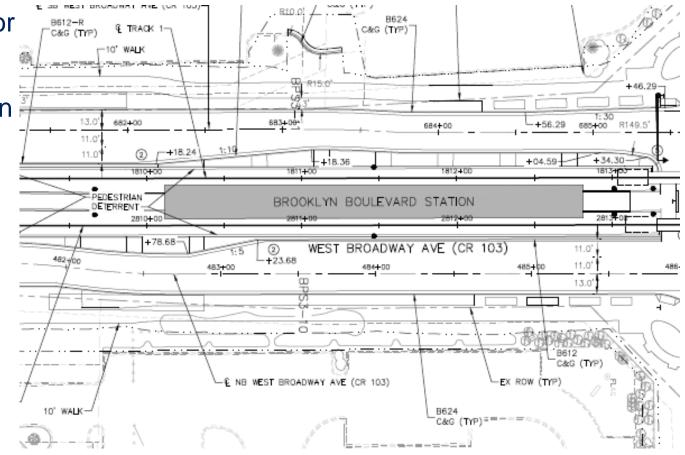
## 60% Civil Plans Brooklyn Park & Crystal



## 60% Design Plans

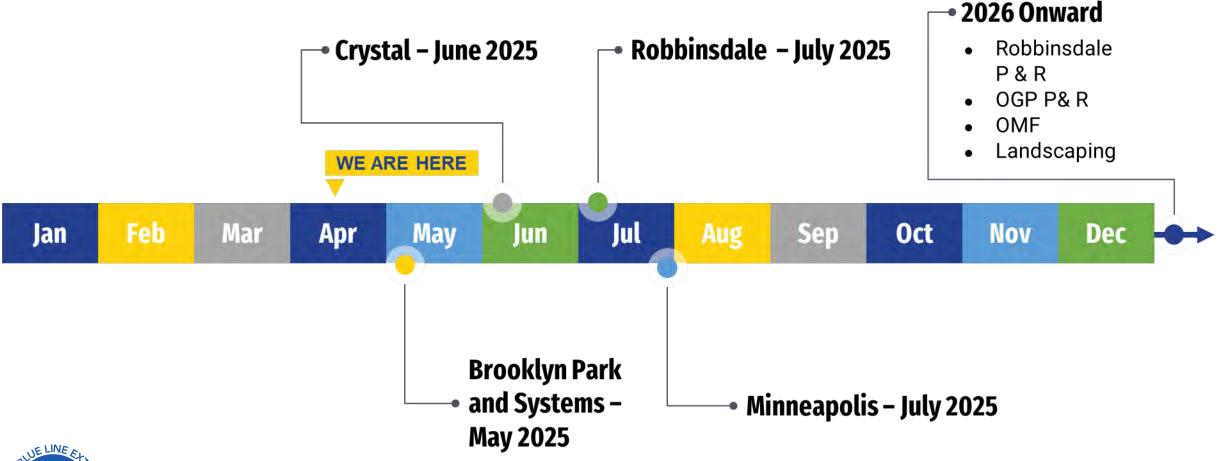
- Drawing package of 11x17 sheets created for each city and Lowry Station area
- Significantly more information and detail than 30%
- 13 disciplines represented in each package
- Roll plots will be developed for public meetings
- Details added post 60% via Cultural Placekeeping and continued work with project partners

F. LINA



Example of 60% design level plan sheet .

# 60% Design Release






Approximate dates for 60% completion and sent to cities. Comments will be incorporated in the 90% design plans.

### Brooklyn Park Oak Grove Pkwy Station and Park & Ride





# **Oak Grove Pkwy Station and Park & Ride**



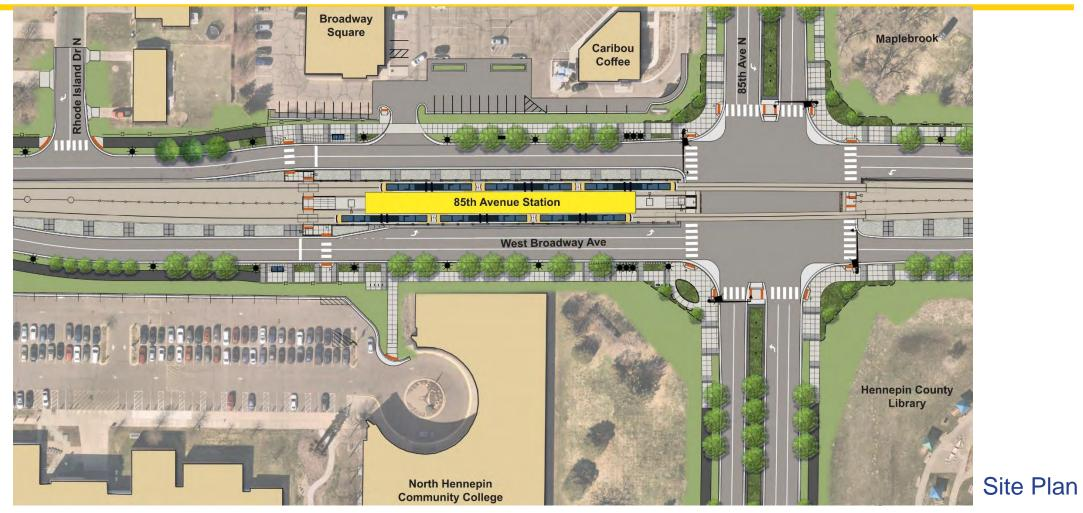



### Oak Grove Pkwy Station and Park & Ride...





## 85<sup>th</sup> Ave Station





## 85<sup>th</sup> Ave Station cont.



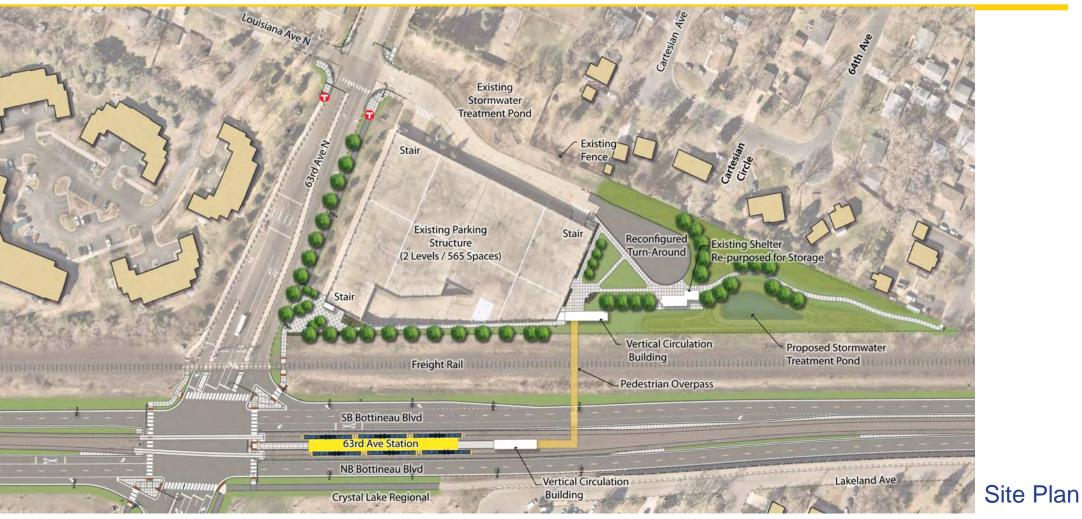


## 85<sup>th</sup> Ave Station ...





## 63<sup>rd</sup> Ave Station and Park & Ride



BUE LINE ET AND

## 63<sup>rd</sup> Ave Station and Park & Ride cont.





## 63<sup>rd</sup> Ave Station and Park & Ride...

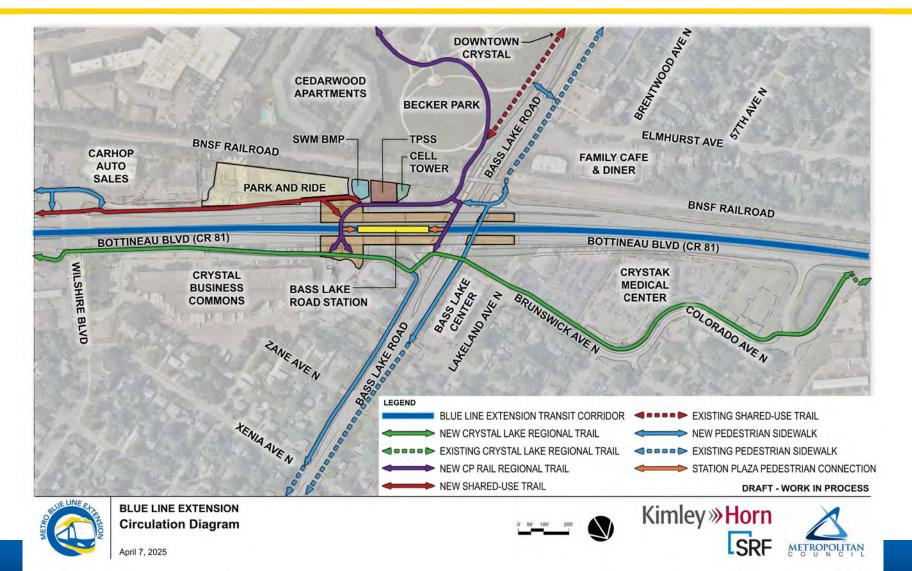




Street View

#### Crystal Bass Lake Rd Station

E LINA



### **Bass Lake Rd Station**

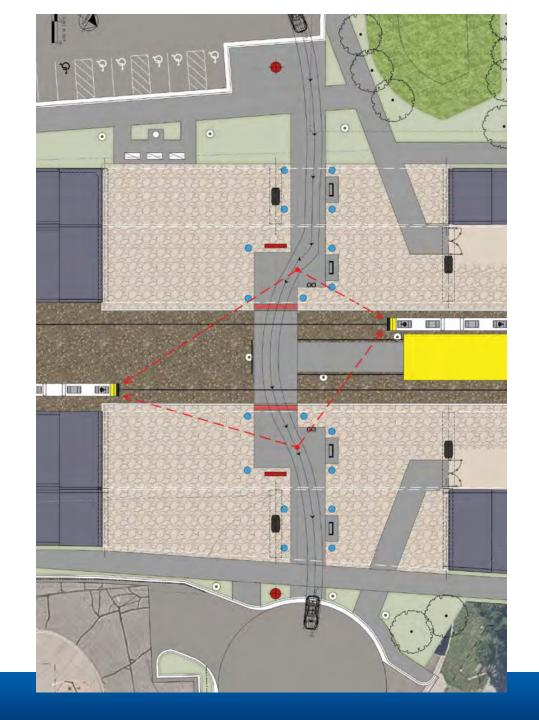




## **Bass Lake Rd Station**

- 60% plans show basic bridges and retaining walls, ordinations of paths and spatial relationships around the station
- Details added post 60% via Cultural Placekeeping and continued work with project partners
- Areas of development post 60%:
  - Station colors, patterns, etc.
  - Bridge and wall color and textures
  - Ground treatments
  - Lighting





### **Bass Lake Rd Station – Animation**





### **Bass Lake Rd Station cont.**





**DRAFT - WORK IN PROCESS** 

### **Bass Lake Rd Station...**





DRAF **NORK IN PROCESS** 

### **Bass Lake Rd Station....**





### **Bass Lake Rd Station....**





**DRAFT - WORK IN PROCESS** 

### **Bass Lake Rd Station.....**





**DRAFT - WORK IN PROCESS** 



- Presenting 60% designs for Robbinsdale and Minneapolis at future CMC
- Details added post 60% via Cultural Placekeeping and continued work with project partners



# **Schedule Update**



	Jan	Feb	Mar	Apr	Мау	Jun	Jul	Aug	Sep	Oct	Nov	Dec
Key Topics		60% Design Updates		Design & SFEIS Update			NEPA, Cost & Schedule Update			Design Progress Update	Project Delivery Lookahead	
Environmental Supplemental Environmental	(			SFEIS								
Impact Statement & 4(f) Evaluation	Federal Transit Administration Review											
Design	60% Design Development & Review							90% C	Design			
FTA Rating	Project Rating Material Development											
Cost & Ridership	60% Cost Est. & Ridership						90% C	ost Est.				
Anti-Displacement	Enviro	onmental &	Cultural	Placekeepi	ng Coord	lination	Inc	orporate	Recomm	endations	into Desigr	n
Public Engagement	Consult and Involve											

# **Engagement Update**



# Engagement Metrics: Aug 2020-Mar 2025

- 933 events resulting in nearly 41,685 points of contact with the public
- 80,000 reach on social media and 10 million+ reach through newsletters and paid ads on community and cultural media
- Approximately 7,170 survey responses, written comments, and comments on the interactive map
- Approximately 250,000 postcards mailed to corridor properties
- Over **7,000** emails and phone calls





# **Business & Property Owner Engagement**

- Business and residential canvassing underway
  - Property Impact Mailer sent week of 2/10
  - o Received +350 responses to date
- Reviewing design changes with community prior to publishing 60% design
- Meeting with impacted property owners
- North Loop design coordination
- Design workshops



Robbinsdale Lowry Workshop, December 2024



# **Engagement Events**

Recent Events	Location	Day	
North Loop Community Meeting	North Loop Garage	Thu, Mar 13	
Lowry Ave Station Design Workshop	Sanctuary Church, Minneapolis	Mon, Mar 24	
Quarter 1 Community Update	Brooklyn Park Library	Tue, Mar 25	
North Loop Neighborhood Association	Itasca Event Center, Minneapolis	Wed, Mar 26	
Lowry Ave Station Design Workshop	Elim Church, Robbinsdale	Thu, Mar 27	
Upcoming Events	Location	Day	
Upcoming Events Crystal City Council Update	Location Crystal	Day Tue, June 3	
Crystal City Council Update	Crystal	Tue, June 3	
Crystal City Council Update Quarter 2 Community Update Meeting	Crystal Sanctuary Church, Minneapolis	Tue, June 3 Thu, June 5	



# Stay connected

- Engagement email:
  - BLEoutreach@metrotransit.org
- BlueLineExt.org
  - For the latest project updates and to sign up for our newsletter
  - Connect with staff for your questions or schedule a presentation
- Follow us:
  - Instagram: Blue\_Line\_Extension
  - BlueSky: @BlueLineExt.bsky.social
  - Facebook: MetroBlueLineExtension
  - X/Twitter: @BlueLineExt

112B	
	A service of the Metropolitan Council

