## Corridor Management Committee

#### April 10, 2025

BROOKLYN PARK | CRYSTAL | ROBBINSDALE | MINNEAPOLIS

To Metro Transit

13A

0

113A

BULE LINE A.



## **Today's Topics**

- Call to Order & Welcome
- Approval of February 13 Meeting Summary
- Community and Business Advisory Committee Reports
- Anti-Displacement Community Prosperity Program Board Update
- Environmental Update
- Design Update
- Schedule Update
- Engagement Update





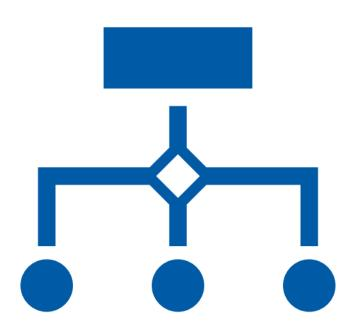
# **Staffing Updates - Welcome**



Alicia Vap – Project Director



Anna Beth Gunderson – Station and Facilities Design Lead





#### Approval of February 13 Meeting Summary



The public can submit written comments to BLE Outreach (nkongo.cigolo@metrotransit.org)

### Community and Business Advisory Committees Report



## Anti-Displacement Community Prosperity Program Board Update



### **Environmental Update**



#### **Environmental Update**

- Continuing development of Supplemental Final EIS
  - Monitoring Federal policy updates and undergoing reviews by FTA
  - Updated SFEIS structure and language in accordance with FTA guidance
- Coordinating with project partners to ensure project success for community, region, and state
- SFEIS anticipated publication June 2025
- Amended Record of Decision August 2025



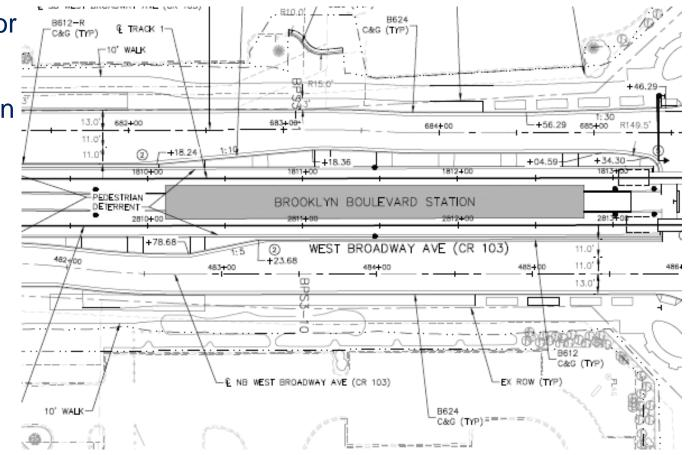
### **Design Update**

### 60% Civil Plans Brooklyn Park & Crystal



### 60% Design Plans

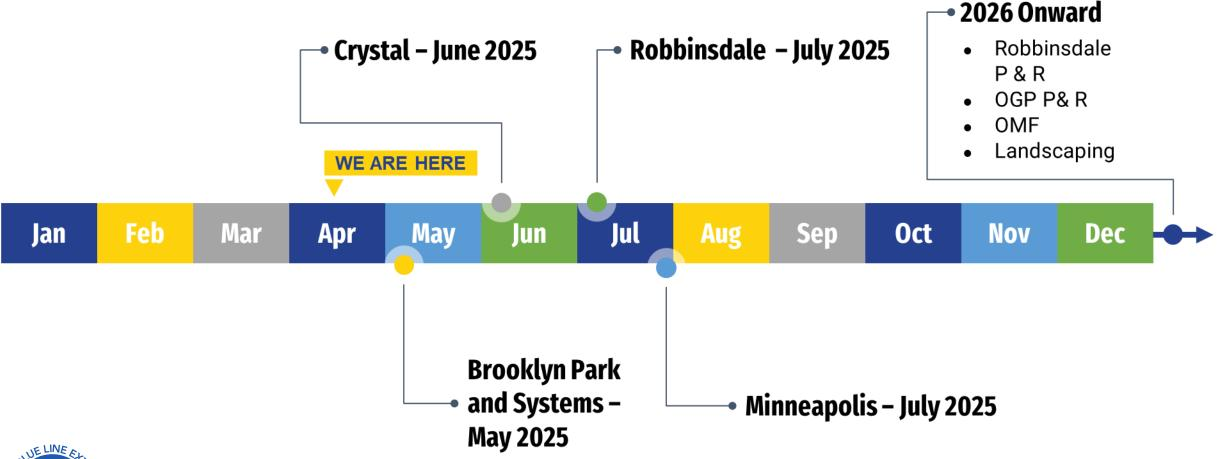
- Drawing package of 11x17 sheets created for each city and Lowry Station area
- Significantly more information and detail than 30%
- 13 disciplines represented in each package
- Roll plots will be developed for public meetings
- Details added post 60% via Cultural Placekeeping and continued work with project partners



Example of 60% design level plan sheet .



## 60% Design Release






Approximate dates for 60% completion and sent to cities. Comments will be incorporated in the 90% design plans.

#### Brooklyn Park Oak Grove Pkwy Station and Park & Ride





Site View

## **Oak Grove Pkwy Station and Park & Ride**



E LINI

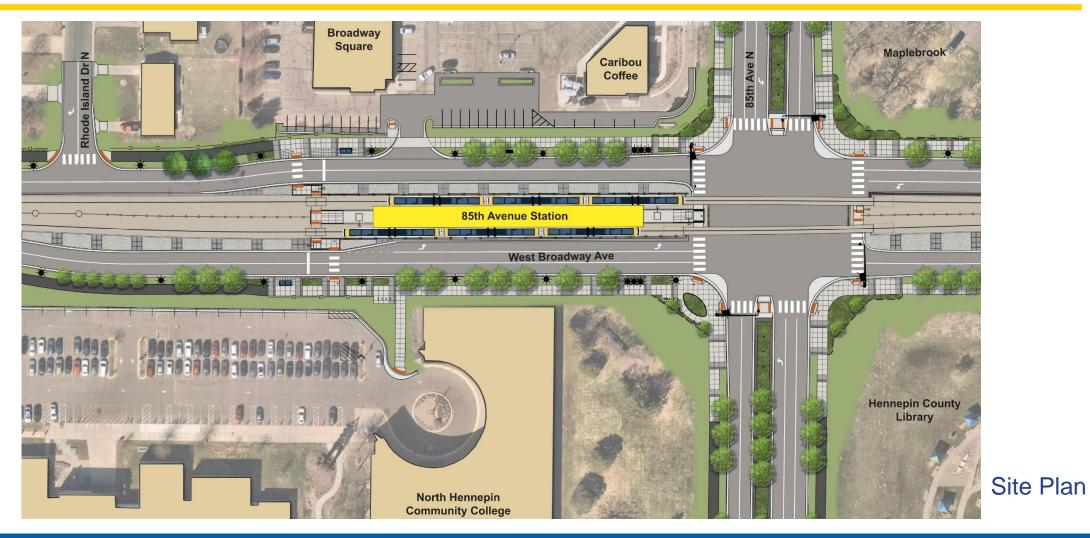
Site Plan

#### **Oak Grove Pkwy Station and Park & Ride**





### 85<sup>th</sup> Ave Station





### 85<sup>th</sup> Ave Station






### 85<sup>th</sup> Ave Station





### 63<sup>rd</sup> Ave Station and Park & Ride





### 63<sup>rd</sup> Ave Station and Park & Ride





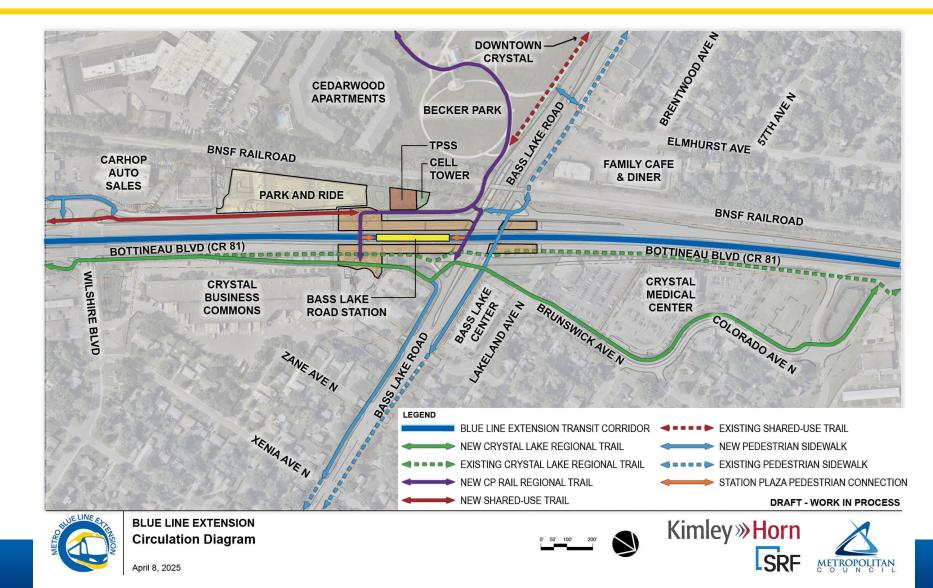
Site View

### 63<sup>rd</sup> Ave Station and Park & Ride

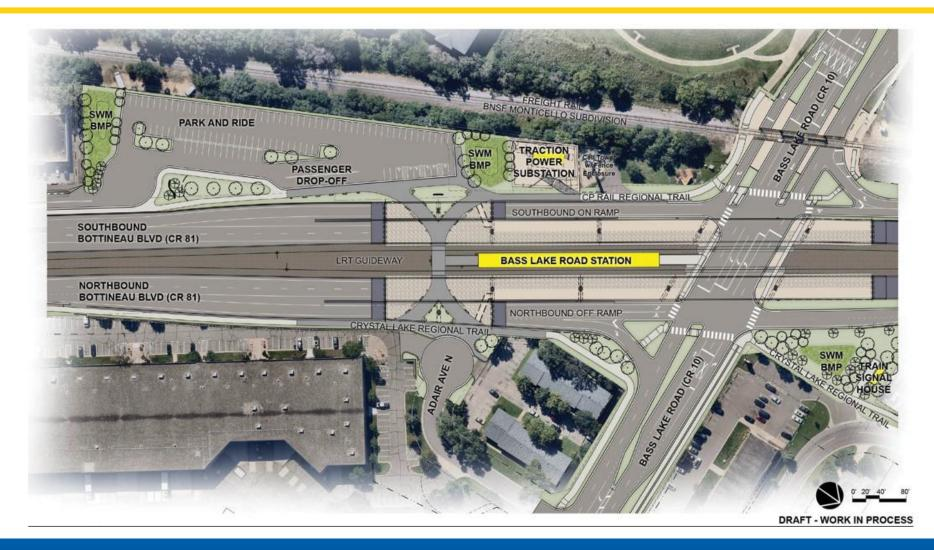





#### Crystal Bass Lake Rd Station



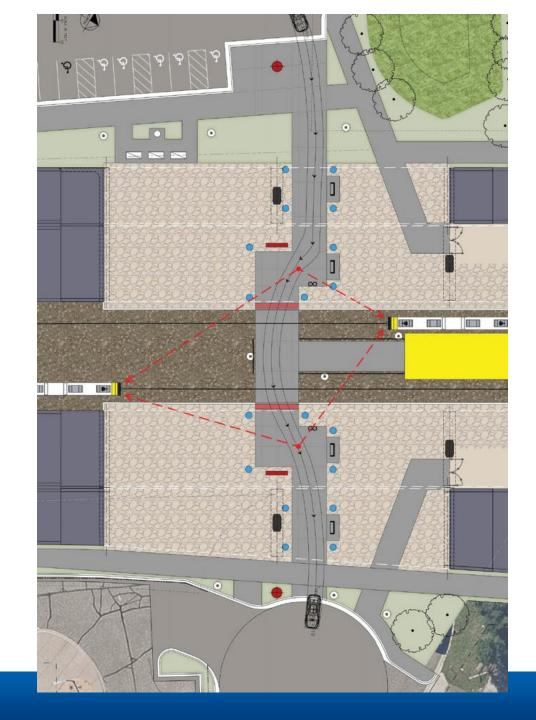






- 60% plans show basic bridges and retaining walls, ordinations of paths and spatial relationships around the station
- Details added post 60% via Cultural Placekeeping and continued work with project partners
- Areas of development post 60%:
  - Station colors, patterns, etc.
  - Bridge and wall color and textures
  - Ground treatments
  - Lighting





#### **Bass Lake Rd Station – Animation**













WORK IN PROCESS DRAFT















- Presenting 60% designs for Robbinsdale and Minneapolis at future CMC
- Details added post 60% via Cultural Placekeeping and continued work with project partners



## **Schedule Update**

2025 Schedule												
CMC Meeting												
	Jan	Feb	Mar	Apr	Мау	Jun	Jul	Aug	Sep	Oct	Nov	Dec
Key Topics		60% Design Updates		Design & SFEIS Update			NEPA, Cost & Schedule Update			Design Progress Update	Project Delivery Lookahead	
Environmental				SFEIS								
Supplemental Environmental Impact Statement & 4(f)		Ead		t Administ	ration Do	viow						
Evaluation		Fed	eral Transi	t Administ	ration Re	view						
Design			60% De	esign Deve	lopment	& Review				90% C	Design	
FTA Rating			Project Ra	ating Mate	rial Deve	lopment						
Cost & Ridership		(	6 <mark>0% Cost E</mark>	<mark>st. &amp; Ride</mark>	rship					90% C	ost Est.	
Anti-Displacement	Envir	onmental &	& Cultural I	Placekeepi	ing Coord	dination	Inc	orporate	Recomme	endations	into Desigi	n
Public Engagement	Consult and Involve											
		All schedules are subject to change										




## **Engagement Update**



## Engagement Metrics: Aug 2020-Mar 2025

- 933 events resulting in nearly 41,685 points of contact with the public
- 80,000 reach on social media and 10 million+ reach through newsletters and paid ads on community and cultural media
- Approximately 7,170 survey responses, written comments, and comments on the interactive map
- Approximately 250,000 postcards mailed to corridor properties
- Over **7,000** emails and phone calls





## **Business & Property Owner Engagement**

- Business and residential canvassing underway
  - Property Impact Mailer sent week of 2/10
  - Received +350 responses to date
- Reviewing design changes with community prior to publishing 60% design
- Meeting with impacted property owners
- North Loop design coordination
- Design workshops




Robbinsdale Lowry Workshop, December 2024



## **Engagement Events**

Recent Events	Location	Day
North Loop Community Meeting	North Loop Garage	Thu, Mar 13
Lowry Ave Station Design Workshop	Sanctuary Church, Minneapolis	Mon, Mar 24
Quarter 1 Community Update	Brooklyn Park Library	Tue, Mar 25
North Loop Neighborhood Association	Itasca Event Center, Minneapolis	Wed, Mar 26
Lowry Ave Station Design Workshop	Elim Church, Robbinsdale	Thu, Mar 27
Upcoming Events	Location	Day
Upcoming Events Crystal City Council Update	Location Crystal	Day Tue, June 3
Crystal City Council Update	Crystal	Tue, June 3
Crystal City Council Update Quarter 2 Community Update Meeting	Crystal Sanctuary Church, Minneapolis	Tue, June 3 Thu, June 5



## Stay connected

- Engagement email:
  - BLEoutreach@metrotransit.org
- BlueLineExt.org
  - For the latest project updates and to sign up for our newsletter
  - Connect with staff for your questions or schedule a presentation
- Follow us:
  - Instagram: Blue\_Line\_Extension
  - BlueSky: @BlueLineExt.bsky.social
  - Facebook: MetroBlueLineExtension
  - X/Twitter: @BlueLineExt

A service of the Metropolitan Council

