

## Historic Properties



Location: Minneapolis

**NRHP Status:** Eligible, Criterion A

Areas of Significance: Transportation




Homewood Residential Historic District

Location

Bounded by Penn Avenue, Oak Park Avenue, Xerxes Avenue, and Plymouth Avenue, Minneapolis

> **NRHP Status:** Eligible, Criterion A


Areas of Significance: Community planning/development Social history



Theodore Wirth Parkway over Basset's Creek, Golden Valley **NRHP Status:** Eligible, Criterion C

Location:


Areas of Significance: Engineering



Location: Golden Valley and Minneapolis

> **NRHP Status:** Eligible, Criterion A

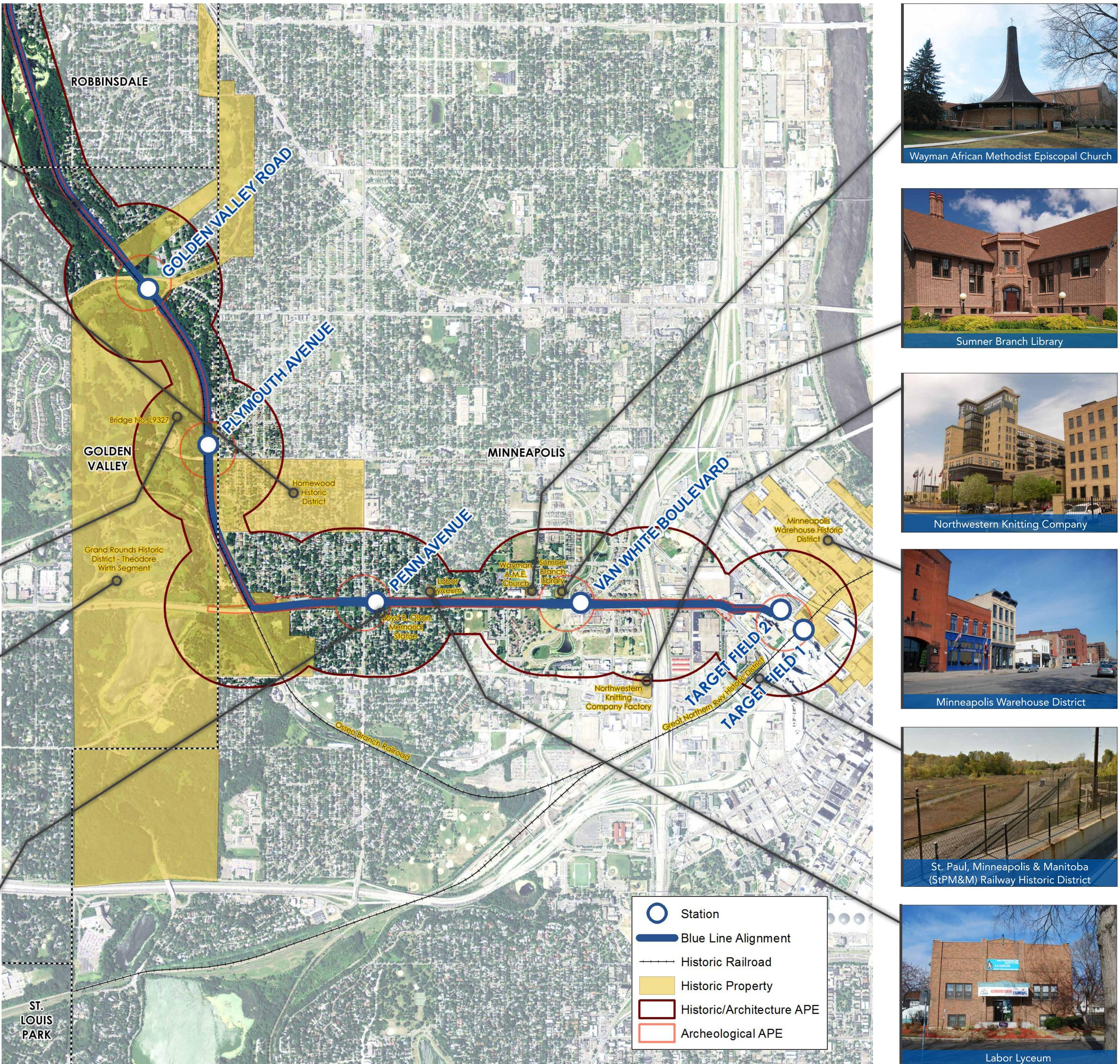
Areas of Significance: Community planning /development Entertainment/recreation



Location: Trunk Highway 55 and Penn Avenue North, Minneapolis

> **NRHP Status:** Eligible, Criterion C

Areas of Significance: Work of a master



## GOLDEN VALLEY/MINNEAPOLIS JULY/AUGUST 2015

Location: 1221 7th Avenue North, Minneapolis

**NRHP Status:** Eligible, Criterion C

Areas of Significance: Architecture



611 Emerson Avenue North, Minneapolis

**NRHP Status:** Listed, Criterion A, Criterion B

Areas of Significance: Education and social history Association with a significant person

Location: 718 Glenwood Avenue, Minneapolis

**NRHP Status:** Eligible, Criterion A

Areas of Significance: Commerce, engineering, industry, and invention

## Location:

Bounded by 1st Avenue North, 1st Street North, 10th Avenue, and 6th Street, Downtown Minneapolis

**NRHP Status:** Eligible, Criterion A, Criterion C

Areas of Significance: Commerce Architecture

Location: Brooklyn Park, Crystal, Robbinsdale, Golden Valley, Minneapolis

> NRHP Status: Eligible, Criterion A

Areas of Significance: Transportation

Location: 1800 Olson Memorial Highway, Minneapolis

**NRHP Status:** Eligible, Criterion A

Areas of Significance: Social history Politics/government

