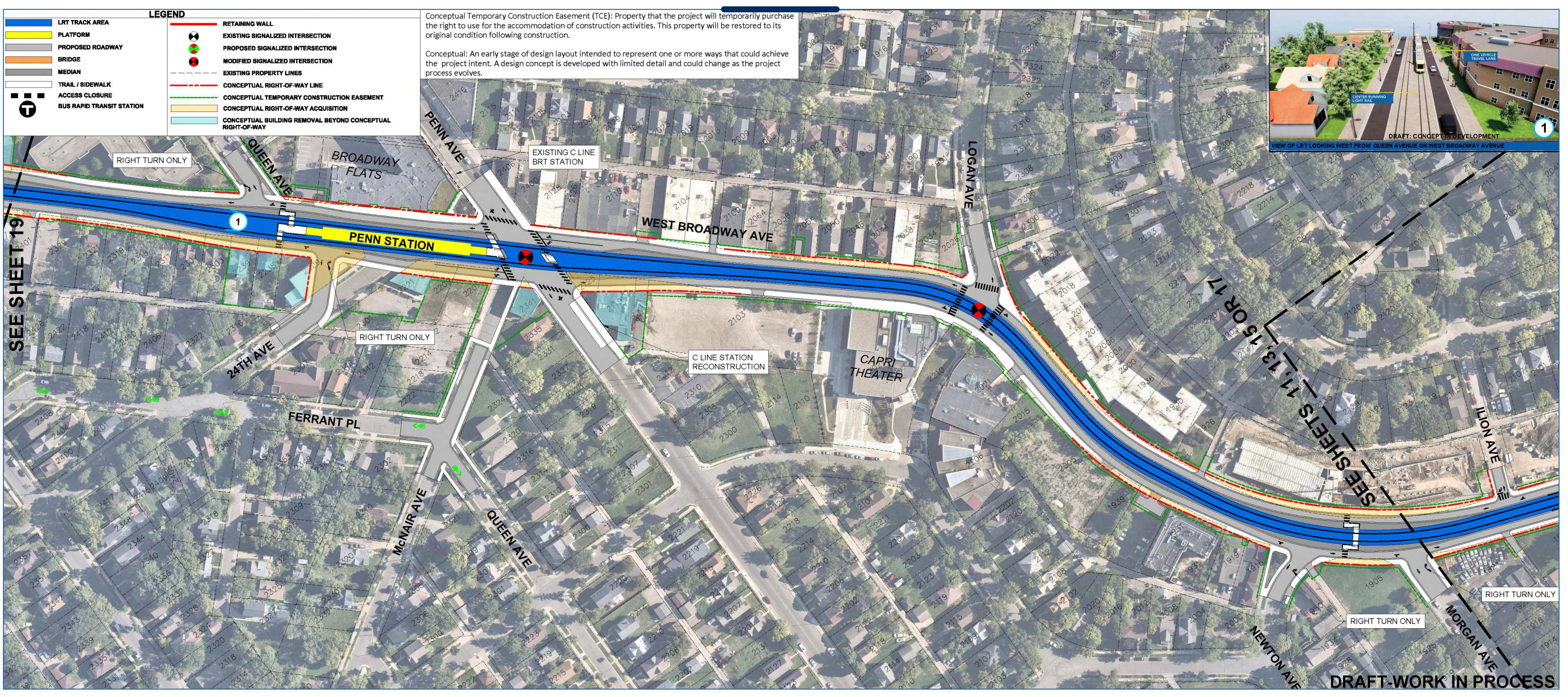


METRO BLUE LINE EXTENSION



CITY OF MINNEAPOLIS

WEST BROADWAY AVENUE

Ilion Avenue to Queen Avenue (Penn Avenue Station)

SHEET 18

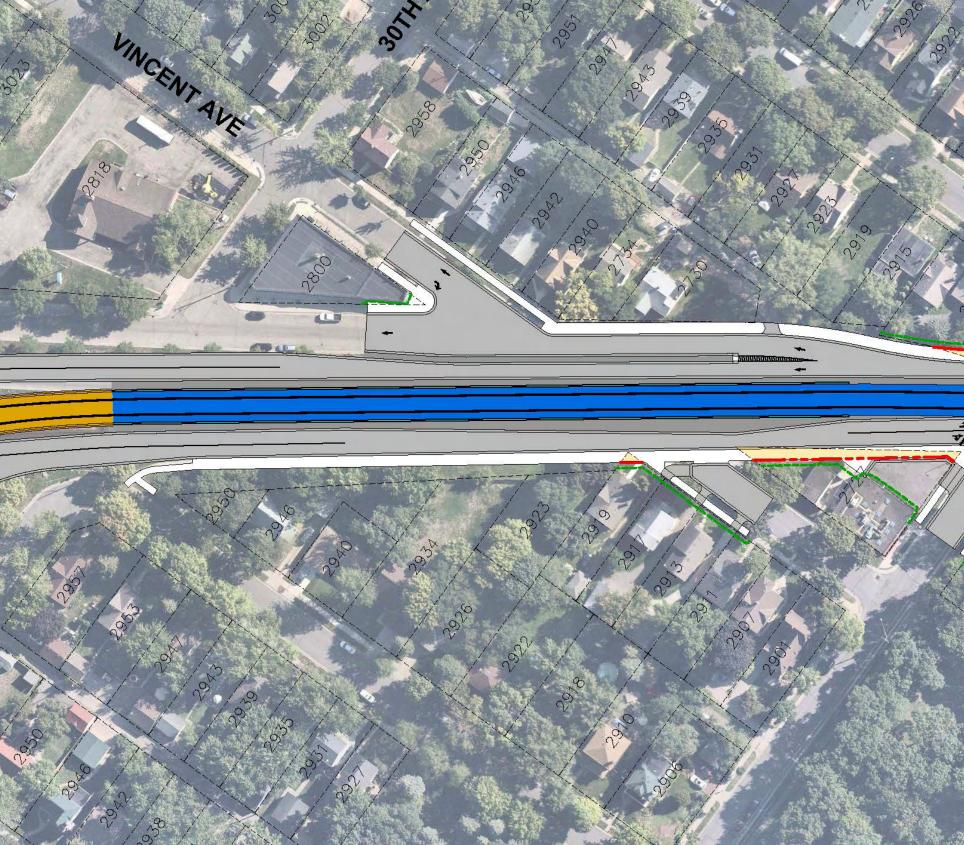


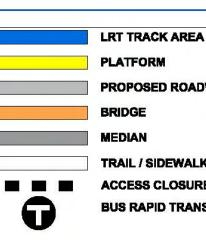




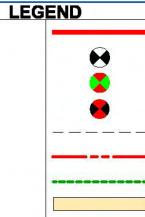


METRO BLUE LINE EXTENSION









RETAINING WALL

EXISTING SIGNALIZED INTERSECTION PROPOSED SIGNALIZED INTERSECTION MODIFIED SIGNALIZED INTERSECTION **EXISTING PROPERTY LINES** CONCEPTUAL RIGHT-OF-WAY LINE CONCEPTUAL TEMPORARY CONSTRUCTION EASEMENT CONCEPTUAL RIGHT-OF-WAY ACQUISITION CONCEPTUAL BUILDING REMOVAL BEYOND CONCEPTUAL RIGHT-OF-WAY

original condition following construction.

process evolves.

CITY OF MINNEAPOLIS

WEST BROADWAY AVENUE

Queen Avenue to 30th Avenue

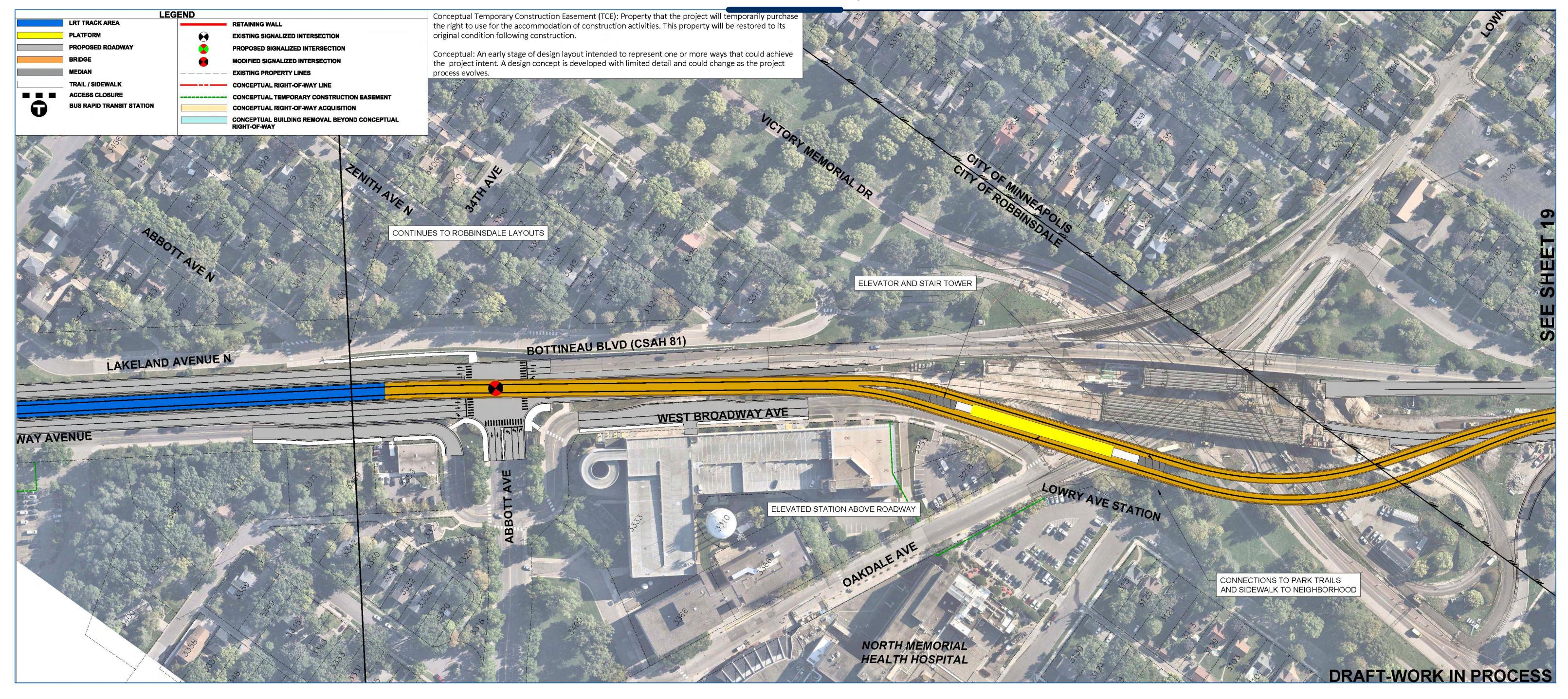


SHEET 19











METRO BLUE LINE EXTENSION

CITY OF MINNEAPOLIS

WEST BROADWAY AVENUE

30th Avenue to Abbott Avenue (Lowry Avenue Station)







METROPOLITAN