

Construction Update: June 7, 2019 Web: swirt.org Twitter: @SouthwestLRT

Construction Hotline

For urgent Southwest LRT construction issues, please call the 24-hour hotline at 612-373-3933 for assistance. Call the hotline for problems such as blocked access to business or residential areas, improper traffic sign placement or parking issues. For general questions or comments about Southwest LRT, please contact your Community Outreach Coordinator. For emergencies, always call 911.

Corridor-wide Activities: Eden Prairie, Minnetonka, Hopkins, St. Louis Park, Minneapolis

In June, expect to see the following activities throughout the alignment as crews prepare for construction:

- Surveying and staking
- Erosion control
- Utility locates and potholing to pinpoint the exact location of underground utilities
- Utility relocation and/or removal by private utility companies (electric, gas, communication)
- New utility installation such as sewer and water lines
- Retaining wall construction
- Earthwork
- Construction equipment and material delivery
- Trees, vegetation, roots shrubs and stump removal
- Fence installation around work areas
- Pile driving

Conditions are changing along the corridor and we want you to be safe. Construction areas and work zones are considered restricted property and trespassing laws/fines will be enforced. Please observe signage around construction areas and note conditions may change. Safety is our number one priority during construction. Stay alert. Stay safe.

Southwest LRT Construction Activities and Freight Trains

Please note, with portions of the SWLRT construction corridor located immediately adjacent to active freight rail lines, freight trains will follow their standard operating rules when approaching a construction area. Freight trains are required to sound their horn as the train approaches a construction area that is occupied by workers or equipment adjacent to the freight line, until the front of the train has passed the construction area. This will mean additional train horn soundings during construction.

SouthWest Station in Eden Prairie: On-going

The passenger drop-off lanes for SouthWest Transit Station have been moved to the west end of the parking structure. SouthWest Transit Station and buses will operate as usual. Reconstruction of the east entrance to SouthWest Transit and surrounding businesses will begin, anticipate median work and afterhours closures, with access from the west entrance. Demolition of the Culver's building will begin as early as June 17. Once demolition begins, the sidewalk on the north side of Technology Drive will be closed and a pedestrian detour will be in place to the south side of Technology Drive.

LRT Bridge at I-494/Flying Cloud Drive in Eden Prairie: Mid-June

Traffic control will be set up on I-494 and shoulder lane closures will occur to enable bridge abutment work for new LRT bridge construction over I-494 adjacent to Flying Cloud Drive. Expect to see a crane set up on site. On June 17, a six-hour closure of the I-494 ramp to eastbound TH 212 is anticipated.

Golden Triangle Station in Eden Prairie: On-going

Pile driving activities will continue overnight between the hours of 1:00 AM and 7:00 AM. Expect heavy equipment in the area and activities such as pavement removal, excavation and grading. No detours, road or lane closures are anticipated for this work.

Cedar Lake and Kenilworth Trail Closures

The Cedar Lake Trail and Kenilworth Trail closed on Monday, May 13 **(see detour maps below)** and will be closed for two to three years. Since the closures, adjustments have been made to detour signage in St. Louis Park and Minneapolis. We appreciate and thank you for the feedback; we'll continue to evaluate the opportunity for improvements.

- Cedar Lake Trail: Closed through Hopkins and St. Louis Park until Fall 2021
 - The portion of the Cedar Lake Trail that is closing starts just east of the North Cedar Lake Trail connection in Hopkins to France Ave in St. Louis Park.
 - At this time, automobiles, bikes and pedestrians will continue to cross at Jackson St, Blake Road,
 Louisiana Ave, Wooddale Ave, TH-100 and Beltline Blvd.
 - Cedar Lake Trail will remain open between France Ave in St. Louis Park and Kenilworth Trail/Midtown Greenway intersection in Minneapolis. The Midtown Greenway will remain open.
- Kenilworth Trail: Closed in Minneapolis until Summer 2022

- The portion of the Kenilworth Trail that is closing starts at the intersection with the Midtown Greenway and extends northeast to just south of W 21st St.
- At this time, automobiles, bikes and pedestrians will continue to cross at Cedar Lake Parkway and at W 21st St.
- Kenilworth Trail access will remain open between W 21st St and the North Cedar Lake Trail, even though construction activities may commence in this area and trail access will be modified. The Midtown Greenway will remain open.

The civil contractor will be doing the following construction activities that do not result in significant vibration generation:

- Field surveys
- Installation of construction site fencing and erosion control work
- Utility relocations
- Clearing and grubbing, including tree removal

Works Progress Administration (WPA) Wall Located at the Cedar Lake (Kenilworth) Channel: Mid-June

Salvage work is scheduled to begin early mid-June. This work includes manual and mechanical excavation in sections. This work may take up to 4 months depending on the condition of the wall and preservation protocols. The channel will remain open for recreational use but will be narrowed to approximately 25 feet during this work. A full closure of the channel is expected later this summer; a 14-day advanced notification will be provided prior to a full closure.

Upcoming Roadway Closures: Advanced detour signage will go up approximately seven days prior to closure. As more information is available, we will include in weekly updates.

| Community | Roadway | As Early As | Duration |
|---|---|-------------|---|
| Eden Prairie | FULL CLOSURE eastbound TH 212 ramp to Prairie Center Drive | June 11 | Approx. 4 hours |
| Eden Prairie (see detour map) | FULL CLOSURE of I-494 Ramp to eastbound TH 212 | June 17 | Approx. 1 day |
| Eden Prairie | PARTIAL CLOSURE of eastbound ramp (down to one lane) from Valley View Rd to TH 212 | Early July | Approx. 3 – 4 weeks |
| Hopkins | FULL CLOSURE of Excelsior Blvd at the intersection of Jackson Ave N and Milwaukee St | Late Summer | Two, 2-week closures (approx. 28 days total) |
| Hopkins | FULL CLOSURE of Blake Rd at the Cedar Lake Trail and freight rail crossing | July | Approx. up to 2 weeks |

| St. Louis Park | FULL CLOSURE of Louisiana Ave at the Cedar | Mid-June | Approx. up to a 4-day |
|---------------------------------|---|----------|-----------------------|
| (see detour map) | Lake Trail | | closure |
| Minneapolis (see detour map) | PARTIAL CLOSURE of Burnham Rd from Cedar Lake Pkwy to Park Ln (approx. 800 ft); two-way traffic allowed on Burnham Rd Bridge during detour | Mid-June | Approx. 30 days |

Glenwood Avenue in Minneapolis: Mid/Late June

Full road closure between Lyndale Ave N and 11th St N is scheduled to close as early as mid-to late June for approximately two years; local access to businesses will be maintained. Generally, vehicle detours will use Lyndale Ave, Olson Memorial Highway and 7th/10th Streets. Pedestrian detour will utilize Border Ave., Holden St. and Royalston Ave. sidewalks. **See detour map below.** Advanced detour signage will go up approximately seven days prior to the roadway closure.

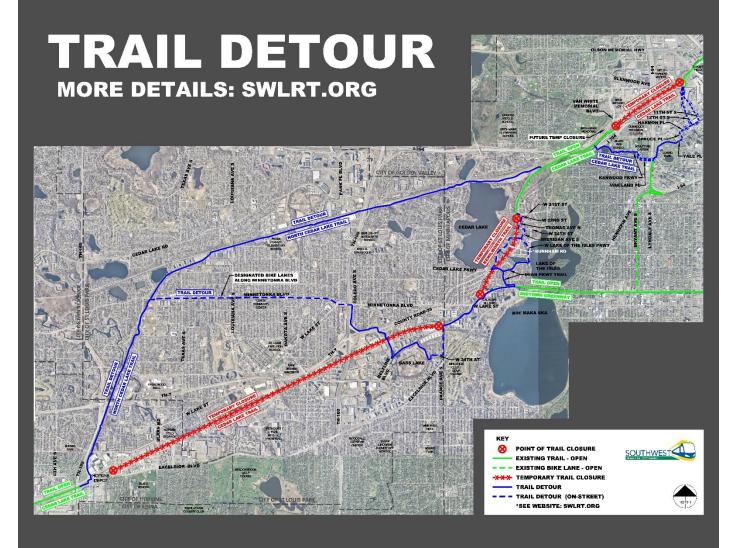
Cedar Lake Trail Minneapolis: Mid/Late June

The Cedar Lake Trail in Minneapolis from Linden Yards located west of Van White Blvd. to east of Royalston Ave. will close as early as mid-to late June and be closed for approximately two years. Detour signage will notify trail users of alternative routes which have been designed in coordination with members of the biking community and project partners. **See detour map below.**

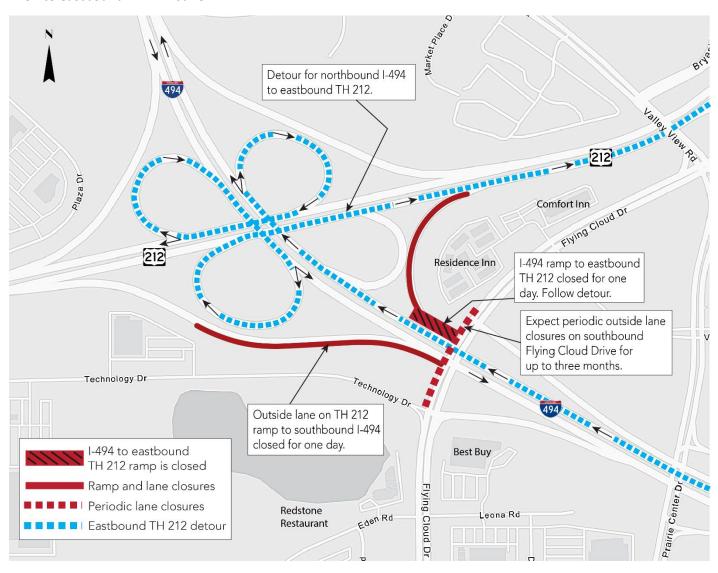
Stakeholder Outreach

Project staff will be in the community to share upcoming construction information with residents, businesses and trail users. Follow us on Twitter (@SouthwestLRT) for the latest information.

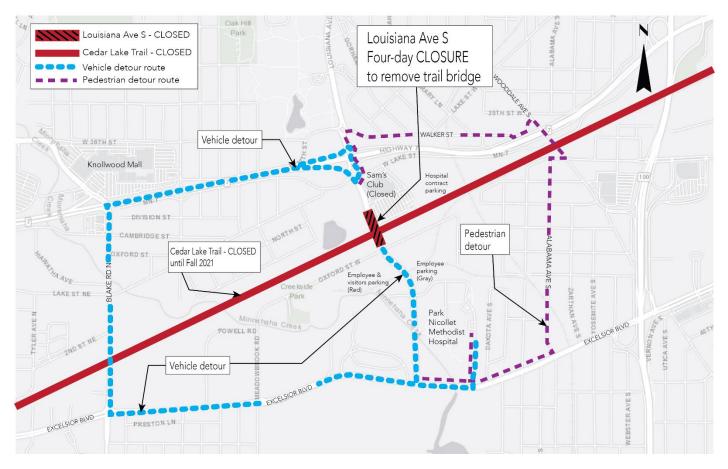
- Saturday, June 8: Kenwood Community School Environmental Festival; Kenwood Recreation Center; 9:00 AM 2:00 PM
- Tuesday, June 11: Hopkins City Council Work Session; Hopkins Fire Station; 6:30 PM
- Friday, June 14: Elmwood Neighborhood Gathering; Justad Park; 6:00 PM 8:30 PM



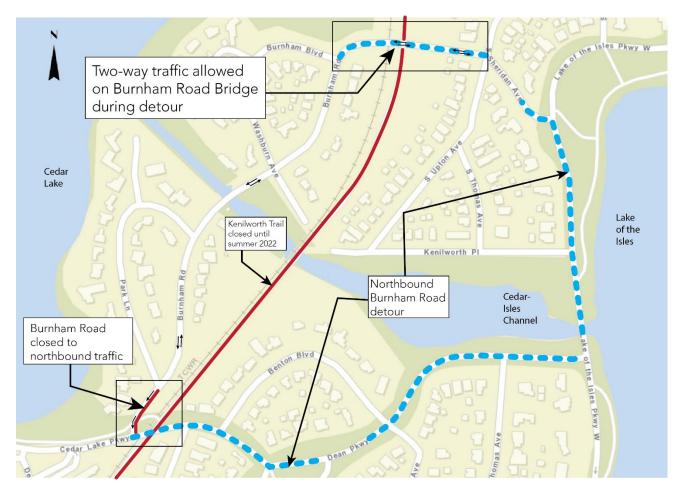
I-494 to eastbound TH 212: June 17



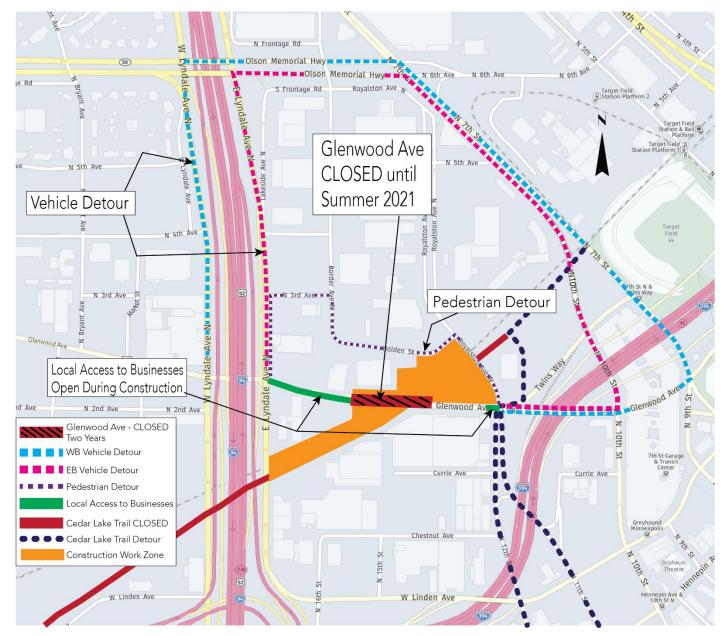
Louisiana Avenue Full Closure at Cedar Lake Trail Detour Map: Mid-June



Burnham Road Partial Closure at Cedar Lake Parkway in Minneapolis Detour Map: Mid/Late June



Glenwood Avenue in Minneapolis Detour Map: Mid/Late June



Cedar Lake Trail Minneapolis Detour Map: Mid/Late June

