

Kenilworth Landscape Design Community Meeting

Jim Alexander/John Slack Wednesday, November 18, 2015














Today's Topics

- Welcome and Recap
- Review Final Landscape
 Design Recommendations
- Next Steps
- Questions and Discussion



Welcome and Recap



Landscape Design Public Engagement To Date

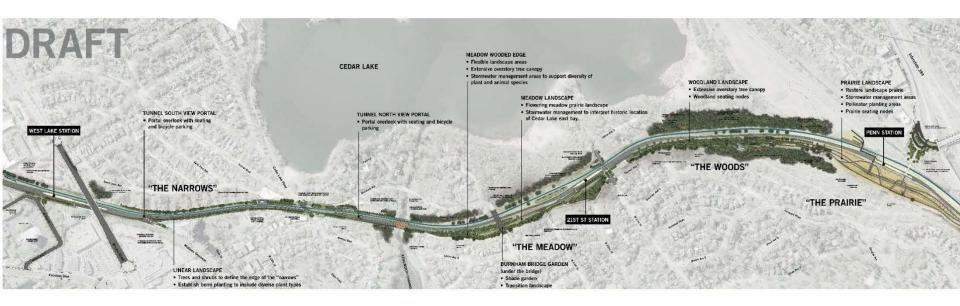
	Topic	Date
Committee Meeting	Kick-off Meeting	May 19
Community Workshop	Listening/Information Gathering	June 13
Committee Meeting	Brainstorming	June 25
Committee Meeting	Discuss Draft Concepts	July 16
Committee Meeting	Walking Tour	July 22
Community Workshop	Present Concept Designs, Seek Input	Aug 8
Pop-Up Events	Present Concept Designs, Seek Input	July 11-15
Committee Meeting	Confirm Direction	Aug 24
Committee Meeting	Review Design Recommendations	Oct 26



Review Final Landscape Design Recommendations

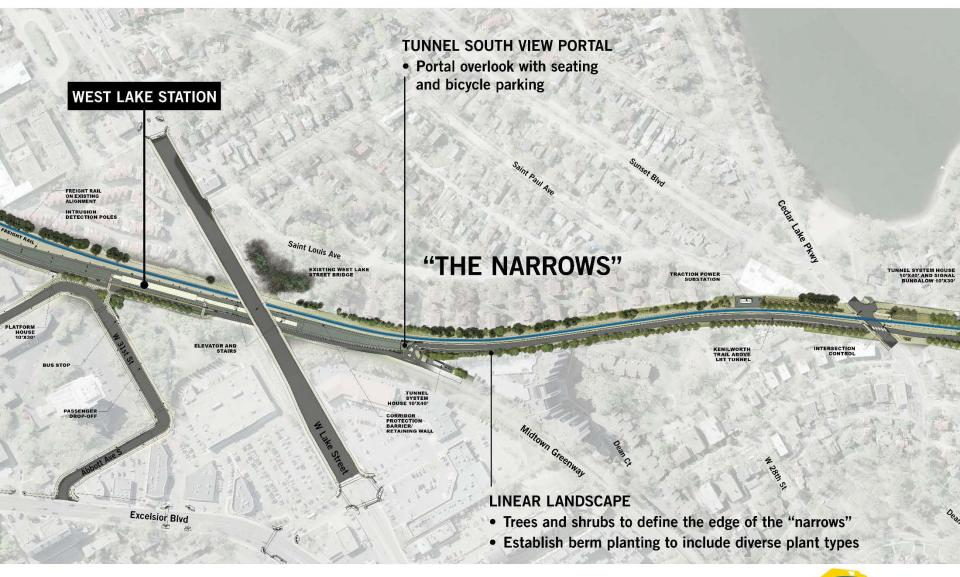


Kenilworth Corridor Final Landscape Plan

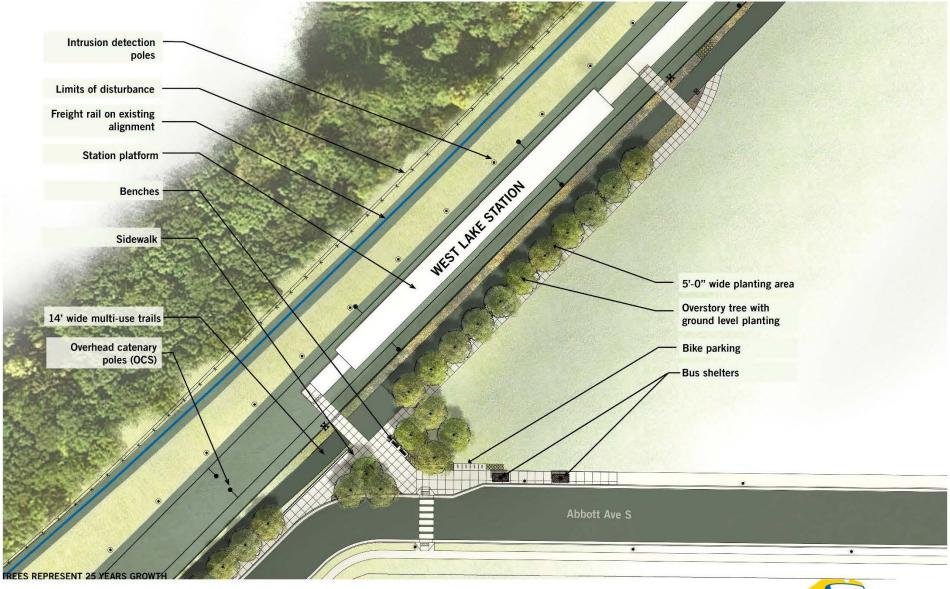




The Narrows



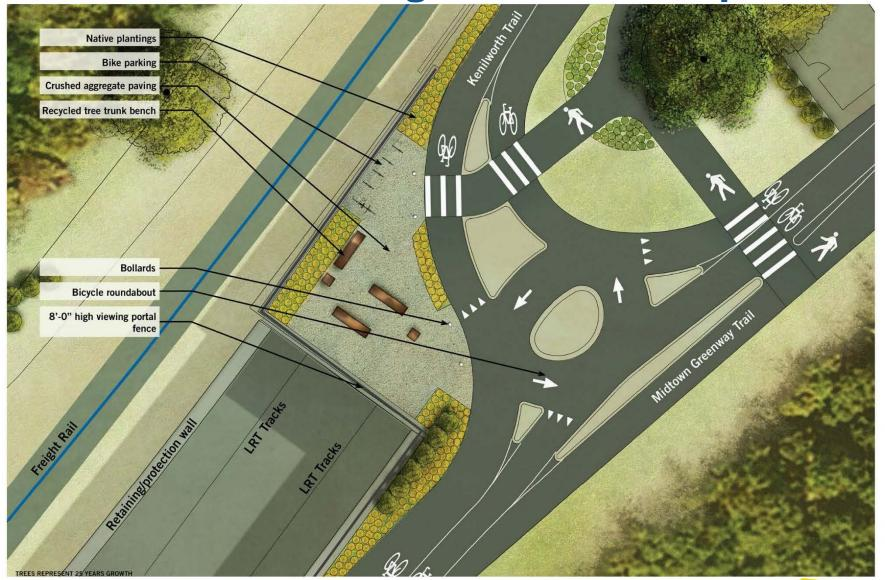
West Lake Station Landscape Design



West Lake Station



South Portal Viewing Area Landscape Plan



South Portal Viewing Area: Bird's-Eye View Looking West



South Portal Viewing Area: Perspective View Looking Southwest



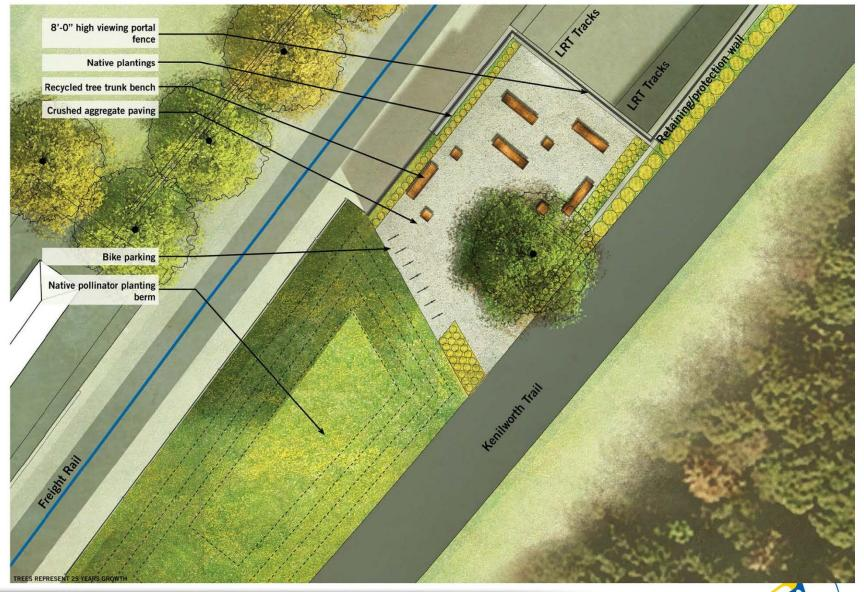
View Away from South Portal Looking North



MEADOW WOODED EDGE Flexible landscape areas The Meadow · Extensive overstory tree canopy · Stormwater management areas to support diversity of plant and animal species MEADOW LANDSCAPE · Flowering meadow prairie landscape TUNNEL NORTH VIEW PORTAL Stormwater management to · Portal overlook with seating interpret historic location of and bicycle parking Cedar Lake east bay. INTRUSION DETECTION 21ST ST STATION EXISTING TREE "THE MEADOW" **BURNHAM BRIDGE GARDEN** (under the bridge) Shade garden Transition landscape



North Portal Viewing Area Landscape Plan



North Portal Viewing Area: Bird's-Eye View Looking Northwest



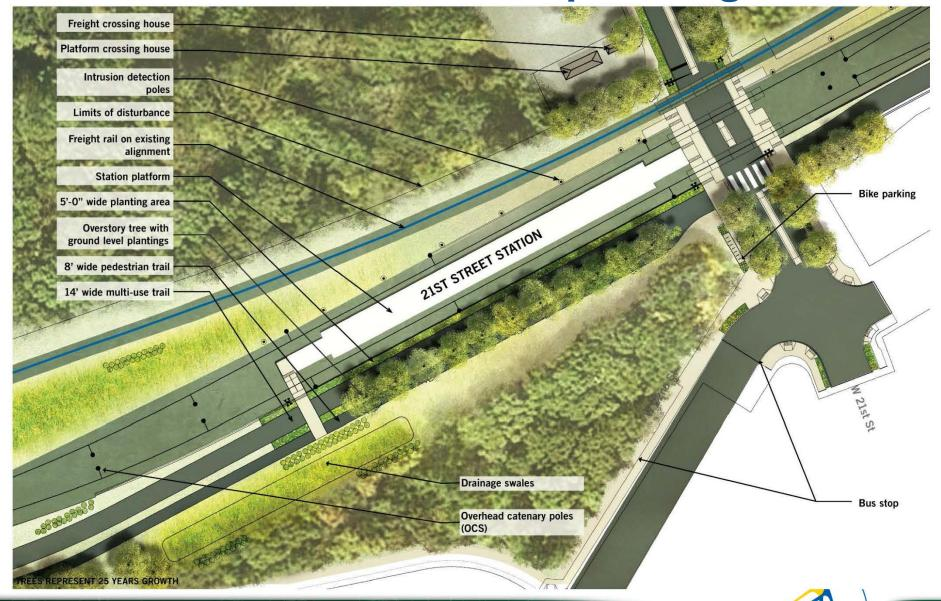
North Portal Viewing Area: Perspective View Looking North



View Towards 21st Street Station



21st Street Station Landscape Design



21st Street Station

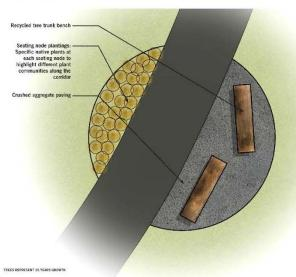


The Woods

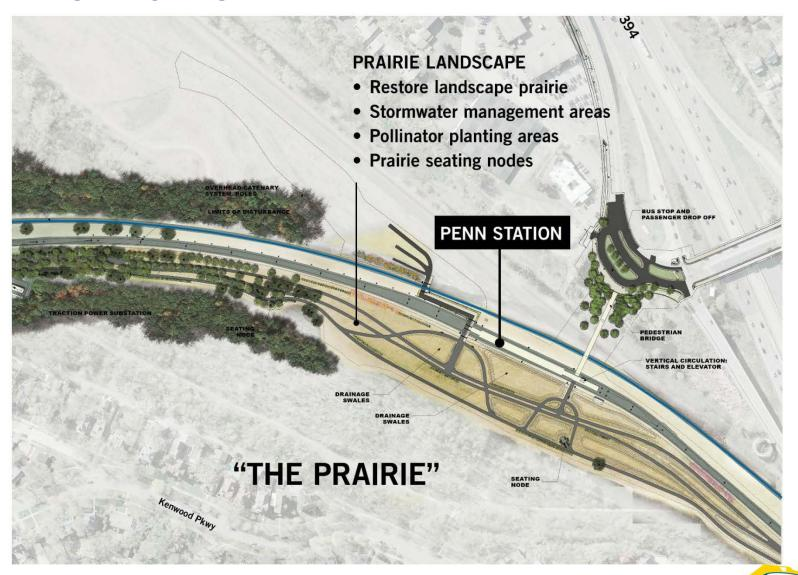


Seating Nodes

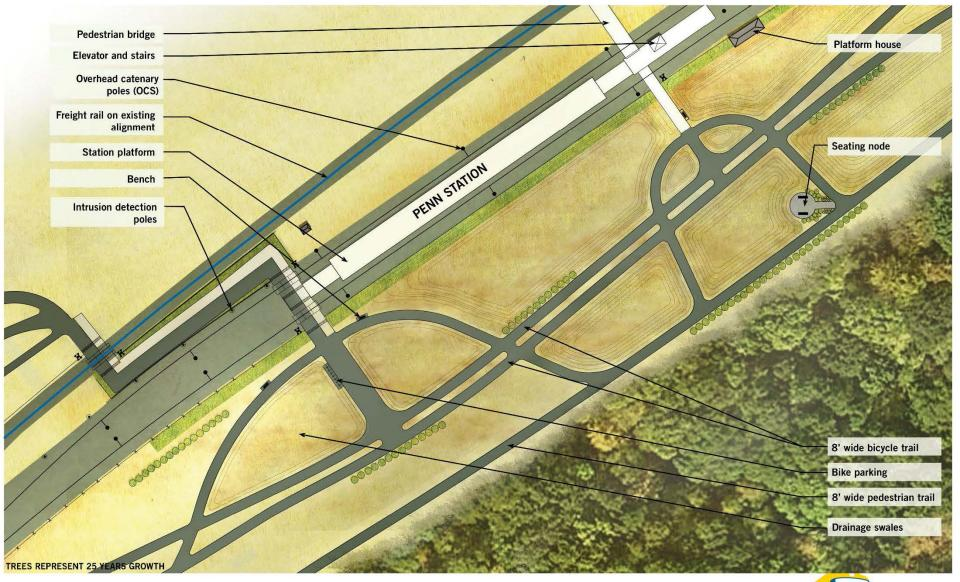




The Prairie




Penn Station Landscape Design



Penn Station



View Towards Penn Station



Recommended Corridor Fencing

- Split rail fence along freight rail when LRT is running in the tunnel
- Wood post and cable fence between LRT and trail





Recommended Station Fencing

Metal fence between LRT and trail at stations





Kenilworth Landscape: Budget and Costs

- Landscape budget =
 - \$1.6 M in today's construction cost
 - \$3.2 M in year of expenditure

- Preferred combined concept "Landscape
 Evolution" costs =
 - Approximately \$1.6 M in today's construction costs
 - Approximately \$3.2 M in year of expenditure



Kenilworth Landscape: Budget and Costs

- Landscape costs include trees, plantings, ground covers,
 (5) seating nodes and (2) tunnel portal overlooks
- Landscape costs do not include:
 - Enhanced pavements
 - Upgrades to walls and corridor/station fences
 - Upgrades to wayfinding or signage
 - Long-term maintenance
 - Enhancements to sub-station/ crossing house buildings



Next Steps



Anticipated Project Schedule

Element	Timeframe
Complete 90% Design (Civil)	Winter/Spring 2016
Complete 100% Design (Civil)	Spring 2016
Final Environmental Impact Statement	Spring 2016
Record of Decision	Summer 2016
Anticipated Start of Civil Construction	Fall 2016
Anticipated Start of Systems Construction	Winter 2016
Anticipated Start of OMF Construction	Spring 2017
Heavy Construction	2017-2019
Revenue Service	2020

^{*} The environmental review of the project is ongoing and all of the project details remain subject to change throughout that process



Questions/Discussion



More Information

Online:

www.SWLRT.org

Email:

SWLRT@metrotransit.org

Twitter:

www.twitter.com/southwestlrt

