

Construction Update: July 12, 2019

Web: swlrt.org

Twitter: @SouthwestLRT

Construction Hotline: 612-373-3933

Construction Open Houses

Beginning next week on July 16, the Southwest Project Office is hosting an open house in each city along the project. Construction has begun throughout the corridor and these open houses will provide an opportunity to learn about on-going activities in your community and surrounding areas. The open houses are from 4:30 - 7:00 PM, with a short presentation at 6:00 PM, on the following dates:

- Tuesday, July 16: St. Louis Park City Hall, Council Chambers
- Thursday, July 18: Eden Prairie City Center, Heritage Room
- Monday, July 22: Eagle Ridge Academy School, Cafeteria, Minnetonka
- Tuesday, July 23: Bryn Mawr Elementary School, Cafeteria, Minneapolis
- Thursday, July 25: Hopkins Depot, Railroad Room

See the Southwest LRT Public Involvement page for more details: swlrt.org

On-going Activities Update

Corridor-wide: Eden Prairie, Minnetonka, Hopkins, St. Louis Park, Minneapolis

Conditions are changing along the corridor as work continues including survey work, staking, earth work, major utility relocation and vegetation removal with heavy equipment.

SouthWest Station in Eden Prairie: On-going

The passenger drop-off lanes for SouthWest Transit Station have been moved to the west end of the parking structure. SouthWest Transit Station and buses are operating as usual. Reconstruction of the east entrance to SouthWest Transit and surrounding businesses is almost complete; landscaping will be done later. Demolition of the Culver's building and site prep is complete. Pile driving for utility work near the former Culver's site is anticipated to

begin the week of July 22. The sidewalk on the north side of Technology Drive will be closed and a pedestrian detour will be in place to the south side of Technology Drive to allow for this utility work.

LRT Bridge at I-494/Flying Cloud Drive in Eden Prairie: On-going

Traffic control is set up on I-494 and shoulder lane closures will occur to enable bridge abutment work for new LRT bridge construction over I-494 adjacent to Flying Cloud Drive. Expect heavy equipment in the area as excavation begins. Additional traffic control and traffic shifts will take place as needed to construct the bridge pier in the median of I-494.

Golden Triangle Station in Eden Prairie: On-going

Expect heavy equipment in the area. No detours, road or lane closures are anticipated for this work. Pile driving work has resumed during daytime hours.

Excelsior Boulevard Area in Hopkins: On-going

The new temporary parking lot for the Hopkins Depot is complete and opened to the public. Beginning the week of July 8, site security fencing at the original lot is anticipated to be installed. Expect traffic delays as work will intensify in this area in the coming weeks. Crews will begin to remove trail pavement and begin excavation for future bridge piers. The sidewalk will be closed on the northside of Excelsior Boulevard in the immediate vicinity of the tracks beginning the week of July 15 as piling for bridge piers begins, follow posted pedestrian detours. Removal of existing freight tracks will also begin. A full closure of Excelsior Boulevard at the freight railroad crossing is expected later this summer.

Cedar Lake and Kenilworth Trail Closures: On-going

The Cedar Lake Trail and Kenilworth Trail are closed for two to three years (see detour maps below). Since the closures were put in place in May, adjustments have been made to detour signage in St. Louis Park and Minneapolis based on trail-user feedback.

- Cedar Lake Trail: Closed through Hopkins and St. Louis Park until Fall 2021
 - The portion of the Cedar Lake Trail that closed starts just east of the North Cedar Lake Trail connection in Hopkins to France Avenue in St. Louis Park.
 - At this time, automobiles, bikes and pedestrians will continue to cross at Jackson Street, Blake Road,
 Louisiana Avenue, Wooddale Avenue, TH 100 and Beltline Blvd.
 - Cedar Lake Trail will remain open between France Avenue in St. Louis Park and Kenilworth
 Trail/Midtown Greenway intersection in Minneapolis. The Midtown Greenway will remain open.
- Kenilworth Trail: Closed in Minneapolis until Summer 2022

- The portion of the Kenilworth Trail that closed at the intersection with the Midtown Greenway and extends northeast to just south of W 21st St.
- At this time, automobiles, bikes and pedestrians will continue to cross at Cedar Lake Parkway and at W 21st Street.
- Kenilworth Trail access will remain open between W 21st Street and the North Cedar Lake Trail, even though construction activities may commence in this area and trail access will be modified. The Midtown Greenway will remain open.

Upcoming Work

Smetana Road in Minnetonka and Hopkins: Late July/Early August

Private utilities began to prepare this area for Southwest LRT construction. Site fencing and erosion control is also being installed. Beginning in late July or early August there will be three phases of closures on Smentana and Feltl Roads. Closures will begin with Smetana Road having up to two overnight closures to install temporary watermain. Following that work, a five- to six-week closure of Smetana Road between Feltl Court to Feltl Drive will occur. Signs will be posted seven days before the closure. **See detour map below.**

Minnesota River Bluffs Regional Trail in Hopkins: July 13

Closure of the Minnesota River Bluffs Regional Trail in Hopkins in two short segments is anticipated beginning the week of July 13. Signs will be posted seven days before the closure to notify trail users.

- Between 11th Avenue South and Shady Oak Road, trail users will follow a pedestrian and bike detour via Shady Oak Road, Excelsior Boulevard and 11th Avenue South. This closure will last for approximately two weeks as crews establish the construction site and build temporary facilities. This closure is anticipated on July 13. See detour map below.
- Between 5th Avenue South and 8th Avenue South, trail users will follow a pedestrian and bike detour a
 quarter of a block via 8th Avenue, Excelsior Boulevard and 5th Avenue. The closure will last approximately two
 and a half years. This closure is anticipated on July 18. See detour map below.

Louisiana Avenue in St. Louis Park: July 17

A full road closure of Louisiana Avenue at the Cedar Lake Regional Trail is anticipated to begin July 17 as crews demo the existing bridge. This closure will last up to five days. Oxford Street at Louisiana remains open. Traffic moving south will detour west onto Highway 7, south onto TH 169 and back east on Excelsior Boulevard. Traffic moving north with detour west onto Excelsior Boulevard, north onto TH 169 and back east on Highway 7. **See detour map below.**

Burnham Road in Minneapolis: Week of July 15

A partial closure of Burnham Road from Cedar Lake Parkway to Park Lane (approx. 800 ft) is anticipated the week of July 15. Two-way traffic will be allowed on Burnham Road Bridge during detour. This closure will last approximately 30 days. See detour map below.

Works Progress Administration (WPA) Wall Located at the Cedar Lake (Kenilworth) Channel: Mid-July

Work to retrofit the existing pedestrian bridge for construction vehicles is almost complete. Salvage work is scheduled to begin in mid-July. This work includes manual and mechanical excavation in sections. This work may take up to 4 months depending on the condition of the wall and preservation protocols. The channel will remain open for recreational use but will be narrowed to approximately 25 feet during this work. A full closure of the channel is expected later this summer; a 14-day advanced notification will be provided prior to a full closure.

Glenwood Avenue in Minneapolis: July 15 at approximately 5:00 AM

A full road closure of Glenwood Avenue between Lyndale Avenue North and 11th Street North is occurring on July 15 for approximately two years; local access to businesses will be maintained. Generally, vehicle detours will use Lyndale Avenue, Olson Memorial Highway and 7th/10th Streets. The pedestrian detour will utilize Border Avenue, Holden Street and Royalston Avenue sidewalks. **See detour map below.**

Cedar Lake Trail in Minneapolis: July 15 at approximately 6:00 AM

The Cedar Lake Trail in Minneapolis from Linden Yards located west of Van White Boulevard to east of Royalston Avenue will close on July 15, in conjunction with the closure of Glenwood Avenue. The trail will be closed for approximately two years, until summer 2021. Follow detour signs east via Kenwood Parkway, Vineland Place, Loring Park trail into downtown Minneapolis. To return to the Cedar Lake Trail, which remains open east of Royalston Avenue, travel via Harmon Place and north along 11th Street South. For trail users traveling west, follow bike detours via 12th Street into downtown Minneapolis, travel west on Harmon Place through Loring Park to Vineland Place and Kenwood Parkway. Trail detours were designed in coordination with members of the biking community and project partners. **See detour map below.**

Upcoming Roadway Closures: To give people advanced notice, the table below includes a list of planned closures. Detour signage will be in place seven days prior to closure to give notice of the actual closure date. As more information is available, we will include in weekly updates.

Community	Roadway	Anticipated Timeframe	Approx. Duration
Hopkins	FULL CLOSURE of Excelsior Boulevard at the intersection of Jackson Avenue North and Milwaukee Street	Late Summer	Two, 2-week closures (approx. 28 days total)
Hopkins	FULL CLOSURE of Blake Road at the Cedar Lake Trail and freight rail crossing	Late Summer	Up to 2 weeks

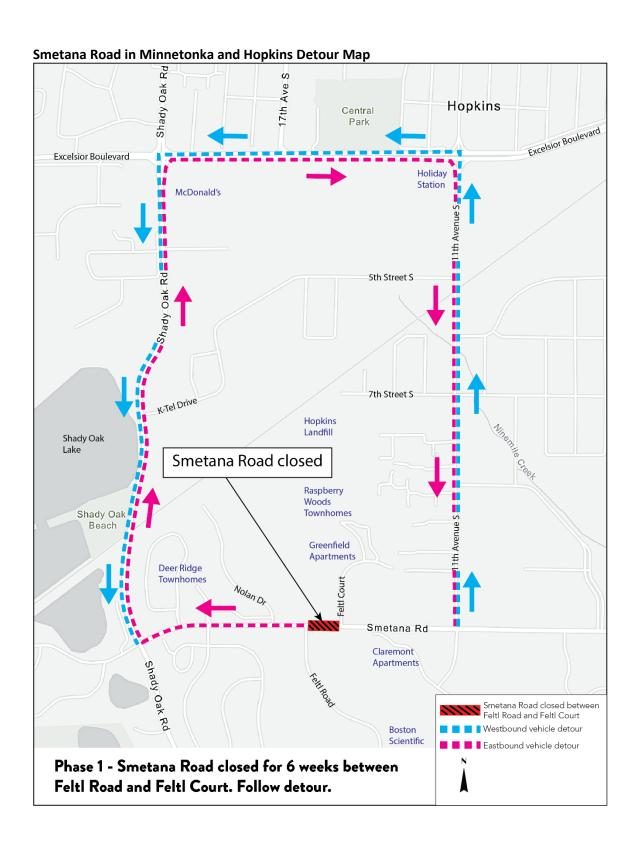
Meetings and Events

Project staff will host pop-up events and attend community events to share upcoming construction information with residents, businesses and trail users. Follow us on Twitter (@SouthwestLRT) for the latest information.

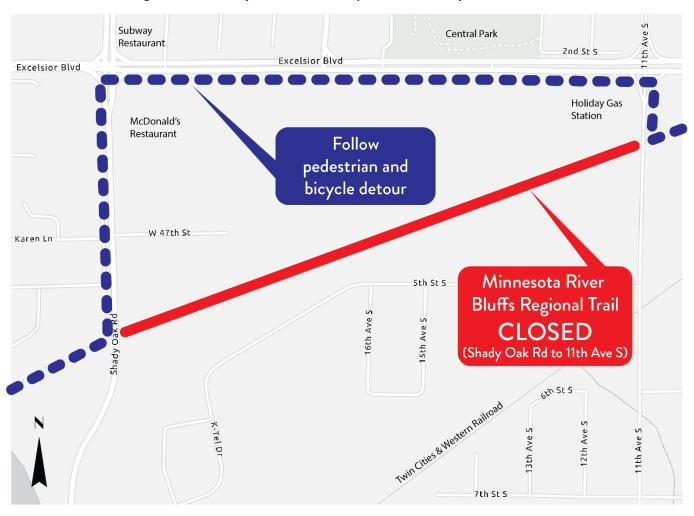
- Monday, July 15: Pop-ups at Cedar Lake Trail near Royalston and near Van White; 7:30 AM 9:00 AM
- Saturday, July 20: Hopkins Raspberry Festival, Mainstreet; 9:00 AM 12:30 PM
- Saturday, July 20: Metro Transit Police Department Open House, Heywood Campus; 11:00 AM 2:00 PM
- Saturday, July 20: Chicago, Milwaukee, St. Paul and Pacific Depot Open House, Jorvig Park; 1:00 PM 4:00 PM

Lunda/CS McCrossan Joint Venture, the civil contractor, will be hosting a career fair; stop by to find explore opportunities in the construction industry:

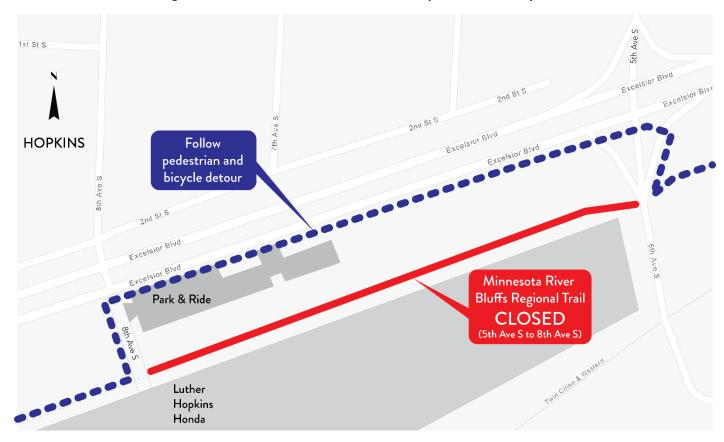
• Thursday, August 22: Minneapolis Urban League, 2100 Plymouth Avenue North, Minneapolis; 8:00 AM – 12:00 PM

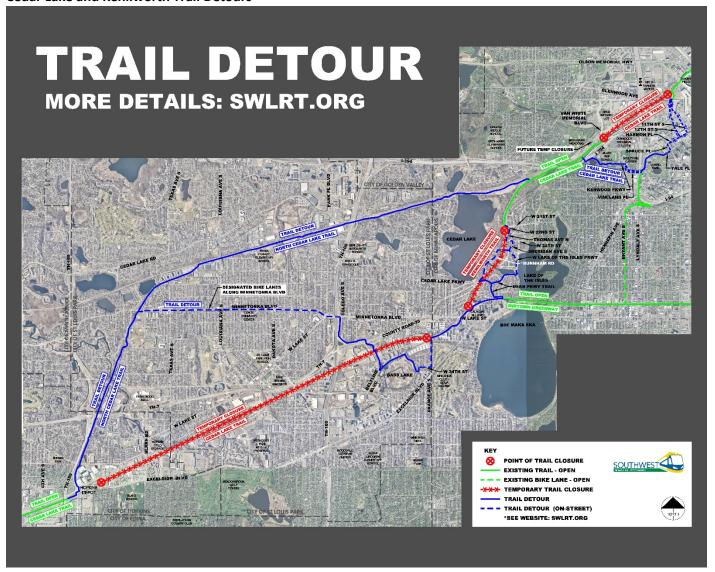


Minnesota River Bluffs Regional Trail Shady Oak to 11th in Hopkins Detour Map

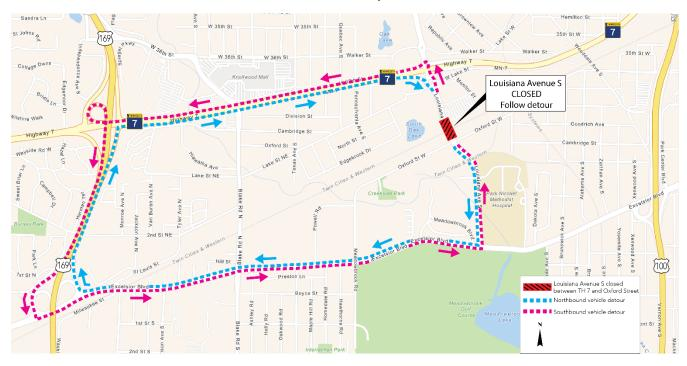


Minnesota River Bluffs Regional Trail 8th Avenue to 5th Avenue in Hopkins Detour Map

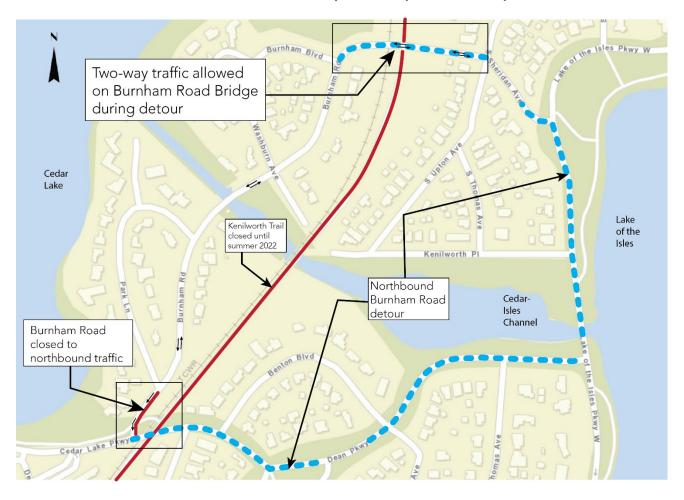




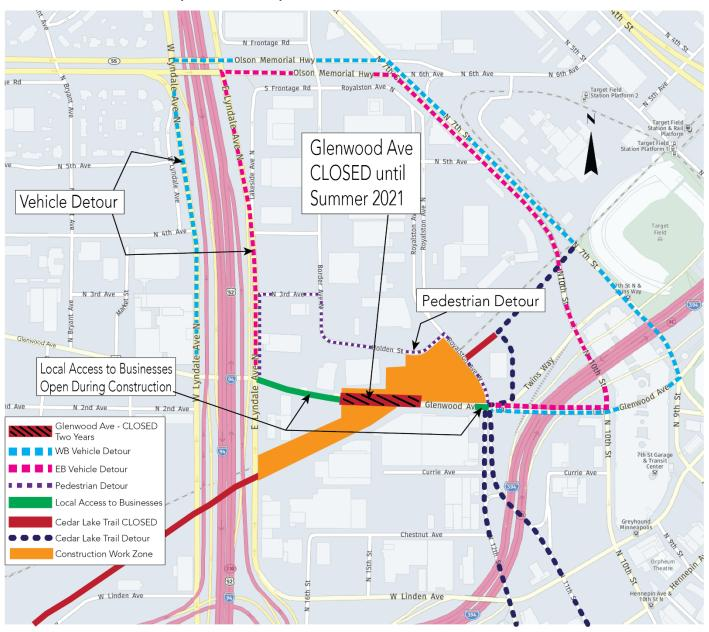
Louisiana Avenue Full Closure at Cedar Lake Trail Detour Map



Burnham Road Partial Closure at Cedar Lake Parkway in Minneapolis Detour Map



Glenwood Avenue in Minneapolis Detour Map



Cedar Lake Trail in Minneapolis Pedestrian and Bike Detour Map

