

Upcoming Excelsior Boulevard Traffic Impacts

On Monday, April 5 eastbound lanes on Excelsior Boulevard in Hopkins will close between 11th Avenue and 5th Avenue for about a month as work is conducted on 8th Avenue. As early as the week of April 12, a full closure of the westbound lanes will occur to advance an LRT bridge over Excelsior Boulevard. Vehicle traffic will be detoured for approximately 10 weeks. See upcoming detour map.

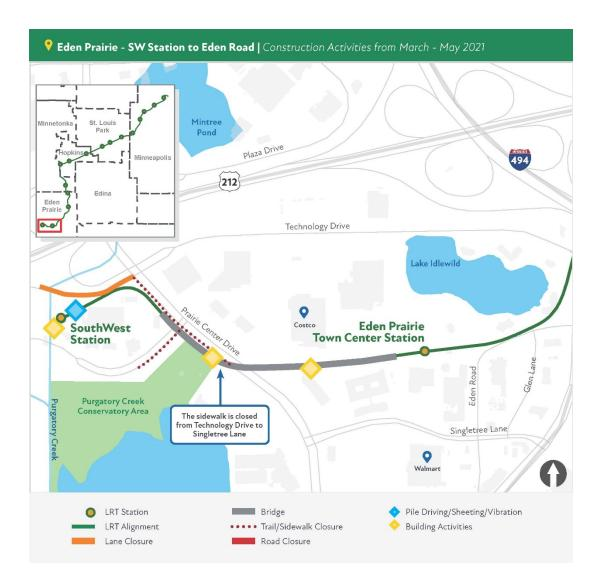
Weekly Construction Photo: Prairie Center Drive LRT Bridge in Eden Prairie



Crews use equipment to place concrete onto the deck of the Prairie Center Drive LRT bridge in Eden Prairie.

Eden Prairie

Eden Prairie Construction: Map 1 of 2

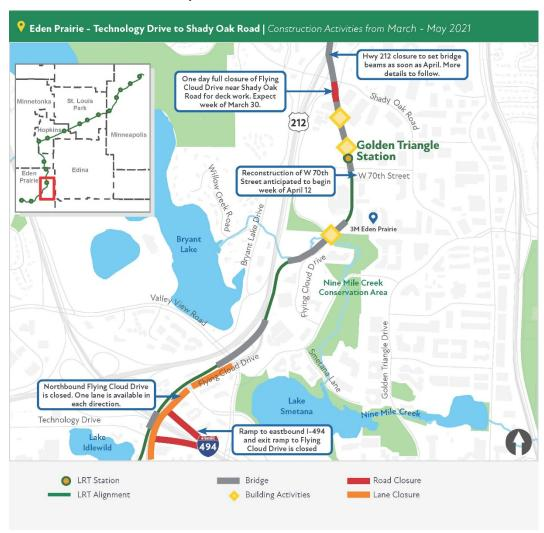


SouthWest Station to Eden Prairie Town Center Station

Construction Overview: At the SouthWest Station we are constructing a new park-and-ride ramp adjacent to the existing ramp and a combined bus and LRT station. Moving east, the Prairie Center Drive LRT Bridge extends from the SouthWest Station area over Technology Drive and Prairie Center Drive. Moving east, LRT will enter the Eden Prairie Town Center Station area.

- The right-turn lane on the eastbound Highway 212 ramp to Prairie Center Drive remains closed.
- The SouthWest station area remains a busy construction site with ongoing piling and concrete work.
- Work continues on the Prairie Center Drive as crews work on bridge walkways.
- Sidewalks near the intersection of Prairie Center Drive and Technology Drive remain closed, please follow signage to ensure your safety. (See the SouthWest pedestrian detour map).

Eden Prairie Construction: Map 2 of 2



LRT Bridge at I-494 to Shady Oak Road

Construction Overview: In this portion of Eden Prairie, an LRT bridge will cross over I-494, parallel to Flying Cloud Drive; this bridge is almost complete. Flying Cloud Drive is being reconstructed and LRT track installed. LRT will travel on bridges over Flying Cloud Drive and Nine Mile Creek. The Golden Triangle Station is being constructed as well as an LRT bridge over Shady Oak Road and Highway 212.

Current activities to expect in this area:

• The I-494 off-ramp to Flying Cloud Drive has closed for the 2021 construction season. The I-494 on-ramp from Flying Cloud Drive is expected to remain closed through summer. These closures are to accommodate LRT construction on Flying Cloud Drive between Valley View Road and Town Center Place.

• Traffic is reduced to one lane in both directions on Flying Cloud Drive between Town Center Place to

Valley View Road through summer.

• Intersections from Flying Cloud Drive to Technology Drive and Viking Drive will remain open, subject to

intermittent, short-term lane reductions. Left turns in and out of Technology Drive at the Flying Cloud

Drive intersection are temporarily prohibited through summer.

• Expect temporary lane closures on Prairie Center Drive between the eastbound Highway 5 off-ramp and

Singletree Lane to accommodate LRT bridge deck work through the first week of April.

• Reconstruction and full closure of West 70th Street will begin in April and in place through the fall.

Access between Flying Cloud Drive and Shady Oak Road will be interrupted. Traffic detours to local

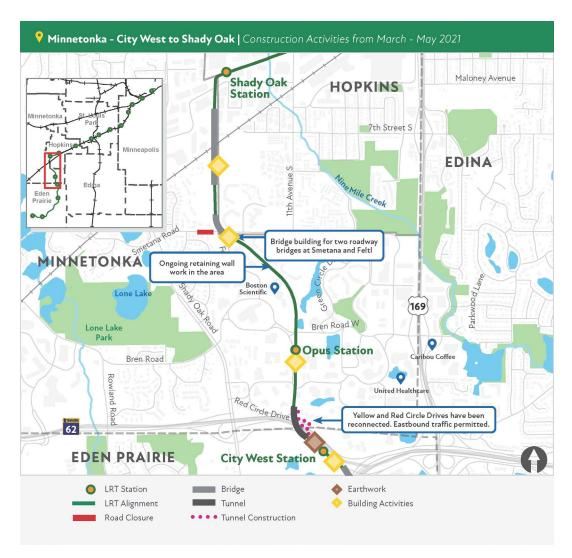
businesses will be installed 7 days before the start date.

Crews are advancing the south leg of the Highway 62 LRT tunnel and area retaining walls. Anticipate pile

driving for retaining wall work.

Minnetonka

Minnetonka Construction: Map 1 of 1



City West Station in Eden Prairie to Shady Oak Station in Hopkins

Construction Overview: The City West Station area continues with preparation work for retaining walls. Major elements in this segment include an LRT tunnel under Highway 62, the Opus Station, many large retaining walls, the Smetana/Feltl roadway bridges over LRT and the Hopkins/Minnetonka LRT Bridge ending at the Shady Oak Road Station.

- Retaining wall work is ongoing near Yellow and Red Circle Drives, and north of Bren Road West, to Smetana Road.
- Opus Station construction continues to advance.
- Smetana Road from Feltl Road to Nolan Drive remains closed. A temporary bypass is in place east of the
 intersection of Smetana and Feltl Roads to accommodate local traffic in and out of Opus Park. See
 Minnetonka detour maps here.

 Crews are working on Minnetonka-Hopkins LRT bridge piers and are installing sheeting to support excavation.

Hopkins
Hopkins Construction: Map 1 of 1



Shady Oak Road Station to Blake Road Station

Construction Overview: There are three stations in Hopkins: Shady Oak Road, Downtown Hopkins and Blake Road. Major structures in Hopkins include an LRT bridge over Excelsior and a regional trail underpass at Blake Road. In addition to LRT track construction there is also freight rail and regional trail work in the area. There are multiple LRT and freight railroad crossings at roadways.

Reconstruction of 8th Avenue South is anticipated to begin the week of April 5 and will close at Excelsior Boulevard for approximately two months. Eastbound lanes on Excelsior Boulevard will be closed between 11th Avenue and 5th Avenue for about a month for concurrent work. Westbound impacts are expected once eastbound construction is complete and open to traffic. See upcoming detour map.

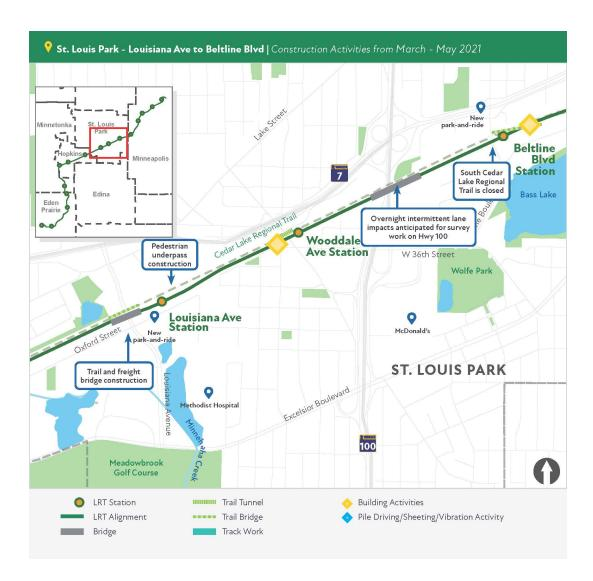
Crews are conducting earthwork for stormwater management between 11th Avenue South and 5th
 Avenue South.

• The reconstruction of the regional trail underpass at Blake Road North is scheduled to resume as early as the week of April 5. Southbound lanes on Blake Road will close starting at 2nd Street. See upcoming detour map.

 Crews resumed the construction of the cantilevered structure for the LRT bridge over Excelsior Boulevard. A full closure of westbound Excelsior Boulevard will be put in place as early as the week of April 12 and traffic will remain detoured for approximately 10 weeks.

St. Louis Park

St. Louis Park Construction: Map 1 of 1



Louisiana Avenue to Beltline Boulevard

Construction Overview: Like in Hopkins, the project includes the construction of LRT track, freight rail track, and the regional trail. There are also three stations in St. Louis Park: Louisiana Avenue, Wooddale Avenue and Beltline Boulevard. Structures in this area include LRT and freight rail bridges over Louisiana Avenue, a connection between freight lines, a pedestrian/trail underpass east of Louisiana Avenue, freight, LRT and trail bridges over Minnehaha Creek, a regional trail underpass at Wooddale Avenue, freight, LRT and trail bridges over Highway 100 and a regional trail bridge crossing over Beltline Boulevard.

Current activities to expect in this area:

Deck work for the light rail bridge over Highway 100 is scheduled to begin the week of April 12. Night
construction and lane closures along Highway 100 are expected while crews advance decking activities.
 On and off ramps to Highway 7 will also be impacted.

- On April 18, crews will shift the remaining freight rail tracks from Wooddale Avenue in St. Louis Park to Blake Road in Hopkins to newly constructed freight rail track, located several feet north of the previous alignment.
- Crews are working on various elements of the Beltline Boulevard Regional Trail bridge. The bridge is nearly complete.

Minneapolis

Minneapolis Construction: Map 1 of 5



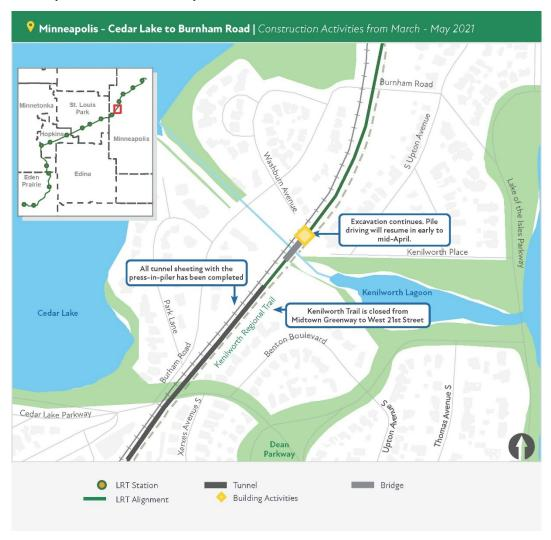
Chowen Avenue to Cedar Lake Parkway

Construction Overview: In addition to the West Lake Street Station, crews will be reconstructing the Chowen/Abbott roadway connection. The LRT tunnel is being constructed in this area, running between the West Lake Street Station and the Cedar Lake Channel. To complete work in this area there is also freight rail infrastructure and trail facilities.

Current activities to expect in this area:

- Temporary trails near Chowen Avenue and Lake Street remain in place. For your safety and the safety of our crews, please following signage for the temporary trail and stay clear of the work zone.
- Construction vehicles will continue to use Abbott Avenue to access the LRT corridor throughout work hours.
- Excavation activities continue for the Kenilworth LRT Tunnel, progressing in the direction of Cedar Lake Parkway. Continue to expect construction equipment hauling materials through the corridor.

Minneapolis Construction: Map 2 of 5



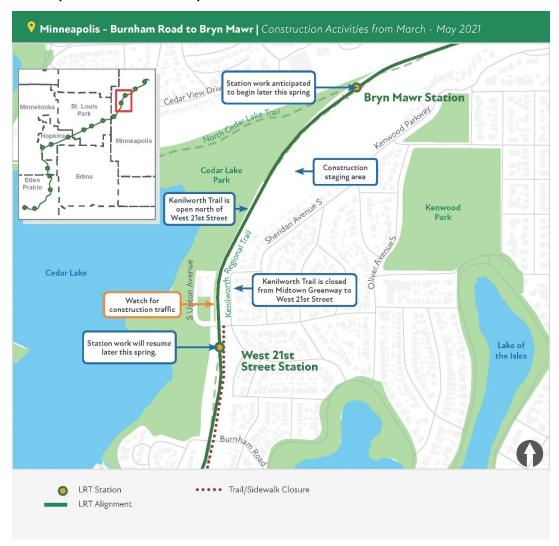
Cedar Lake Parkway to Burnham Road

Construction Overview: The LRT tunnel continues in this segment. Other elements include the construction of retaining walls (complete), and freight, LRT and trail bridges over the Cedar Lake Channel.

Current activities to expect in this area:

- Truck traffic and noise from moving materials to and from laydown areas.
- LRT bridge construction at the Cedar Lake Channel has resumed. Excavation is ongoing and pile driving for the north bridge abutment is anticipated to start within the next 1-2 weeks.

Minneapolis Construction: Map 3 of 5



Burnham Road to Bryn Mawr Station

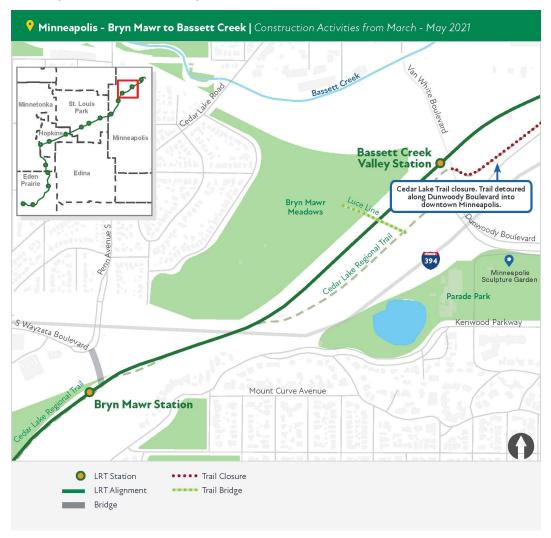
Construction Overview: In addition to the LRT, freight rail and trail construction, this area has two stations: West 21st Street and Bryn Mawr. The Bryn Mawr Station includes a pedestrian bridge that will extend over the freight tracks from the bluffs to the station platform.

Current activities to expect in this area:

• Truck traffic and noise from moving materials to and from laydown areas.

• 21st Street Station work to resume in the spring.

Minneapolis Construction: Map 4 of 5



Bryn Mawr Station to Bassett Creek Valley Station Area

Construction Overview: There are two stations serving residents in this area; Bryn Mawr Station and the Bassett Creek Valley Station. In addition, area construction includes LRT track, trails and the corridor protection wall.

Current activities to expect in this area:

- Truck traffic and noise from moving materials to and from Linden Yards.
- Concrete production in Linden Yards.

Minneapolis Construction: Map 5 of 5



Glenwood Avenue to Target Field Station

Construction Overview: LRT will cross a new Glenwood Avenue bridge at the roadway grade. To make that happen three bridges need to be constructed, freight rail shifted, and extensive retaining walls built. This area will see the development of the Royalston Avenue/Farmer's Market Station, an LRT bridge crossing over North 5th Avenue and North 7th Street and LRT connecting to the Target Field Station. The Holden/Royalston/Border roadway loop will also be reconstructed with improvements.

- Construction activities to advance the LRT bridge at Glenwood Avenue continues. Glenwood Avenue between Lyndale Avenue North and North 12th Street remains closed. <u>See detour map here</u>.
- The southbound travel lane on Royalston Avenue from North 5th Street to Holden Street is closed; the closure will be in place until summer 2021. Business access is available via the northbound lane. See the roadway impact map here.

Regional Trails

Minnesota River Bluffs Regional Trail

The Minnesota River Bluffs Regional Trail in Hopkins is closed between Shady Oak Road and 5th Avenue South. See detour map here.

- The section between Shady Oak Road and 11th Avenue South is closed due to storm sewer construction activities. This portion of the trail is closed until 2022.
- The section between 11th Avenue South and 5th Avenue South is closed 2022.

South Cedar Lake LRT Trail

The South Cedar Lake Trail from just east of the North Cedar Lake Trail connection in Hopkins to France Avenue in St. Louis Park is closed until 2022. The South Cedar Lake Trail will remain open between France Avenue in St. Louis Park and Kenilworth Trail/Midtown Greenway intersection in Minneapolis. The Midtown Greenway will remain open. Currently, cross streets remain open to automobiles, bikers and pedestrians. See detour maps here.

Kenilworth Trail Closure

The Kenilworth Trail is closed in Minneapolis at the intersection with the Midtown Greenway to just south of West 21st Street. We are currently assessing the tunnel schedule which impacts the opening of this trail segment and we will provide an update when the schedule is known. Access for automobiles, bikers and pedestrians remains open at Cedar Lake Parkway and at West 21st Street. See detour map here.

North Cedar Lake Trail in Minneapolis

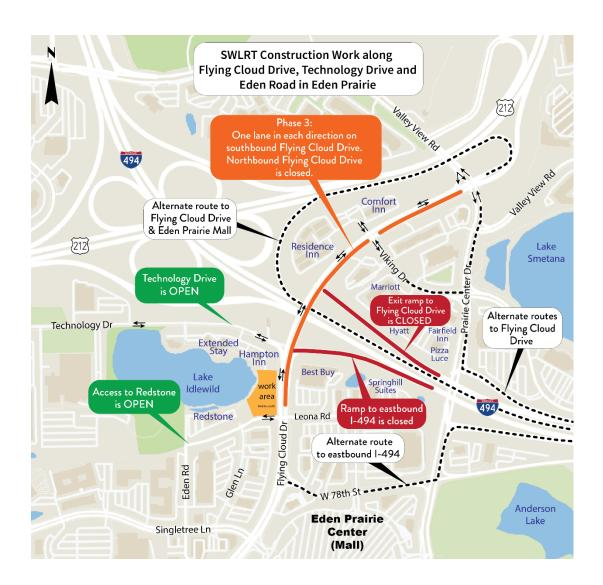
The North Cedar Lake Trail in Minneapolis from Linden Yards located west of Van White Boulevard to east of Royalston Avenue is now anticipated to be closed until 2022. See detour maps here.

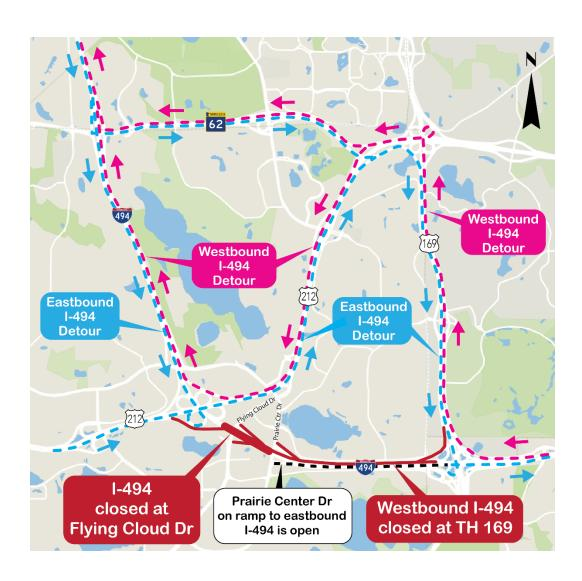
Please note, construction vehicles cross the trail as they enter and exit staging areas. Construction vehicles yield to trail users but please be aware that you may encounter construction traffic in this area.

SouthWest Transit Station Pedestrian Detour in Eden Prairie



Flying Cloud Drive & Highway 494 Ramps in Eden Prairie





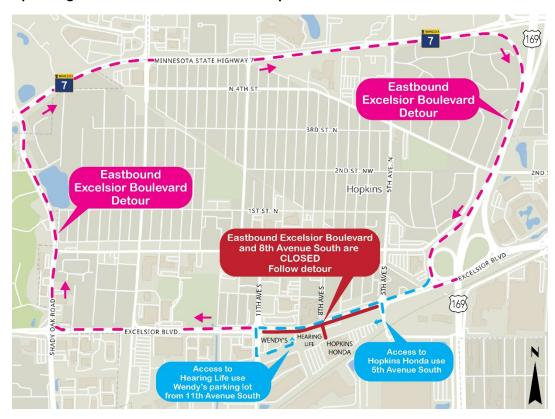




Minnesota River Bluff Trail from Shady Oak Road to 5th Avenue Detour

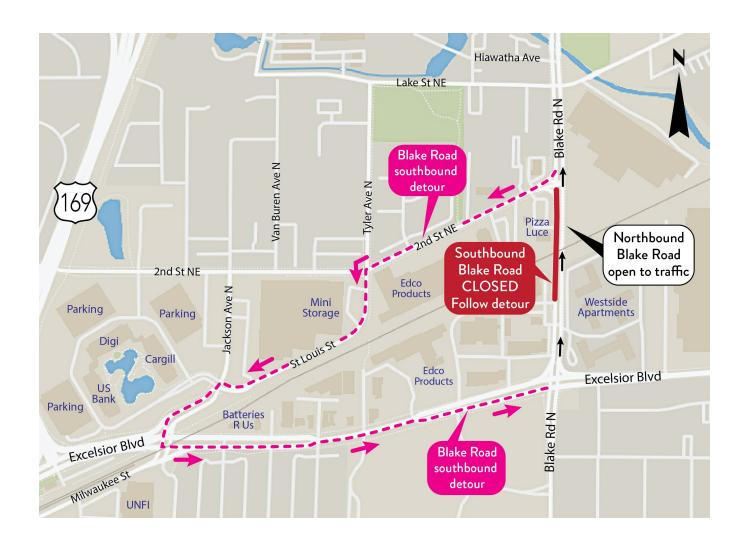


Upcoming 8th Avenue & Excelsior Blvd in Hopkins





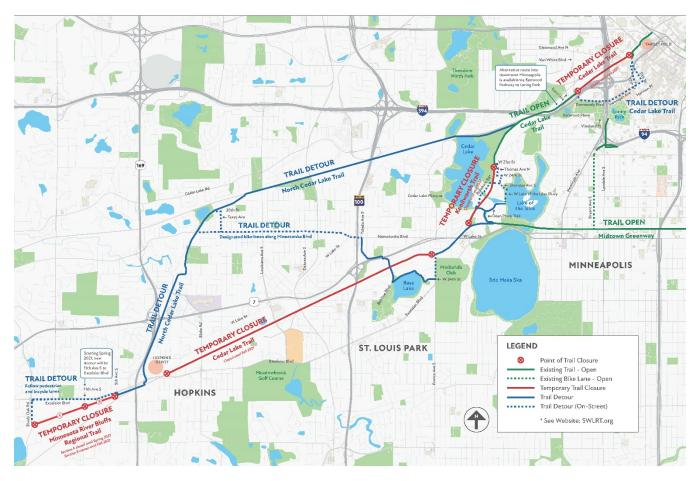
Blake Road in Hopkins



Cedar Lake and Kenilworth Trail Detours

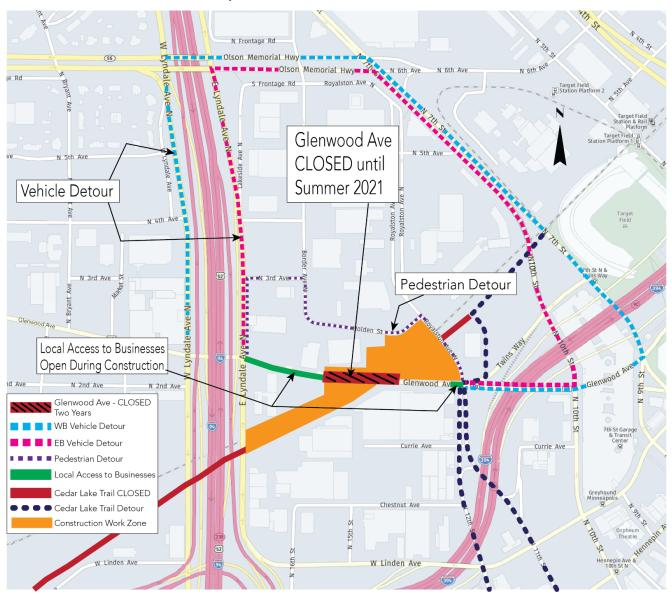
TRAIL DETOUR MORE DETAILS: SWLRT.ORG







Glenwood Avenue Detour in Minneapolis



Royalston Avenue Detour in Minneapolis

