

Web: swlrt.org

Twitter: @SouthwestLRT

Construction Hotline: 612-373-3933

Upcoming Closures: I-494 in Eden Prairie & Cedar Lake Channel in Minneapolis

- I-494: An overnight closure of I-494 is scheduled from Sunday, July 18, at 10:00 PM through Monday, July 19, at 5:00 AM, between Highway 212 and Highway 169 in Eden Prairie. Crews will be conducting deck work on the Flying Cloud Drive bridge. Nearby residents should expect nighttime noise. Eden Prairie detour information
- Cedar Lake Channel: A full closure of the Cedar Lake Channel in Minneapolis for waterway users is
 expected on Thursday, July 22. Crews will be driving piles to erect temporary structures to advance
 bridge construction over the channel. This closure is expected to last about one week. The Channel will
 reopen for the weekend.

Weekly Construction Photo: Blake Regional Trail Underpass in Hopkins



With one half of the Blake Regional Trail underpass constructed on the west, crews are working to build the eastern half. Sheeting has been installed to support the excavation activities. Once excavation activities are complete, crews will advance tunnel construction.

Eden Prairie Construction: Map 1 of 2

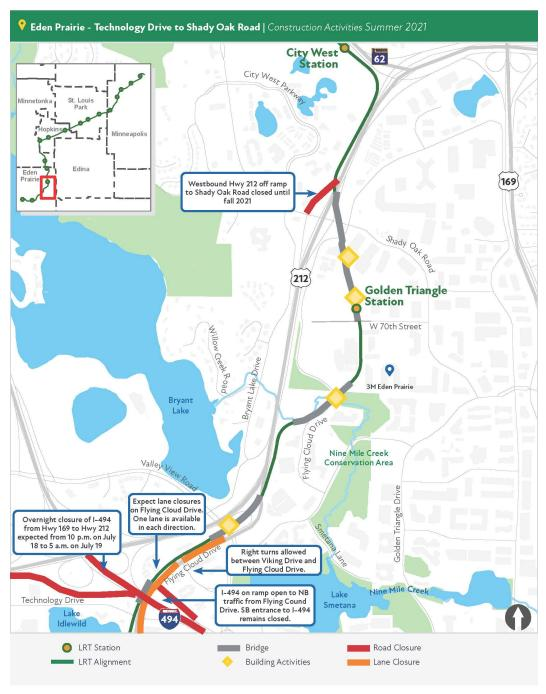


SouthWest Station to Eden Prairie Town Center Station

Construction Overview: At the SouthWest Station we are constructing a new park-and-ride ramp adjacent to the existing ramp and a combined bus and LRT station. Moving east, the Prairie Center Drive LRT Bridge extends from the SouthWest Station area over Technology Drive and Prairie Center Drive. Moving east, LRT will enter the Eden Prairie Town Center Station area.

 On Prairie Center Drive, from Technology Drive to Singletree Lane expect southbound and northbound lane closures into late July, as crews advance work on the Prairie Center Drive LRT bridge.

Eden Prairie Construction: Map 2 of 2



LRT Bridge at I-494 to Shady Oak Road

Construction Overview: In this portion of Eden Prairie, an LRT bridge will cross over I-494, parallel to Flying Cloud Drive; this bridge is almost complete. Flying Cloud Drive is being reconstructed and LRT track installed. LRT will travel on bridges over Flying Cloud Drive and Nine Mile Creek. The Golden Triangle Station is being constructed

as well as an LRT bridge over Shady Oak Road and Highway 212.

Current activities to expect in this area:

The I-494 off-ramp to Flying Cloud Drive is closed for the 2021 construction season. The I-494 on-ramp

from Flying Cloud Drive is anticipated to open to northbound traffic on Friday, July 16. Traffic traveling

southbound on Flying Cloud Drive will continue to follow a detour to I-494. See Eden Prairie detour

information.

Traffic is being shifted on Flying Cloud Drive, today, July 16, however the roadway is still reduced to one

lane in both directions between Town Center Place to Valley View Road through the summer. Left turns

in and out of Technology Drive at the Flying Cloud Drive intersection are not allowed through the

summer.

Valley View Road is scheduled to close between Flying Cloud Drive and Bryant Lane on Thursday, July 22

to paint the light rail transit bridge over the roadway. The eastbound Highway 212 off-ramp to Valley

View Road will then be closed on Friday, July 23.

The westbound Highway 212 off-ramp to Shady Oak Road will remain closed into the fall.

Expect overnight lane closures on Highway 212 from Monday, July 19 to Wednesday, July 28 beginning

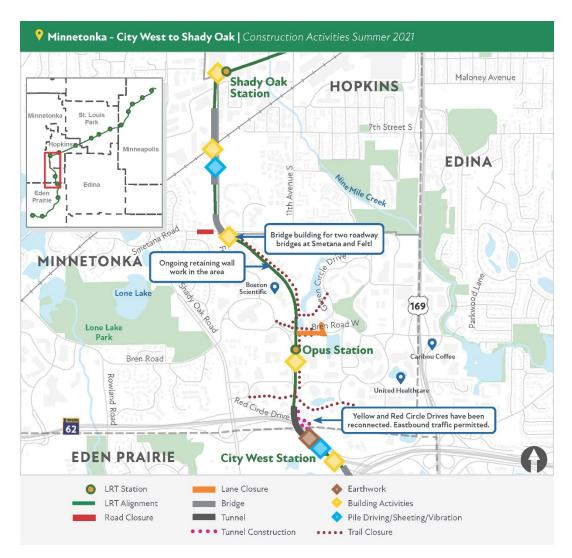
at 7:00 PM to advance work on the Shady Oak Road bridge.

Crews are advancing the southern portion of the Highway 62 LRT tunnel and area retaining walls.

Anticipate noise and vibration associated with installation of piling and sheeting between Highway 62

and southbound Highway 212.

Minnetonka Construction: Map 1 of 1



City West Station in Eden Prairie to Shady Oak Station in Hopkins

Construction Overview: The City West Station area continues with preparation work for retaining walls. Major elements in this segment include an LRT tunnel under Highway 62, the Opus Station, many large retaining walls, the Smetana/Feltl roadway bridges over LRT and the Hopkins/Minnetonka LRT Bridge ending at the Shady Oak Road Station.

- The westbound lane on Green Circle Drive near the intersection with Bren Road West is closed through the 2021 construction season to complete work in the LRT corridor.
- Smetana Road from Feltl Road to Nolan Drive remains closed until later this summer. A bypass is in place
 east of the intersection of Smetana and Feltl roads to accommodate local traffic. See Minnetonka
 detour maps here.

Crews continue to work on the Minnetonka-Hopkins LRT bridge. Expect noise from piling as bridge piers
are constructed.

Hopkins

Hopkins Construction: Map 1 of 1



Shady Oak Road Station to Blake Road Station

Construction Overview: There are three stations in Hopkins: Shady Oak Road, Downtown Hopkins and Blake Road. Major structures in Hopkins include an LRT bridge over Excelsior and a regional trail underpass at Blake Road. In addition to LRT track construction there is also freight rail and regional trail work in the area. There are multiple LRT and freight railroad crossings at roadways.

- Westbound Excelsior Boulevard is closed at Jackson Avenue. Traffic will remain detoured while crews
 advance the construction of the cantilevered LRT bridge over Excelsior Boulevard. <u>See Hopkins detour</u>
 maps.
- The construction of the regional trail underpass at Blake Road North is underway. Blake Road traffic has been reduced to one northbound lane between Excelsior Boulevard and 2nd Street N.E. while southbound Blake Road traffic is detoured at 2nd Street N.E. See Hopkins detour maps.

St. Louis Park

St. Louis Park Construction: Map 1 of 1



Louisiana Avenue to Beltline Boulevard

Construction Overview: Like in Hopkins, the project includes the construction of LRT track, freight rail track, and the regional trail. There are also three stations in St. Louis Park: Louisiana Avenue, Wooddale Avenue and Beltline Boulevard. Structures in this area include LRT and freight rail bridges over Louisiana Avenue, a

connection between freight lines, a pedestrian/trail underpass east of Louisiana Avenue, freight, LRT and trail bridges over Minnehaha Creek, a regional trail underpass at Wooddale Avenue, freight, LRT and trail bridges over Highway 100 and a regional trail bridge crossing over Beltline Boulevard.

Current activities to expect in this area:

- Expect lane closures through the summer along Louisiana Avenue between West Lake Street and Oxford
 Street while crews advance bridge construction. Piling operations are expected.
- Crews will begin new roadway construction around the future Beltline Station during the week of July 19 to provide access to the future Beltline Station Park-and-Ride.

Minneapolis Minneapolis Construction: Map 1 of 5

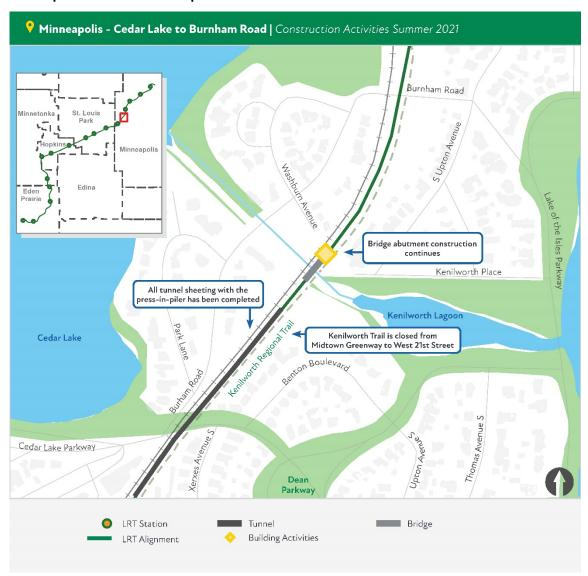


Chowen Avenue to Cedar Lake Parkway

Construction Overview: In addition to the West Lake Street Station, crews will be reconstructing the Chowen/Abbott roadway connection. The LRT tunnel is being constructed in this area, running between the West Lake Street Station and the Cedar Lake Channel. To complete work in this area there is also freight rail infrastructure and trail facilities.

- Private development work is occurring next to Southwest LRT construction along Abbott and Chowen Avenues. They are conducting utility work and have closed the roadway. The closure will then transition to accommodate Southwest LRT construction activities. Trail access remains open through this area.
- Starting today, July 16, crews will begin preparation work for excavation near the Cedar Isles
 Condominiums. Expect noise from equipment as crews conduct these activities.
- Excavation activities continue for the Kenilworth LRT Tunnel, progressing in the direction of Cedar Lake
 Parkway. In addition to soil removal, these activities include power washing and water management.
 Expect to hear generators for water management activities.
- Various concrete activities continue at the Kenilworth LRT Tunnel. Expect concrete truck traffic to and from the site. Loud noise can result from some concrete application techniques and drilling activities.
- The Southwest LRT Project is preparing to use segments of Sunset Boulevard, Depot Street, France
 Avenue and Cedar Lake Parkway in Minneapolis as an additional haul route for the construction of the
 Kenilworth LRT Tunnel. We anticipate crews using this haul route later in July or August.

Minneapolis Construction: Map 2 of 5



Cedar Lake Parkway to Burnham Road

Construction Overview: The LRT tunnel continues in this segment. Other elements include the construction of retaining walls (complete), and freight, LRT and trail bridges over the Cedar Lake Channel.

- Construction of the LRT bridge at the Cedar Lake Channel continues with concrete and deck work throughout the summer.
- The main construction haul route is being shifted to accommodate utility work, which requires a detour of the North Cedar Lake Trail for about two weeks starting in June. See detour map.

Minneapolis Construction: Map 3 of 5



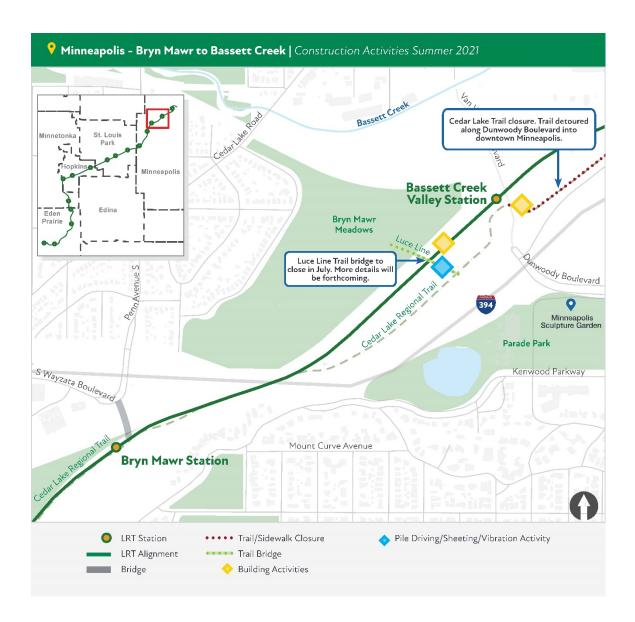
Burnham Road to Bryn Mawr Station

Construction Overview: In addition to the LRT, freight rail and trail construction, this area has two stations: West 21st Street and Bryn Mawr. The Bryn Mawr Station includes a pedestrian bridge that will extend over the freight tracks from the bluffs to the station platform.

Current activities to expect in this area:

- Truck traffic and noise from moving materials to and from laydown areas.
- Work on the 21st Street Station is ongoing. The West 21st Street Station will be under construction throughout 2021.

Minneapolis Construction: Map 4 of 5



Bryn Mawr Station to Bassett Creek Valley Station Area

Construction Overview: There are two stations serving residents in this area; Bryn Mawr Station and the Bassett Creek Valley Station. In addition, area construction includes LRT track, trails and the corridor protection wall.

Current activities to expect in this area:

 Pile driving near Van White Boulevard for the new Luce Line Trail bridge is paused until the old bridge is demolished to make way for construction of the new bridge. Demolition is anticipated in late July or August. More details to follow.

Minneapolis Construction: Map 5 of 5



Glenwood Avenue to Target Field Station

Construction Overview: LRT will cross a new Glenwood Avenue bridge at the roadway grade. To make that happen three bridges need to be constructed, freight rail shifted, and extensive retaining walls built. This area will see the development of the Royalston Avenue/Farmer's Market Station, an LRT bridge crossing over North 5th Avenue and North 7th Street and LRT connecting to the Target Field Station. The Holden/Royalston/Border roadway loop will also be reconstructed with improvements.

Current activities to expect in this area:

 Construction activities to advance the LRT bridge at Glenwood Avenue continues. High-vibration sheeting installation and pile-driving will be ongoing in this area for most of the summer.

- Glenwood Avenue between Lyndale Avenue North and North 12thStreet remains closed. See detour
 map.
- Crews continue to build a corridor protection wall between Glenwood Avenue and I-94, including work on Saturdays.
- Bridge pier work near 7th and 6th Avenues is set to resume next week. This work entails high-vibration
 activities for sheeting installation and pile driving. This work is expected to continue through the
 construction season.

Regional Trails

Opus Area in Minnetonka

• Various trails within the Opus area are closed as crews work to advance many project elements.

Minnesota River Bluffs Regional Trail

- The Minnesota River Bluffs Regional Trail in Hopkins is closed between Shady Oak Road and 5th Avenue South. See detour map here.
- The section between Shady Oak Road and 11th Avenue South is closed due to storm sewer construction activities. This portion of the trail is closed until 2022.
- The section between 11th Avenue South and 5th Avenue South is closed until 2022.

South Cedar Lake LRT Trail

The South Cedar Lake Trail from just east of the North Cedar Lake Trail connection in Hopkins to France Avenue in St. Louis Park is closed until 2022. The South Cedar Lake Trail will remain open between France Avenue in St. Louis Park and Kenilworth Trail/Midtown Greenway intersection in Minneapolis. The Midtown Greenway will remain open. Currently, cross streets remain open to automobiles, bikers and pedestrians. See detour maps here.

Kenilworth Trail Closure

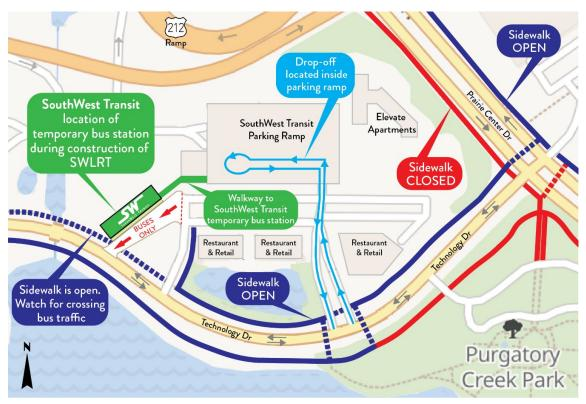
The Kenilworth Trail is closed in Minneapolis at the intersection with the Midtown Greenway to just south of West 21st Street. We are currently assessing the tunnel schedule which impacts the opening of this trail segment and we will provide an update when the schedule is known. Access for automobiles, bikers and pedestrians remains open at Cedar Lake Parkway and at West 21st Street. See detour map here.

North Cedar Lake Trail in Minneapolis

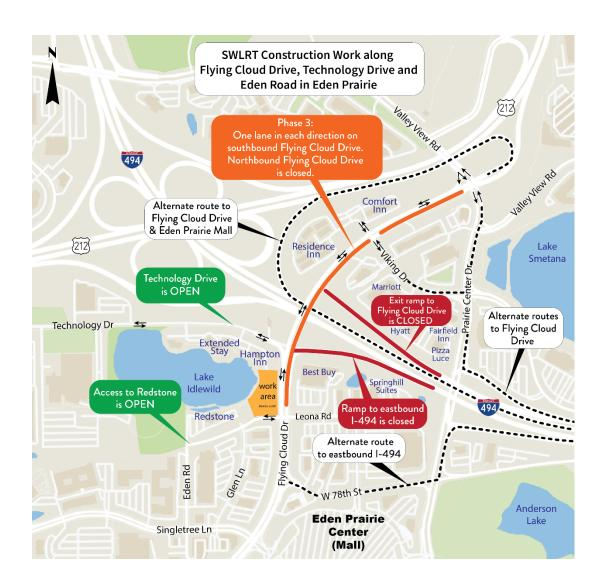
The North Cedar Lake Trail in Minneapolis from Linden Yards located west of Van White Boulevard to east of Royalston Avenue is now anticipated to be closed until 2022. See detour maps here.

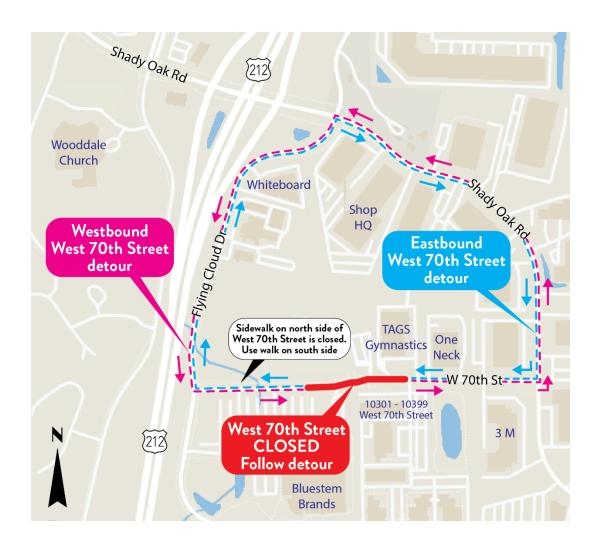
Please note, construction vehicles cross the trail as they enter and exit staging areas. Construction vehicles yield to trail users but please be aware that you may encounter construction traffic in this area.

SouthWest Transit Station Pedestrian Detour in Eden Prairie



Flying Cloud Drive & Highway 494 Ramps in Eden Prairie





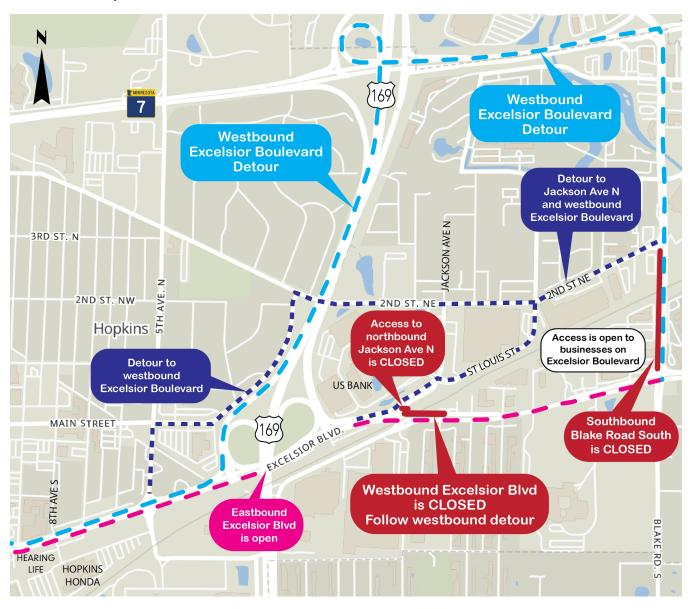
Opus Area Detours in Minnetonka: Red and Yellow Circles



Smetana Road in Minnetonka



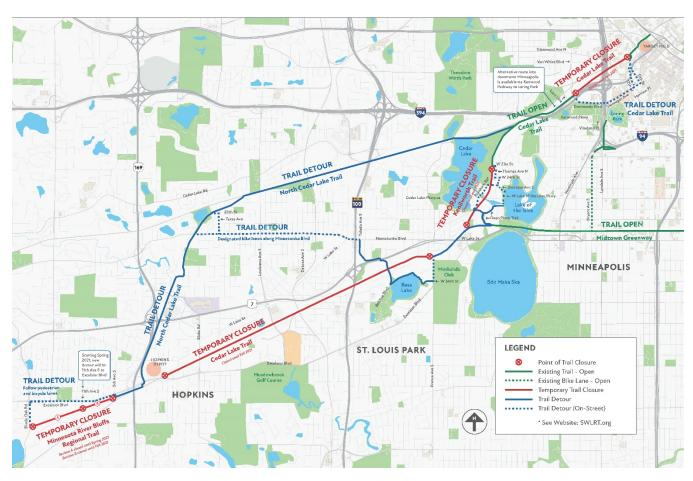
Blake Road in Hopkins



Cedar Lake and Kenilworth Trail Detours

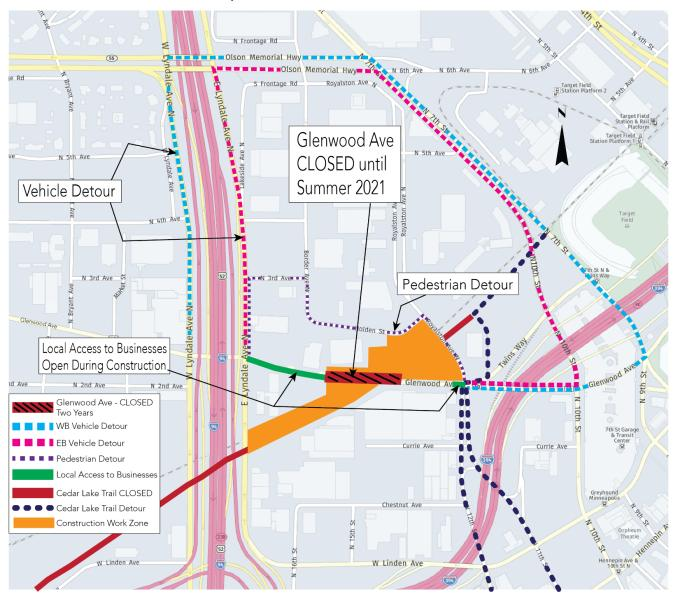
TRAIL DETOUR MORE DETAILS: SWLRT.ORG







Glenwood Avenue Detour in Minneapolis



Royalston Avenue Detour in Minneapolis

