

Construction Update: July 17, 2020 Web: swlrt.org Twitter: @SouthwestLRT Construction Hotline: 612-373-3933

# **Minneapolis Crane Incident**

On Wednesday, July 15 there was a crane boom failure as it was working to construct the Kenilworth LRT tunnel. We are thankful there were no injuries to either construction crews or local neighborhood residents. There was also no direct damage to property outside of the construction zone. That evening, crane operations were suspended and the crane boom was removed and freight train operations were restored. An investigation of the incident is underway. We want to thank the surrounding community and project partners in working with us as we work to restore safe construction conditions for residents and crews.



### Weekly Construction Photo: New Freight Rail Track in Kenilworth Near Cedar Lake Channel

Construction of the new, permanent freight rail alignment on the approaches to the Cedar Lake Channel is almost complete. Ballast and freight rail ties have been installed and freight rail track is starting to be pulled through the area. Freight rail will shift onto this newly construction track, potentially next week on Wednesday July 22, pending coordination with the freight railroad.

# Eden Prairie

### Eden Prairie Construction: Map 1 of 2



There are two Eden Prairie maps with each illustrating where construction crews are working today and approximately through August. General activities are highlighted for your convenience. Please refer to text descriptions in this section for more details on major elements being constructed in specific areas.

# **SouthWest Station Area**

In this area crews are expanding the existing park-and-ride ramp and constructing the joint bus and LRT station. The former SouthWest Transit facility was demolished earlier in 2020. Crews are working on excavation, utilities, and pile supports for foundations for buildings, the bus loop and utilities. Crews have erected a stationary tower crane to assist with ongoing work. The right-turn lane on the eastbound Highway 212 ramp to Prairie Center Drive remains closed.

### Prairie Center Drive LRT Bridge

The Prairie Center Drive LRT Bridge begins by SouthWest Transit, crosses over Technology Drive, follows the east side of Purgatory Creek Park and then crosses Prairie Center Drive to land north of Bachman's on the east side of the road. The bridge structure will be under construction until fall 2020, however all of the piles to support the bridge pier have now been installed. There are close to 500 piles supporting this bridge, making the completion of piling a major milestone. Work on last remaining bridge pier is going in the median of Prairie Center Drive. Look for Eden Prairie scenes on many of the piers along Prairie Center Drive. Bridge deck work has begun with the installation of rebar and falsework (forms that allow for concrete pours). Beams will also be put in place.

Sidewalks near the intersection of Prairie Center Drive and Technology Drive remain closed, please follow signage to ensure your safety. The sidewalk is closed from Technology Drive to Singletree Lane. (See the SouthWest pedestrian detour map).

#### **Eden Road Area**

Work on retaining walls as well as utility work in the area continues. The intersection of Eden Road and Flying Cloud Drive is closed and will remain closed until August. Eden Road will be closed west of Glenn Lane toward Singletree Lane starting later in August.

Eden Prairie Construction: Map 2 of 2



# LRT Bridge at I-494/Flying Cloud Drive

LRT will travel on a bridge over I-494, parallel to Flying Cloud Drive. Abutment work is complete. Traffic control barriers are in place in the immediate vicinity of the work zone. Lane closures on Flying Cloud Drive between Eden Road and Valley View Road remain in effect. The Technology Drive and Flying Cloud Drive intersection, the Eden Road and Flying Cloud Drive intersection, and the off-ramp from I-494 to Flying Cloud Drive remain closed.

# **Flying Cloud Drive**

Along Flying Cloud Drive between Eden Road and Valley View Road crews are conducting major utility work while the roadway is under construction. Crews are grading the LRT track guideway and area retaining walls.

Traffic is shifted to the south side of Flying Cloud Drive between Eden Road and Valley View Road. The intersection of Technology Drive and Flying Cloud Drive will remain closed until August. The off-ramp from I-494 to Flying Cloud Drive remains closed into the fall. **See Eden Prairie detour maps** <u>here</u>. Access to area businesses on the north of the roadway remain open, follow posted signage.

Overall, there will be four phases of temporary traffic changes, specifically lane reductions and closures to complete the construction of LRT and associated utility work. We are currently in phase two. These four phases will last the duration of the 2020 construction season.

### **Valley View Road**

Deck work on the Valley View Road LRT bridge is ongoing. The on ramp from Valley View Road to eastbound Highway 212 has been reconstructed and opened to vehicle traffic this week.

### **Nine Mile Creek**

Pile driving for the LRT bridge structure at Nine Mile Creek will continue through the summer. Crews have advanced abutment work and continue to complete piers. Deck work for the bridge is getting underway. The sidewalk on the west side of Flying Cloud Drive is closed; pedestrians should use the east side.

#### **Golden Triangle Station**

Throughout the 2020 construction season, crews will advance work on the Golden Triangle Station, the land bridge north of the station, and the LRT bridge that will transition to cross over Shady Oak Road and Highway 212. Current activities include piling and concrete work for retaining walls and the LRT bridge. Piling work south of Shady Oak Road is almost complete. Work on the Golden Triangle Station and the adjacent track slab is also being advanced.

# Shady Oak Road/Flying Cloud Drive

Three lanes on the north side of Shady Oak Road are closed to begin pier construction for the LRT bridge that will span Shady Oak Road and Highway 212. This lane closure will remain in effect into the fall. Work in the median of Highway 212 will also start later this month to advance the LRT bridge. The off-ramp from west bound Highway 212 to Shady Oak Road will close later this summer for about a month and a half. Expect construction activities on the west side of Highway 212 in the coming months, as work progresses north.

#### Minnetonka

Minnetonka Construction: Map 1 of 1



This Minnetonka map illustrates where construction crews are working today and approximately through August. General activities are highlighted for your convenience. Please refer to text descriptions in this section for more details on major elements being constructed in specific areas.

# Highway 62

Construction of the LRT tunnel under Highway 62 is ongoing through the 2021 construction season. The work is divided into two phases, work on the north then the south side of the highway. Traffic lanes have been shifted to the south side of the highway corridor to accommodate LRT tunnel construction on the north side of the highway. This traffic configuration will be in place through the fall of 2020. Crews finished constructing the bottom leveling slab of the north tunnel section, have advanced concrete and waterproofing work, and are forming the concrete for the tunnel walls and base slab.

# **Red Circle Drive and Yellow Circle Drive**

Yellow and Red Circle Drives have been reconfigured to allow for ongoing tunnel construction at Highway 62. Yellow Circle Drive is temporarily dead ended with a cul-de-sac where it connects to Red Circle Drive. Yellow Circle Drive has temporarily become a two-way roadway in the area south of Blue Circle Drive. A temporary bypass road is complete on Red Circle Drive. This roadway configuration will be in place until fall 2020. **See Minnetonka roadway changes here.** 

Additional work has begun on Red Circle Drive for bridge reconstruction. The southern portion of Red Circle Drive is modified temporarily to two-way traffic. Red Circle Drive is a dead ended cul-de-sac where it connects with the other Red Circle Drive access. Yellow Circle traffic connects to the southern portion of Red Circle Drive to travel west until the cul-de-sac closure point. **See Minnetonka roadway changes** <u>here</u>. Additional information about area activities is also available on the city's website <u>here</u>.

### **Opus Station Area**

The station's form has emerged and will continue advance in the coming months. Retaining wall work is ongoing north of the station area, including a significant portion of the LRT alignment to Smetana and Feltl Roads.

Bren Road West, just west of Green Circle Drive to Bren Road East, is closed to vehicles and pedestrians through the 2020 construction season. **See Minnetonka detour map <u>here</u>**. Crews are advancing utility work in the area. Piling for retaining walls near the roadway is ongoing.

From Bren Road to Smetana Road crews are also grading and doing other preparation work for LRT track construction. Expect earth moving equipment in the area.

#### Smetana Road

In this area, the project includes two roadway bridges to accommodate LRT travelling underneath the Smetana and Feltl roadways. Utility work is ongoing in this area. Excavation continues for bridge abutments and approach walls. Sheeting installation is occurring and piling for the bridge abutments has begun. Expect noise and vibration from pile driving in the area.

Smetana Road from Feltl Road to Nolan Drive is closed through 2020. A temporary bypass is in place west of the intersection of Smetana and Feltl Roads to accommodate local traffic. **See Minnetonka detour maps** <u>here</u>.

#### **Minnetonka-Hopkins LRT Bridge Area**

The Minnetonka-Hopkins LRT bridge is located east of Nolan Drive and west of the Hopkins Landfill and will cross over the freight tracks to the north. The bridge will take multiple years to complete. Excavation and pile driving continue at the north end of the bridge near K-Tel Drive. Work on the bridge piers will move south towards Smetana Road. Piling work for the bridge piers will be ongoing through the 2020 construction season. Expect noise and vibration from pile driving in the area during that timeframe, which includes work on Saturdays. Clearing and ground cover removals also continues in the area, moving south.

### Hopkins

### Hopkins Construction: Map 1 of 1



This Hopkins map illustrates where construction crews are working today and approximately through August. General activities are highlighted for your convenience. Please refer to text descriptions in this section for more details on major elements being constructed in specific areas.

### **Shady Oak Road Station**

Foundation work for Shady Oak Station is underway. The station structure is just beginning to emerge.

### 11<sup>th</sup> Avenue South

Work is underway at the future LRT track crossing at 11<sup>th</sup> Avenue South. LRT crosses this roadway just north of 5<sup>th</sup> Street South, south of Excelsior Boulevard. The roadway is reduced to one lane in each direction. The LRT crossing panels to transverse the roadway have been placed on the east side. The traffic was swapped to other half of the roadway so crews can complete work on Friday, July 17. The LRT tracks will be pulled across the intersection at a later date.

Once work on 11<sup>th</sup> Avenue South is complete, the reconstruction of 5<sup>th</sup> and 8<sup>th</sup> Avenues will begin.

On 5<sup>th</sup> Street South, utility work is expected to begin later this summer. Roadway impacts are anticipated. More detail will be provided as the closure dates nears.

#### **Downtown Hopkins Station**

Station work continues. Crews have built the walls, advanced utility work and poured the base slab. Currently crews are working on plumbing and roofing.

#### **Excelsior Boulevard Area**

Crews continue building the LRT bridge over Excelsior Boulevard. With the LRT bridge piers nearing completion, the structural forms to take the bridge over the roadway and freight rail are starting to take shape. Crew are building "pier tables", which taken quiet literally means the base or "table" for the bridge to be placed on the piers. Concrete work for the top of the piers is advancing and concrete work for the spans is upcoming in the next months. The bridge structure is a post-tensioned box girder. This type of bridge can efficiently span long distances. The initial shape of the box girder is now visible from the roadway.

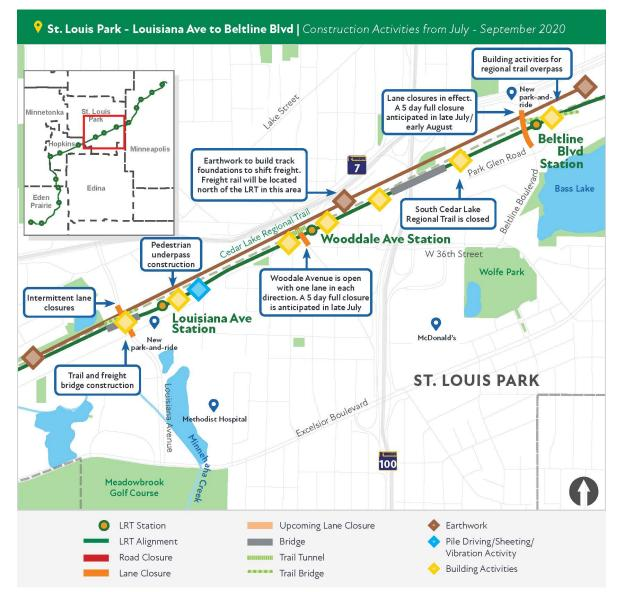
#### **Blake Road**

The project is improving bike safety in the area by building a regional trail underpass. Crews are constructing the trail underpass on the west side of Blake Road. Sheet piles have been driven to almost the center of the roadway. The southbound lanes on Blake Road are closed to vehicle traffic and will remain closed through the

summer. Vehicle traffic continues to be permitted in one lane in the northbound direction. Pedestrians can access the sidewalk on the east side of Blake Road. Expect sheet pile driving, excavation and concrete work in the area. **See Hopkins detour maps** <u>here</u>. Crews will start to build the top of the regional trail tunnel, which will allow the area to be reconstructed later this summer. Once this portion of Blake Road is complete, traffic will be swapped to the other side and a single lane will be allowed in the southbound direction so crews can complete the underpass.

### St. Louis Park

# St. Louis Park Construction: Map 1 of 1



This St. Louis Park map illustrates where construction crews are working today and approximately through August. General activities are highlighted for your convenience. Please refer to text descriptions in this section for more details on major elements being constructed in specific areas.

# Minnehaha Creek

Work on the new freight and regional trail bridges continues in the area. Crews are working on finishing details of the bridges and area retaining walls. Earthwork activities to prepare for permanent freight rail track is ongoing.

#### Louisiana Avenue

In the Louisiana Avenue area, the project is constructing the following elements: Louisiana Station and park and ride areas, reestablishing the regional trail, LRT and freight bridges, a pedestrian/bicyclist underpass (which connects the regional trail to the station), and a new Southerly Connector for freight rail to connect to the MN&S freight line. View the area's <u>visualization</u> to see how this all comes together.

Crews are working on the trail underpass. Shoring and sheet pile driving work for the southerly freight rail connection, that will replace the current wye freight track, along Oxford Street is well underway with the abutment taking shape.

The abutments for the regional trail and freight rail bridge at Louisiana Avenue are complete and bridge beams have been placed across the roadway. Additional lane closures will occur to advance deck work. No detours are expected.

#### Wooddale Avenue

Wooddale Avenue has reopened to vehicle traffic with one lane in each direction. Finishing details at the intersection continues. A five-day closure beginning on Monday, July 27 is anticipated to complete freight railroad infrastructure.

#### Highway 100

The project will re-position the existing freight rail bridge and build a new LRT bridge over Highway 100 later this year.

Crews are working on storm water management, erosion control, freight rail and trail infrastructure from Highway 100 to Beltline Boulevard.

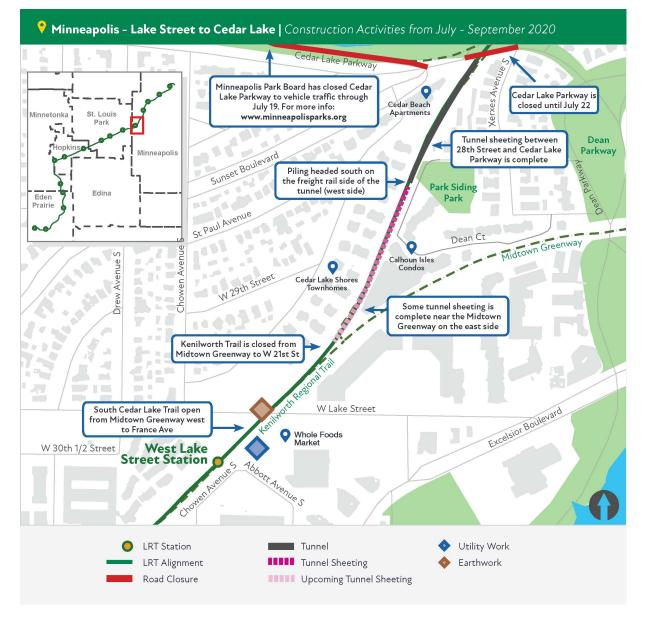
#### **Beltline Boulevard**

Beltline Boulevard is being improved by the addition of a regional trail bridge over the roadway. The main truss for the regional trail bridge has been set and work on the trail bridge deck continues. To complete the bridge crews will need to move the freight rail tracks. Preparation for that move is ongoing.

Reconstruction of Beltline Boulevard in this area has begun. Beltline Boulevard has been reduced to one lane in each direction for utility work. Expect shifting lane closures as work moves through the intersection. A full road closure is anticipated in August for installation of freight infrastructure. Signage will be posted in advance of the lane closures. The LRT track crossing will be completed at a future date.

# Minneapolis

# Minneapolis Construction: Map 1 of 5



There are five Minneapolis maps with each illustrating where construction crews are working today and approximately through August. General activities are highlighted for your convenience. Please refer to text descriptions in this section for more details on major elements being constructed in specific areas.

# **Chowen Avenue to Lake Street**

For the 2020 construction season, this area will experience major utility work, soil correction activities, pier protection work on the Lake Street Bridge, West Lake Street Station construction and the realignment of Chowen/Abbott roadways. Utility work is ongoing in the area.

# **Kenilworth Tunnel Area Construction**

From the Lake Street Bridge to just south of the Cedar Lake Channel, construction of the LRT tunnel is ongoing through 2022. Sheet pile installation for the tunnel is expected to last through 2020.

Tunnel operations are anticipated to resume next week.. One of the press-in-pilers is damaged and will commence work after repairs are made. The piler currently at Cedar Lake Parkway will be used to install the remaining sheet in the roadway.

For more information about tunnel construction, see the <u>tunnel FAQ</u> information under the construction tab of our webpage: <u>swlrt.org</u>. A short <u>video</u> of the press-in-piler construction technique that is being used for the tunnel is also available.

# Minneapolis Construction: Map 2 of 5



# **Cedar Lake Parkway**

Cedar Lake Parkway is closed, and plans are in process to complete work on Wednesday, July 22. <u>Detour</u> <u>information</u>. Crews have installed all but a handful of the sheets through the parkway and crews will begin to cut them off and restore the roadway.

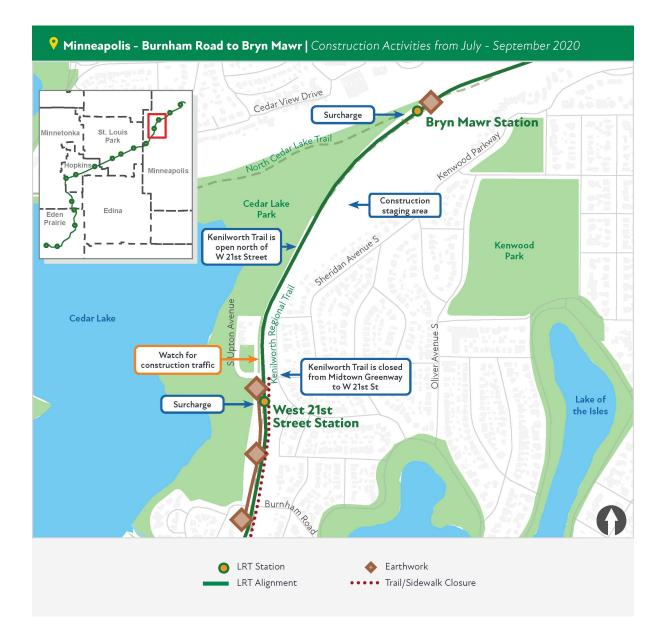
A longer closure of approximately six months will be needed to excavate and construct the tunnel. Tunnel excavation west of the Cedar Lake Parkway is expected to begin later this summer. We will provide updates as additional work is scheduled.

# Cedar Lake (Kenilworth) Channel

Three bridges will be constructed over the channel for freight, LRT, and the Kenilworth trail. Construction for the freight rail bridge is underway and will be completed first and the LRT then trail bridges will follow in sequence.

Freight rail construction between Cedar Lake Parkway and the Burnham Road underpass is almost complete. The swap onto the new permanent track could occur as early as next week. A date is currently being coordinated with the freight railroad. An exact date is likely to be provided by the railroads 48 hours before the outage. The demolition of the current freight bridge will begin very shortly after the swap, followed by the construction of the new LRT bridge over the channel. A closure of the channel is currently not anticipated to be needed to complete this next phase of work. When the closure occurs, flaggers for boat traffic are expected to be present when the old freight rail bridge is removed. If a closure is needed notice will be posted at least 14 days in advance. Piling at the channel may resume in August.

### Minneapolis Construction: Map 3 of 5



# 21<sup>st</sup> Street

Temporary surcharge continues to be in place south of 21<sup>st</sup> Street for the station. Surcharge work consists of periods of moving soil activities followed by periods underlying soil consolidation. The surcharge is currently in a settlement period into the summer. Additional dirt may be needed periodically.

West 21<sup>st</sup> Street Station construction is expected to begin this summer after surcharge removal. Minor grading and trail paving work around 21<sup>st</sup> Street is complete and additional fencing is being installed between the trail and haul route.

#### Minneapolis Construction: Map 4 of 5



#### **Bryn Mawr Station Area**

To accommodate the LRT station, crews will construct a pedestrian bridge on the northern bluff (near Penn Avenue and Highway 394) to the station. In addition, crews need to do a significant amount of earthwork in the area to construct the new trail alignment, regrade the contours of earth in the area and build a stable foundation for the LRT tracks.

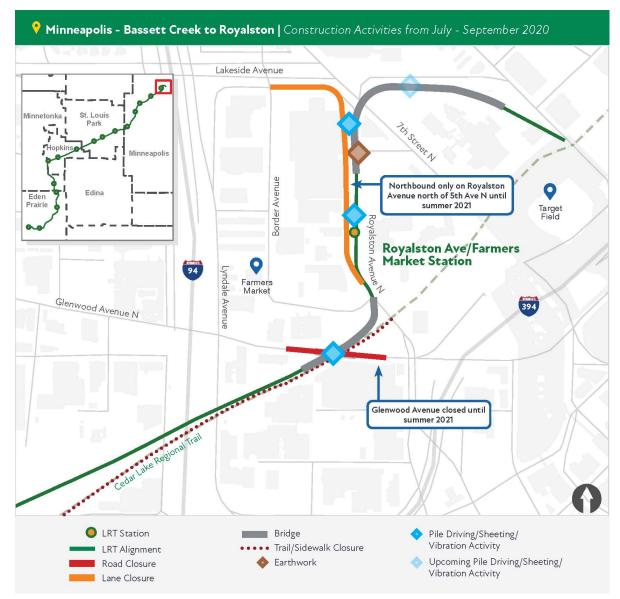
The temporary surcharge for the station remains in a settlement period. This work will remain into the summer to consolidate the underlying soil to provide a suitable foundation for the station.

# I-394/Cedar Lake Trail

Construction to move the trail to its permanent location in the area will occur later this summer.

# **Linden Yards**

Utility work continues in the area. Construction of the Bassett Creek Valley Station will begin later this year. Preparation earthwork for the Bassett Creek Station is anticipated to begin in August.



# Minneapolis Construction: Map 5 of 5

# **Glenwood Avenue**

When the project is complete, LRT will cross Glenwood Avenue at grade. To make that happen three bridges need to be constructed, freight rail shifted, and extensive retaining walls built. Glenwood Avenue between Lyndale Avenue North and 11th Street North is closed until mid-2021. The roadway is closed to vehicle,

pedestrian, and bicycle traffic. **See detour map <u>here</u>.** Local access to businesses is maintained. Crews continue to work on retaining walls in the area. Work on the west abutment for the new roadway bridge continues.

#### **Royalston Avenue**

This area will see the development of the Royalston Avenue/Farmer's Market Station, an LRT bridge crossing over 5<sup>th</sup> Avenue and 7<sup>th</sup> Street and connecting to the Target Field Station. The Holden/Royalston/Border loop will also be reconstructed. Much of the pavement on the northern portion of Royalston Avenue has been removed and piling for retaining walls is ongoing. Work on the LRT bridge piers on the east side of Royalston Avenue is ongoing and will continue through the summer. Expect pile driving activities in this area. The southbound travel lane on Royalston Avenue from 5<sup>th</sup> Street to Holden Street is closed; the closure will last until summer 2021. Business access is available via the northbound lane. **See the roadway impact map <u>here</u>.** 

### **Regional Trails**

# Minnesota River Bluffs Regional Trail

The Minnesota River Bluffs Regional Trail in Hopkins is closed between Shady Oak Road and 5<sup>th</sup> Avenue South. **See detour map** <u>here</u>.

- The section between Shady Oak Road and 11th Avenue South is closed due to storm sewer construction activities. This portion of the trail is closed through summer 2020.
- The section between 11th Avenue South and 5th Avenue South is closed until fall 2021.

# South Cedar Lake LRT Trail

The South Cedar Lake Trail from just east of the North Cedar Lake Trail connection in Hopkins to France Avenue in St. Louis Park is closed until fall 2021. The South Cedar Lake Trail will remain open between France Avenue in St. Louis Park and Kenilworth Trail/Midtown Greenway intersection in Minneapolis. The Midtown Greenway will remain open. Currently, cross streets remain open to automobiles, bikers and pedestrians, with separate closures of roadways upcoming at various dates. **See detour maps** <u>here</u>.

Utility work near West Lake Street is almost complete. Crews will then begin to construct to new trail alignment under the West Lake Street bridge. Pedestrians and cyclists can use the new trail once complete in August. Anticipate flaggers and construction equipment in the area.

#### **Kenilworth Trail Closure**

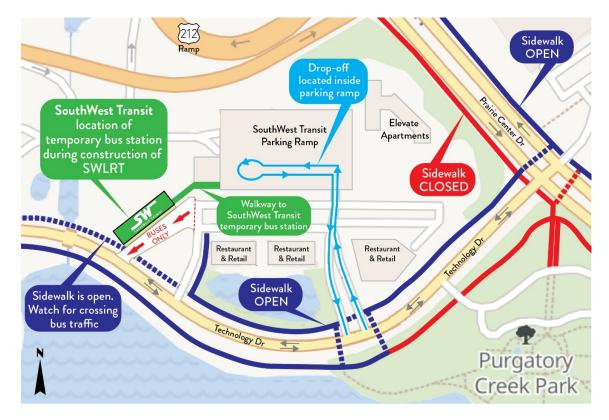
The Kenilworth Trail is closed in Minneapolis at the intersection with the Midtown Greenway to just south of West 21<sup>st</sup> Street until summer 2022. Access for automobiles, bikers and pedestrians remains open at Cedar Lake Parkway and at West 21<sup>st</sup> Street. **See detour map here**.

### North Cedar Lake Trail in Minneapolis

The North Cedar Lake Trail in Minneapolis from Linden Yards located west of Van White Boulevard to east of Royalston Avenue is closed until mid-2021. **See detour maps** <u>here</u>.

Please note, construction vehicles cross the trail as they enter and exit staging areas. Construction vehicles yield to trail users but please be aware that you may encounter construction traffic in this area.

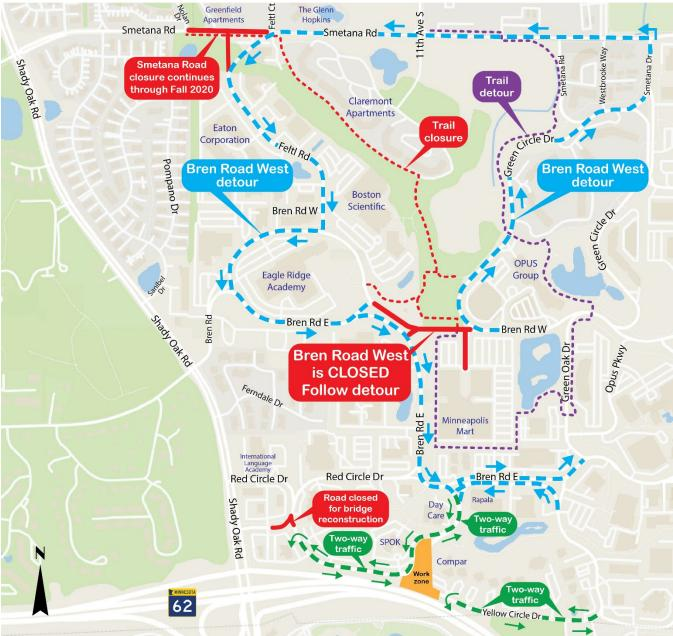
The Cedar Lake Trail by Highway 394 and Linden Yards is detoured to Kenwood Parkway until late July or early August. The connection to the Luce Line Trail will remain open, accessible via the connection under I-394 by Spring Lake. **See trail detour maps** <u>here</u>. Crews are conducting utility work in the area.



# SouthWest Transit Station Pedestrian Detour in Eden Prairie

# Flying Cloud Drive Detours in Eden Prairie

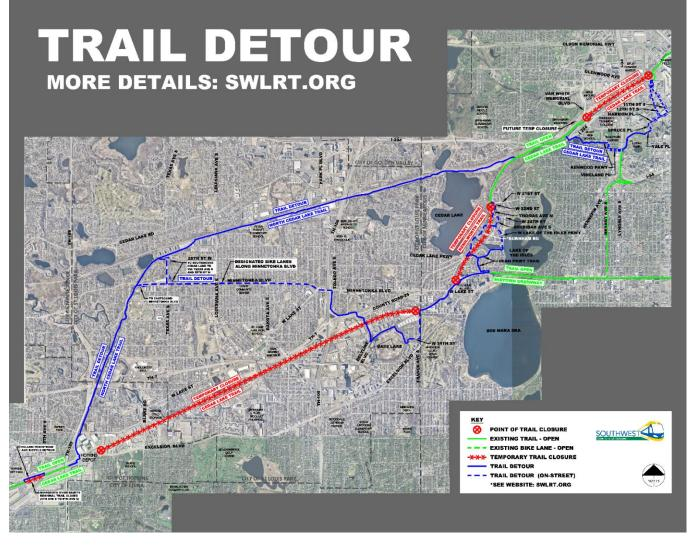




# Opus Area Detours in Minnetonka: Smetana Road, Bren Road, Red and Yellow Circles



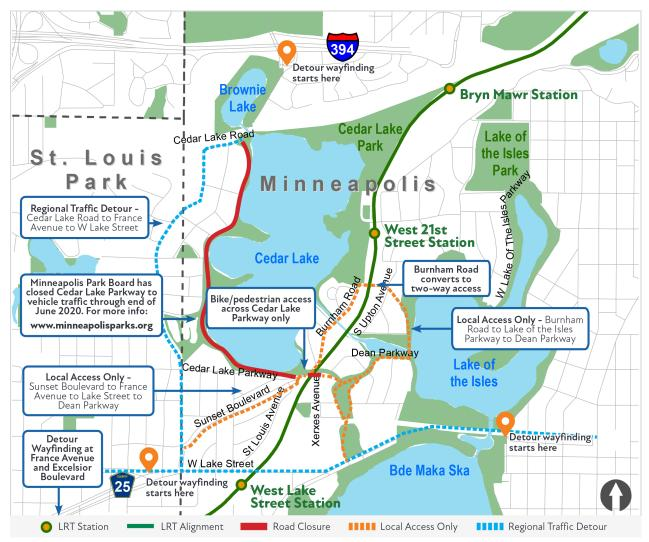
# Minnesota River Bluff Trail from Shady Oak Road to 5th Avenue Detour



**Blake Road Detour in Hopkins** 



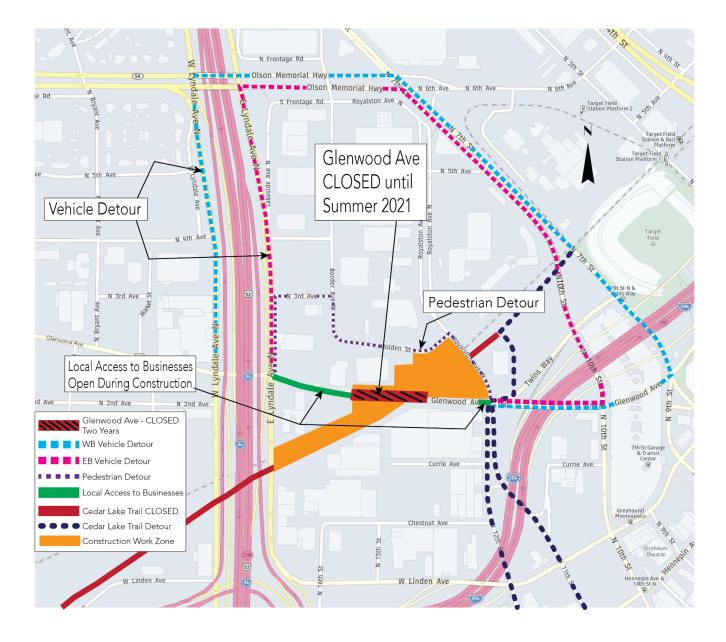
### Cedar Lake Parkway Detour in Minneapolis



# Cedar Lake Trail Detour Modification for Utility Work in Minneapolis



### **Glenwood Avenue Detour in Minneapolis**



# **Royalston Avenue Detour in Minneapolis**

