
### **APRIL 2015**

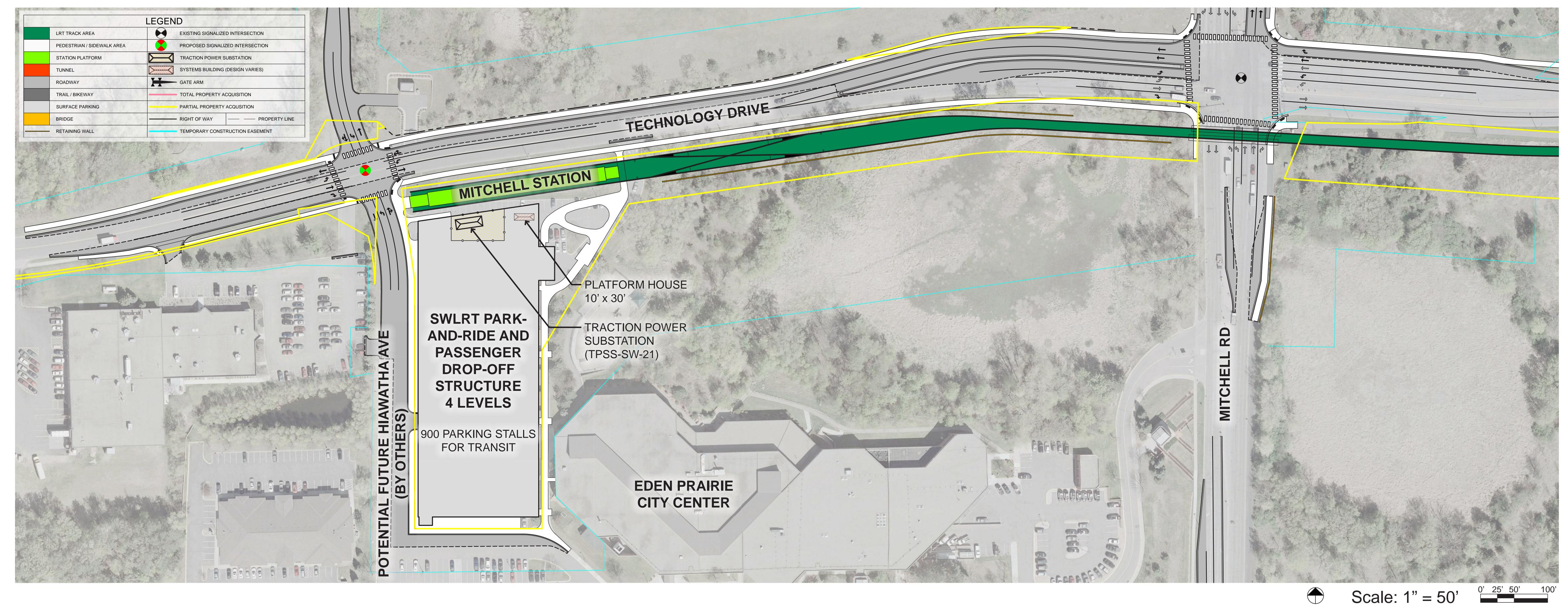
- Located at Eden Prairie's city center building
- Located adjacent to low-rise corporate campuses
- Surrounded by rolling topography, prairie vegetation, and wetlands
- Proposed park-and-ride structure
- Proposed passenger drop-off
- Proposed bike parking
- Located at western end of the line



Future Hiawatha Ave. (by others) looking south toward the proposed platform location.



Technology Drive looking east with the proposed platform location on the right side. (source: Google Maps)







#### **APRIL 2015**

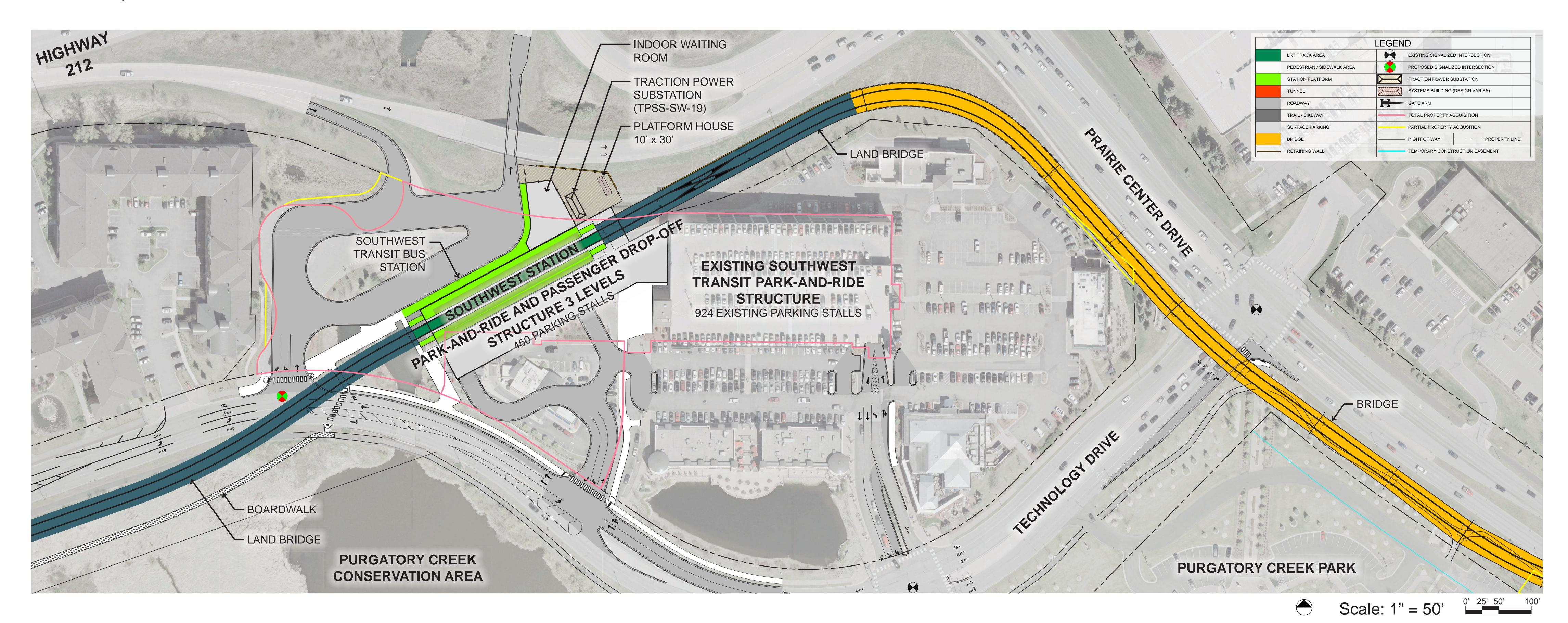
- Multimodal transit hub, shared between Southwest LRT and SouthWest Transit buses
- Adjacent to existing multi-family, retail, and corporate development
- Adjacent to Purgatory Creek Community Park
- Proposed expansion of existing park-and-ride structure
- Proposed passenger drop-off within structure
- Proposed bike parking
- Multiple destinations at the site



Parking lot looking northwest toward the existing Southwest Station park and ride structure.




Parking lot looking northwest toward the existing Southwest Station boarding platform.



### **APRIL 2015**

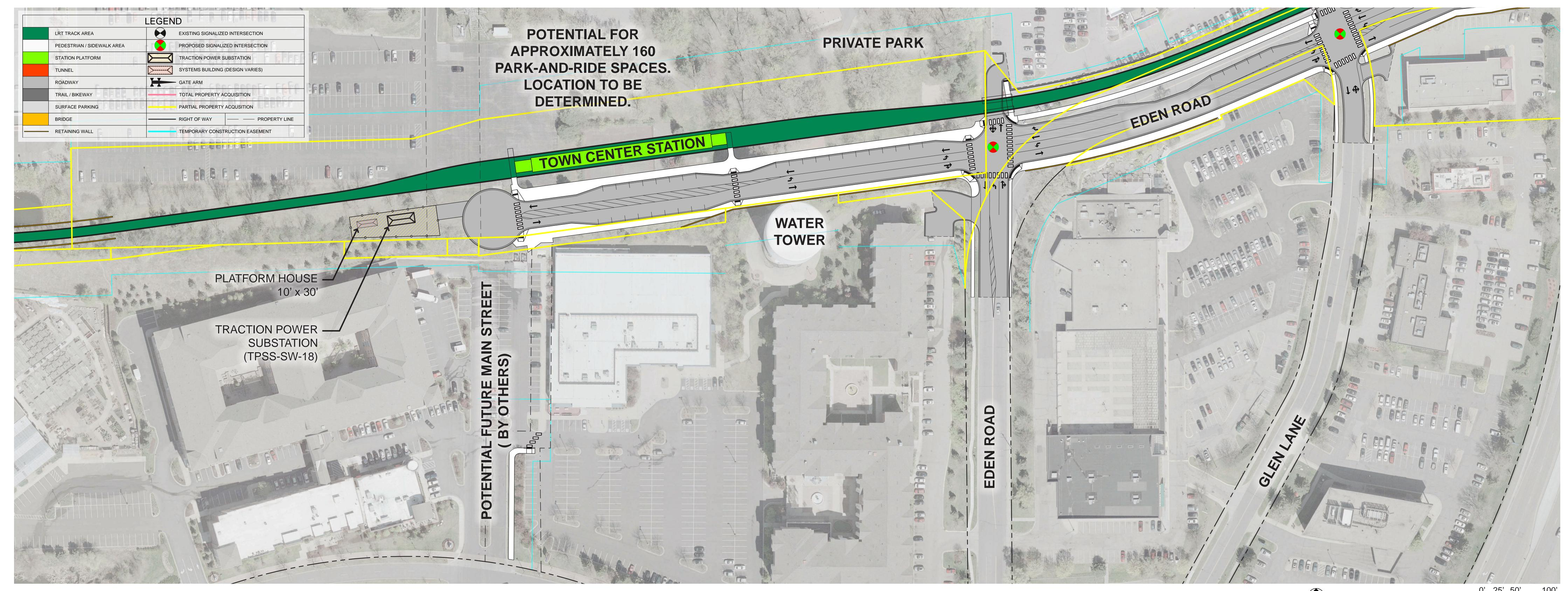
- Within Eden Prairie's Town Center and near the planned future Main Street
- Near Lake Idlewild, private park, retail, and multi-family buildings
- Eden Prairie water tower serves as an existing wayfinding element to the future station
- Proposed passenger drop-off
- Proposed bike parking
- Adjacent redevelopment anticipated

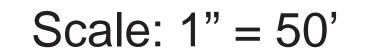


Eden Road looking east near the proposed road extension and new intersection.



Eden Road looking west toward the proposed platform location and water tower.







## Golden Triangle Station Site

### **APRIL 2015**

- In an established industrial/technology park
- Adjacent to wetland area
- Proposed park-and-ride lot
- Proposed passenger drop-off
- Proposed bike parking
- Proposed SouthWest Transit bus connections on West 70th Street
- Adjacent redevelopment anticipated

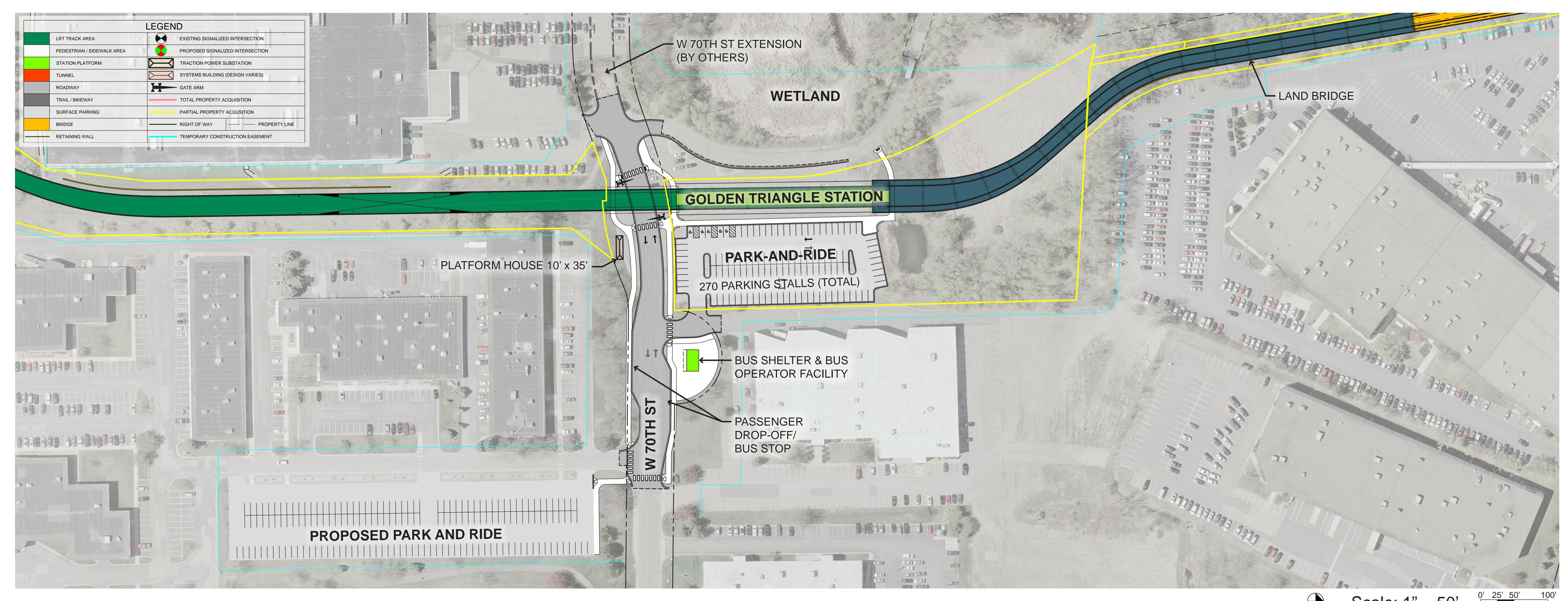


West 70th Street looking east toward the proposed platform location.

(source: Google Maps)



Proposed platform location looking west toward wetland area.



# City West Station Site

### **APRIL 2015**

- Adjacent Optum/United Health Group's corporate campus
- At end of West 62nd Street
- Tree-covered hill to the south
- Visible from Highway 62
- Proposed park-and-ride
- Proposed passenger drop-off
- Proposed bike parking



West 62nd Street looking south toward United Health Group campus.



United Health Group campus trail looking north within the wetland complex.

